PRELIMINARY LIMITED OFFERING MEMORANDUM DATED SEPTEMBER 28, 2021

NEW ISSUE NOT RATED

PROSPECTIVE PURCHASERS ARE ADVISED THAT THE BONDS BEING OFFERED PURSUANT TO THIS LIMITED OFFERING MEMORANDUM ARE BEING OFFERED TO "QUALIFIED INSTITUTIONAL BUYERS" AS DEFINED IN RULE 144A PROMULGATED THE SECURITIES ACT OF 1933, AS AMENDED (THE "SECURITIES ACT"), AND "ACCREDITED INVESTORS" AS DEFINED IN RULE 501 OF REGULATION D PROMULGATED UNDER THE SECURITIES ACT. SEE "LIMITATIONS APPLICABLE TO INITIAL PURCHASERS" HEREIN. THE BONDS HAVE NOT BEEN REGISTERED UNDER THE SECURITIES ACT IN RELIANCE UPON THE EXEMPTION PROVIDED BY SECTION 3(A)(2) THEREIN. NO ACTION HAS BEEN TAKEN TO QUALIFY THE BONDS FOR SALE UNDER THE SECURITIES LAWS OF ANY STATE. SEE "LIMITATIONS APPLICABLE TO INITIAL PURCHASERS" HEREIN.

In the opinion of Bond Counsel, interest on the Bonds will be excludable from gross income for federal income tax purposes under existing law, subject to the matters described under "TAX MATTERS" herein. See "TAX MATTERS" herein for a discussion of Bond Counsel's opinion, including a description of certain alternative minimum tax consequences for corporations.

\$13,300,000*

NORTH PARKWAY MUNICIPAL MANAGEMENT DISTRICT NO. 1 (a political subdivision of the State of Texas located in the City of Celina, Texas) CONTRACT REVENUE BONDS, SERIES 2021

(LEGACY HILLS PUBLIC IMPROVEMENT DISTRICT PHASE #1A-1B IMPROVEMENTS)

Dated Date: Date of Delivery Interest to Accrue from Date of Delivery Due: September 15, as shown on the inside cover

The North Parkway Municipal Management District No. 1 Contract Revenue Bonds, Series 2021 (Legacy Hills Public Improvement District Phase #1A-1B Improvements) (the "Bonds") are being issued by the North Parkway Municipal Management District No. 1 (the "District"). The Bonds will be issued in fully registered form, without coupons, in authorized denominations of \$25,000 of principal amount and any integral multiple of \$1,000 in excess thereof. The Bonds will bear interest at the rates set forth on the inside cover, calculated on the basis of a 360-day year of twelve 30-day months, payable on each March 15 and September 15, commencing March 15, 2022, until maturity or earlier redemption. The Bonds will be registered in the name of Cede & Co., as nominee of The Depository Trust Company ("DTC"), New York, New York. No physical delivery of the Bonds will be made to the beneficial owners thereof. For so long as the book-entry only system is maintained, the principal of and interest on the Bonds will be paid from the sources described herein by Wilmington Trust, National Association, as trustee (the "Trustee"), to DTC as the registered owner thereof. See "BOOK-ENTRY ONLY SYSTEM."

The Bonds are being issued by the District pursuant to Chapter 3986, Texas Special District Laws Code (the "District Legislation"), an order expected to be adopted by the Board of Directors of the District (the "Board of Directors") on October 6, 2021, and an Indenture of Trust, dated as of October 1, 2021 (the "Indenture"), entered into by and between the District and the Trustee.

Proceeds of the Bonds will be used to provide funds for (i) paying a portion of the costs of the "Phase #1A-1B Improvements" which consist of certain public improvements that will benefit Phase #1A-1B (as defined herein) of the "Legacy Hills Public Improvement District" (the "City PID"), all of which property is located in the District, (ii) paying a portion of the interest on the Bonds during and after the period of acquisition and construction of the Phase #1A-1B Improvements, (iii) funding a reserve fund for the payment of principal of and interest on the Bonds, (iv) paying a portion of the costs incidental to the organization of the City PID, if any, and (v) paying the costs of issuing the Bonds. The City PID is a discrete portion of the District containing single-family development. The District is expected to be developed as a mixed-use development, commonly known as "Legacy Hills." See "THE PHASE #1A-1B IMPROVEMENTS" and "APPENDIX B — Form of Indenture." Capitalized terms not otherwise defined herein shall have the meanings assigned to them in the Indenture.

The Bonds, when issued and delivered, will constitute valid and binding special obligations of the District payable solely from and secured by the Pledged Revenues, consisting primarily of Contract Revenues payable pursuant to an Interlocal Agreement by and between the District and the City of Celina, Texas (the "City"), which Contract Revenues shall be payable from Assessments (as defined herein) expected to be levied by the City on October 12, 2021 against assessable properties in Phase #1A-1B of the City PID in accordance with a Service and Assessment Plan, all to the extent and upon the conditions described herein. The Bonds are not payable from funds raised or to be raised from taxation. See "SECURITY FOR THE BONDS."

The Bonds are subject to redemption at the times, in the amounts, and at the redemption prices more fully described herein under the subcaption "DESCRIPTION OF THE BONDS — Redemption Provisions."

THE BONDS ARE NOT A SUITABLE INVESTMENT FOR ALL INVESTORS. SEE "SUITABILITY FOR INVESTMENT" AND "BONDHOLDERS' RISKS" HEREIN. THE BONDS ARE OFFERED ONLY TO PERSONS WHO MEET THE DEFINITION OF "QUALIFIED INSTITUTIONAL BUYER" (WITHIN THE MEANING OF RULE 144A UNDER THE SECURITIES ACT AND "ACCREDITED INVESTORS" (AS DEFINED IN RULE 501 OF REGULATION D PROMULGATED UNDER THE SECURITIES ACT).

Prospective purchasers should carefully evaluate the risks and merits of an investment in the Bonds, should consult with their legal and financial advisors before considering a purchase of the Bonds, and should be willing to bear the risks of loss of their investment in the Bonds. The Bonds are not credit enhanced or rated and no application has been made for a rating on the Bonds.

THE BONDS ARE SPECIAL OBLIGATIONS OF THE DISTRICT PAYABLE SOLELY FROM THE PLEDGED REVENUES AND OTHER FUNDS COMPRISING THE TRUST ESTATE, AS AND TO THE EXTENT PROVIDED IN THE INDENTURE. THE BONDS DO NOT GIVE RISE TO A CHARGE AGAINST THE GENERAL CREDIT OR TAXING POWER OF THE DISTRICT OR THE CITY AND ARE PAYABLE SOLELY FROM THE SOURCES IDENTIFIED IN THE INDENTURE. THE OWNERS OF THE BONDS SHALL NEVER HAVE THE RIGHT TO DEMAND PAYMENT THEREOF OUT OF ANY FUNDS OF THE DISTRICT OTHER THAN THE PLEDGED REVENUES, AS AND TO THE EXTENT PROVIDED IN THE INDENTURE. NO OWNER OF THE BONDS SHALL HAVE THE RIGHT TO DEMAND ANY EXERCISE OF THE DISTRICT'S OR THE CITY'S TAXING POWER TO PAY THE PRINCIPAL OF THE BONDS OR THE INTEREST OR REDEMPTION PREMIUM, IF ANY, THEREON. THE DISTRICT SHALL HAVE NO LEGAL OR MORAL OBLIGATION TO PAY THE BONDS OUT OF ANY FUNDS OF THE DISTRICT OTHER THAN THE PLEDGED REVENUES. SEE "SECURITY FOR THE BONDS."

This cover page contains certain information for quick reference only. It is not a summary of the Bonds. Investors must read this entire Limited Offering Memorandum to obtain information essential to the making of an informed investment decision.

The Bonds are offered for delivery when, as, and if issued by the District and accepted by the Underwriter, subject to, among other things, the approval of the Bonds by the Attorney General of Texas and the receipt of the opinion of Winstead PC, Bond Counsel, as to the validity of the Bonds and the excludability of interest thereon from gross income for federal income tax purposes. See "APPENDIX F — Form of Opinion of Bond Counsel." Certain legal matters will be passed upon for the District by Winstead PC as Disclosure Counsel. Certain legal matters will be passed upon for the Underwriter by its counsel, Locke Lord LLP, and for the Master Developer and the City PID Developers by their counsel, Miklos Cinclair, PLLC. It is expected that the Bonds will be delivered in book-entry form through the facilities of DTC on or about October 28, 2021.



MATURITIES, PRINCIPAL AMOUNTS, INTEREST RATES, PRICES, YIELDS, AND CUSIP NUMBERS*

	CUSIP Prefix:(a
	\$13,300,000* NORTH PARKWAY MUNICIPAL MANAGEMENT DISTRICT NO. 1 (a political subdivision of the State of Texas located in the City of Celina, Texas) CONTRACT REVENUE BONDS, SERIES 2021 ((LEGACY HILLS PUBLIC IMPROVEMENT DISTRICT PHASE #1A-1B IMPROVEMENTS)
\$	% Term Bonds, Due September 15, 20, Priced to Yield%; CUSIP Suffix(a) (b) (c)
\$ \$	% Term Bonds, Due September 15, 20, Priced to Yield%; CUSIP Suffix(a) (b) (c)% Term Bonds, Due September 15, 20, Priced to Yield%; CUSIP Suffix(a) (b) (c)
\$	% Term Bonds, Due September 15, 20, Priced to Yield%; CUSIP Suffix(a) (b) (c)

- (a) CUSIP numbers are included solely for the convenience of owners of the Bonds. CUSIP is a registered trademark of the American Bankers Association. CUSIP data herein is provided by CUSIP Global Services, managed by S&P Global Market Intelligence on behalf of the American Bankers Association. This data is not intended to create a database and does not serve in any way as a substitute for the CUSIP Services. CUSIP numbers are provided for convenience of reference only. None of the District, the District's Financial Advisor or the Underwriter takes any responsibility for the accuracy of such numbers.
- (b) The Bonds are subject to redemption, in whole or in part, prior to stated maturity, at the option of the District, on any date on or after September 15, 20__, at the redemption prices set forth herein under "DESCRIPTION OF THE BONDS Redemption Provisions."
- (c) The Bonds are also subject to mandatory sinking fund redemption, extraordinary optional redemption and extraordinary mandatory redemption as described herein under "DESCRIPTION OF THE BONDS Redemption Provisions."

^{*} Preliminary; subject to change.

NORTH PARKWAY MUNICIPAL MANAGEMENT DISTRICT NO. 1 BOARD OF DIRECTORS

		Term Expires
<u>Name</u>	<u>Office</u>	(June 1)
Greg Leveling	President	2025
William Rogers	Vice President	2023
Robert Klarer	Secretary	2025
James Rose	Assistant Secretary	2023
Steve Mitchell	Assistant Secretary	2025

ADMINISTRATOR

MuniCap, Inc.

FINANCIAL ADVISOR TO THE DISTRICT

SAMCO Capital Markets, Inc.

BOND COUNSEL AND DISCLOSURE COUNSEL

Winstead PC

UNDERWRITER'S COUNSEL

Locke Lord LLP

For additional information regarding the District, please contact:

North Parkway Municipal Management District No. 1 500 Winstead Building 2728 N. Harwood Street

Dallas, Texas 75201 Attn: Ross S. Martin (214) 743-5353

rmartin@winstead.com

SAMCO Capital Markets, Inc.

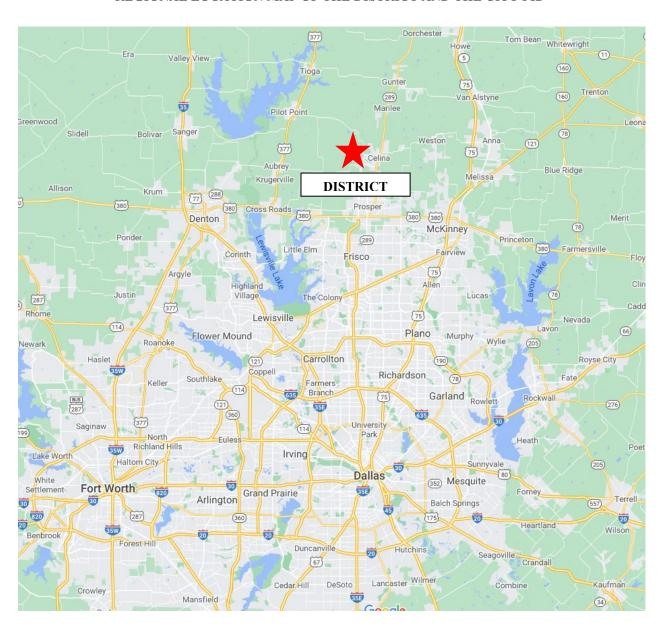
1700 Pacific Avenue Suite 2000

Dallas, Texas 75201 Attn: Michael Libera

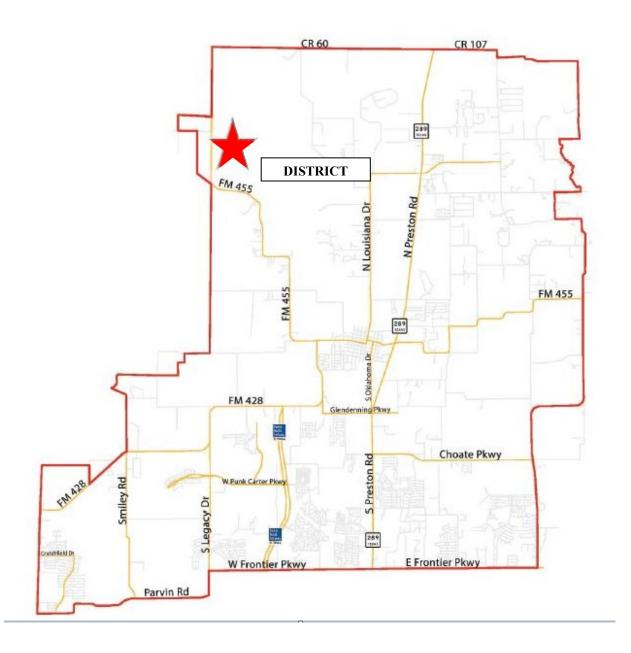
(214) 765-1454

mlibera@samcocapital.com

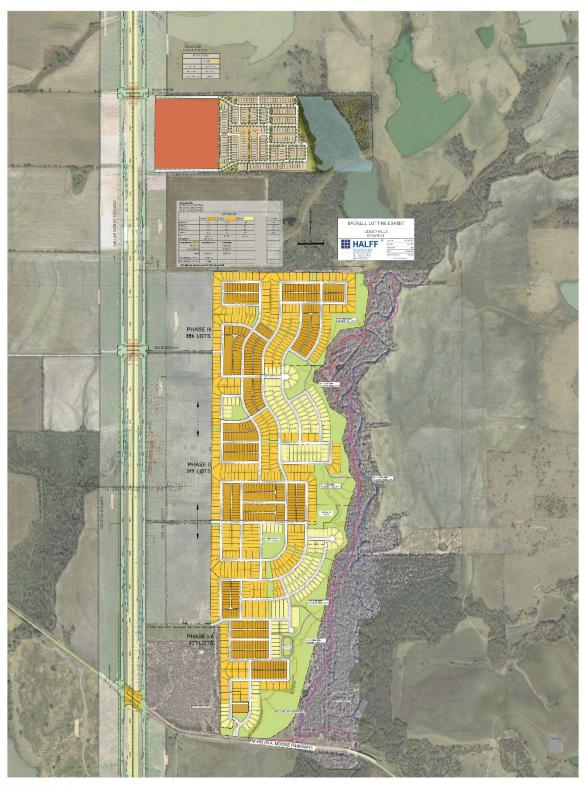
REGIONAL LOCATION MAP OF THE DISTRICT AND THE CITY PID



AREA LOCATION MAP OF THE DISTRICT AND THE CITY PID



MAP SHOWING BOUNDARIES OF THE CITY PID







FOR PURPOSES OF COMPLIANCE WITH RULE 15C2-12 OF THE SECURITIES AND EXCHANGE COMMISSION ("RULE 15C2-12"), THIS DOCUMENT CONSTITUTES AN OFFICIAL STATEMENT OF THE DISTRICT WITH RESPECT TO THE BONDS THAT HAS BEEN DEEMED "FINAL" BY THE DISTRICT AS OF ITS DATE EXCEPT FOR THE OMISSION OF NO MORE THAN THE INFORMATION PERMITTED BY RULE 15C2-12

NO DEALER, BROKER, SALESPERSON OR OTHER PERSON HAS BEEN AUTHORIZED BY THE DISTRICT, THE CITY PID DEVELOPERS, THE MASTER DEVELOPER OR THE UNDERWRITER TO GIVE ANY INFORMATION OR MAKE ANY REPRESENTATIONS, OTHER THAN THOSE CONTAINED IN THIS LIMITED OFFERING MEMORANDUM, AND IF GIVEN OR MADE, SUCH OTHER INFORMATION OR REPRESENTATIONS MUST NOT BE RELIED UPON AS HAVING BEEN AUTHORIZED BY EITHER OF THE FOREGOING. THIS LIMITED OFFERING MEMORANDUM DOES NOT CONSTITUTE AN OFFER TO SELL OR THE SOLICITATION OF AN OFFER TO BUY AND THERE SHALL BE NO OFFER, SOLICITATION OR SALE OF THE BONDS BY ANY PERSON IN ANY JURISDICTION IN WHICH IT IS UNLAWFUL FOR SUCH PERSON TO MAKE SUCH OFFER. SOLICITATION OR SALE.

THIS LIMITED OFFERING MEMORANDUM HAS BEEN PREPARED SOLELY FOR AN OFFERING TO "QUALIFIED INSTITUTIONAL BUYERS" (WITHIN THE MEANING OF RULE 144A UNDER THE SECURITIES ACT AND "ACCREDITED INVESTORS" (AS DEFINED IN RULE 501 OF REGULATION D PROMULGATED UNDER THE SECURITIES ACT) (EACH, AN "APPROVED INVESTOR") WITHOUT GENERAL SOLICITATION OR ADVERTISING.

THE UNDERWRITER HAS REVIEWED THE INFORMATION IN THIS LIMITED OFFERING MEMORANDUM IN ACCORDANCE WITH, AND AS PART OF, ITS RESPONSIBILITIES TO INVESTORS UNDER THE UNITED STATES FEDERAL SECURITIES LAWS AS APPLIED TO THE FACTS AND CIRCUMSTANCES OF THIS TRANSACTION. THE INFORMATION SET FORTH HEREIN HAS BEEN FURNISHED BY THE DISTRICT AND OBTAINED FROM SOURCES, INCLUDING THE CITY PID DEVELOPERS AND THE MASTER DEVELOPER, WHICH ARE BELIEVED BY THE DISTRICT AND THE UNDERWRITER TO BE RELIABLE, BUT IT IS NOT GUARANTEED AS TO ACCURACY OR COMPLETENESS BY, AND IS NOT TO BE CONSTRUED AS A REPRESENTATION OF, THE UNDERWRITER. THE INFORMATION AND EXPRESSIONS OF OPINION HEREIN ARE SUBJECT TO CHANGE WITHOUT NOTICE, AND NEITHER THE DELIVERY OF THIS LIMITED OFFERING MEMORANDUM, NOR ANY SALE MADE HEREUNDER, SHALL, UNDER ANY CIRCUMSTANCES, CREATE ANY IMPLICATION THAT THERE HAS BEEN NO CHANGE IN THE AFFAIRS OF THE DISTRICT, THE CITY PID DEVELOPERS, OR THE MASTER DEVELOPER SINCE THE DATE HEREOF.

NEITHER THE DISTRICT NOR THE UNDERWRITER MAKE ANY REPRESENTATION AS TO THE ACCURACY, COMPLETENESS, OR ADEQUACY OF THE INFORMATION SUPPLIED BY THE DEPOSITORY TRUST COMPANY FOR USE IN THIS LIMITED OFFERING MEMORANDUM.

THE DISTRICT, THE CITY PID DEVELOPERS, THE MASTER DEVELOPER, THE DISTRICT'S FINANCIAL ADVISOR AND THE UNDERWRITER MAKE NO REPRESENTATIONS AS TO THE ACCURACY OF THE APPRAISAL REPORT OR THE SOUNDNESS OF ANY OF THE ASSUMPTIONS, THE VALUATION TECHNIQUES OR THE METHODOLOGY CONTAINED THEREIN. PROSPECTIVE INVESTORS SHOULD READ THE APPRAISAL REPORT IN ITS ENTIRETY, INCLUDING THE LIMITATIONS AND QUALIFICATIONS CONTAINED THEREIN, PRIOR TO MAKING A DECISION TO PURCHASE THE BONDS. SEE "APPRAISAL OF PROPERTY WITHIN PHASE #1A-1B OF THE CITY PID", "BONDHOLDERS' RISKS—USE OF APPRAISAL," AND "APPENDIX H—APPRAISAL OF PROPERTY WITHIN PHASE #1A-1B OF THE CITY PID".

THE DISTRICT, THE CITY PID DEVELOPERS, THE MASTER DEVELOPER, THE DISTRICT'S FINANCIAL ADVISOR AND THE UNDERWRITER MAKE NO REPRESENTATIONS AS TO THE ACCURACY OF THE MARKET STUDY OR THE SOUNDNESS OF ANY OF THE ASSUMPTIONS, THE TECHNIQUES OR THE METHODOLOGY CONTAINED THEREIN. PROSPECTIVE INVESTORS SHOULD READ THE MARKET STUDY IN ITS ENTIRETY, INCLUDING THE LIMITATIONS AND QUALIFICATIONS CONTAINED THEREIN, PRIOR TO MAKING A DECISION TO PURCHASE THE BONDS. SEE "APPENDIX J – MARKET STUDY".

THE BONDS HAVE NOT BEEN REGISTERED UNDER THE SECURITIES ACT, NOR HAS THE INDENTURE BEEN QUALIFIED UNDER THE TRUST INDENTURE ACT OF 1939, IN RELIANCE UPON EXEMPTIONS CONTAINED IN SUCH LAWS. THE REGISTRATION OR QUALIFICATION OF THE BONDS UNDER THE SECURITIES LAWS OF ANY JURISDICTION IN WHICH THEY MAY HAVE BEEN REGISTERED OR QUALIFIED, IF ANY, SHALL NOT BE REGARDED AS A RECOMMENDATION THEREOF. NONE OF SUCH JURISDICTIONS, OR ANY OF THEIR AGENCIES, HAVE PASSED UPON THE MERITS OF THE BONDS OR THE ACCURACY OR COMPLETENESS OF THIS LIMITED OFFERING MEMORANDUM.

CERTAIN STATEMENTS INCLUDED OR INCORPORATED BY REFERENCE IN THIS LIMITED OFFERING MEMORANDUM CONSTITUTE "FORWARD-LOOKING STATEMENTS" WITHIN THE MEANING OF THE UNITED STATES PRIVATE SECURITIES LITIGATION REFORM ACT OF 1995, SECTION 21E OF THE UNITED STATES EXCHANGE ACT OF 1934, AS AMENDED, AND SECTION 27A OF THE SECURITIES ACT. SUCH STATEMENTS ARE GENERALLY IDENTIFIABLE BY THE TERMINOLOGY USED SUCH AS "PLAN," "EXPECT," "ESTIMATE," "PROJECT," "ANTICIPATE," "BUDGET" OR OTHER SIMILAR WORDS. THE ACHIEVEMENT OF CERTAIN RESULTS OR OTHER EXPECTATIONS CONTAINED IN SUCH FORWARD-LOOKING STATEMENTS INVOLVE KNOWN AND UNKNOWN RISKS, UNCERTAINTIES AND OTHER FACTORS WHICH MAY CAUSE ACTUAL RESULTS, PERFORMANCE OR ACHIEVEMENTS DESCRIBED TO BE MATERIALLY DIFFERENT FROM ANY FUTURE RESULTS, PERFORMANCE OR ACHIEVEMENTS EXPRESSED OR IMPLIED BY SUCH FORWARD-LOOKING STATEMENTS. THE DISTRICT DOES NOT PLAN TO ISSUE ANY UPDATES OR REVISIONS TO THOSE FORWARD-LOOKING STATEMENTS IF OR WHEN ANY OF ITS EXPECTATIONS OR EVENTS, CONDITIONS OR CIRCUMSTANCES ON WHICH SUCH STATEMENTS ARE BASED OCCUR, OTHER THAN AS DESCRIBED UNDER "CONTINUING DISCLOSURE" HEREIN.

THE TRUSTEE HAS NOT PARTICIPATED IN THE PREPARATION OF THIS LIMITED OFFERING MEMORANDUM AND ASSUMES NO RESPONSIBILITY FOR THE ACCURACY OR COMPLETENESS OF ANY INFORMATION CONTAINED IN THIS LIMITED OFFERING MEMORANDUM OR THE RELATED TRANSACTIONS AND DOCUMENTS OR FOR ANY FAILURE BY ANY PARTY TO DISCLOSE EVENTS THAT MAY HAVE OCCURRED AND MAY AFFECT THE SIGNIFICANCE OR ACCURACY OF SUCH INFORMATION.

THE CITY OF CELINA, TEXAS (THE "CITY") HAS NOT UNDERTAKEN TO REVIEW THIS LIMITED OFFERING MEMORANDUM OR ASSUMED ANY RESPONSIBILITY FOR THE MATTERS CONTAINED HEREIN. ALL FINDINGS AND DETERMINATIONS BY THE CITY ARE AND HAVE BEEN MADE FOR ITS OWN INTERNAL USES AND PURPOSES IN PERFORMING ITS DUTIES AND OBLIGATIONS UNDER THE DISTRICT LEGISLATION AND THE DEVELOPMENT AGREEMENT (AS DEFINED HEREIN). NOTWITHSTANDING ITS APPROVAL OF THE BONDS FOR PURPOSES OF THE DISTRICT LEGISLATION AND THE DEVELOPMENT AGREEMENT, THE CITY DOES NOT ENDORSE OR IN ANY MANNER, DIRECTLY OR INDIRECTLY, GUARANTEE OR PROMISE TO PAY THE BONDS FROM ANY TAXES OR OTHER SOURCE OF FUNDS OF THE CITY OR GUARANTEE, WARRANT OR ENDORSE THE CREDITWORTHINESS OR CREDIT STANDING OF THE DISTRICT OR IN ANY MANNER GUARANTEE, WARRANT OR ENDORSE THE INVESTMENT QUALITY OR VALUE OF THE BONDS. THE BONDS ARE PAYABLE SOLELY AS DESCRIBED IN THIS LIMITED OFFERING MEMORANDUM AND ARE NOT IN ANY MANNER PAYABLE WHOLLY OR PARTIALLY FROM ANY FUNDS OR PROPERTIES OTHERWISE BELONGING TO THE CITY.

TABLE OF CONTENTS

INTRODUCTION1	Background30
PLAN OF FINANCE2	District Board of Directors30
	Powers and Authority31
The District	District Confirmation, Bond, and Powers
The City PID	Election to be Held November 2, 202132
Development Plan and Plan of Finance2 The Bonds4	THE PHASE #1A-1B IMPROVEMENTS32
DESCRIPTION OF THE BONDS5	General32
	Phase #1A Improvements Description32
General Description5	Phase #1B Improvements Description33
Redemption Provisions5	Ownership and Maintenance of Phase #1A-1B
BOOK-ENTRY ONLY SYSTEM7	Improvements34
LIMITATIONS APPLICABLE TO INITIAL	THE DEVELOPMENT AGREEMENT34
PURCHASERS9	THE DEVELOPMENT36
SECURITY FOR THE BONDS10	
	Overview
General10	Development Plan for the Development
Pledged Revenues10	Expected Build-Out of Single-Family
Perfected Security Interest11	Development and Home Prices in the City PID38
Pledged Revenue Fund11	Lot Purchase and Sale Agreements in the City
Bond Fund	PID39
Project Fund	City PID Concept Plan40
Reserve Fund	Zoning42
Redemption Fund	Amenities
Administrative Fund	Education 42
Defeasance 14	Existing Mineral Rights, Easements and Other
Events of Default	Third Party Property Rights43
Remedies in Event of Default	Environmental
Restriction on Owner's Actions	Preliminary Geotechnical Report43
Application of Revenues and Other Moneys	Flood Designation
After Event of Default	Utilities
Investment or Deposit of Funds	
Other Obligations or Other Liens; Additional	THE MASTER DEVELOPER AND THE CITY PID
Obligations17	DEVELOPERS44
THE INTERLOCAL AGREEMENT19	General44
THE REIMBURSEMENT AGREEMENTS19	Description of the Master Developer and the
SOURCES AND USES OF FUNDS21	City PID Developer44
	Executive Biography
DEBT SERVICE REQUIREMENTS22	General Development Financing by Centurion 48
OVERLAPPING TAXES AND DEBT23	ACQUISITION OF PROPERTY IN THE
ASSESSMENT PROCEDURES24	DEVELOPMENT AND PHASE #1A-1B FINANCING PLAN49
General24	
Assessment Methodology25	Financing Summaries
Assessment Amounts27	Master Developer Property Acquisition and
Prepayment of Assessments27	Financing50 MM Celina 294 and MM Celina 40 – Property
Collection and Enforcement of Assessments27	- · · · · · · · · · · · · · · · · · · ·
Priority of Lien29	Acquisition and Financing51 The Capital Recovery Fee Agreement and the
Foreclosure Proceedings29	Capital Recovery Fee Agreement and the
Unconditional Levy of Assessments29	
THE DISTRICT 30	THE ADMINISTRATOR52

APPRAISAL OF PROPERTY WITHIN PHASE #1A-1B OF THE CITY PID53	Infectious Disease Outbreak – COVID-1966 Risk from Weather Events67
	Judicial Foreclosures
The Appraisal53	No Credit Rating67
THE MARKET STUDY54	Limited Secondary Market for the Bonds67
BONDHOLDERS' RISKS55	-
	TAX MATTERS68
Assessment Limitations56	Opinion68
Amounts Available Under the Reimbursement	Original Issue Discount68
Agreements Dependent on Actual Cost of	Original Issue Premium69
Phase #1A and Phase #1B Improvements57	Collateral Tax Consequences Summary69
Payments of Assessments and Annual	State, Local, and Foreign Taxes70
Installments in Connections with	Changes in Law70
Amounts Due Under the Reimbursement Agreements May Not Match Amortization	LEGAL MATTERS70
of the Bonds58	Legal Proceedings70
Redemption Risk related to Refunding of City	Legal Opinions70
Obligations Under the Reimbursement	Litigation — The District71
Agreements58	Litigation — The City PID Developer71
Competition; Real Estate Market	SUITABILITY FOR INVESTMENT71
	ENFORCEABILITY OF REMEDIES71
Building Materials	NO RATING72
Direct and Overlapping Indebtedness,	
Assessments and Taxes59	CONTINUING DISCLOSURE72
Overlapping City PID Assessment and District	The District72
Major Improvement Assessment59	The City PID Developers72
Depletion of Reserve Account of Reserve	
Fund59	UNDERWRITING73
Hazardous Substance59	REGISTRATION AND QUALIFICATION OF
100 Year Flood Plain60	BONDS FOR SALE73
Regulation60	LEGAL INVESTMENT AND ELIGIBILITY TO
Bankruptcy60	SECURE PUBLIC FUNDS IN TEXAS73
Bondholders' Remedies and Bankruptcy60	
No Acceleration61	INVESTMENTS73
Bankruptcy Limitation to Bondholders' Rights61	INFORMATION RELATING TO THE TRUSTEE
Management and Ownership61	
Availability of Utilities62	
General Risks of Real Estate Investment and	INFORMATION RELATING TO THE FINANCIAL
Development62	ADVISOR76
Dependence Upon MM Celina 294 and MM	SOURCES OF INFORMATION76
Celina 4062	General76
Exercise of Third Party Property Rights63	Source of Certain Information
Agricultural Use Valuation and Redemption	Experts77
Rights63	Information Concerning Centurion VP of
Successor Trustee63	Entitlements Sean Terry77
Potential Future Changes in the PID Act64	Updating of Limited Offering Memorandum77
Use of Appraisal	
Master Developer, MM Celina 294 and MM	FORWARD-LOOKING STATEMENTS77
Celina 40 Principal Financial	AUTHORIZATION AND APPROVAL77
Relationships and Other Matters Relating	
to the Master Developer, MM Celina 294,	
N/IN/LL eling /III and Attiliated Thereot 6/1	

APPENDIX A	General Information Regarding the City and Surrounding Area
APPENDIX B	Form of Indenture
APPENDIX C	Form of Interlocal Agreement
APPENDIX D	Forms of Reimbursement Agreements
APPENDIX E	Form of Service and Assessment Plan
APPENDIX F	Form of Opinion of Bond Counsel
APPENDIX G-1	Form of District Disclosure Agreement
APPENDIX G-2	Form of City PID Developer Disclosure Agreement
APPENDIX H	Appraisal of Property Within Phase #1A-1B of the City PID
APPENDIX I	Forms of Construction, Funding and Acquisition Agreements
APPENDIX J	Market Study



PRELIMINARY LIMITED OFFERING MEMORANDUM

\$13,300,000*

NORTH PARKWAY MUNICIPAL MANAGEMENT DISTRICT NO. 1
(a political subdivision of the State of Texas located in the City of Celina, Texas)
CONTRACT REVENUE BONDS, SERIES 2021
((LEGACY HILLS PUBLIC IMPROVEMENT DISTRICT PHASE #1A-1B IMPROVEMENTS)

INTRODUCTION

The purpose of this Limited Offering Memorandum, including the cover page, inside cover and appendices hereto, is to provide certain information in connection with the issuance and sale by the North Parkway Municipal Management District No. 1 (the "District"), of its \$13,300,000* aggregate principal amount of Contract Revenue Bonds, Series 2021 (Legacy Hills Public Improvement District Phase #1A-1B Improvements) (the "Bonds").

THE BONDS ARE NOT A SUITABLE INVESTMENT FOR ALL INVESTORS. SEE "SUITABILITY FOR INVESTMENT" AND "BONDHOLDER RISKS" HEREIN. THE BONDS ARE OFFERED ONLY TO PERSONS WHO MEET THE DEFINITION OF "QUALIFIED INSTITUTIONAL BUYER" (WITHIN THE MEANING OF RULE 144A UNDER THE SECURITIES ACT OF 1933) AND "ACCREDITED INVESTORS" (AS DEFINED IN RULE 501 OF REGULATION D PROMULGATED UNDER THE SECURITIES ACT) (EACH, AN "APPROVED INVESTOR").

PROSPECTIVE INVESTORS SHOULD BE AWARE OF CERTAIN RISK FACTORS, ANY OF WHICH, IF MATERIALIZED TO A SUFFICIENT DEGREE, COULD DELAY OR PREVENT PAYMENT OF PRINCIPAL OF AND/OR INTEREST ON THE BONDS. THE BONDS ARE NOT A SUITABLE INVESTMENT FOR ALL INVESTORS. See "SUITABILITY FOR INVESTMENT" and "BONDHOLDERS' RISKS."

The Bonds are being issued by the District pursuant to Chapter 3986, Texas Special District Laws Code (the "District Legislation"), an order authorizing the issuance of the Bonds expected to be adopted by the Board of Directors of the District (the "Board of Directors") on October 6, 2021 (the "Bond Order"), and an Indenture of Trust, dated as of October 1, 2021 (the "Indenture"), entered into by and between the District and Wilmington Trust, National Association, as trustee (the "Trustee"). The Bonds will be secured by the Pledged Revenues, consisting primarily of Contract Revenues (as defined herein) payable pursuant to an Interlocal Agreement by and between the City of Celina, Texas (the "City") expected to be effective as of October 12, 2021 (the "Interlocal Agreement"), which Contract Revenues shall be payable from the Phase #1A Assessments and Phase #1B Assessments (each as defined herein). The Phase #1A Assessments and the Phase #1B Assessments (collectively, the "Assessments") are expected to be levied pursuant to an ordinance (the "Assessment Ordinance") expected to be adopted by the City on October 12, 2021. On September 28, 2021, the City called a public hearing related to the levy of the Assessments on October 12, 2021.

Reference is made to the Indenture for a full statement of the authority for, and the terms and provisions of, the Bonds. All capitalized terms used in this Limited Offering Memorandum that are not otherwise defined herein shall have the meanings set forth in the Indenture. See "APPENDIX B — Form of Indenture."

Set forth herein are brief descriptions of the District, the Assessment Ordinance, the Service and Assessment Plan, the Bond Order, the Interlocal Agreement, the Reimbursement Agreements (as defined herein) the Construction, Funding and Acquisition Agreements (as defined herein), the Development Agreement (as defined herein), MM Celina 3200, LLC, a Texas liability company (the "Master Developer"), MM Celina 294, LLC ("MM Celina 294") and MM Celina 40, LLC ("MM Celina 40", and collectively with MM Celina 294, the "City PID Developers") and the Administrator (as defined herein), together with summaries of terms of the Bonds and the Indenture and certain provisions of the District Legislation and the PID Act (as defined herein). All references herein to such documents and the District Legislation or the PID Act are qualified in their entirety by reference to such documents or such legislation or act and all references to the Bonds are qualified by reference to the definitive forms thereof and the information with respect thereto contained in the Indenture. Copies of these documents may be obtained during the period of the offering of the Bonds from the Underwriter, FMSbonds, Inc., 5 Cowboys Way, Suite 300-25, Frisco, Texas 75034, telephone number (214) 302-2246. The Form of Indenture appears in APPENDIX B and the

^{*} Preliminary; subject to change.

Form of Service and Assessment Plan appears in APPENDIX E. The information provided under this caption "INTRODUCTION" is intended to provide a brief overview of the information provided in the other captions herein and is not intended, and should not be considered, fully representative or complete as to the subjects discussed hereunder.

PLAN OF FINANCE

The District

The District was created by Dynavest Joint Venture, LLC, an entity unaffiliated with the City PID Developers and the Master Developer, through the acts of the 86th Texas Legislature in 2019 for the primary purpose of facilitating the construction and continued maintenance of quality mixed-use residential and commercial development to benefit the residents of the City. The District is authorized under the District Legislation to undertake the financing of certain public improvements benefitting the District. The District Legislation empowers the District to levy special assessments to fund public improvements that benefit all or a substantial portion of the District. See "THE DISTRICT – Background."

The City PID

The Public Improvement District Assessment Act, Subchapter A of Chapter 372, Texas Local Government Code, as amended (the "PID Act") authorizes municipalities, such as the City, to create public improvement districts within their boundaries or extraterritorial jurisdiction, and to impose assessments within the public improvement district to pay for certain improvements. Pursuant to a resolution adopted on September 14, 2021, the City has formed a public improvement district, the "Legacy Hills Public Improvement District" (the "City PID"), the boundaries of which include the approximately 331.5-acre portion of land in the District owned by MM Celina 294 (the "MM Celina 294 Property") and MM Celina 40 (the "MM Celina 40 Property"). The City PID was formed for the purpose of undertaking and financing the cost of construction of certain Local Improvements (as defined herein) that confer a special benefit on the City PID (the "City PID Improvements"), including the Phase #1A-1B Improvements (as defined herein), authorized by the PID Act and approved by the City Council of the City (the "City Council"). The boundaries of the City PID are shown in the "MAP SHOWING BOUNDARIES OF THE CITY PID" on page v.

Development Plan and Plan of Finance

The District and the Development. The City PID is a discrete portion of the District. The Master Developer plans to develop the real property within the District as a mixed-use master planned community to be known as Legacy Hills (the "Development"). The Development is located within the corporate boundaries of the City and in Collin County, Texas, approximately forty miles north of Dallas and adjacent to the proposed path of the next phase of the Dallas North Tollway. Access to the District is currently provided from FM 455. The Development's location as part of the rapidly expanding northern corridor of the Dallas-Fort Worth Metroplex suggests significant growth over the next several years. The Development is expected to include up to approximately 7,000 single-family residential homes, approximately 4,100 multifamily residential units, and approximately 100 acres of commercial development located along the Dallas North Tollway. Amenities in the Development are expected to include multiple amenity centers, a championship golf course with a clubhouse, open spaces and trails. Approximately 27 acres in the Development will be dedicated to the City for development of a sports park. See "THE DEVELOPMENT – Development Plan for the Development."

The Master Developer acquired the land within the District on August 2, 2021 and subsequently sold or conveyed various parcels of land within the District to buyers, including the Builder Pod Developers (as defined herein), MM Celina 294 and MM Celina 40 and investors expected to develop land zoned for commercial and multi-family uses. See "ACQUISITION OF PROPERTY IN THE DEVELOPMENT AND PHASE #1A-1B FINANCING PLAN – Master Developer Property Acquisition and Financing – <u>Property Acquisition, Concurrent Sales and Subsequent Sale.</u>" A portion of the land containing single-family residential homes is expected to be owned and developed as discrete "pods" by regional and national homebuilders, including Ashton Woods, Beazer Homes, First Texas Homes, Lennar Homes, and Mattamy Homes (collectively, the "Builder Pod Developers"), which Builder Pod Developers will complete lots and construct homes on their respective land within the District. Such pods are expected to be developed in phases.

MM Celina 294 and MM Celina 40, each affiliates of the Master Developer, acquired their land from the Master Developer in a sale and a conveyance, respectively, and will develop single-family lots for sale to homebuilders (M/I Homes and D.R. Horton) on a takedown basis. See "THE DEVELOPMENT – Development Plan for the Development" and "THE

DEVELOPMENT – Expected Build Out of Single-Family Development and Home Prices in the City PID." The Builder Pod Developers, MM Celina 294 and MM Celina 40 are collectively referred to herein as the "Pod Developers."

Development in the District will begin with the construction of (a) certain major roadway improvements, water distribution system improvements, sanitary sewer collection system improvements, and storm drainage collection system improvements (i) benefitting the entire single-family portion of the District (the "Single-Family Major Improvements") and (ii) benefitting the entire commercial and multi-family portions of the District (the "Commercial/MF Major Improvements" and, together with the Single-Family Major Improvements, the "Major Improvements"), and (b) certain local improvements benefitting discrete portions of the District (the "Local Improvements"), which improvements are expected to be constructed by the Pod Developers. See "THE DEVELOPMENT – Development Plan for the Development." The Major Improvements and the Local Improvements will be dedicated to the District and conveyed to the City and constructed in accordance with City standards.

Financing of Phase #1A-1B Improvements - The City PID. MM Celina 294 will construct certain roadway improvements, water distribution system improvements, sanitary sewer collection system improvements, and storm drainage collection system improvements benefitting the first phase of development within such property ("Phase #1A") Such improvements are referred to herein as the "Phase #1A Improvements." MM Celina 40 will construct certain roadway improvements, water distribution system improvements, sanitary sewer collection system improvements, and storm drainage collection system improvements benefitting the MM Celina 40 Property, all of which comprises a single phase known as "Phase #1B." Such improvements are referred to herein as the "Phase #1B Improvements." Phase #1A and Phase #1B are collectively referred to herein as "Phase #1A-1B." The Phase #1A Improvements and the Phase #1B Improvements are collectively referred to herein as the "Phase #1A-1B Improvements." Phase #1A-1B consists of approximately 154 acres within the City PID.

The City and the District are expected to enter into (i) a reimbursement agreement (the "Phase #1A Reimbursement Agreement") relating to utilization of assessments levied in Phase #1A (the "Phase #1A Assessments") and the reimbursement of costs of the Phase #1A Improvements advanced by the MM Celina 294 and (ii) a reimbursement agreement (the "Phase #1B Reimbursement Agreement," and together with the Phase #1A Reimbursement Agreement, the "Reimbursement Agreements") relating to utilization of assessments levied in Phase #1B (the "Phase #1B Assessments") and the reimbursement of costs of the Phase #1B Improvements advanced by the MM Celina 40. Pursuant to the Phase #1A Reimbursement Agreement, the City is expected to levy the Phase #1A Assessments in the amount of \$9,718,212* on the land in Phase #1A (the "Phase #1A Assessments in the amount of \$3,581,788* on the land in Phase #1B (the "Phase #1B Assessed Property") and, together with the Phase #1A Assessed Property, the "Assessed Property").

The District will pay a portion of the costs of the Phase #1A-1B Improvements from proceeds of the Bonds. MM Celina 294 will submit payment requests on a monthly basis for costs actually incurred in developing and constructing the Phase #1A Improvements and be paid in accordance with the Indenture, and the "Legacy Hills Public Improvement District Phase #1A Construction, Funding and Acquisition Agreement" among the District, the City and MM Celina 294 (the "Phase #1A Construction, Funding and Acquisition Agreement"). MM Celina 40 will submit payment requests on a monthly basis for costs actually incurred in developing and constructing the Phase #1B Improvements and be paid in accordance with the Indenture, and the "Legacy Hills Public Improvement District Phase #1B Construction, Funding and Acquisition Agreement" among the District, the City and MM Celina 294 (the "Phase #1B Construction, Funding and Acquisition Agreement" and, together with the Phase #1A Construction, Funding and Acquisition Agreements"). See "THE PHASE #1A-1B IMPROVEMENTS," "THE DEVELOPMENT," "ACQUISITION OF PROPERTY IN THE DEVELOPMENT AND PHASE #1A-1B FINANCING PLAN," and "APPENDIX I – Forms of Construction, Funding and Acquisition Agreements." MM Celina 294 will advance additional funds at closing of the Bonds to fund a portion of the costs of the Phase #1A Improvements not funded by the Bonds (the "Phase #1B Improvements not funded by the Bonds (the "Phase #1B Improvements not funded by the Bonds (the "Phase #1B Improvements not funded by the Bonds (the "Phase #1B Improvements not funded by the Bonds (the "Phase #1B Improvements not funded by the Bonds (the "Phase #1B Improvements not funded by the Bonds (the "Phase #1B Improvements not funded by the Bonds (the "Phase #1B Improvements not funded by the Bonds (the "Phase #1B Improvements not funded by the Bonds (the "Phase #1B Improvements not funded by the Bonds (the "Phase #1B Improvements not funded by the Bonds (the "Phase #1B Improvements not funded by the Bonds (the "Phase #1B Improve

In addition to utilizing a portion of the proceeds of the Bonds to fund the Phase #1A Improvements, MM Celina 294 has obtained a development loan as described under "ACQUISITION OF PROPERTY IN THE DEVELOPMENT AND

_

^{*} Preliminary; subject to change.

PHASE #1A-1B FINANCING PLAN - MM Celina 294/MM Celina 40 – Property Acquisition and Financing" in order to finance the costs of improvements to the MM Celina 294 Property. MM Celina 40 currently expects to fund the Phase #1B Improvements using a portion of the proceeds of the Bonds, earnest money deposited by Dream Finder and a loan from a third party lender. See "THE DEVELOPMENT – Lot Purchase and Sale Agreements in the City PID." MM Celina 40 expects to obtain a third-party development loan after closing of the Bonds to fund any additional development costs. Such loan is expected to be secured, inter alia, by the MM Celina 40 Property. "ACQUISITION OF PROPERTY IN THE DEVELOPMENT AND PHASE #1A-1B FINANCING PLAN."

Financing of Major Improvements - The Major Improvement Bonds and the Capital Recovery Fee Bonds. The Master Developer is responsible for construction of Major Improvements, construction of which is expected to begin Q1 2022 and expected to be completed in Q3 2023. Concurrently with the issuance of the Bonds, the District is expected to issue its \$82,380,000* Special Assessment Revenue Bonds, Series 2021 (Major Improvements Project) (the "Major Improvement Bonds") to fund a portion of the costs of the Single-Family Major Improvements. The Major Improvement Bonds are secured by a separate special assessment levied by the District (the "District Major Improvement Assessments") on the single-family property within the District, including the property within Phase #1A-1B of the City PID. See "BONDHOLDERS' RISKS - Overlapping City PID Assessment and District Major Improvement Assessment." The District Major Improvement Assessments are not pledged to and do not secure the payment of the Bonds.

In addition, concurrently with the issuance of the Bonds, the District expects to issue a separate series of contract revenue bonds in the amount of \$14,400,000* (the "Capital Recovery Fee Bonds") to fund the costs of the Commercial/MF Major Improvements, which Capital Recovery Fee Bonds shall be secured by payments to the District pursuant to the Capital Recovery Fee Agreement (as defined herein), which payments shall consist of payments of certain Capital Recovery Fees (as defined herein) collected within the Development. See "THE DEVELOPMENT AGREEMENT" and "ACQUISITION OF PROPERTY IN THE DEVELOPMENT AND PHASE #1A-1B FINANCING PLAN – The Capital Recovery Fee Agreement and the Capital Recovery Fee Bonds." The Capital Recovery Fees are not pledged to and do not secure the payment of the Bonds.

The Master Developer obtained a loan from Trez Capital (2015) Corporation ("Trez") in an amount up to \$60,600,000 as backup financing for the Single-Family Major Improvements as part of the due diligence process relating to the sale of portions of land within the District to the Builder Pod Developers. It is expected that such loan will be terminated upon the issuance of the Bonds. See "ACQUISITION OF PROPERTY IN THE DEVELOPMENT AND PHASE #1A-1B FINANCING PLAN – Master Developer Property Acquisition and Financing."

The Bonds

Proceeds of the Bonds will be used to provide funds for (i) paying a portion of the costs of Phase #1A-1B Improvements; (ii) paying a portion of the interest on the Bonds during and after the period of acquisition and construction of the Phase #1A-1B Improvements; (iii) funding a reserve fund for the payment of principal of and interest on the Bonds; (iv) paying a portion of the costs incidental to the organization of the City PID, if any; and (v) paying the costs of issuing the Bonds. To the extent that a portion of the proceeds of the Bonds is allocated for the payment of the costs of issuance of the Bonds and less than all of such amount is used to pay such costs, the excess amount may, at the option of the District, be transferred to another account or subaccount of the Project Fund (defined herein) or to the Principal and Interest Account of the Bond Fund to pay interest on the Bonds. See "THE PHASE #1A-1B IMPROVEMENTS," "APPENDIX B — Form of Indenture" and "SOURCES AND USES OF FUNDS."

Payment of the Bonds is secured by a pledge of and a lien upon the Pledged Revenues, which consist primarily of Contract Revenues payable pursuant to the Interlocal Agreement, which Contract Revenues shall be payable from the Assessments levied against assessable properties in Phase #1A-1B of the City PID in accordance with a Service and Assessment Plan, all to the extent and upon the conditions described herein. See "SECURITY FOR THE BONDS," "THE INTERLOCAL AGREEMENT" and "ASSESSMENT PROCEDURES." The Bonds shall never constitute an indebtedness or general obligation of the District, the City, the State or any other political subdivision of the State, within the meaning of any Constitutional provision or statutory limitation whatsoever, but the Bonds are limited and special obligations of the District payable solely from the Trust Estate as provided in the Indenture. Neither the faith and credit nor the taxing power of the District, City, the State or any other political subdivision of the State is pledged to the payment of the Bonds.

DESCRIPTION OF THE BONDS

General Description

The Bonds will mature on the dates and in the amounts set forth in the inside cover page of this Limited Offering Memorandum. Interest on the Bonds will accrue from their date of delivery to the Underwriter and will be computed on the basis of a 360-day year of twelve 30-day months. Interest on the Bonds will be payable on each March 15 and September 15, commencing March 15, 2022 (each an "Interest Payment Date"), until maturity or prior redemption. Wilmington Trust, National Association is the initial Trustee, Paying Agent and Registrar for the Bonds.

The Bonds will be issued in fully registered form, without coupons, in authorized denominations of \$25,000 of principal and any integral multiple of \$1,000 in excess thereof ("Authorized Denominations"). Upon initial issuance, the ownership of the Bonds will be registered in the name of Cede & Co., as nominee for The Depository Trust Company, New York, New York ("DTC"), and purchases of beneficial interests in the Bonds will be made in book-entry only form. See "BOOK-ENTRY ONLY SYSTEM" and "SUITABILITY FOR INVESTMENT."

Redemption Provisions

<u>Optional Redemption</u>. The District reserves the right and option to redeem Bonds before their scheduled maturity dates, in whole or in part, on any date on or after September 15, 20__, such redemption date or dates to be fixed by the District, at a redemption price equal to par plus accrued interest to the date fixed for redemption (the "Redemption Price").

Extraordinary Optional Redemption. The District reserves the right and option to redeem Bonds before their respective scheduled maturity dates, in whole or in part, on the first day of any month, at 100% of the principal amount of such Bonds, or portions thereof, to be redeemed plus accrued and unpaid interest to the date of redemption from amounts on deposit in the Redemption Fund as a result of Prepayments (including related transfers to the Redemption Fund as a result of a reduction in the Reserve Account Requirement due to such Prepayment as further described in the Indenture) and transfers to the Redemption Fund as a result of surplus Foreclosure Proceeds, surplus amounts in the Capitalized Interest Account and the Project Fund, and upon final maturity of the Bonds, amounts on deposit in the Reserve Account all as further described in the Indenture. See "ASSESSMENT PROCEDURES – Prepayment of Assessments" for the definition and description of "Prepayments."

<u>Extraordinary Mandatory Redemption</u>. The Bonds are subject to extraordinary mandatory redemption before their respective scheduled maturity dates, in whole or in part, on the next scheduled Interest Payment Date at a redemption price equal to 100% of the aggregate principal amount of the Bonds, or portions thereof, to be redeemed plus accrued interest to the date of redemption to the extent that money is transferred to the Redemption Fund as a result of unexpended amounts in the Project Fund as provided in the Indenture.

<u>Mandatory Sinking Fund Redemption</u>. The Bonds maturing on September 15, 20__ and 20__ are subject to mandatory sinking fund redemption prior to their respective maturities and will be redeemed by the District in part at a price of 100% of the principal amount thereof, plus accrued and unpaid interest to the redemption date, from money available for such purpose in the Principal and Interest Account of the Bond Fund pursuant to the Indenture, on the dates and in the respective sinking fund installments as set forth in the following schedule:

\$ Term Bond, Maturing on September 15, 20 *

Redemption Date

Sinking Fund Installment

September 15, 20___ †

\$ Term Bond, Maturing on September 15, 20 *

Redemption Date

Sinking Fund Installment

September 15, 20___ †

^{*} Preliminary, subject to change.

[†] Stated maturity.

At least forty-five (45) days prior to each sinking fund redemption date, the Trustee shall select a principal amount of Bonds of such maturity equal to the Sinking Fund Installment amount of such Bonds to be redeemed, shall call such Bonds for redemption on such scheduled mandatory redemption date, and shall give notice of such redemption, as provided in the Indenture.

The principal amount of Bonds of a stated maturity required to be redeemed on any mandatory sinking fund redemption date shall be reduced, at the option of the District, by the principal amount of any Bonds of such maturity which, at least 45 days prior to the sinking fund redemption date shall have been acquired by the District at a price not exceeding the principal amount of such Bonds plus accrued unpaid interest to the date of purchase thereof, and delivered to the Trustee for cancellation.

The principal amount of Bonds required to be redeemed on any mandatory sinking fund redemption date shall be reduced on a pro rata basis among Sinking Fund Installments for each maturity of Bonds by the principal amount of any Bonds which, at least 45 days prior to the mandatory sinking fund redemption date, shall have been redeemed pursuant to the optional redemption, extraordinary optional redemption or extraordinary mandatory redemption provisions of the Indenture and not previously credited to a mandatory sinking fund redemption.

<u>Notice of Redemption</u>. The Trustee shall give notice of any redemption of Bonds by sending notice by first class United States mail, postage prepaid, not less than 30 days before the date fixed for redemption, to the Owner of each Bond or portion thereof to be redeemed, at the address shown in the Register.

The notice shall state the redemption date, the Redemption Price or the amount of Bonds to be redeemed plus accrued interest to the date thereof, as applicable, the place at which the Bonds to be surrendered for payment, and, if less than all the Bonds outstanding are to be redeemed, and subject to the Indenture, an identification of the Bonds or portions thereof to be redeemed, any conditions to such redemption and that on the redemption date, if all conditions, if any, to such redemption have been satisfied, such Bond shall become due and payable.

Any notice given as provided in the Indenture shall be conclusively presumed to have been duly given, whether or not the Owner receives such notice.

The District has the right to rescind any optional redemption or extraordinary optional redemption by written notice to the Trustee on or prior to the date fixed for redemption. Any notice of redemption shall be cancelled and annulled if for any reason funds are not available on the date fixed for redemption for the payment in full of the Bonds then called for redemption, and such cancellation shall not constitute an Event of Default under the Indenture. The Trustee shall mail notice of rescission of redemption in the same manner notice of redemption was originally provided.

With respect to any optional redemption of the Bonds, unless the Trustee has received funds sufficient to pay the Redemption Price of the Bonds to be redeemed before giving of a notice of redemption, the notice may state that the District may condition redemption on the receipt of such funds by the Trustee on or before the date fixed for the redemption, or on the satisfaction of any other prerequisites set forth in the notice of redemption. If a conditional notice of redemption is given and such prerequisites to the redemption and sufficient funds are not received, the notice shall be of no force and effect, the District shall not redeem the Bonds and the Trustee shall give notice, in the manner in which the notice of redemption was given, that the Bonds have not been redeemed.

Additional Provisions with Respect to Redemption. If less than all of the Bonds are to be redeemed pursuant to Sections to an optional, mandatory sinking fund or extraordinary mandatory redemption, Bonds shall be redeemed in minimum principal amounts of \$25,000 or any integral of \$1,000 in excess thereof by any method selected by the Trustee resulting in a random selection. Each Bond shall be treated as representing the number of Bonds that is obtained by dividing the principal amount of such Bond by the smallest Authorized Denomination for such Bond.

A portion of a single Bond of a denomination greater than an Authorized Denomination may be redeemed, but only in a principal amount equal to \$25,000 or any integral of \$1,000 in excess thereof. The Trustee shall treat each \$1,000 portion of such Bond as though it were a single bond for purposes of selection for redemption. No redemption shall result in a Bond in a denomination of less than the Authorized Denomination in effect at that time.

Upon surrender of any Bond for redemption in part, the Trustee in accordance with the Indenture, shall authenticate and deliver and exchange the Bond or Bonds in an aggregate principal amount equal to the unredeemed portion of the Bond so surrendered, such exchange being without charge.

BOOK-ENTRY ONLY SYSTEM

This section describes how ownership of the Bonds is to be transferred and how the principal of, premium, if any, and interest on the Bonds are to be paid to and credited by The Depository Trust Company ("DTC"), New York, New York, while the Bonds are registered in its nominee name. The information in this section concerning DTC and the Book-Entry-Only System has been provided by DTC for use in disclosure documents such as this Limited Offering Memorandum. The District and the Underwriter believe the source of such information to be reliable, but neither the District nor the Underwriter takes responsibility for the accuracy or completeness thereof.

The District cannot and does not give any assurance that (1) DTC will distribute payments of debt service on the Bonds, or redemption or other notices, to DTC Participants, (2) DTC Participants or others will distribute debt service payments paid to DTC or its nominee (as the registered owner of the Bonds), or redemption or other notices, to the Beneficial Owners, or that they will do so on a timely basis or (3) DTC will serve and act in the manner described in this Limited Offering Memorandum. The current rules applicable to DTC are on file with the United States Securities and Exchange Commission, and the current procedures of DTC to be followed in dealing with DTC Participants are on file with DTC.

DTC will act as securities depository for the Bonds. The Bonds will be issued as fully-registered securities registered in the name of Cede & Co. (DTC's partnership nominee) or such other name as may be requested by an authorized representative of DTC. One fully-registered security certificate will be issued for each maturity of the Bonds, each in the aggregate principal amount of such maturity, and will be deposited with DTC.

DTC, the world's largest securities depository, is a limited-purpose trust company organized under the New York Banking Law, a "banking organization" within the meaning of the New York Banking Law, a member of the Federal Reserve System, a "clearing corporation" within the meaning of the New York Uniform Commercial Code, and a "clearing agency" registered pursuant to the provisions of Section 17A of the Securities Exchange Act of 1934. DTC holds and provides asset servicing for over 3.5 million issues of U.S. and non-U.S. equity issues, corporate and municipal debt issues, and money market instruments (from over 100 countries) that DTC's participants ("Direct Participants") deposit with DTC. DTC also facilitates the post-trade settlement among Direct Participants of sales and other securities transactions in deposited securities, through electronic computerized book-entry transfers and pledges between Direct Participants' accounts. This eliminates the need for physical movement of securities certificates. Direct Participants include both U.S. and non-U.S. securities brokers and dealers, banks, trust companies, clearing corporations, and certain other organizations. DTC is a wholly-owned subsidiary of The Depository Trust & Clearing Corporation ("DTCC"). DTCC, is the holding company for DTC, National Securities Clearing Corporation and Fixed Income Clearing Corporation, all of which are registered clearing agencies. DTCC is owned by the users of its registered subsidiaries. Access to the DTC system is also available to others such as both U.S. and non-U.S. securities brokers and dealers, banks, trust companies, and clearing companies that clear through or maintain a custodial relationship with a Direct Participant, either directly or indirectly ("Indirect Participants"). DTC has a Standard & Poor's rating of "AA+." The DTC Rules applicable to its Participants are on file with the Securities and Exchange Commission.

Purchases of Bonds under the DTC system must be made by or through Direct Participants, which will receive a credit for the Bonds on DTC's records. The ownership interest of each actual purchaser of each Bond ("Beneficial Owner") is in turn to be recorded on the Direct and Indirect Participants' records. Beneficial Owners will not receive written confirmation from DTC of their purchase. Beneficial Owners are, however, expected to receive written confirmations providing details of the transaction, as well as periodic statements of their holdings, from the Direct or Indirect Participant through which the Beneficial Owner entered into the transaction. Transfers of ownership interests in the Bonds are to be accomplished by entries made on the books of Direct and Indirect Participants acting on behalf of Beneficial Owners. Beneficial Owners will not receive certificates representing their ownership interests in Bonds, except in the event that use of the book-entry system for the Bonds is discontinued.

To facilitate subsequent transfers, all Bonds deposited by Direct Participants with DTC are registered in the name of DTC's partnership nominee, Cede & Co., or such other name as may be requested by an authorized representative of DTC. The deposit of Bonds with DTC and their registration in the name of Cede & Co. or such other DTC nominee do not affect any change in beneficial ownership. DTC has no knowledge of the actual Beneficial Owners of the Bonds; DTC's records reflect

only the identity of the Direct Participants to whose accounts such Bonds are credited, which may or may not be the Beneficial Owners. The Direct and Indirect Participants will remain responsible for keeping account of their holdings on behalf of their customers.

Conveyance of notices and other communications by DTC to Direct Participants, by Direct Participants to Indirect Participants, and by Direct Participants and Indirect Participants to Beneficial Owners will be governed by arrangements among them, subject to any statutory or regulatory requirements as may be in effect from time to time. Beneficial Owners of Bonds may wish to take certain steps to augment the transmission to them of notices of significant events with respect to the Bonds, such as redemptions, tenders, defaults, and proposed amendments to the Bond documents. For example, Beneficial Owners of Bonds may wish to ascertain that the nominee holding the Bonds for their benefit has agreed to obtain and transmit notices to Beneficial Owners. In the alternative, Beneficial Owners may wish to provide their names and addresses to the registrar and request that copies of notices be provided directly to them.

Redemption notices shall be sent to DTC. If less than all Bonds of the same maturity are being redeemed, DTC's practice is to determine by lot the amount of the interest of each Direct Participant of such maturity to be redeemed.

Neither DTC nor Cede & Co. (nor any other DTC nominee) will consent or vote with respect to Bonds unless authorized by a Direct Participant in accordance with DTC's Procedures. Under its usual procedures, DTC mails an Omnibus Proxy to the District as soon as possible after the record date. The Omnibus Proxy assigns Cede & Co.'s consenting or voting rights to those Direct Participants to whose accounts Bonds are credited on the record date (identified in a listing attached to the Omnibus Proxy).

Principal, interest and all other payments on the Bonds will be made to Cede & Co., or such other nominee as may be requested by an authorized representative of DTC. DTC's practice is to credit Direct Participants' accounts upon DTC's receipt of funds and corresponding detail information from the District or Paying Agent/Registrar, on the payment date in accordance with their respective holdings shown on DTC's records. Payments by Participants to Beneficial Owners will be governed by standing instructions and customary practices, as is the case with securities held for the accounts of customers in bearer form or registered in "street name," and will be the responsibility of such Participant and not of DTC nor its nominee, the Trustee, the Paying Agent/Registrar, or the District, subject to any statutory or regulatory requirements as may be in effect from time to time. Payment of principal, interest and payments to Cede & Co. (or such other nominee as may be requested by an authorized representative of DTC) is the responsibility of the Trustee, the Paying Agent/Registrar or the District, disbursement of such payments to Direct Participants will be the responsibility of DTC, and disbursement of such payments to the Beneficial Owners will be the responsibility of Direct and Indirect Participants.

DTC may discontinue providing its services as securities depository with respect to the Bonds at any time by giving reasonable notice to the District or the Trustee. Under such circumstances, in the event that a successor securities depository is not obtained, Bond certificates are required to be printed and delivered.

The District may decide to discontinue use of the system of book-entry transfers through DTC (or a successor securities depository). In that event, Bond certificates will be printed and delivered. Thereafter, Bond certificates may be transferred and exchanged as described in the Indenture.

The information in this section concerning DTC and DTC's book-entry system has been obtained from sources that the District believes to be reliable, but none of the District, the District's Financial Advisor or the Underwriter take any responsibility for the accuracy thereof.

NONE OF THE DISTRICT, THE TRUSTEE, THE PAYING AGENT, THE DISTRICT'S FINANCIAL ADVISOR OR THE UNDERWRITER WILL HAVE ANY RESPONSIBILITY OR OBLIGATION TO THE DTC PARTICIPANTS OR THE PERSONS FOR WHOM THEY ACT AS NOMINEE WITH RESPECT TO THE PAYMENTS TO OR THE PROVIDING OF NOTICE FOR THE DTC PARTICIPANTS, THE INDIRECT PARTICIPANTS OR THE BENEFICIAL OWNERS OF THE BONDS. THE DISTRICT CANNOT AND DOES NOT GIVE ANY ASSURANCES THAT DTC, THE DTC PARTICIPANTS OR OTHERS WILL DISTRIBUTE PAYMENTS OF PRINCIPAL OF OR INTEREST ON THE BONDS PAID TO DTC OR ITS NOMINEE, AS THE REGISTERED OWNER, OR PROVIDE ANY NOTICES TO THE BENEFICIAL OWNERS OR THAT THEY WILL DO SO ON A TIMELY BASIS, OR THAT DTC WILL ACT IN THE MANNER DESCRIBED IN THIS LIMITED OFFERING MEMORANDUM. THE CURRENT RULES APPLICABLE TO

DTC ARE ON FILE WITH THE SECURITIES AND EXCHANGE COMMISSION, AND THE CURRENT PROCEDURES OF DTC TO BE FOLLOWED IN DEALING WITH DTC PARTICIPANTS ARE ON FILE WITH DTC.

LIMITATIONS APPLICABLE TO INITIAL PURCHASERS

Each initial purchaser is advised that the Bonds being offered pursuant to this Limited Offering Memorandum are being offered and sold only to "accredited investors" as defined in Rule 501 of Regulation D promulgated under the Securities Act of 1933 and "qualified institutional buyers" as defined in Rule 144A promulgated under the Securities Act of 1933. Each initial purchaser of the Bonds (each, an "Investor") will be deemed to have acknowledged, represented and warranted to the District as follows:

- 1) The Investor has authority and is duly authorized to purchase the Bonds and any other instruments and documents required to be executed by the Investor in connection with the purchase of the Bonds.
- 2) The Investor is an "accredited investor" under Rule 501 of Regulation D of the Securities Act or a "qualified institutional buyer" under Rule 144A of the Securities Act, and therefore, has sufficient knowledge and experience in financial and business matters, including purchase and ownership of municipal and other tax-exempt obligations, to be able to evaluate the risks and merits of the investment represented by the Bonds.
- 3) The Bonds are being acquired by the Investor for investment and not with a view to, or for resale in connection with, any distribution of the Bonds, and the Investor intends to hold the Bonds solely for its own account for investment purposes and for an indefinite period of time, and does not intend at this time to dispose of all or any part of the Bonds. However, the Investor may sell at any time the Investor deems appropriate. The Investor understands that it may need to bear the risks of this investment for an indefinite time, since any sale prior to maturity may not be possible.
- 4) The Investor understands that the Bonds are not registered under the Securities Act and that such registration is not legally required as of the date hereof; and further understands that the Bonds (a) are not being registered or otherwise qualified for sale under the "Blue Sky" laws and regulations of any state, (b) will not be listed in any stock or other securities exchange, and (c) will not carry a rating from any rating service.
- 5) The Investor acknowledges that it has either been supplied with or been given access to information, including financial statements and other financial information, and the Investor has had the opportunity to ask questions and receive answers from knowledgeable individuals concerning the District, the Phase #1A-1B Improvements, the Bonds, the security therefor, and such other information as the Investor has deemed necessary or desirable in connection with its decision to purchase the Bonds (collectively, the "Investor Information"). The Investor has received a copy of this Limited Offering Memorandum relating to the Bonds. The Investor acknowledges that it has assumed responsibility for its review of the Investor Information and it has not relied upon any advice, counsel, representation or information from the District in connection with the Investor's purchase of the Bonds. The Investor agrees that none of the District, its Board of Directors, officers, or employees shall have any liability to the Investor whatsoever for, or in connection with the Investor's decision to purchase the Bonds except for fraud or willful misconduct, to the extent permitted by law. For the avoidance of doubt, it is acknowledged that the Underwriter is not deemed an officer or employee of the District.
- 6) The Investor acknowledges that the obligations of the District under the Indenture are special, limited obligations payable solely from amounts paid to the District pursuant to the terms of the Indenture and the District shall not be directly or indirectly or contingently or morally obligated to use any other money or assets of the District for amounts due under the Indenture. The Investor understands that the Bonds are not secured by any pledge of any money received or to be received from taxation by the District, the City, the State of Texas (the "State") or any political subdivision or taxing district thereof; that the Bonds will never represent or constitute a general obligation or a pledge of the faith and credit of the District, the State or any political subdivision thereof; that no right will exist to have taxes levied by the State or any political subdivision thereof for the payment of principal of and interest on the Bonds; and that the liability of the District and the State with respect to the Bonds is subject to further limitations as set forth in the Indenture.

- 7) The Investor has made its own inquiry and analysis with respect to the Bonds and the security therefor. The Investor is aware that the development of the District involves certain economic and regulatory variables and risks that could adversely affect the security for the Bonds.
- 8) The Investor acknowledges that the sale of the Bonds to the Investor is made in reliance upon the certifications, representations and warranties described in items 1-7 above.

SECURITY FOR THE BONDS

General

THE BONDS ARE SPECIAL OBLIGATIONS OF THE DISTRICT PAYABLE SOLELY FROM THE PLEDGED REVENUES AND OTHER FUNDS COMPRISING THE TRUST ESTATE, AS AND TO THE EXTENT PROVIDED IN THE INDENTURE. THE BONDS DO NOT GIVE RISE TO A CHARGE AGAINST THE GENERAL CREDIT OR TAXING POWER OF THE DISTRICT OR THE CITY AND ARE PAYABLE SOLELY FROM THE SOURCES IDENTIFIED IN THE INDENTURE. THE OWNERS OF THE BONDS SHALL NEVER HAVE THE RIGHT TO DEMAND PAYMENT THEREOF OUT OF ANY FUNDS OF THE DISTRICT OTHER THAN THE PLEDGED REVENUES, AS AND TO THE EXTENT PROVIDED IN THE INDENTURE. NO OWNER OF THE BONDS SHALL HAVE THE RIGHT TO DEMAND ANY EXERCISE OF THE DISTRICT'S OR THE CITY'S TAXING POWER TO PAY THE PRINCIPAL OF THE BONDS OR THE INTEREST OR REDEMPTION PREMIUM, IF ANY, THEREON. THE DISTRICT SHALL HAVE NO LEGAL OR MORAL OBLIGATION TO PAY THE BONDS OUT OF ANY FUNDS OF THE DISTRICT OTHER THAN THE PLEDGED REVENUES.

The principal of, premium, if any, and interest on the Bonds are secured by a pledge of and a lien upon the pledged revenues (the "Pledged Revenues"), consisting primarily of Contract Revenues received by the District pursuant to the Interlocal Agreement from Assessments levied against the assessable parcels or lots within Phase #1A-1B of the City PID and other funds comprising the Trust Estate, all to the extent and upon the conditions described herein and in the Indenture. See "THE INTERLOCAL AGREEMENT" and "THE REIMBURSEMENT AGREEMENTS." In accordance with the PID Act, the City has caused the preparation of a Service and Assessment Plan (as may be amended and supplemented, the "Service and Assessment Plan"), which describes the special benefit received by the property within Phase #1A-1B of the City PID, provides the basis and justification for the determination of special benefit on such property and establishes the methodology for the levy of Assessments. It is expected that the City will approve the Service and Service and Assessment Plan and levy the Assessments on October 12, 2021. The Service and Assessment Plan is reviewed and updated annually for the purpose of determining the annual budget for improvements and the Annual Installments (as defined below) of Assessment Plan is the result of the discretionary exercise by the City of the assessment methodology set forth in the Service and Assessment Plan is the result of the discretionary exercise by the City Council of its legislative authority and governmental powers and is conclusive and binding on all current and future landowners within the Phase #1A-1B of the City PID. See "APPENDIX E — Form of Service and Assessment Plan."

Pledged Revenues

Pursuant to the Indenture, Pledged Revenues are the sum of (i) Contract Revenues and (ii) moneys held in any of the Pledged Funds. "Contract Revenues" means the revenues received by the District pursuant to the Interlocal Agreement from Assessment Revenues resulting from the City's collection of Assessments and Annual Installments for the Assessed Parcels in the City PID. See "THE INTERLOCAL AGREEMENT" and "THE REIMBURSEMENT AGREEMENTS." Pursuant to the Service and Assessment Plan, "Annual Installments" means, with respect to each Assessed Parcel, each annual payment of: (i) the Assessments including both principal and interest, as shown on the Assessment Roll, or in an Annual Service Plan Update, and calculated as provided in the Service and Assessment Plan, and (ii) the Administrative Expenses. The District will covenant in the Indenture that it will take and pursue all actions permissible under Applicable Laws and the Interlocal Agreement to cause the Contract Payments to be paid and the liens thereon enforced continuously, in the manner and to the maximum extent permitted by Applicable Laws and the Interlocal Agreement, and to cause no reduction, abatement or exemption in the Contract Payments. See "— Pledged Revenue Fund," "APPENDIX B — Form of Indenture" and "APPENDIX E — Form of Service and Assessment Plan."

The PID Act provides that the Assessments (including any reassessment, with interest, the expense of collection and reasonable attorney's fees, if incurred) are a first and prior lien (the "Assessment Lien") against the property assessed, superior

to all other liens or claims, except liens and claims by the State, counties, school districts, or municipalities for ad valorem taxes and are a personal liability of and charge against the owners of property, regardless of whether the owners are named. Pursuant to the PID Act, the Assessment Lien will be effective from the date of the Assessment Ordinance until the Assessments are paid (or otherwise discharged), and is enforceable by the City in the same manner that an ad valorem property tax levied against real property may be enforced by the City. See "ASSESSMENT PROCEDURES" herein. If homestead rights are properly claimed by a property owner prior to the attachment of the Assessment Lien, the Assessment Lien may not be foreclosed upon; however, any unpaid Assessment or Annual Installment will be an unsecured personal liability of such property owner. It is expected that on the date of adoption of the Assessment Ordinance, no such homestead rights will be claimed on property within the Phase #1A-1B of the City PID.

Perfected Security Interest

Chapter 1208, Texas Government Code, applies to the issuance of the Bonds and the pledge of the Pledged Revenues and such pledge is valid, effective, and perfected. The District will covenant in the Indenture that should Texas law be amended at any time while the Bonds are Outstanding such that the pledge of the Pledged Revenues granted by the District under the Indenture is to be subject to the filing requirements of Texas Business and Commerce Code, Chapter 9, as amended, then in order to preserve to the registered owners of the Bonds the perfection of the security interest in said pledge, the District agrees to take such measures as it determines are reasonable and necessary under Texas law to comply with the applicable provisions of Texas Business and Commerce Code, Chapter 9, as amended, and enable a filing to perfect the security interest in said pledge to occur. See "APPENDIX B — Form of Indenture."

Pledged Revenue Fund

The District has created under the Indenture a Pledged Revenue Fund to be held by the Trustee. Upon receipt thereof, while the Bonds are outstanding, and beginning with the first year in which the Contract Revenues are received, the District shall transfer to the Trustee the Contract Revenues for deposit into the Pledged Revenue Fund. Such Pledged Revenues shall be (a) *first*, deposited to the Bond Pledged Revenue Account of the Pledged Revenue Fund in an amount sufficient to pay debt service, including Sinking Fund Installments, on the Bonds next coming due, (b) *second*, deposited to the Reserve Account of the Reserve Fund in an amount necessary to cause the amount on deposit therein to equal the Reserve Account Requirement, and (c) *third*, to pay other costs permitted or authorized by the PID Act.

From time to time as needed to pay the obligations relating to the Bonds, but no later than five business days before each Interest Payment Date, the Trustee shall withdraw from the Bond Pledged Revenue Account of the Pledged Revenue Fund, and transfer to the Principal and Interest Account of the Bond Fund, an amount, taking into account any amounts then on deposit in such Principal and Interest Account and any expected transfers from the Capitalized Interest Account to the Principal and Interest Account, such that the amount on deposit in the Principal and Interest Account equals the principal (including any Sinking Fund Installments) and interest due on the Bonds on the next Interest Payment Date.

If, after the foregoing transfers and any transfer from the Reserve Fund (as described under "Reserve Fund" below), there are insufficient funds to make the payments provided in the preceding paragraph, the Trustee shall apply the available funds in the Principal and Interest Account first to the payment of interest on, then to the payment of principal of (including any Sinking Fund Installments) the Bonds.

Notwithstanding the deposits in *first* through *third* above, the Trustee shall deposit Contract Revenues derived from Prepayments, and identified as such by the Administrator, to the Pledged Revenue Fund and as soon as practicable after such deposit shall transfer such Contract Revenues to the Redemption Fund.

Notwithstanding the deposits in *first* through *third* above, the Trustee shall deposit Contract Revenues derived from Foreclosure Proceeds, and identified as such by the Administrator, to the Pledged Revenue Fund and as soon as practicable after such deposit shall transfer such Contract Revenues first to the Reserve Account of the Reserve Fund to restore any transfers from the Reserve Fund made with respect to the Assessed Parcel or Assessed Parcels to which the Foreclosure Proceeds relate, and second to the Redemption Fund.

After satisfaction of the requirement to provide for the payment of the principal of and interest on the Bonds and to fund any deficiency that may exist in the Reserve Account of the Reserve Fund, the Trustee, at the direction of the District and

the City, may apply any Pledged Revenues remaining for any lawful purpose for which Pledged Revenues may be used under the PID Act.

Bond Fund

On each Interest Payment Date, the Trustee shall withdraw from the Principal and Interest Account and transfer to the Paying Agent/Registrar the principal (including any Sinking Fund Installments) and interest then due and payable on the Bonds, less any amount to be used to pay interest on the Bonds on such Interest Payment Date from the Capitalized Interest Account as provided in the Indenture.

If amounts in the Principal and Interest Account are insufficient for the purposes set forth in the preceding paragraph above, the Trustee shall withdraw from the Reserve Fund, as provided in the Indenture, amounts to cover the amount of such insufficiency. Amounts so withdrawn from the Reserve Fund shall be deposited in the Principal and Interest Account and transferred to the Paying Agent/Registrar.

Moneys in the Capitalized Interest Account shall be used for the payment of interest on the Bonds on the following dates and in the following amounts:

<u>Date</u>	<u>Amount</u>
March 15, 2022	\$
September 15, 2022	\$
March 15, 2023	\$
September 15, 2023	\$

Any amounts on deposit in the Capitalized Interest Account after the payment of interest on the dates and in the amounts listed above shall be transferred to the Phase #1A-1B Improvements Account of the Project Fund, or if the Phase #1A-1B Improvements Account of the Project Fund has been closed pursuant to the Indenture, such amounts shall be transferred to the Redemption Fund to be used to redeem Bonds and the Capitalized Interest Account shall be closed.

Project Fund

Any funds received at Closing pursuant to the Phase #1A Construction, Funding and Acquisition Agreement and the Phase #1B Construction, Funding and Acquisition Agreement shall be applied as provided therein.

Disbursements from the Costs of Issuance Account of the Project Fund shall be made by the Trustee to pay costs of issuance of the Bonds pursuant to the instructions on the memorandum to be issued as of the Closing Date.

Funds in the Phase #1A Improvements Account and the Phase #1A Developer Improvement Account shall be used to the Phase #1A Costs. Disbursements from the Phase #1A Improvements Account or the Phase #1A Developer Improvement Account to pay Phase #1A Costs shall be made by the Trustee upon receipt by the Trustee of a properly executed and completed Certification for Payment. The Trustee shall disburse amounts first from the Phase #1A Improvements Account, and second, upon depletion of the Phase #1A Improvements Account, from the Phase #1A Developer Improvement Account, to pay Phase #1A Costs as provided in the Phase #1A Construction, Funding and Acquisition Agreement. Each properly executed and completed Certification for Payment shall set forth the amount of the Phase #1A Costs to be paid from the Phase #1A Improvements Account and the Phase #1A Developer Improvement Account.

Funds in the Phase #1B Improvements Account and the Phase #1B Developer Improvement Account shall be used to the Phase #1B Costs. Disbursements from the Phase #1B Improvements Account or the Phase #1B Developer Improvement Account to pay Phase #1B Costs shall be made by the Trustee upon receipt by the Trustee of a properly executed and completed Certification for Payment. The Trustee shall disburse amounts first from the Phase #1B Improvements Account, and second, upon depletion of the Phase #1B Improvements Account, from the Phase #1B Developer Improvement Account, to pay Phase #1B Costs as provided in the Phase #1B Construction, Funding and Acquisition Agreement. Each properly executed and completed Certification for Payment shall set forth the amount of the Phase #1B Costs to be paid from the Phase #1B Improvements Account and the Phase #1B Developer Improvement Account.

If the District Representative determines in his or her sole discretion that amounts then on deposit in the Phase #1A Improvements Account or the Phase #1B Improvements Account of the Project Fund, as applicable, are not expected to be expended for purposes of the thereof due to the abandonment, or constructive abandonment, of the Phase #1A Improvements or the Phase #1B Improvements such that, in the opinion of the District Representative, it is unlikely that the amounts in the Phase #1A Improvements Account or the Phase #1B Improvements Account of the Project Fund, as applicable, will ever be expended for the purposes of the Phase #1A Improvements Account or the Phase #1B Improvements Account of the Project Fund, as applicable, the District Representative shall file a District Order, approved in writing by the City, with the Trustee which identifies the amounts then on deposit in the Phase #1A Improvements Account or the Phase #1B Improvements Account of the Project Fund, as applicable, that are not expected to be used for purposes of the Phase #1A Improvements Account or the Phase #1B Improvements Account or the Phase #1B Improvements Account of the Project Fund, as applicable, shall be transferred, at the election of the District, to the Redemption Fund to redeem Bonds on the earliest practicable date after notice of redemption has been provided in accordance with the Indenture.

Upon the filing of a District Order stating that all Phase #1A-1B Improvements have been completed and that (i) all Phase #1A Costs and Phase #1B Costs have been paid, or (ii) that any such Phase #1A Costs are not required to be paid from the Phase #1A Improvements Account and Phase #1B Costs are not required to be paid from Phase #1B Improvements Account of the Project Fund, the Trustee shall transfer the amount, if any, remaining within the Project Fund to the Bond Fund or the Redemption Fund, as directed by a District Order filed with the Trustee, and the Project Fund shall be closed. If the Phase #1A Improvements Account or the Phase #1B Improvements Account of the Project Fund, as applicable, is closed as provided above, the Trustee shall transfer any remaining amount in the Phase #1A Developer Improvement Account to the Phase #1B Developer, as applicable, and shall close the Phase #1A Developer Improvement Account or the Phase #1B Developer Improvement Account, as applicable.

Upon a determination by the District Representative that all costs of issuance of the Bonds have been paid, any amounts remaining in the Costs of Issuance Account shall be transferred to the Phase #1A Improvements Account or the Phase #1B Improvements Account of the Project Fund, as applicable, and used to pay Costs or to the Principal and Interest Account of the Bond Fund and used to pay interest on the Bonds, as directed by the District in a District Order filed with the Trustee, and the Costs of Issuance Account shall be closed.

Reserve Fund

Pursuant to the Indenture, a Reserve Account will be created within the Reserve Fund for the benefit of the Bonds and held by the Trustee and will be funded with proceeds of the Bonds in the amount of the Reserve Account Requirement. Pursuant to the Indenture, the "Reserve Account Requirement" for the Bonds shall be an amount equal to the least of (i) Maximum Annual Debt Service on the Bonds as of their date of issuance, (ii) 125% of average Annual Debt Service on the Bonds as of their date of issuance, or (iii) 10% of the proceeds of the Bonds; provided, however, that such amount shall be reduced by the amount of any transfers made in connection with an extraordinary optional redemption or an extraordinary mandatory redemption, and provided further that as a result of an optional redemption of the Bonds, the Reserve Account Requirement shall be reduced by a percentage equal to the pro rata amount of Bonds redeemed by such optional redemption divided by the total amount of the Outstanding Bonds prior to such redemption. As of the date of delivery of the Bonds, the Reserve Account Requirement is \$, which is the Maximum Annual Debt Service on the Bonds as of the date of issuance.

Whenever a transfer is made from the Reserve Fund to the Bond Fund due to a deficiency in the Bond Fund as provided in the Indenture, the Trustee shall provide written notice thereof to the District, specifying the amount withdrawn and the source of said funds.

Whenever Bonds are to be redeemed with the proceeds of Contract Revenues derived from Prepayments pursuant to the Indenture, a proportionate amount in the Reserve Account of the Reserve Fund, as directed by the District Representative, shall be transferred on the Business Day prior to the redemption date by the Trustee to the Redemption Fund to be applied to the redemption of the Bonds. The amount so transferred from the Reserve Account of the Reserve Fund shall be equal to a percentage of the amount of the Bonds redeemed with such percentage equal to the lesser of: (i) the amount required to be in the Reserve Account of the Reserve Fund, as a percentage of the Outstanding Bonds prior to the redemption, and (ii) the amount actually in the Reserve Account of the Reserve Fund, as a percentage of the Outstanding Bonds prior to the redemption.

Whenever, on any Interest Payment Date, or on any other date at the written request of a District Representative, the amount in the Reserve Account exceeds the Reserve Account Requirement, the Trustee shall provide written notice to the District Representative of the amount of the excess. Such excess shall be transferred to the Principal and Interest Account to be used for the payment of interest on the Bonds on the next Interest Payment Date in accordance with the Indenture, unless within thirty (30) days of such notice to the District Representative, the Trustee receives a District Order instructing the Trustee to apply such excess: (i) to pay amounts due under the Indenture or (ii) to the Phase #1A-1B Improvements Account of the Project Fund if such application and the expenditure of funds is expected to occur within three years of the date of the Indenture if the excess is proceeds of the Bonds.

Whenever, on any principal payment date or Interest Payment Date, the amount on deposit in the Bond Fund is insufficient to pay the debt service on the Bonds due on such date, the Trustee shall transfer from the Reserve Account of the Reserve Fund to the Bond Fund the amounts necessary to cure such deficiency. At the final maturity of the Bonds, the amount on deposit in the Reserve Account shall be transferred to the Redemption Fund and applied to the payment of the principal of and interest due on the Bonds.

At final maturity of the Bonds, the amount on deposit in the Reserve Fund shall be transferred to the Redemption Fund and applied to the payment of the Bonds.

Redemption Fund

The Trustee shall cause to be deposited to the Redemption Fund from the Bond Pledged Revenue Account of the Pledged Revenue Fund an amount sufficient to redeem Bonds on the dates specified for redemptions as provided in the Indenture. Amounts on deposit in the Redemption Fund shall be used and withdrawn by the Trustee to redeem Bonds as provided in the Indenture.

Administrative Fund

The District has created under the Indenture an Administrative Fund held by the Trustee. Upon receipt, the District shall transfer to the Trustee, for deposit to the Administrative Fund the portion of the Contract Revenues allocated each year to pay the Administrative Expenses as set forth in the Service and Assessment Plan. See "APPENDIX C — Form of Service and Assessment Plan."

THE ADMINISTRATIVE FUND SHALL NOT BE PART OF THE TRUST ESTATE AND SHALL NOT BE SECURITY FOR THE BONDS.

Defeasance

All Outstanding Bonds shall prior to the Stated Maturity or redemption date thereof be deemed to have been paid and to no longer be deemed Outstanding if (i) in case any such Bonds are to be redeemed on any date prior to their Stated Maturity, the Trustee shall have given notice of redemption on said date as provided in the Indenture, (ii) there shall have been deposited with the Trustee either moneys in an amount which shall be sufficient, or Defeasance Securities the principal of and the interest on which when due will provide moneys which, together with any moneys deposited with the Trustee at the same time, shall be sufficient to pay when due the principal of and interest on of the Bonds to become due on such Bonds on and prior to the redemption date or Stated Maturity thereof, as the case may be, (iii) the Trustee shall have received a report by an independent certified public accountant selected by the District verifying the sufficiency of the moneys or Defeasance Securities deposited with the Trustee to pay when due the principal of and interest on of the Bonds to become due on such Bonds on and prior to the redemption date or Stated Maturity thereof, as the case may be, and (iv) if the Bonds are then rated, the Trustee shall have received written confirmation from each rating agency then rating the Bonds that such deposit will not result in the reduction or withdrawal of the rating on the Bonds. Neither Defeasance Securities nor moneys so deposited with the Trustee nor principal or interest payments on any such Defeasance Securities shall be withdrawn or used for any purpose other than, and shall be held in trust for, the payment of the principal of and interest on the Bonds and shall not be part of the Trust Estate. Any cash received from such principal of and interest on such Defeasance Securities deposited with the Trustee, if not then needed for such purpose, shall be reinvested in Defeasance Securities as directed by the District maturing at times and in amounts sufficient to pay when due the principal of and interest on the Bonds on and prior to such redemption date or Stated Maturity thereof, as the case may be. Any payment for Defeasance Securities purchased for the purpose of reinvesting cash as aforesaid shall be made only against delivery of such Defeasance Securities.

"Defeasance Securities" means Investment Securities then authorized by applicable law for the investment of funds to defease public securities. "Investment Securities" means those authorized investments described in the Public Funds Investment Act, Chapter 2256, Texas Government Code, as amended; and provided further investments are, at the time made, included in and authorized by the District's official investment policy as approved by the Board of Directors from time to time. Under current State law, Investment Securities that are authorized for the investment of funds to defease public securities are (a) direct, noncallable obligations of the United States of America, including obligations that are unconditionally guaranteed by the United States of America; (b) noncallable obligations of an agency or instrumentality of the United States, including obligations that are unconditionally guaranteed or insured by the agency or instrumentality, and that, on the date the governing body of the District adopts or approves the proceedings authorizing the issuance of refunding bonds, are rated as to investment quality by a nationally recognized investment rating firm not less than "AAA" or its equivalent; and (c) noncallable obligations of a state or an agency or a county, municipality, or other political subdivision of a state that have been refunded and that, on the date the governing body of the District adopts or approves the proceedings authorizing the issuance of refunding bonds, are rated as to investment quality by a nationally recognized investment rating firm not less than "AAA" or its equivalent.

There is no assurance that the current law will not be changed in a manner which would permit investments other than those described above to be made with amounts deposited to defease the Bonds. Because the Indenture does not contractually limit such investments, Owners may be deemed to have consented to defeasance with such other investments, notwithstanding the fact that such investments may not be of the same investment quality as those currently permitted under State law. There is no assurance that the ratings for U.S. Treasury securities used as Defeasance Securities or that for any other Defeasance Security will be maintained at any particular rating category

Events of Default

Each of the following occurrences or events shall be and is hereby declared to be an "Event of Default," under the Indenture:

- 1. The failure of the District to deposit the Pledged Revenues to the Bond Pledged Revenue Account of the Pledged Revenue Fund;
- 2. The failure of the District to enforce its right to receive Contract Payments pursuant to the Interlocal Agreement;
- 3. The failure to make payment of the principal of or interest on any of the Bonds when the same becomes due and payable and such failure is not remedied within thirty (30) days; provided, however, that the payments are to be made only from Pledged Revenues or other funds currently available in the Pledged Funds and available to the District to make the payments; and
- 4. Default in the performance or observance of any covenant, agreement or obligation of the District under the Indenture and the continuation thereof for a period of sixty (60) days after written notice to the District by the Trustee, or by the Owners of at least 51% of the aggregate outstanding principal of the Bonds with a copy to the Trustee, specifying such default and requesting that the failure be remedied.

Notwithstanding the foregoing, nothing in the Indenture will be viewed to be an Event of Default if it is in violation of any applicable state law or court order.

Remedies in Event of Default

Upon the happening and continuance of any of the Events of Default described above, the Trustee, upon the direction of Owners of at least 51% of the aggregate outstanding principal of the Bonds, may proceed against the District for the purpose of protecting and enforcing the rights of the Owners under the Indenture, by action seeking mandamus or by other suit, action, or special proceeding in equity or at law, in any court of competent jurisdiction, for any relief to the extent permitted by Applicable Laws, including, but not limited to, the specific performance of any covenant or agreement contained in the Indenture, or injunction; provided, however, that no action for money damages against the District may be sought or will be permitted.

THE PRINCIPAL OF THE BONDS SHALL NOT BE SUBJECT TO ACCELERATION UNDER ANY CIRCUMSTANCES.

If the assets of the Trust Estate are sufficient to pay all amounts due with respect to all Outstanding Bonds, in the selection of Trust Estate assets to be used in the payment of Bonds due in an Event of Default, the District shall determine, in its absolute discretion, and shall instruct the Trustee by District Order, which Trust Estate assets shall be applied to such payment and shall not be liable to any Owner or other Person by reason of such selection and application. In the event that the District shall fail to deliver to the Trustee such District Order, the Trustee shall select and liquidate or sell Trust Estate assets as provided in the following paragraph, and shall not be liable to any Owner, or other Person, or the District by reason of such selection, liquidation or sale.

Whenever moneys are to be applied pursuant to an Event of Default, irrespective of and whether other remedies authorized under the Indenture shall have been pursued in whole or in part, the Trustee may cause any or all of the assets of the Trust Estate, including Investment Securities, to be sold. The Trustee may so sell the assets of the Trust Estate and all right, title, interest, claim and demand thereto and the right of redemption thereof, in one or more parts, at any such place or places, and at such time or times and upon such notice and terms as the Trustee may deem appropriate and as may be required by law and apply the proceeds thereof in accordance with the provisions of the Indenture. Upon such sale, the Trustee may make and deliver to the purchaser or purchasers a good and sufficient assignment or conveyance for the same, which sale shall be a perpetual bar both at law and in equity against the District and all other Persons claiming such properties. No purchaser at any sale shall be bound to see to the application of the purchase money proceeds thereof or to inquire as to the authorization, necessity, expediency, or regularity of any such sale. Nevertheless, if so requested by the Trustee, the District shall ratify and confirm any sale or sales by executing and delivering to the Trustee or to such purchaser or purchasers all such instruments as may be necessary or, in the judgment of the Trustee, proper for the purpose which may be designated in such request.

Restriction on Owner's Actions

No Owner shall have any right to institute any action, suit or proceeding at law or in equity for the enforcement of the Indenture or for the execution of any trust thereof or any other remedy under the Indenture, unless (i) a default has occurred and is continuing of which the Trustee has been notified in writing, (ii) such default has become an Event of Default and the Owners of 25% of the aggregate principal amount of the Bonds then Outstanding have made written request to the Trustee and offered it reasonable opportunity either to proceed to exercise the powers hereinbefore granted or to institute such action, suit or proceeding in its own name, (iii) the Owners have furnished to the Trustee indemnity as provided in the Indenture, (iv) the Trustee has for 60 days after such notice failed or refused to exercise the powers hereinbefore granted, or to institute such action, suit, or proceeding in its own name, (v) no direction inconsistent with such written request has been given to the Trustee during such 60-day period by the Owners of a majority of the aggregate principal amount of the Bonds then Outstanding, and (vi) notice of such action, suit, or proceeding is given to the Trustee; however, no one or more Owners of the Bonds shall have any right in any manner whatsoever to affect, disturb, or prejudice the Indenture by its, his or their action or to enforce any right under the Indenture except in the manner provided herein, and that all proceedings at law or in equity shall be instituted and maintained in the manner provided herein and for the equal benefit of the Owners of all Bonds then Outstanding. The notification, request and furnishing of indemnity set forth above shall, at the option of the Trustee, be conditions precedent to the execution of the powers and trusts of the Indenture and to any action or cause of action for the enforcement of the Indenture or for any other remedy under the Indenture.

Subject to provisions of the Indenture with respect to certain liabilities of the District, nothing in the Indenture shall affect or impair the right of any Owner to enforce, by action at law, payment of any Bond at and after the maturity thereof, or on the date fixed for redemption or the obligation of the District to pay each Bond issued thereunder to the respective Owners thereof at the time and place, from the source and in the manner expressed therein and in the Bonds.

In case the Trustee or any Owners of Bonds shall have proceeded to enforce any right under the Indenture and such proceedings shall have been discontinued or abandoned for any reason or shall have been determined adversely to the Trustee or any Owners of Bonds, then and in every such case the District, the Trustee and the Owners of Bonds shall be restored to their former positions and rights thereunder, and all rights, remedies and powers of the Trustee shall continue as if no such proceedings had been taken.

Application of Revenues and Other Moneys After Event of Default

All moneys, securities, funds and Pledged Revenues and the income therefrom received by the Trustee pursuant to any right given or action taken under the provisions of the Indenture with respect to Events of Default shall, after payment of the cost and expenses of the proceedings resulting in the collection of such amounts, the expenses (including Trustee's counsel), liabilities, and advances incurred or made by the Trustee and the fees of the Trustee in carrying out the Indenture, be applied by the Trustee, on behalf of the District, to the payment of interest and principal or redemption price then due on Bonds, as follows:

FIRST: To the payment to the registered owners of the Bonds entitled thereto all installments of interest then due in the direct order of maturity of such installments, and, if the amount available shall not be sufficient to pay in full any installment, then to the payment thereof ratably, according to the amounts due on such installment, to the registered owners entitled thereto, without any discrimination or preference; and

SECOND: To the payment to the registered owners entitled thereto of the unpaid principal of Outstanding Bonds, or redemption price of any Bonds which shall have become due, whether at maturity or by call for redemption, in the direct order of their due dates and, if the amounts available shall not be sufficient to pay in full all the Bonds due on any date, then to the payment thereof ratably, according to the amounts of principal due and to the registered owners entitled thereto, without any discrimination or preference.

Within 10 days of receipt of such good and available funds, the Trustee may fix a record and payment date for any payment to be made to Owners pursuant to the provisions of the Indenture.

In the event that funds are not adequate to cure an Event of Default, the available funds shall be allocated to the Bonds that are Outstanding in proportion to the quantity of Bonds that are currently due and in default under the terms of the Indenture.

The restoration of the District to its prior position after any and all Events of Default have been cured, as provided above, shall not extend to or affect any subsequent default or Event of Default under the Indenture or impair any right consequent thereon.

Investment or Deposit of Funds

Money in any fund or account established pursuant to the Indenture will be invested by the Trustee as directed by the District pursuant to a District Order filed with the Trustee at least two (2) days in advance of the making of such investment in time deposits or certificates of deposit secured in the manner required by law for public funds, or be invested in Investment Securities; provided that all such deposits and investments shall be made in such manner (which may include repurchase agreements for such investment with any primary dealer of such agreements) that the money required to be expended from any fund will be available at the proper time or times.

Obligations purchased as an investment of moneys in any Fund shall be deemed to be part of such Fund or Account, subject, however, to the requirements of the Indenture for transfer of interest earnings and profits resulting from investment of amounts in Funds and Accounts. Whenever in the Indenture any moneys are required to be transferred by the District to the Trustee, such transfer may be accomplished by transferring a like amount of Investment Securities.

Other Obligations or Other Liens; Additional Obligations

The District reserves the right, subject to the provisions contained in the Indenture, to issue Additional Obligations under other indentures, assessment orders, or similar agreements or other obligations which do not constitute or create a lien on the Trust Estate and are not payable from Pledged Revenues.

Other than Refunding Bonds issued to refund all or a portion of the Bonds, the District will not create or voluntarily permit to be created any debt, lien or charge on the Trust Estate, and, will not do or omit to do or suffer to be or omitted to be done any matter or things whatsoever whereby the lien of the Indenture or the priority thereof might or could be lost or impaired; and further covenants that it will pay or cause to be paid or will make adequate provisions for the satisfaction and discharge of all lawful claims and demands which if unpaid might by law be given precedence over or any equality with the Indenture as a lien or charge upon the Pledged Revenues or Pledged Funds; provided, however, that nothing in the Indenture shall require the

District to apply, discharge, or make provision for any such lien, charge, claim, or demand so long as the validity thereof shall be contested by it in good faith, unless thereby, in the opinion of Bond Counsel or counsel to the Trustee, the same would endanger the security for the Bonds.

Notwithstanding any contrary provisions of the Indenture, the District shall not issue additional bonds, notes, or obligations under the Indenture, secured by any pledge of or other lien or charges on the Pledged Revenues or other property of the Trust Estate pledged under the Indenture other than Refunding Bonds. The District reserves the right to issue Refunding Bonds, the proceeds of which would be utilized to refund all or any portion of the Outstanding Bonds or Outstanding Refunding Bonds and to pay all costs incident to the Refunding Bonds, as authorized by the laws of the State of Texas.

THE INTERLOCAL AGREEMENT

The Bonds are secured by the Contract Revenues to be provided pursuant to the Interlocal Agreement. Payments by the City under the Interlocal Agreement consist of the Assessment Revenues derived from collection of the Assessments in Phase #1A-1B of the City PID. Pursuant to the Interlocal Agreement, the City has agreed to continuously collect or cause to be collected Assessments levied pursuant to the Assessment Ordinance and the Service and Assessment Plan during the term of the Interlocal Agreement in the manner and to the extent permitted or required by the PID Act and any applicable law. The City will not permit a reduction, abatement, or exemption in the Assessments due on any portion of the Assessed Parcels until the Assessments related to that particular portion of the Assessed Parcels are no longer outstanding, whether as a result of payment in full, defeasance, or otherwise. The City shall collect the Assessments consistent with the requirements of the PID Act and the City's policies and standard practices applicable to the collection of the City taxes and assessments, as required by law.

The Assessment Revenues collected annually by the City will be deposited in the Phase #1A Assessment Fund and the Phase #1B Assessment Fund established pursuant to the provisions of the Interlocal Agreement and thereafter transferred to the District to pay debt service due on the Bonds. On or before February 15 of each year, the City shall withdraw from the Phase #1A Assessment Fund and the Phase #1B Assessment Fund an amount equal to all collected Assessment Revenues on deposit therein and shall pay such aggregate amount to the District.

As provided in the Interlocal Agreement, the City has agreed to use best efforts to contract with Collin County Tax-Assessor Collector for the collection of the Assessments such that the Assessments will be included on the ad valorem tax bill(s) for the Assessed Parcels and will be collected as part of and in the same manner as ad valorem taxes. All Administrative Expenses incurred by the City and Collin County shall be paid by the District, or by the Trustee on behalf of the District, in accordance with invoices submitted by the City or the Administrator to the District for such purpose from the administrative portion of the Annual Installments of the Assessments.

See APPENDIX C for the Form of Interlocal Agreement.

THE REIMBURSEMENT AGREEMENTS

The City and the District have entered into the Phase #1A Reimbursement Agreement relating to the Phase #1A Improvements. Pursuant to the Phase #1A Reimbursement Agreement, the District is entitled to receive from the City, the amount equal to the actual costs of the Phase #1A Improvements as set forth in the Service and Assessment Plan, as paid by MM Celina 294, plus interest, on the unpaid balance in accordance with the terms of the Phase #1A Reimbursement Agreement, until the expiration of the Phase #1A Assessments under the Service and Assessment Plan or the reimbursement or payment of an amount not to exceed \$9,718,212* ("Phase #1A Reimbursement Amount"), plus interest on the unpaid balance of such Phase #1A Reimbursement Amount in accordance with the terms of the Phase #1A Reimbursement Agreement.

The unpaid portion of the Phase #1A Reimbursement Amount is expected to bear interest at a rate of not less than the interest rate on the Bonds. MM Celina 294 will submit monthly draws to the District and the City pursuant to the Phase #1A Construction, Funding and Acquisition Agreement and interest on such draws will begin to accrue in accordance with the Phase #1A Reimbursement Agreement at acceptance by the District and the City of such draws, and such draws will then constitute an unpaid portion of the Phase #1A Reimbursement Amount secured by the Phase #1A Assessments. Interest on the Phase #1A Assessments securing the Phase #1A Reimbursement Agreement accrues at the same rates and continues to accrue on the unpaid principal amount of the Phase #1A Assessments for 30 years or until the Phase #1A Assessments are paid in full. In accordance with the Service and Assessment Plan, Annual Installments of the Phase #1A Assessments will be reduced to the actual amount of the principal of and interest on the unpaid the Phase #1A Reimbursement Amount due in each year. See "BONDHOLDERS RISKS - Amounts Available Under the Reimbursement Agreements Dependent on Actual Cost of Phase #1A and Phase #1B Improvements."

The Phase #1A Reimbursement Agreement is secured by and payable solely from the Phase #1A Assessments received and collected by the City and deposited in the Phase #1A Assessment Fund. No other City funds, revenue, taxes, or income of any kind shall be used to pay such amounts. The Phase #1A Reimbursement Agreement shall not, under any circumstances, give rise to or create a charge against the general credit or taxing power of the City or a debt or other obligation of the City

^{*} Preliminary; subject to change.

payable from any source other than Phase #1A Assessments received, collected and deposited into the Phase #1A Assessment Fund.

The City and the District have entered into the Phase #1B Reimbursement Agreement relating to the Phase #1B Improvements. Pursuant to the Phase #1B Reimbursement Agreement, the District is entitled to receive from the City, the amount equal to the actual costs of the Phase #1B Improvements as set forth in the Service and Assessment Plan, as paid by MM Celina 40, plus interest, on the unpaid balance in accordance with the terms of the Phase #1B Reimbursement Agreement, until the expiration of the Phase #1B Assessments under the Service and Assessment Plan or the reimbursement or payment of an amount not to exceed \$3,581,788* ("Phase #1B Reimbursement Amount"), plus interest on the unpaid balance of such Phase #1B Reimbursement Amount in accordance with the terms of the Phase #1B Reimbursement Agreement.

The unpaid portion of the Phase #1B Reimbursement Amount is expected to bear interest at a rate of not less than the interest rate on the Bonds. MM Celina 294 will submit monthly draws to the District and the City pursuant to the Phase #1B Construction, Funding and Acquisition Agreement and interest on such draws will begin to accrue in accordance with the Phase #1B Reimbursement Agreement at acceptance by the District and the City of such draws, and such draws will then constitute an unpaid portion of the Phase #1B Reimbursement Amount secured by the Phase #1B Assessments. Interest on the Phase #1B Assessments securing the Phase #1B Reimbursement Agreement accrues at the same rates and continues to accrue on the unpaid principal amount of the Phase #1B Assessments for 30 years or until the Phase #1B Assessments are paid in full. In accordance with the Service and Assessment Plan, Annual Installments of the Phase #1B Assessments will be reduced to the actual amount of the principal of and interest on the unpaid the Phase #1B Reimbursement Amount due in each year. See "BONDHOLDERS RISKS - Amounts Available Under the Reimbursement Agreements Dependent on Actual Cost of Phase #1A and Phase #1B Improvements."

The Phase #1B Reimbursement Agreement is secured by and payable solely from the Phase #1B Assessments received and collected by the City and deposited in the Phase #1B Assessment Fund. No other City funds, revenue, taxes, or income of any kind shall be used to pay such amounts. The Phase #1B Reimbursement Agreement shall not, under any circumstances, give rise to or create a charge against the general credit or taxing power of the City or a debt or other obligation of the City payable from any source other than Phase #1B Assessments received, collected and deposited into the Phase #1B Assessment Fund.

See APPENDIX D for the Forms of Reimbursement Agreements.

^{*} Preliminary; subject to change.

SOURCES AND USES OF FUNDS

The table that follows summarizes the expected sources and uses of proceeds of the Bonds:

Sources of Funds:

Principal Amount

Phase #1A Developer Deposit

Phase #1B Developer Deposit

Total Sources:

Use of Funds:

Deposit to Phase #1A Improvements Account of Project Fund

Deposit to Phase #1B Improvements Account of Project Fund

Deposit to Phase #1A Developer Improvement Account

Deposit to Phase #1B Developer Improvement Account

Deposit to Capitalized Interest Account of Bond Fund

Deposit to Reserve Account of the Reserve Fund

Deposit to Costs of Issuance Account of the Project Fund

Underwriter's Discount(1)

Total Uses:

⁽¹⁾ Includes Underwriter's Counsel's fee of \$_____.

DEBT SERVICE REQUIREMENTS

The following table sets forth the anticipated debt service requirements for the Bonds:

Fiscal Year Ending	D	.	T 1
(September 30)	<u>Principal</u>	Interest	<u>Total</u>
2022		\$	\$
2023			
2024			
2025			
2026			
2027			
2028			
2029			
2030			
2031			
2032			
2033			
2034			
2035			
2036			
2037			
2038			
2039			
2040			
2041			
2042			
2043			
2044			
2045			
2046			
2047			
2048			
2049			
2050			
2051			
Total	\$	\$	\$

OVERLAPPING TAXES AND DEBT

The land within Phase #1A-1B of the City PID has been, and is expected to continue to be, subject to taxes and assessments imposed by taxing entities other than the District and the City. Such taxes are payable in addition to the Assessments.

In addition to the Assessments and other taxes and assessments described above, each lot owner in Phase #1A-1B of the City PID will pay a maintenance and operation fee and/or a property owner's association fee to a homeowner's association (the "HOA"), which has been formed by the Master Developer. In addition to the District, and as described in the following tables, the City, Collin County, the Collin County Community College District and the Celina Independent School District may each levy ad valorem taxes or special assessments upon land in the District for payment of debt incurred by such governmental entities and/or for payment of maintenance and operations expenses. The District does not currently impose ad valorem taxes; however the District has called an election pursuant to which such taxes may be levied. See "THE DISTRICT - District Confirmation, Bond, and Powers Election to be Held November 2, 2021." The District has no control over the level of ad valorem taxes or special assessments levied by such other taxing authorities. The following table reflects the overlapping ad valorem tax rates currently levied on property located in the District.

OVERLAPPING TAX RATES*

Taxing Entity The City Collin County Collin County Community College District Celina Independent School District Total Tax Rate	Tax Year 2020 Ad Valorem Tax Rate ⁽¹⁾ \$0.6450 0.1725 0.0812 1.4832 \$2.3819
Estimated Average Annual Installment of Assessments in Phase #1A and Phase #1B of the City PID as tax rate equivalent per Equivalent Unit ⁽²⁾	<u>\$0.4440</u>
Estimated Average Annual Installment of the District Major Improvement Assessment in Phase #1A and Phase #1B as tax rate equivalent per Equivalent Unit ⁽²⁾	<u>\$0.2590</u>
Estimated Total Tax Rate and Average Annual Installment of Assessments and District Major Improvement Assessment per Equivalent Unit in the District	<u>\$3.0849</u>

⁽¹⁾ As reported by taxing entities. Per \$100 taxable appraised value.

Source: Collin Central Appraisal District

(REMAINDER OF PAGE IS INTENTIONALLY LEFT BLANK)

_

⁽²⁾ Derived from information presented in the Service and Assessment Plan. See APPENDIX E.

^{*} Preliminary; subject to change.

As noted above, Phase #1A and Phase #1B of the District includes territory located in other governmental entities that may issue or incur debt secured by the levy and collection of ad valorem taxes or special assessments. Set forth below is an overlapping debt table showing the outstanding indebtedness payable from ad valorem taxes with respect to property within the District, as of September 15, 2021 and District debt to be secured by the Assessments:

OVERLAPPING DEBT

	Gross	Estimated	Direct and
	Outstanding	Percentage	Estimated
Taxing or Assessing Entity	Debt as of 9/15/2021	Applicable ⁽¹⁾	Overlapping Debt(1)
The City PID (Assessments - The Bonds) (2)	\$13,300,000	100.00%	\$13,300,000
The District (District Assessments – Major			
Improvement Bonds) (2)	7,106,867	100.00%	7,106,867
The City (Ad Valorem Taxes)	216,480,000	1.310%	2,836,809
Collin County	526,975,000	0.023%	122,135
Collin County Community College District	514,470,000	0.023%	116,970
Celina Independent School District	<u>242,026,580</u>	1.669%	4,040,379
	<u>\$1,520,358,447</u>		<u>\$27,523,161</u>

⁽¹⁾ Based on the Appraisal (defined herein) of the District and the Tax Year 2021 net taxable assessed valuations for the taxing entities as reported by Collin Central Appraisal District.

Sources: Collin Central Appraisal District and Municipal Advisory Council of Texas

If land is devoted principally to agricultural use, a landowner can apply for an agricultural valuation on the property and pay ad valorem taxes based on the land's agricultural value. All of the property in the District is currently subject to an agricultural valuation with respect to its ad valorem taxes. It is expected that such agricultural valuation will be terminated as phases are developed.

Agricultural use includes production of crops or livestock. It also can include leaving the land idle for a government program or for normal crop or livestock rotation. If land qualified for an agricultural valuation but the land use changes to a non-agricultural use, "rollback taxes" are assessed for each of the previous 3 years in which the land received the lower agricultural valuation. The rollback tax is the difference between taxes paid on land's agricultural value and the taxes that the landowner would have paid if the land had been taxed on a higher market value plus interest charged for each year from the date on which taxes would have been due.

If the land use changes to a non-agricultural use on only a portion of a larger tract, the landowner can fence off the remaining land and maintain the agricultural valuation on the remaining land. In this scenario, the landowner would only be responsible for rollback taxes on that portion of the land for which use changed and not for the entire tract.

Under Texas law, an owner of land that is entitled to an agricultural valuation has the right to redeem such property after a tax sale for delinquent ad valorem property taxes for a period of two years after the tax sale by paying to the tax sale purchaser a 25% premium, if redeemed during the first year, or a 50% premium, if redeemed during the second year, over the purchase price paid at the tax sale and certain qualifying costs incurred by the purchaser.

It is expected that rollback taxes assessed on property within the City PID will be paid by the City PID Developers or purchasers from the City PID Developers during development of the City PID and prior to purchase of parcels or lots by homeowners.

ASSESSMENT PROCEDURES

General

As required by the PID Act, when the City determines to defray a portion of the costs of the improvements through Assessments, it must adopt an ordinance generally describing the improvements and the land within the City PID to be subject to Assessments to pay the costs therefor.

⁽²⁾ Preliminary, subject to change.

The City has caused an assessment roll to be prepared for the Phase #1A Assessments (the "Phase #1A Assessment Roll"), which Phase #1A Assessment Roll shows the land within Phase #1A of the City PID assessed, the amount of the benefit to and the Phase #1A Assessments against each lot or parcel of land and the number of Annual Installments in which the Phase #1A Assessments are divided. The City has caused an assessment roll to be prepared for the Phase #1B Assessments (the "Phase #1B Assessment Roll" and together with the Phase #1A Assessment Roll, the "Assessment Rolls"), which Phase #1B Assessment Roll shows the land within Phases #1B of the City PID assessed, the amount of the benefit to and the Phase #1B Assessments against each lot or parcel of land and the number of Annual Installments in which the Phase #1B Assessments are divided. The Assessment Rolls were be filed with the City Secretary and made available for public inspection. Statutory notice was given to the owners of the property to be assessed and a public hearing will be conducted to hear testimony from affected property owners as to the propriety and advisability of undertaking the Phase #1A-1B Improvements and funding the same with Assessments. The City is expected to levy the Assessments and adopt the Assessment Ordinance on October 12, 2021 and, after the adoption of the Assessment Ordinance, the Assessments will become legal, valid and binding liens upon the property against which the Assessments are made. On September 28, 2021, the City called a public hearing related to the levy of the Assessments on October 12, 2021.

Under the PID Act, the costs of the Phase #1A Improvements may be assessed by the City against the assessable property in the Phase #1A of the City PID so long as the special benefit conferred upon the assessed property by the Phase #1A Improvements equals or exceeds the Phase #1A Assessments. The costs of the Phase #1A Improvements may be assessed using any methodology that results in the imposition of equal shares of cost on assessed property similarly benefited. Under the PID Act, the costs of the Phase #1B Improvements may be assessed by the City against the assessable property in the Phase #1B of the City PID so long as the special benefit conferred upon the assessed property by the Phase #1B Improvements equals or exceeds the Phase #1B Assessments. The costs of the Phase #1B Improvements may be assessed using any methodology that results in the imposition of equal shares of cost on assessed property similarly benefited. The allocation of benefits and assessments to the benefitted land within Phase #1A-1B of the District is presented in the Service and Assessment Plan, which should be read in its entirety. See "APPENDIX E — Form of Service and Assessment Plan."

Assessment Methodology

The Service and Assessment Plan describes the special benefit to be received by each parcel of assessable property as a result of the Phase #1A-1B Improvements, provides the basis and justification for the determination that such special benefit exceeds the Assessments being levied, and establishes the methodology by which the City allocates the special benefit of the Phase #1A-1B Improvements allocable to Phase #1A-1B of the City PID to parcels in a manner that results in equal shares of costs being apportioned to parcels similarly benefited. As set forth in the Service and Assessment Plan, the benefits received from the Phase #1A Improvements are currently spread among the Phase #1A of the City PID to the total Equivalent Units within Phase #1A of the City PID. As set forth in the Service and Assessment Plan, the benefits received from the Phase #1B Improvements are currently spread among the Phase #1B Assessed Property based on the ratio (or Equivalent Unit Factor) of the Equivalent Units of each parcel within Phase #1B of the City PID to the total Equivalent Units within Phase #1B of the City PID. As the existing parcels are subsequently divided, the Assessments will be further apportioned pro rata based on the Equivalent Units of the newly created parcels. "Equivalent Units" means, as to any parcel, the number of dwelling units by lot type expected to be built on the parcel multiplied by the factors shown below.

(REMAINDER OF PAGE IS INTENTIONALLY LEFT BLANK)

The following tables reflect the Assessments levied and to be collected per Unit. See "APPENDIX E — Form of Service and Assessment Plan."

ASSESSMENT PER UNIT IN PHASE #1A OF THE CITY PID*

Lot Type	Planned No. of Units	Estimated Finished Lot Value per Unit ⁽¹⁾	Projected Average Home Value per Unit ⁽²⁾	Assessment per Unit	Average Annual Installment per Unit	Tax Rate Equivalent of Average Annual Installment (per \$100 Lot Value)	Tax Rate Equivalent of Average Annual Installment (per \$100 Home Value)	Ratio of Lot Value to Assessment	Ratio of Average Home Value to Assessment
60' Lot	94	\$72,000	\$412,500	\$27,969	\$1,832	\$2.52	\$0.444	2.57	14.75
50' Lot	213	\$60,000	\$343,750	\$23,298	\$1,526	\$2.54	\$0.444	2.58	14.75
40' Lot	114	\$48,000	\$275,000	\$18,655	\$1,222	\$2.55	\$0.444	2.57	14.74
Total	421		1	1	ı	1	1		I

Source: The Administrator.

ASSESSMENT PER UNIT IN PHASE #1B OF THE CITY PID*

	Lot Type	Planned No. of Units	Estimated Finished Lot Value per Unit ⁽¹⁾	Projected Average Home Value per Unit ⁽²⁾	Assessment per Unit	Average Annual Installment per Unit	Tax Rate Equivalent of Average Annual Installment (per \$100 Lot Value)	Tax Rate Equivalent of Average Annual Installment (per \$100 Home Value)	Ratio of Lot Value to Assessment	Ratio of Average Home Value to Assessment
	40' Lot	192	\$48,000	\$275,000	\$18,655	\$1,222	\$2.55	\$0.444	2.57	14.74
Ī	Total	192		•		•	•		•	

Source: The Administrator.

⁽¹⁾ Calculated based on Developer estimates.

⁽²⁾ Estimated average home values provided by the Developer.

^{*} Preliminary; subject to change.

⁽¹⁾ Calculated based on Developer estimate.

⁽²⁾ Estimated average home value provided by the Developer.

^{*} Preliminary; subject to change.

The City has determined that such method of allocation will result in the imposition of equal shares of the Phase #1A Assessments on parcels similarly benefited within Phase #1A of the City PID and equal shares of the Phase #1B Assessments on parcels similarly benefited within Phase #1B of the City PID. The Assessments and interest thereon are expected to be paid in Annual Installments as described above. The determination by the City of the assessment methodology set forth in the Service and Assessment Plan is the result of the discretionary exercise by the City Council of its legislative authority and governmental powers and is conclusive and binding on the City PID Developers, all other current owners of property within Phase #1A-1B of the City PID and all future owners and developers within Phase #1A-1B of the City PID. See "APPENDIX E — Form of Service and Assessment Plan."

Assessment Amounts

Assessment Amounts. The maximum amounts of the Assessments have been established by the methodology described in the Service and Assessment Plan. The Assessment Rolls set forth for each year the Annual Installment for each Parcel consisting of the principal and interest allocable to the applicable Reimbursement Agreement and (ii) the component of the Annual Installment allocable to Administrative Expenses. The Annual Installments may not exceed the amounts shown on the Assessment Rolls. The Assessments are expected to be levied against the parcels comprising the Assessed Property as indicated on the Assessment Rolls. See "APPENDIX E — Form of Service and Assessment Plan."

The Annual Installments shown on the Phase #1A Assessment Roll will be adjusted to equal the actual costs of repaying the Phase #1A Reimbursement Agreement and budgeted Administrative Expenses (as provided for in the definition of such term), taking into consideration any other available funds for these costs, such as interest income on account balances. The Annual Installments shown on the Phase #1B Assessment Roll will be adjusted to equal the actual costs of repaying the Phase #1B Reimbursement Agreement and budgeted Administrative Expenses (as provided for in the definition of such term), taking into consideration any other available funds for these costs, such as interest income on account balances.

Method of Apportionment of Assessments. For purposes of the Service and Assessment Plan, the City Council has determined that the Phase #1A Assessments shall be initially allocated to the Assessed Property in Phase #1A of the City PID based on the ratio (or Equivalent Unit Factor) of the Equivalent Units of each parcel within Phase #1A of the City PID to the total Equivalent Units within Phase #1A of the City PID and (ii) the Phase #1B Assessments shall be initially allocated to the Assessed Property in Phase #1B of the City PID based on the ratio (or Equivalent Unit Factor) of the Equivalent Units of each parcel within Phase #1B of the City PID to the total Equivalent Units within Phase #1B of the City PID. As the existing parcels are subsequently divided, the Assessments will be further apportioned pro rata based on the Equivalent Units of the newly created parcels. See "APPENDIX E — Form of Service and Assessment Plan" and "ASSESSMENT PROCEDURES — Assessment Methodology."

The Bonds are secured by a first lien on and pledge of Pledged Revenues, including the revenues to be received from the Interlocal Agreement which consist of the Assessments. See "SECURITY FOR THE BONDS", "THE INTERLOCAL AGREEMENT" and "APPENDIX E — Form of Service and Assessment Plan."

Prepayment of Assessments

Pursuant to the PID Act, the owner of any Assessed Property may voluntarily prepay (a "Prepayment") all or part of any Assessment levied against any lot or parcel, together with accrued interest to the date of payment, at any time. Upon receipt of such Prepayment, such amounts will be applied towards the redemption or payment of the Bonds as provided in the Indenture and the Interlocal Agreement. Amounts received at the time of a Prepayment which represent a payment of principal, interest, or penalties on a delinquent installment of an Assessment are not to be considered a Prepayment, but rather are to be treated as payment of regularly scheduled Assessments.

Collection and Enforcement of Assessments

Under the PID Act, the Annual Installments may be collected in the same manner and at the same time as regular ad valorem taxes of a municipality in Texas. The Assessments may be enforced by the City in the same manner that an ad valorem tax lien against real property is enforced by a municipality in Texas. Delinquent installments of the Assessments incur interest, penalties and attorney's fees in the same manner as delinquent ad valorem taxes. Under the PID Act, the Assessment Lien is a first and prior lien against the property assessed, superior to all other liens and claims except liens or claims for State, county, school district or municipal ad valorem taxes. See "BONDHOLDERS' RISKS — Assessment Limitations" herein.

The City, as authorized by the PID Act and other applicable law, shall continuously collect or cause to be collected Assessments levied pursuant to the Assessment Ordinance and the Service and Assessment Plan during the term of the Interlocal Agreement in the manner and to the extent permitted or required by the PID Act and any applicable law. The City has agreed in the Interlocal Agreement that it will not permit a reduction, abatement, or exemption in the Assessments due on any portion of the Assessed Parcels until the Assessments related to that particular portion of the Assessments consistent with the requirements of the PID Act and the City's policies and standard practices applicable to the collection of the City taxes and assessments, as required by law.

No less frequently than annually, City staff or a designee of the City shall prepare, and the City Council shall approve, an Annual Service Plan Update to allow for the billing and collection of Annual Installments. Each Annual Service Plan Update shall include an updated Assessment Roll and a calculation of the Annual Installment for each Parcel. Administrative Expenses shall be allocated among all Parcels in proportion to the amount of the Annual Installments for the Parcels.

The District will covenant in the Indenture that it will take and pursue all actions permissible under Applicable Laws and the Interlocal Agreement to cause the Contract Payments to be paid and the liens thereon enforced continuously, in the manner and to the maximum extent permitted by Applicable Laws and the Interlocal Agreement, and to cause no reduction, abatement or exemption in the Contract Payments.

The City will determine or cause to be determined, no later than March 1 of each year, whether or not any Annual Installment is delinquent and, if such delinquencies exist, the City will order and cause to be commenced as soon as practicable any and all appropriate and legally permissible actions to obtain such Annual Installment, and any delinquent charges and interest thereon, including diligently prosecuting an action in district court to foreclose the currently delinquent Annual Installment. Notwithstanding the foregoing, the City shall not be required under any circumstances to purchase or make payment for the purchase of the delinquent Assessment or the corresponding Assessed Parcel.

The City will implement the basic timeline and procedures for Assessment collections and pursuit of delinquencies set forth in Exhibit C of the Interlocal Agreement attached hereto as APPENDIX C and to comply therewith to the extent that the City reasonably determines that such compliance is the most appropriate timeline and procedures for enforcing the payment of delinquent Assessments.

The City shall not be required under any circumstances to expend any funds for delinquent collection costs or otherwise other than funds on deposit in the Administrative Fund, to the extent the City has requested payment therefrom.

Annual Installments will be paid to the City or its agent. Annual Installments are to be calculated on or before September 1, due on October 1 of each year, and become delinquent on February 1 of the following year. In the event Assessments are not timely paid, there are penalties and interest as set forth below:

Date Payment	Cumulative	Cumulative	
Received	<u>Penalty</u>	<u>Interest</u>	<u>Total</u>
February	6%	1%	7%
March	7%	2%	9%
April	8%	3%	11%
May	9%	4%	13%
June	10%	5%	15%
July	12%	6%	18%

After July, the penalty remains at 12%, and interest increases at the rate of 1% each month. In addition, if an account is delinquent in July, a 20% attorney's collection fee may be added to the total penalty and interest charge. In general, property subject to lien may be sold, in whole or in parcels, pursuant to court order to collect the amounts due. An automatic stay by creditors or other entities, including governmental units, could prevent governmental units from foreclosing on property and prevents liens for post-petition taxes from attaching to property and obtaining secured creditor status unless, in either case, an order lifting the stay is obtained from the bankruptcy court. In most cases, post-petition Assessments are paid as an administrative expense of the estate in bankruptcy or by order of the bankruptcy court.

Priority of Lien

The Assessments or any reassessment, the expense of collection, and reasonable attorney's fees, if incurred, constitute a first and prior lien against the property assessed, superior to all other liens and claims except liens or claims for the State, county, school district or municipality ad valorem taxes, and are a personal liability of and charge against the owners of the property regardless of whether the owners are named. The lien is effective from the date of the Assessment Ordinance until the Assessment is paid, and may be enforced by the City in the same manner as an ad valorem tax levied against real property may be enforced by the City. The owner of any property assessed may pay the entire Assessment levied against any lot or parcel, together with accrued interest to the date of payment, at any time.

Foreclosure Proceedings

In the event of delinquency in the payment of any Annual Installment, except for unpaid Assessments on homestead property (unless the lien associated with the assessment attached prior to the date the property became a homestead), the City is empowered to order institution of an action in state district court to foreclose the lien of such delinquent Annual Installment. In such action the real property subject to the delinquent Annual Installments may be sold at judicial foreclosure sale for the amount of such delinquent Annual Installments, plus penalties and interest.

Any sale of property for nonpayment of an installment or installments of an Assessment will be subject to the lien established for remaining unpaid installments of the Assessment against such property and such property may again be sold at a judicial foreclosure sale if the purchaser thereof fails to make timely payment of the non-delinquent installments of the Assessments against such property as they become due and payable. Judicial foreclosure proceedings are not mandatory. In the event a foreclosure is necessary, there could be a delay in payments to owners of the Bonds pending prosecution of the foreclosure proceedings and receipt by the District of the proceeds of the foreclosure sale from the City pursuant to the Interlocal Agreement. It is possible that no bid would be received at the foreclosure sale, and in such event there could be an additional delay in payment of the principal of and interest on Bonds or such payment may not be made in full. Neither the District nor the City is required under any circumstance to purchase or make payment for the purchase of the delinquent Assessment on the corresponding Assessed Parcel.

Pursuant to the Indenture, Foreclosure Proceeds (excluding funds received for the payment of Delinquent Collection Costs) when received from the City do not constitute Pledged Revenues, will be deposited into the Pledged Revenue Fund upon receipt by the District from the City, as soon as practical after such deposit, and will be distributed in accordance with the Indenture. See "APPENDIX B — Form of Indenture." See also "APPENDIX C — Form of Interlocal Agreement" for a description of the expected timing of certain events with respect to collection of the delinquent Assessments.

The District will not be obligated to fund foreclosure proceedings out of any funds other than in the Administrative Fund. If funds received for the payment of Delinquent Collection Costs are insufficient to pay foreclosure costs, the owners of the Bonds may be required to pay amounts necessary to continue foreclosure proceedings. See "SECURITY FOR THE BONDS — Reserve Fund," "APPENDIX B — Form of Indenture" and "APPENDIX E — Form of Service and Assessment Plan."

Unconditional Levy of Assessments

The City imposed Assessments on the property within Phase #1A-1B of the City PID to pay the principal of and interest on its payment obligations under the Reimbursement Agreement. The Assessments shall be effective on the date of, and strictly in accordance with the terms of, the Assessment Ordinance. Each Assessment may be paid immediately in full or in periodic Annual Installments over a period of time equal to the term of thirty years, which installments shall include interest on the Assessments. Interest on the Assessments will be calculated at the rates set forth in the Phase #1A Reimbursement Agreement and the Phase #1B Reimbursement Agreement on the basis of a 360-day year of twelve 30-day months. Each Annual Installment, including the interest on the unpaid amount of an Assessment, shall be due on October 1 of each year. Each Annual Installment together with interest thereon shall be delinquent if not paid prior to February 1 of the following year. The initial Annual Installments of the Assessments will be due on October 1, 2022, and will be delinquent if not paid prior to February 1, 2023.

As authorized by Section 372.018(b) of the PID Act, the City will calculate and collect each year while its payment obligations under the Reimbursement Agreements are outstanding and unpaid an assessment to pay the annual costs incurred by the City in the administration and operation of the City PID. The portion of each Annual Installment used to pay such annual costs shall remain in effect from year to year until the applicable Reimbursement Agreement is finally paid or until the City adjusts the amount of the levy after an annual review in any year pursuant to Section 372.013 of the PID Act. The assessments

to pay annual Administrative Expenses shall be due in the manner set forth in the Assessment Ordinance on October 1 of each year and shall be delinquent if not paid by February 1 of the following year. Such assessments to pay expenses do not secure repayment of the Bonds.

There will be no split payment of Assessments or discount for the early payment of Assessments; provided, however, that in the event a property owner elects to prepay such property owner's assessments in full, such property owner will only be required to pay interest accrued on the Assessments to the date of such prepayment, in essence providing such property owner a discount on the interest portion of the Assessments. See "SECURITY FOR THE BONDS - Reserve Fund".

Assessments, together with interest, penalties, and expense of collection and reasonable attorneys' fees, as permitted by the Texas Tax Code, shall be a first and prior lien against the property assessed, superior to all other liens and claims, except liens or claims for State, county, school district or municipality ad valorem taxes and shall be a personal liability of and charge against the owner of the property regardless of whether the owners are named. The lien for Assessments and penalties and interest begins on the effective date of the Assessment Ordinance and continues until the Assessments are paid.

Failure to pay an Annual Installment when due shall not accelerate the payment of the remaining Annual Installments of the Assessments and such remaining Annual Installments (including interest) shall continue to be due and payable at the same time and in the same amount and manner as if such default had not occurred.

THE DISTRICT

Background

The District was created by Dynavest Joint Venture, LLC, an entity unaffiliated with the Master Developer, and through an act of the 86th Texas Legislature in 2019 for the primary purpose of facilitating the construction of quality mixed-use residential and commercial development to benefit the residents of the District. The District is located within the municipal boundaries of the City and Collin County, Texas. The District as created was named the North Celina Municipal Management District No. 3, but has since been renamed to be the North Parkway Municipal Management District No. 1.

The District as created by the District Legislation contained the Original District Acreage, approximately 3,236.601 acres. The District has received a petition to exclude certain land located within the Original District Acreage and expects to exclude such land after consent of the City to such exclusions, which consent is expected to be obtained on October 12, 2021. After such exclusions, the District is expected to contain approximately 3,210 acres. The excluded property is not located in the City PID, no Assessments will be levied on the excluded land, and such land shall not be included as part of the Assessed Property. Further, the District may not exclude any land on which assessments or taxes have been levied nor can the District exclude land if unlimited tax bonds have been issued by the District.

District Board of Directors

The District is a political subdivision created to accomplish the purposes of Sections 52 and 52-a, Article III, and Section 59, Article XVI, of the Texas Constitution. The District is governed by a board of five directors, four of whom are elected and one of whom is appointed by the City from a list of persons recommended by the preceding board. The directors serve staggered terms of four years. The current members of the Board of Directors and their respective expiration of terms of office are as follows:

		Term Expires
<u>Name</u>	<u>Office</u>	(May)
Greg Leveling	President	2025
William Rogers	Vice President	2023
Robert Klarer	Secretary	2025
James Rose	Assistant Secretary	2023
Steve Mitchell	Assistant Secretary	2025

Members of the Board of Directors each own a one-fifth interest in a one-acre lot in the District, which lot is located in undevelopable flood plain acreage.

Director Leveling is a self-employed consultant. Director Leveling served as a board member for 14 years for Kaufman County Fresh Water Supply District No. 1-A ("Kaufman 1-A"). Kaufman 1-A is a development located in Kaufman County, Texas developed by Pillar Income Asset Management.

Director Rogers is a retired Texas Master Peace Officer. Director Rogers previously served as a board member for 14 years with Kaufman 1-A.

Director Klarer is a sales rep for First Line Reps. He has no prior water district board service.

Director Rose is a traffic safety consultant with Magnum Force Services. He has no prior water district board service.

Steve Mitchell is the Chief Operating Officer of Ronald Walker Associates II, Inc. Director Mitchell previously served as a board member of Kaufman 1-A for 14 years.

Powers and Authority

The District Legislation provides that the District may provide, design, construct, acquire, improve, relocate, operate, maintain, or finance an improvement project or service using money available to the District, or contract with a governmental or private entity to provide, design, construct, acquire, improve, relocate, operate, maintain, or finance an improvement project or service authorized under the District Legislation or Chapter 375, Local Government Code (the "MMD Act"). Accordingly, upon receipt of a petition by the owners of the majority of the assessed value of real property in the District subject to assessment, the District may impose and collect assessments to finance the improvement projects and services to be undertaken by the District. Upon approval at an election, the District may also impose an ad valorem tax. The District may issue bonds, notes, or other obligations payable from the District's ad valorem taxes or, if the improvement to be financed is a major public infrastructure project that serves a majority of the District, the District's assessments. The District may issue, by public or private sale, bonds, notes, or other obligations payable wholly or partly from assessments in the manner provided by Chapter 372, Local Government Code, if the improvement to be financed will be conveyed to or operated and maintained by a municipality or other retail utility provider pursuant to an agreement with the District entered into before the issuance of the obligation.

The District Legislation provides that the District may not issue bonds until the City has consented to the creation of and inclusion of land within the District. Such consent was obtained on March 19, 2019, as evidenced by Resolution No. 2019-18R and on June 8, 2021, as evidenced by Resolution 2021-35R (together, "Consent Resolution"). The Consent Resolution required that the District change its name to not contain the word "Celina", which has since occurred. The Consent resolution also required the City and the Master Developer's predecessor in interest, Dynavest Joint Venture, to enter into a development agreement, which development agreement is described herein under "THE DEVELOPMENT AGREEMENT." The Development Agreement (as defined herein) places certain conditions on the issuance of bonds by the District, including that the District must adopt a service and assessment plan, assessment roll, and assessment order, if such bonds are payable from assessments.

On August 2, 2021, the District received a Request for the North Parkway Municipal Management District No. 1 to Consider the Advisability and Nature of Improvements within the District and Levying Special Assessments Against Property within the District and Issuing Bonds Regarding the Same, properly executed by the owners of the majority of the assessed value of real property in the District subject to assessment, in fulfillment of the District Legislation. On September 13, 2021, after holding a public hearing on the subject, the Board of Directors by resolution made the finding that the Single-Family Major Improvements are necessary to accomplish the public purpose of the District and by resolution approved the preliminary service and assessment plan.

Pursuant to the District Legislation and the MMD Act, the District may undertake, or reimburse a developer for the costs of, improvement projects that confer a special benefit on property located within the District, whether located within or outside of the District. The District may levy and collect assessments on property in the District, or portions thereof, payable in periodic installments based on the benefit conferred by an improvement project to pay all or part of its cost. Pursuant to the authority granted by the MMD Act and the District Legislation, the District has determined to undertake the construction, acquisition or purchase of the Single-Family Major Improvements and to finance a portion of the costs thereof through the issuance of the Major Improvement Bonds.

District Confirmation, Bond, and Powers Election to be Held November 2, 2021

Pursuant to the MMD Act, no District election is required for the District to levy assessments or issue bonds payable from assessments. The District has called an election to be held on November 2, 2021 (the "District Election") to confirm the creation of the District and authorize various other powers of the District, including the issuance of bonds and the levy and collection of ad valorem taxes on assessable property in the District in support thereof.

The following propositions are on the ballot for the District Election

- Confirmation of the Creation of the District;
- Issuance of up to \$96,608,185 Utility Bonds and the Levy of Ad Valorem Taxes Adequate to Provide for the Payment of the Utility Bonds by the District;
- Issuance of \$180,760,230 Utility Refunding Bonds and the Levy of Ad Valorem Taxes Adequate to Provide for the Payment of the Utility Refunding Bonds by the District;
- Issuance of \$111,193,200 Road Bonds and the Levy of Ad Valorem Taxes Adequate to Provide for the Payment of the Road Bonds by the District;
- Issuance of \$198,991,500 Road Refunding Bonds and the Levy of Ad Valorem Taxes Adequate to Provide for the Payment of the Road Refunding Bonds by the District;
- Imposition and Levy of a Maintenance Tax in an amount not to exceed \$1.20 per \$100/Assessed Valuation by the District;
- A Joint Utility Contract between the District and the City and the Levy of an *Ad Valorem* Tax in Support of Such Contract;
- Joint Road Contract between the District and the City and the Levy of an Ad Valorem Tax in Support of Such Contract.

No assurance can be given regarding the outcome of the District Election. If the above propositions pass, the District will be authorized to issue any approved bonds and levy any approved taxes as described above. The District does not currently expect to issue utility or road bonds in the near future, nor does the District expect to levy the full maintenance tax in the near future if authorized.

THE PHASE #1A-1B IMPROVEMENTS

General

The Phase #1A-1B Improvements consist of certain public improvements that will benefit only Phase #1A-1B of the City PID. See "THE DEVELOPMENT — Development Plan." MM Celina 294 is responsible for the completion of the construction, acquisition or purchase of the Phase #1A Improvements. MM Celina 40 is responsible for the completion of the construction, acquisition or purchase of portion of the Phase #1B Improvements. MM Celina 294 and MM Celina 40, or their designees will act as construction manager for their respective portions of the Phase #1A-1B Improvements. Pursuant to the Development Agreement, the Phase #1A-1B Improvements will be dedicated to the District, and subsequently conveyed to, maintained and operated by the City. See "— Ownership and Maintenance of Improvements" below.

The total cost of the Phase #1A-1B Improvements is expected to be approximately \$17,694,509*, a portion of which is expected to be paid with proceeds of the Bonds. MM Celina 294 expects to advance the Phase #1A Developer Deposit to fund the remaining costs of the Phase #1A Improvements and MM Celina 40 expects to advance the Phase #1B Developer Deposit to fund the remaining costs of the Phase #1B Improvements. See "SOURCES AND USES OF FUNDS".

Phase #1A Improvements Description

<u>Road improvements</u>: The road improvement portion of the Phase #1A Improvements consists of the construction of road and thoroughfare improvements, including related paving, drainage, curbs, gutters, sidewalks, retaining walls,

_

^{*} Preliminary; subject to change.

signage, and traffic control devices, which benefit the Phase #1A Assessed Property. All roadway projects will be designed and constructed in accordance with City standards and specifications and will be owned and operated by the City.

<u>Water improvements</u>: The water improvements portion of the Phase #1A Improvements consists of construction and installation of a looped water main network, waterlines, mains, pipes, valves and appurtenances, necessary for the portion of the water distribution system that will service the Phase #1A Assessed Property. The water improvements will be designed and constructed according to City standards and will be owned and operated by the City.

Sanitary Sewer Improvements: The sanitary sewer improvement portion of the Phase #1A Improvements consists of construction and installation of pipes, service lines, manholes, encasements, and appurtenances necessary to provide sanitary sewer service to Phase #1A Assessed Property. The sanitary sewer improvements will be designed and constructed according to City standards and specifications and will be owned and operated by the City.

Storm Drainage Improvements: The storm drainage improvement portion of the Phase #1A Improvements consists of reinforced concrete pipes, reinforced concrete boxes, and multi-reinforced box culverts, which benefit the Phase #1A Assessed Property. The storm drainage collection system improvements will be designed and constructed in accordance with City standards and specifications and will be owned and operated by the City.

<u>Soft and Miscellaneous Costs</u>: The soft and miscellaneous costs of the Phase #1A Improvements include engineering, testing, and contingency.

Phase #1B Improvements Description

<u>Road improvements</u>: The road improvement portion of the Phase #1B Improvements consists of the construction of road and thoroughfare improvements, including related paving, drainage, curbs, gutters, sidewalks, retaining walls, signage, and traffic control devices, which benefit the Phase #1B Assessed Property. All roadway projects will be designed and constructed in accordance with City standards and specifications and will be owned and operated by the City.

<u>Water improvements</u>: The water improvements portion of the Phase #1B Improvements consists of construction and installation of a looped water main network, waterlines, mains, pipes, valves and appurtenances, necessary for the portion of the water distribution system that will service the Phase #1B Assessed Property. The water improvements will be designed and constructed according to City standards and will be owned and operated by the City.

Sanitary Sewer Improvements: The sanitary sewer improvement portion of the Phase #1B Improvements consists of construction and installation of pipes, service lines, manholes, encasements, and appurtenances necessary to provide sanitary sewer service to the Phase #1B Assessed Property. The sanitary sewer improvements will be designed and constructed according to City standards and specifications and will be owned and operated by the City.

Storm Drainage Improvements: The storm drainage improvement portion of the Phase #1B Improvements consists of reinforced concrete pipes, reinforced concrete boxes, and multi-reinforced box culverts, which benefit the Phase #1B Assessed Property. The storm drainage collection system improvements will be designed and constructed in accordance with City standards and specifications and will be owned and operated by the City.

<u>Soft and Miscellaneous Costs</u>: The soft and miscellaneous costs of the Phase #1B Improvements include engineering, testing, and contingency.

The following table reflects the total expected costs of the Phase #1A and Phase #1B Improvements. See "APPENDIX E — Form of Service and Assessment Plan".

Improvements	Phase #1A Improvements Estimated Costs	Phase #1B Improvements Estimated Costs	Total Estimated Costs*
Road Improvements	\$5,884,500	\$2,355,015	\$8,239,515
Water Improvements	\$1,040,720	\$614,210	\$1,654,930
Sanitary Sewer Improvements	\$1,550,000	\$644,000	\$2,194,000
Storm Drainage Improvements	\$1,991,000	\$645,506	\$2,636,506
Soft Costs ⁽¹⁾	<u>\$1,963,679</u>	\$1,005,879	\$2,969,558
TOTAL	<u>\$12,429,899</u>	<u>\$5,264,610</u>	<u>\$17,694,509</u>

⁽¹⁾ Includes engineering, construction management, and contingency related to the Phase #1A-1B Improvements.

Ownership and Maintenance of Phase #1A-1B Improvements

The Phase #1A-1B Improvements will be dedicated to and accepted by the District and subsequently transferred to the City, and will constitute a portion of the City's infrastructure improvements. The City will provide for the ongoing operation, maintenance and repair of the Phase #1A-1B Improvements constructed and conveyed to the City.

THE DEVELOPMENT AGREEMENT

Dynavest Joint Venture, the Master Developer's predecessor in interest, entered into a Development, Settlement and Annexation Agreement with the City effective September 8, 2020 (the "Original Development Agreement"). In connection with the purchase of land in the District by the Master Developer, the Master Developer, the City and the District entered into a First Amendment to a Development, Settlement and Annexation Agreement, effective as August 2, 2021. On September 14, 2021, the Master Developer, the City, and the District entered into a Second Amendment to a Development, Settlement and Annexation Agreement. The Original Development Agreement, as so amended, is referred to herein as the "Development Agreement."

Pursuant to the Development Agreement, the Master Developer has agreed to construct certain "Public Improvements" for the benefit of the Development in accordance with the conditions therein. Capitalized terms used in this "THE DEVELOPMENT AGREEMENT" section and not otherwise defined herein shall have the meanings assigned to them in the Development Agreement. The Development Agreement provides the scope of the Public Improvements to be constructed, sets forth certain condition for the issuance of bonds by the District and rules and regulations for the construction of the Public Improvements and certain private improvements, and provides the process for the development of all property within the Development. The Bonds will be issued, inter alia, to provide funds to pay for a portion of the costs of the Phase #1A-1B Improvements, which constitute Public Improvements. The City PID Developers will pay or be reimbursed for a portion of the costs of the Phase #1A-1B Improvements from proceeds of the Bonds.

The Development Agreement contains certain additional agreements by the City and the Master Developer, a portion of which are outlined below.

<u>City Constructed Infrastructure Pursuant to the Development Agreement</u>. Under the Development Agreement, the City has agreed to construct a Dallas North Tollway water line south of J. Fred Smith Parkway (the "Southern DNT Water Line") on or before the date that is eighteen (18) months following the City's receipt of the Developer's Contribution (as defined below) and subject to the provision described in the paragraph below; provided however, that if the Southern DNT Water Line is not complete by such date, the Master Developer may, at its option, construct or cause the completion of the construction of the Southern DNT Water Line, and the City has agreed to reimburse the Master Developer for the Master Developer's costs to complete the Southern DNT Water Line.

The City has agreed to construct a wastewater treatment plant for the South Tract (the portion of the District lying south of G.A. Moore Parkway) that will provide an approximate capacity of 0.95 MGD (the "WWTP") on or before the later of (1) July 1, 2023; or (2) twenty-four (24) months after City receives Developer's Contribution. Upon the closing of the first series of bonds, the Master Developer has agreed to pay to the City ten million dollars (\$10,000,000) for funding a portion of

-

^{*} Preliminary; subject to change.

the construction of the WWTP and the Southern DNT Water Line ("Developer's Contribution"). The City has agreed to pay for the remaining costs of the WWTP and Southern DNT Water Line. Subject to Master Developer being in compliance with its obligations contained in the Development Agreement, the City has agreed to provide wastewater service to the North Tract (the portion of the District lying north of G.A. Moore Parkway) in a sufficient capacity and to further expand the WWTP, if necessary, to provide sufficient capacity to serve the North Tract, at no cost to the Master Developer.

The Master Developer may utilize pump and haul wastewater sewer service for the Property, at the Master Developer's sole cost and expense, until the WWTP is available to service to the Property; provided, however, the City has agreed to pay for pump and haul costs incurred after the later of (1) July 1, 2023; or (2) twenty-four (24) months after City receives Developer's Contribution if the WWTP is not complete and available for service to the Property by such time.

Required Amenities and Timelines for Completion Thereof. Pursuant to the Development Agreement, the Master Developer has agreed to construct or cause to be constructed five Amenity Centers and two Regional Amenity Centers (which shall contain indoor air-conditioned space; restrooms; two (2) swimming pools; a playground; two (2) tennis courts or similar facilities; and one (1) basketball court). The first Amenity Center is required to be completed within twenty-four (24) months of the City's acceptance of the Public Improvements for Phase 2 of Pod 3 of Parcel 9. The first Regional Amenity Center is required to be completed within twenty-four (24) months of the City's acceptance of the Public Improvements for Phase 1 of Pod 1 of Parcel 9. If the Master Developer fails to construct or cause the construction of the first Amenity Center or the first Regional Amenity Center within such specified timeframes, the City may withhold building permits for single-family residential homes in the South Tract from the 2,000th permit until completion of such amenity centers. The Master Developer has further agreed to construct the second Regional Amenity Center within twenty-four months of the City's acceptance of the Public Improvements for the Phase and Pod in which the second Regional Amenity Center will be located.

The Master Developer has agreed to construct a network of twelve foot (12') concrete main spine trails and eight foot (8') concrete side trails and connectors as neighborhood trails, including trail heads and low water pedestrian crossings, to connect both sides of the creek and provide connectivity throughout the in conformance with the City's Master Parks & Trails Plan. The neighborhood trails shall be constructed in segments as required or necessary for each phase of the development, and the Master Developer shall complete or cause the completion of construction of each portion of the neighborhood trails in segments on or before the date that is twelve (12) months after the City's acceptance of the Public Improvements for the applicable phase. If the Master Developer does not complete or cause the completion of the segment of the neighborhood trails for the applicable phase by such date, the City may withhold issuance of building permits for single family residential homes after the two-thousandth (2,000th) building permit in the South Tract until completion.

The Master Developer has agreed to construct or cause the construction of a minimum 18-hole golf course, which golf course may be constructed in two (2) 9-hole phases and may be constructed entirely in the North Tract, entirely in the South Tract, or partially in the North Tract and partially in the South Tract. The Master Developer has agreed to begin construction of the golf course prior to the City's approval of a final plat for Pod 4 in Parcel 12. Upon completion of the WWTP, the City has agreed to make greywater available for the purposes of irrigating the golf course in an amount equal to \$10,000,000.

Capital Recovery Fees. Pursuant to the Development Agreement, the City, the District, and Developer agreed to set certain "Capital Recovery Fees" for single-family residential lots (in lieu of any impact fees which would normally be collected and assessed by the City) as follows: (i) roadway capital recovery fees shall be set at \$3,000.00 per single-family residential lot for the first five (5) years following August 2, 2021, \$3,500.00 for years six (6) through ten (10) following August 2, 2021, and increased by an additional \$500.00 each five-year period thereafter, (ii) water capital recovery fees shall be set at \$2,500.00 per single-family residential lot for the first five (5) years following August 2, 2021, \$3,000.00 for years six (6) through ten (10) following August 2, 2021, and increased by an additional \$500.00 each five-year period thereafter, and (iii) wastewater capital recovery fees shall be set at \$2,500.00 per single-family residential lot for the first five (5) years following August 2, 2021, \$3,000.00 for years six (6) through ten (10) following August 2, 2021, and increased by an additional \$500.00 each five-year period thereafter.

<u>Land Donated to the City</u>. Pursuant to the Development Agreement, the Master Developer shall donate certain sites to the City as follows:

- A 4-acre site for use as a fire station;
- A 7-acre site for use as a police substation and fire station;
- An 8-acre site for the construction of a pump station;
- Approximately twenty-seven acres for a City sports facility; and

• A 15-acre site for a wastewater treatment plant.

Additionally, the Master Developer has reserved two additional 12-acre sites within the District for the potential purchase by the Celina Independent School District ("CISD") for a period of 10 and 20 years, respectively.

<u>Tax Increment Reinvestment Zone</u>. Pursuant to the Development Agreement, the City has created a tax increment reinvestment zone contiguous with the District. As a grant to the Master Developer to assist with funding the costs of Public Improvements in the District, the City will provide \$0.10/\$100 of the City's collected ad valorem tax increment based on the City's tax rate in effect on the date of the establishment of the TIRZ (i) for a period of up to thirty-six (36) years, or (ii) until the aggregate amount of the City's TIRZ increment placed into the TIRZ fund, including interest on any balance, totals \$106,494,281, whichever comes first, which will be collected by the City in accordance with any TIRZ Project and Finance Plan. The Master Developer may assign such grant to the District, but no such assignment has currently been made.

THE DEVELOPMENT

The following information has been provided by the Master Developer and the City PID Developers. Certain of the following information is beyond the direct knowledge of the District, the District's Financial Advisor and the Underwriter, and none of the District, the District's Financial Advisor or the Underwriter have any way of guaranteeing the accuracy of such information. The Master Developer and the City PID Developers have reviewed this Limited Offering Memorandum and warrants and represents that neither (i) the information herein under the caption "THE DEVELOPMENT" nor (ii) the information relating to the Master Developer and the City PID Developers, as applicable, under the caption "BONDHOLDERS' RISKS" contain any untrue statement of a material fact or omit to state any material fact necessary in order to make the statements made herein, in the light of the circumstances under which they are made, not misleading. At the time of delivery of the Bonds to the Underwriter, the Master Developer and the City PID Developers will deliver a certificate to this effect to the District and the Underwriter.

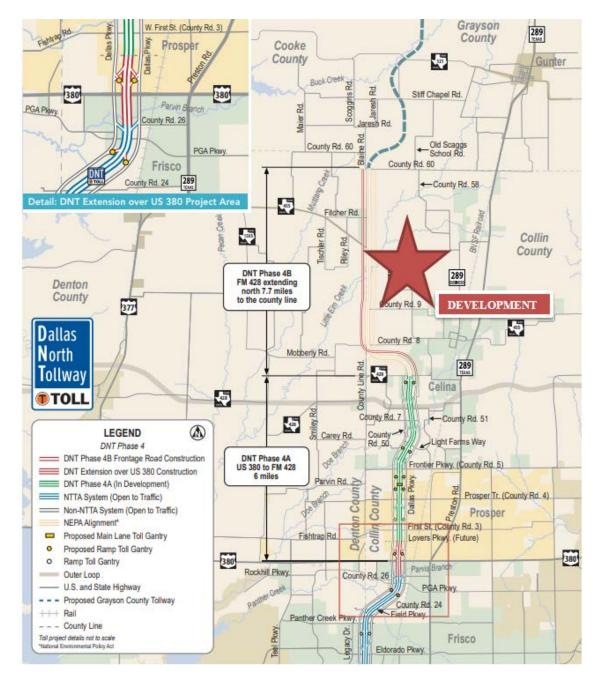
Overview

The land within the District will be developed as a mixed-use master planned development to be known as "Legacy Hills" (the "Development"). The Development is located within the city limits of the City, approximately 2 miles west of Preston Road, near the intersection of FM 455 and FM 946.

The City, located in the north-central region of the Dallas-Fort Worth-Arlington, Texas Metropolitan Statistical Area (the "DFW MSA"), is poised for significant growth as the overall DFW MSA continues its growth trajectory. In November 2020, utilizing data from the U.S. Census Bureau, the Dallas Business Journal ranked Celina as the fastest growing City above 10,000 residents in north Texas, with a population growth rate of 50% between 2015 and 2019. According to data from the U.S. Census Bureau, building permit activity for privately owned housing units in the City has increased 1400% since 2015, with an annual increase of 64% between 2019 and 2020, the latest year for which data is available. According to the Celina Economic Development Corporation, the City estimates its current population at 22,793, and projects a 2026 population of 51,000 residents.

The Development is located adjacent to the proposed "Phase 4" extension of the Dallas North Tollway, as generally shown below, which, when completed, will extend the Dallas North Tollway past the District, shortening commutes for residents of the Development and providing potential businesses in the Development with access to thousands of consumers each day. According to the summer 2021 progress report of the North Texas Tollway Authority, excavation and embankment work on frontage roads for "Phase 4B" of such extension, which runs parallel to the Development, has begun. "Phase 4A," the southernmost portion of the extension which will provide the connection to the existing Dallas North Tollway, is under development. The North Texas Tollway Authority has not currently projected an opening date for the extension.

Residents can currently access the Development by traveling north on FM 455 from the intersection of FM 455 and Preston Road. Drive time from the proposed main entrance of the site to Preston Road is 3.7 miles, approximately 7 minutes. An alternate route to access the Development is to come from Highway 377 heading south on FM 455. Drive time to the proposed main entrance of the site from Highway 377 is 9.2 miles, approximately 10 minutes. Residents of the Development can currently access most of the major highways throughout the greater Dallas area via Preston Road and the Dallas North Tollway. Employment centers including Garland, Richardson, and downtown Dallas are accessible via Preston Road and the Dallas North Tollway.



The Development is expected to include up to approximately 7,000 single family residential homes, approximately 4,100 multifamily residential units, and approximately 100 acres of commercial development located along the Dallas North Tollway in the City of Celina, Texas. The single family residential homes will be developed in pods by homebuilders, including: Ashton Woods, Beazer Homes, DR Horton, First Texas Homes, Lennar Homes, M/I Homes, and Mattamy Homes. See "THE DEVELOPMENT - Development Plan for the Development" and "THE DEVELOPMENT - Expected Build-Out of Single-Family Development and Home Prices in the Development" below.

The Development is expected to include significant amenities, including seven total amenity centers which will include swimming pools and play areas, a championship golf course with a clubhouse, open spaces and trails as described under "THE DEVELOPMENT – Amenities," as well as a City sports park.

The land within the Development is primarily owned by national and regional homebuilders, commercial investors, the Master Developer, MM Celina 294, and MM Celina 40. Additional land within the Development is owned by the North Texas Tollway Authority and the Texas Department of Transportation.

Development Plan for the Development

A portion of the land containing single-family residential homes is expected to be owned and developed as discrete "pods" by the Builder Pod Developers, which are regional and national homebuilders, including Ashton Woods, Beazer Homes, First Texas Homes, Lennar Homes, and Mattamy Homes. The Builder Pod Developers will complete lots and construct homes on their respective land within the District. Such pods are expected to be developed in phases. Commercial and multifamily development in the District is expected to occur at a later date, in connection with sufficient single-family development and the development of the Dallas North Tollway extension abutting the commercial and multi-family zoned land.

Development in the District will begin with the construction of the Major Improvements and certain Local Improvements. The Master Developer is responsible for construction of Major Improvements, construction of which is expected to begin Q1 2022 and is expected to be completed in Q3 2023. Local Improvements in the Development are expected to be completed in phases (i) by the Pod Developers in portions of the Development located outside the City PID and (ii) by the City PID Developers within the City PID. The Major Improvements and the Local Improvements will be conveyed to the District for subsequent conveyance to the City, and constructed in accordance with City standards.

The single family lot development in the District to be located in the City PID is expected to be completed by MM Celina 294 and MM Celina 40, which will develop single-family lots for sale to homebuilders (M/I Homes and D.R. Horton) on a takedown basis. Development of Local Improvements in the City PID will begin with the Phase #1A-1B Improvements. Construction of the Phase #1A-1B Improvements is expected to begin in Q2 2022 and be completed in Q3 2023. Proceeds of the Bonds will pay for a portion of the Phase #1A-1B Improvements. See "SOURCES AND USES OF FUNDS."

Expected Build-Out of Single-Family Development and Home Prices in the City PID

The City PID is expected to contain approximately 1,408 single-family lots which will be developed in phases. MM Celina 294 and MM Celina 40 expect to complete lot development on the MM Celina 294 Property and MM Celina 40 Property in phases as outlined below. MM Celina 294 is the owner of all property in Phase #1A, Phase #2 and Phase #3 of the City PID. MM Celina 40 is the owner of all property in Phase #1B of the City PID.

The Master Developer expects to complete the Development of the Major Improvements necessary to serve the City PID by Q3 2023. Lots developed on the MM Celina 294 Property and MM Celina 40 Property will be sold pursuant to takedown contracts as described under "THE DEVELOPMENT - Lot Purchase and Sale Agreements in the City PID" below. The following table summarizes MM Celina 294 and MM Celina 40's expectations regarding the completion of each phase of development on their land as well as the projected final sale date for lots to merchant home builders in each phase.

<u>Developer</u>	<u>Subphase</u>	Single-Family Lots	Expected Start of Internal Infrastructure	Expected Internal Infrastructure Completion Date	Expected Final Lot Sale <u>Date</u>
	1A	421	Q2 2022	Q3 2023	Q3 2025
MM Celina 294	2	399	Q1 2025	Q1 2026	Q4 2027
Mivi Celina 294	3	<u>396</u>	Q4 2026	Q4 2027	Q4 2029
	Subtotal	<u>1,216</u>			
MM Celina 40	1B	192	Q2 2022	Q3 2023	Q3 2025
	Subtotal	<u>192</u>			

(REMAINDER OF PAGE IS INTENTIONALLY LEFT BLANK)

The City PID Developer's current expectations regarding estimated home prices in the City PID are as follows:	The City PID Developer's current	expectations rega	arding estimated	home prices in	the City P	ID are as follows:
---	----------------------------------	-------------------	------------------	----------------	------------	--------------------

<u>Developer</u>	<u>Subphase</u>	Single-Family Lots	Estimated Base Lot Price*	Estimated Average Base Home Price**
	1A	421	40': \$54,000	40': \$275,000
			50': \$67,500	50': \$343,750
			60': \$81,000	60': \$412,500
	2	399	40': \$58,000	40': \$275,000
MM C-1: 204			50': \$72,500	50': \$343,750
MM Celina 294			60': \$87,000	60': \$412,500
	3	<u>396</u>	40': \$62,000	40': \$275,000
			50': \$77,500	50': \$343,750
			60': \$93,000	60': \$412,500
	Subtotal	<u>1,216</u>		
MM Celina 40	Phase #1B	192	40': \$54,000	40': \$275,000
	Subtotal	<u>192</u>		

^{*} Based on Lot Purchase and Sale Agreements entered into by MM Celina 294 and MM Celina 40.

Lot Purchase and Sale Agreements in the City PID

D.R. Horton and M/I Homes have each contracted to purchase approximately half of the lots to be located on the MM Celina 294 Property. The latest amendments to the Lot Purchase and Sale Agreements provide certain quantities of 40', 50', and 60' lots in Phase #1A, #2 and #3 of the City PID to be sold to D.R. Horton and M/I Homes. Lot counts in such contracts were based on a prior concept plan and such contracts currently do not account for all of the lots in Phase #1A, #2 and #3 of the City PID. It is expected that the Lot Purchase & Sale Agreements with D.R. Horton and M/I Homes will be amended to include all lots as shown on the Concept Plan below, and any subsequent changes thereto. Final lot splits will be determined at platting. D.R. Horton and M/I Homes have each delivered \$4,500,000 in earnest money pursuant to their respective contracts, which earnest money was released and utilized to fund a portion of the purchase price of the MM Celina 294 Property. MM Celina 294 has executed earnest money deeds of trust in favor of D.R. Horton and M/I Homes in connection with the release of such earnest money.

MM Celina 40 has entered into a Lot Purchase and Sale Agreement (the "Dream Finders PSA") with Dream Finders Homes ("Dream Finders") for all lots to be located on the MM Celina 40 Property. The Dream Finders PSA is currently in a thirty-day feasibility period, which feasibility period is expected to end on October 24, 2021 (the "Feasibility Period"). Dream Finders has deposited \$10,000 in initial earnest money pursuant to the Dream Finders PSA. On or prior to the expiration of the Feasibility Period, Dream Finders is required to deposit additional earnest money of \$240,000 if the Dream Finders PSA is not terminated within the Feasibility Period. Dream Finders is required to deposit additional earnest money in the amount of \$1,750,700 within five business days of Dream Finders' receipt of notice from MM Celina 40 that MM Celina 40 has secured a development loan for Phase #1B. Earnest money delivered by Dream Finders will be released after the close of the Feasibility Period and the execution of an earnest money deed of trust granting Dream Finders a lien on the purchased lots.

The following table provides a summary of the takedown schedule and pricing terms for the Lot Purchase and Sale Agreements.

<u>Homebuilder</u>	<u>Total Lots</u>	Price Per Lot*	<u>Takedown dates and Lots per</u> <u>Takedown</u>
D.R. Horton	Approximately half of the lots in Phases #1A, #2, and 3	Phase #1A 40' - \$54,000 50' - \$67,500 60' - \$81,000	Minimum 25 Lots at Initial Closing; Minimum 25 Lots at or before 120 days after Initial Closing
		Phase #2 40' - \$58,000 50' - \$72,500 60' - \$87,000	Minimum 25 Lots per quarter

^{**} Developer estimates.

		Phase #3	
		40' - \$62,000	
		. ,	
		50' - \$77,500	
		60' - \$93,000	
M/I Homes	Approximately half	Phase #1A	Minimum 25 Lots at Initial Closing;
	of the lots in Phases	40' - \$54,000	
	#1A, #2, and #3	50' - \$67,500	Minimum 25 Lots at or before 120 days
		60' - \$81,000	after Initial Closing
		Phase #2	Minimum 25 Lots per quarter
		$40^{\circ} - \$58,000$	• •
		50' - \$72,500	
		60' - \$87,000	
		40,,000	
		Phase #3	
		40' - \$62,000	
		50' - \$77,500	
D Eind	D1 #1 D	60' - \$93,000	Minimum 25 I at at Initial Clasica
Dream Finders	<u>Phase #1B</u>	Phase #1B	Minimum 25 Lots at Initial Closing;
Homes	192 40' lots	40' - \$54,000	
			Minimum 25 Lots at or before 120 days
			after Initial Closing
	1		Minimum 25 Lots per quarter

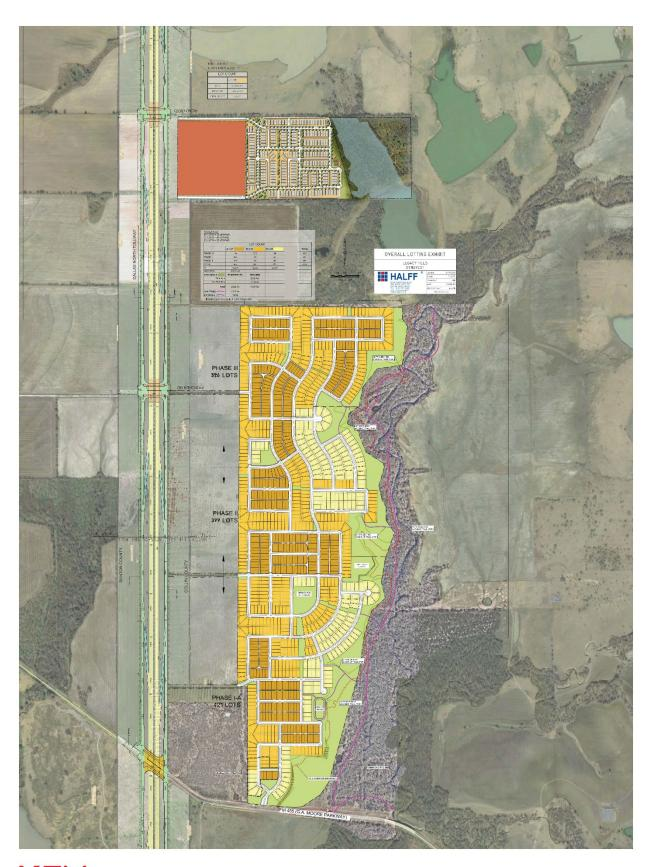
City PID Concept Plan

Below is the current concept plan of the City PID as approved by the City. The concept plan is conceptual and subject to change consistent with the City's zoning and subdivision regulations.

(REMAINDER OF PAGE IS INTENTIONALLY LEFT BLANK)

^{*} Excludes annual escalator of 6%.

** Dream Finders PSA is currently for 195 lots but is expected to be amended to reflect the 192 lots in Phase #1B.







legacy hills pid concept plan September 9¹⁹, 2021

Zoning

The Development is located in Planned Development District No. 17, and development therein is governed by the standards set forth in Ordinance 2006-57, as amended by Ordinance 2021-67, each adopted by the City (collectively, the "PDD Ordinance"). The PDD Ordinance allows certain residential, commercial, and multi-family uses within the District, and establishes guidelines pertaining to maximum lots and units, purpose, height, area, setbacks, landscaping, required open space in the Development, and the like.

The PDD Ordinance currently allows for a maximum of 7,000 single-family lots in the Development. In addition, the PDD Ordinance allows for a maximum of 4,100 multifamily units in the following Parcels: Parcels 1-8 and Parcel 13, subject to the following: (i) Parcel (1) will not exceed 1,100 units; (ii) Parcel (2) will not exceed 432 units; (iii) Parcel (3) will not exceed 480 units; and (iv) Parcel (4) will not exceed 480 units. Parcel 13 is located in the City PID, but is currently planned for single-family development.

The PDD Ordinance also requires that a minimum of 7 amenity centers shall be dispersed throughout the Development. There shall be a minimum of five amenity centers which shall contain the following elements: a swimming pool, restrooms, shade structures, and a playscape area. In addition, there shall be a minimum of two large amenity centers, each of which shall contain the following elements: indoor air-conditioned space, restrooms, a swimming pool, and a playground. In addition, under the PDD Ordinance, the Master Developer must construct or cause the construction of a network of neighborhood concrete trails with main spine trails being twelve feet (12') in width and side trails and connections being eight feet (8') in width, in conformance with the City's Master Parks and Trails Plan. Such requirements are consistent with the requirements of the Development Agreement. See "THE DEVELOPMENT AGREEMENT."

Amenities

Community amenities will include (i) a minimum 18-hole golf course which may include a golf course clubhouse, driving range, and putting green; (ii) five Amenity Centers containing a swimming pool, restrooms, shade structures, and a playscape area; (iii) two Regional Amenity Centers containing indoor air-conditioned space, restrooms, a swimming pool, and a playground; (iv) tennis courts; (v) basketball courts; and (vi) a linear park and connecting neighborhood trails throughout the Development. The total expected cost of the Regional Amenity Centers, the additional Amenity Centers, the trails, trail amenities, parks and landscaping is \$14,000,000. The Master Developer has not completed current cost estimates for the golf course. It is expected that such amenities and the golf course will be financed through private financing acquired by the Master Developer.

It is expected that the trail amenities will be developed as the phases of development within the District come online in accordance with the Development Agreement. Construction of the amenities serving the development is expected to begin in 2023 and take approximately 10 years.

The PDD Ordinance and the Development Agreement contain specific requirements with respect to the amenity centers and trails within the Development. See "THE DEVELOPMENT AGREEMENT" and "THE DEVELOPMENT - Zoning." The Development Agreement contains certain timelines for completion of construction of the amenity centers and the trails, as well as the commencement of construction of the golf course. See "THE DEVELOPMENT AGREEMENT - Required Amenities and Timelines for Completion Thereof." Pursuant to the Development Agreement, if the Master Developer does not complete the amenity centers or the trails within the timeframes specified therein, the City may withhold permits on the South Tract after the 2,000th building permit. Accordingly, a delay in completion of the amenity centers and the trails could cause a delay in the construction of homes in South Tract of the Development. The Master Developer currently expects that the applicable deadlines in the Development Agreement will be met.

Education

Children in the Development will attend schools in the Celina Independent School District ("CISD") which encompasses 96 square miles serving the residents of the City in Collin and Denton Counties as well as the communities of Alla and Weston. CISD enrolls over 2,500 students in one high school, one junior high school, and two elementary schools and one early childhood/primary school. According to the Texas Education Agency, CISD received a "District Accountability Rating" of A from the TEA during its most recently evaluated school year. Students in the District will attend Lykins Elementary School (approximately 4.2 miles from the District), Celina Middle School (approximately 4.5 miles from the District) and Celina High School (approximately 7.7 miles from the District). In addition, the Master Developer has reserved

two sites for potential future construction of schools within the District in accordance with the Development Agreement. See "THE DEVELOPMENT AGREEMENT."

Existing Mineral Rights, Easements and Other Third Party Property Rights

Third parties hold title to certain rights applicable to real property within and around the City PID (the "Mineral Owners"), including reservations of mineral rights and royalty interests and easements (collectively, the "Third Party Rights") pursuant to various instruments in the chain of title for various tracts of land within and immediately adjacent to the City PID. Some of these reservations of mineral rights include a waiver by the Mineral Owners of their right to enter onto the surface of the property to explore, develop, drill, produce or extract minerals within the City PID. If the waiver is applicable, such Mineral Owners may only develop such mineral interests by means of wells drilled on land outside of the property of the City PID.

The City PID Developers are not aware of any ongoing mineral rights development or exploration on or adjacent to the property within the City PID. The City PID Developers are not aware of any interest in real property (including mineral rights) owned by the Mineral Owners adjacent to the City PID. Certain rules and regulations of the Texas Railroad Commission may also restrict the ability of the Mineral Owners to explore or develop the property due to well density, acreage, or location issues.

Although the City PID Developers do not expect the above-described Third Party Rights, or the exercise of such rights or any other third party real property rights in or around the City PID, to have a material adverse effect on the Development, the property within the City PID, or the ability of landowners within the City PID to pay Assessments, the City PID Developers make no guarantee as to such expectation. See "BONDHOLDERS' RISKS — Exercise of Third Party Property Rights."

Environmental

<u>Phase One</u>. A Phase One Environmental Site Assessment (a "Phase One ESA") of land within the District, including the land in the City PID, was completed on February 5, 2021 by Environmental Property Investigations, Inc. Based on the information presented in the Phase One ESA, there was no evidence that the Development was under environmental regulatory review or enforcement action. The site reconnaissance, regulatory database review and historical source review revealed no evidence of recognized environmental conditions involving the site.

<u>Endangered Species</u>. According to the website for the United States Fish and Wildlife Service, the whooping crane and the least tern are endangered species in Collin County. The City PID Developers are not aware of any endangered species located on City PID property.

Preliminary Geotechnical Report

Alpha Testing performed a limited preliminary geotechnical exploration of Parcels 1, 2, 3, 4, and 5 and Single-Family Pods 1, 2, 3, 4, 8 and 9 (which includes the MM Celina 294 Property) (the "Preliminary Geotechnical Report"). Based on subsurface conditions encountered at the borings, Alpha Testing estimated slab foundations/floor slabs constructed within 3 feet of existing grade as encountered during drilling could experience soil-related seasonal movements (potential vertical rise, PVR) in excess of 4½ to 6 inches in certain areas, and in excess of 6 inches in others. The Preliminary Geotechnical Report recommended certain construction methodologies for the construction of single-family residences and commercial structures to accommodate the subsurface conditions.

Flood Designation

According to the Federal Emergency Management Agency (FEMA) Flood Insurance Rate Map (FIRM) Community Panel Number 48085C0105J, revised on June 2, 2009 an approximately 985-acre portion of the property in the Development is currently located in Zone A which corresponds to special flood hazard areas subject to inundation by the 100-year flood. Mandatory flood insurance purchase requirements apply in areas designated as Zone A. Approximately 55 acres of such flood plain land, 3.2 acres of which are located in Phase #1A of the City PID, are expected to be reclaimed. All 3.2 reclaimed acres in Phase #1A are expected to be utilized for single-family homes. If such property is reclaimed and a letter of map revision obtained, such flood insurance requirements will not apply. A hydrologic study is currently being performed with respect to such reclamation efforts.

Utilities

<u>Water and Wastewater</u>. The City will provide both water and wastewater service to the District. The City purchases its water wholesale from the Upper Trinity Regional Water District, and the City maintains its own water distribution system and wastewater collection and treatment system.

The City currently does not have sufficient wastewater capacity to serve the expected development in the District. The City will construct the WWTP to serve the "South Tract" of the Development as described under "THE DEVELOPMENT AGREEMENT." Pursuant to the terms of the Development Agreement, the City has commenced permitting and design on the WWTP. The Master Developer is responsible for the cost of pumping and hauling wastewater generated by the Development until the City's wastewater treatment plant is constructed. However, the City will be responsible for the costs associated with pumping and hauling of wastewater if the WWTP is not complete within twenty-four months of the City's receipt of the Master Developer's contribution to the construction of the WWTP, which is expected to occur at closing of the Bonds. See "THE DEVELOPMENT AGREEMENT" and "BONDHOLDERS RISKS – Availability of Utilities."

<u>Other Utilities</u>. Additional utilities in the District are expected to be provided by: (1) Phone/Data - AT&T, Spectrum, and Suddenlink; (2) Electric - GCEC; (3) Cable – AT&T, Spectrum, and Suddenlink; and (4) Natural Gas - Atmos Energy.

THE MASTER DEVELOPER AND THE CITY PID DEVELOPERS

The following information has been provided by the Master Developer and the City PID Developers. Certain of the following information is beyond the direct knowledge of the District, the District's Financial Advisor and the Underwriter, and none of the District, the District's Financial Advisor or the Underwriter have any way of guaranteeing the accuracy of such information. The Master Developer and the City PID Developers have reviewed this Limited Offering Memorandum and warrants and represents that neither (i) the information herein under the caption "THE MASTER DEVELOPER AND THE CITY PID DEVELOPERS" nor (ii) the information relating to the Master Developer and the City PID Developers, as applicable under the caption "BONDHOLDERS' RISKS" contain any untrue statement of a material fact or omit to state any material fact necessary in order to make the statements made herein, in the light of the circumstances under which they are made, not misleading. At the time of delivery of the Bonds to the Underwriter, the Master Developer and the City PID Developers will deliver a certificate to this effect to the City and the Underwriter.

General

In general, the activities of a developer in a development such as the District include purchasing the land, designing the subdivision, including the utilities and streets to be installed and any community facilities to be built, defining a marketing program and building schedule, securing necessary governmental approvals and permits for development, arranging for the construction of roads and the installation of utilities (including, in some cases, water, sewer, and drainage facilities, as well as telephone and electric service) and selling improved lots and commercial reserves to builders, developers, or other third parties. The relative success or failure of a developer to perform such activities within a development may have a material effect on the security of revenue bonds, such as the Bonds, issued by a municipality for a public improvement district. A developer is generally under no obligation to a public improvement district, such as the District, to develop the property which it owns in a development. Furthermore, there is no restriction on the developer's right to sell any or all of the land which the developer owns within a development. In addition, a developer is ordinarily the major tax and assessment payer within a district during its development.

Description of the Master Developer and the City PID Developer

The Master Developer, MM Celina 294 and MM Celina 40 are affiliates of Centurion American Custom Homes Inc. d/b/a Centurion American Development Group Inc. ("Centurion"). Each of such affiliates was created by Centurion for the purpose of managing and ultimately conveying property in the Development to third parties. The Master Developer and the City PID Developers are nominally capitalized limited liability companies, the primary assets of which are unsold property within the District and the City PID.

The City PID Developers will have no source of funds with which to pay Assessments or taxes levied by the District, the City or any other taxing entity other than funds resulting from the sale of property within the City PID or funds advanced to the City PID Developers by an affiliated party. The City PID Developers' ability to make full and timely payments of Assessments or taxes will directly affect the District's ability to meet its obligation to make payments on the Bonds.

Since 1990, Centurion has developed over 20,000 single-family lots in dozens of communities surrounding North Texas. It has worked closely with investors, land-owners, financial institutions, and vendors to acquire over 15,000 acres of land inventory for a diverse mix of developments in size and scope. Centurion's communities include amenities such as parks, golf courses, water park themes, and hiking and biking trails. Over the past thirty years, Centurion has demonstrated the ability to successfully deliver master-planned communities that have been recognized in the real estate industry.

Mr. Mehrdad Moayedi has ultimate control of Centurion and its affiliates. Centurion maintains a staff of approximately 50 employees. Centurion creates single-asset limited liability companies to own development sites and contracts with developers and other professionals in the delivery of its communities.

In addition, Centurion works closely with local municipalities, commercial developers, and public school systems as part of its overall master plan. Centurion works with North Texas' top builders to deliver the latest concepts ranging from upscale, luxury homes in secluded neighborhoods to affordable housing communities for first-time home buyers. Centurion purchases and develops land in prime locations with the right mix of natural land settings, strong job growth, good school systems and access to local community shopping. A snapshot of some of the communities Centurion has developed is presented below.

Name	County	Property Type	Starting Home Price	Status of Development
*Entrada at Westlake	Tarrant	Mixed-use	\$1,100,000	Vertical ongoing
River Walk at Central Park	Denton	Mixed-use	\$375,000	Vertical Ongoing
The Villas at Twin Creeks	Collin	Single-family	\$230,000	Completed
Kensington Gardens	Dallas	Single-family	\$500,000	Phase 1: Started 6/2012 Phase 2: Delivered 12/2018
Water's Edge at Hogan's Glen	Denton	Single-family	\$480,000	Completed/Ashton Finishing Construction
Montalcino Estates	Denton	Single-family	\$700,000	Under Development
Estancia Estates	Denton	Single-family	\$400,000	Completed /Built Out
Highlands Glen	Denton	Single-family	\$300,000	Completed/Ashton Finishing Up
The Highlands at Trophy Club	Denton	Single-family	\$250,000	Completed/Ashton Finishing Up
Water's Edge	Denton	Single/Multifamily	\$300,000	Started 9/2018 * Delivered Q4 2019
Williamsburg	Rockwall	Single-family	\$150,000	Fee Developer
Crestview at Prosper Creek	Collin	Single-family	\$250,000	Complete - Megatel Finishing Construction
Palomar Estates	Tarrant	Single-family	\$750,000	Complete
Estancia	Tarrant	Single-family	\$450,000	Complete
Verandah	Rockwall	Single-family	\$200,000	Development Phase Ongoing
Terracina	Denton	Single-family	\$400,000	Development Complete / Toll Brothers Bldg Phase 3
The Resort on Eagle Mountain Lake	Tarrant	Single	\$250,000	Development Ongoing - Builder Doing Takedowns
Travis Ranch	Kaufman	Single-family	\$200,000	Development Ongoing - Builder Doing Takedowns
Carter Ranch	Collin	Single-family	\$150,000	Phase 1: Completed * Phase 2CII: Bldg Completed
Frisco Hills	Denton	Single-family	\$200,000	Development Complete / HB Finishing Up
Rolling Meadows	Tarrant	Single-family	\$100,000	Phase1: Completed * Phase 2A2 & 3 HB Completed
Waterfront at Enchanted Bay	Tarrant	Single-family	\$150,000	Phase 1: Started 5/2005 * Phase 1: Delivered 2/2007 Phase 2: Being Engineered
Thornbury	Travis	Single-family	\$150,000	Development Complete / HB Complete
Rough Hollow	Travis	Single-family	\$550,000	Development Complete / HB Complete
Lexington Parke	Travis	Single-family	\$150,000	Development Complete / HB Complete

Villages of Woodland Springs Spring Creek Tarrar Silver Ridge Tarrar Sendera Ranch Tarrar Rosemary Ridge Tarrar Llano Springs Tarrar Hills of Lake Country Tarrar Dominion Estates Tarrar Deer Creek North Tarrar Creekside of Crowley Tarrar Bonds Ranch Tarrar Crown Valley Windmill Farms Kaufn Knox Ranch Hood Windsor Hills Saddlebrook Ellis The Villas of Indian Creek Valencia on the Lake Dento Shale Creek Wise Shahan Prairie Dento Brookfield Dento Sweetwater Crossing Collin Prestwyck Collin Oak Hollow Collin	tt Single-far Single-far Mixed-us th Single-far Single-far Single-far Single-far Single-far Single-far Single-far Single-far	mily mily mily mily mily mily mily mily	\$150,000 \$150,000 \$150,000 \$150,000 \$150,000 \$150,000 \$150,000 \$125,000 \$125,000 \$125,000 \$150,000 \$150,000 \$150,000 \$150,000 \$150,000 \$150,000 \$150,000 \$175,000 \$175,000 \$175,000 \$175,000	Started Q4 2000 * Delivered Q4 2017 Development Complete / HB Complete Development Complete / HB Complete Centurion Owns Future Land / Banking Land Development Complete / HB Complete Sold Land / Ashton Building / Also Banking Purchased all Finished Lots / All Lots sold in Q4 2017 Development Complete / Sold Phase / Pod Sale HB Complete HB Complete Undeveloped; in the Zoning Process Next Phase Going Through Engineering Development Complete / HB Complete Next Phase Going Through Engineering
Spring Creek Silver Ridge Tarrar Silver Ridge Tarrar Sendera Ranch Tarrar Rosemary Ridge Tarrar Llano Springs Tarrar Hills of Lake Country Tarrar Dominion Estates Tarrar Deer Creek North Tarrar Creekside of Crowley Tarrar Bonds Ranch Tarrar Crown Valley Parket Windmill Farms Kaufn Knox Ranch Hood Windsor Hills Saddlebrook Ellis The Villas of Indian Creek Pento *Valencia on the Lake Dento Shale Creek Wise Shahan Prairie Dento Brookfield Dento Sweetwater Crossing Collin Prestwyck Collin Oak Hollow Collin	tt Single-far Single-far Mixed-us Single-far Mixed-us th Single-far Single-far Single-far Single-far Single-far Single-far Single-far Single-far	mily mily mily mily mily mily mily mily	\$150,000 \$150,000 \$150,000 \$150,000 \$150,000 \$125,000 \$125,000 \$150,000 \$150,000 \$150,000 \$150,000 \$150,000 \$150,000 \$150,000 \$150,000 \$175,000 \$175,000	Development Complete / HB Complete Centurion Owns Future Land / Banking Land Development Complete / HB Complete Sold Land / Ashton Building / Also Banking Purchased all Finished Lots / All Lots sold in Q4 2017 Development Complete / Sold Phase / Pod Sale HB Complete HB Complete Undeveloped; in the Zoning Process Next Phase Going Through Engineering Development Complete / HB Complete Next Phase Going Through Engineering
Sendera Ranch Rosemary Ridge Tarrar Llano Springs Tarrar Hills of Lake Country Tarrar Dominion Estates Tarrar Deer Creek North Tarrar Creekside of Crowley Tarrar Bonds Ranch Tarrar Crown Valley Parket Windmill Farms Kaufn Knox Ranch Hood Windsor Hills Saddlebrook Ellis The Villas of Indian Creek Shale Creek Wise Shahan Prairie Dento Brookfield Dento Sweetwater Crossing Collin Prestwyck Collin Oak Hollow Collin	tt Single-far Mixed-us Single-far Mixed-us n Single-far Single-far Single-far Single-far Single-far Single-far Single-far	mily smily se smily se smily s	\$150,000 \$100,000 \$150,000 \$150,000 \$125,000 \$125,000 \$125,000 \$150,000 \$150,000 \$150,000 \$450,000 \$175,000 \$175,000 \$175,000	Centurion Owns Future Land / Banking Land Development Complete / HB Complete Sold Land / Ashton Building / Also Banking Purchased all Finished Lots / All Lots sold in Q4 2017 Development Complete / Sold Phase / Pod Sale HB Complete HB Complete Undeveloped; in the Zoning Process Next Phase Going Through Engineering Development Complete / HB Complete Next Phase Going Through Engineering
Rosemary Ridge Tarrar Llano Springs Tarrar Hills of Lake Country Tarrar Garden Springs Tarrar Dominion Estates Tarrar Deer Creek North Tarrar Creekside of Crowley Tarrar Bonds Ranch Tarrar Crown Valley Parker Windmill Farms Kaufn Knox Ranch Hood Windsor Hills Ellis Saddlebrook Ellis The Villas of Indian Creek Dento *Valencia on the Lake Dento Shale Creek Wise Shahan Prairie Dento Brookfield Dento Sweetwater Crossing Collin Prestwyck Collin	at Single-fai It Single-fai	mily smily s	\$100,000 \$150,000 \$150,000 \$125,000 \$125,000 \$125,000 \$150,000 \$150,000 \$150,000 \$250,000 \$175,000 \$175,000	Development Complete / HB Complete Sold Land / Ashton Building / Also Banking Purchased all Finished Lots / All Lots sold in Q4 2017 Development Complete / Sold Phase / Pod Sale HB Complete HB Complete Undeveloped; in the Zoning Process Next Phase Going Through Engineering Development Complete / HB Complete Next Phase Going Through Engineering
Llano Springs Tarrar Hills of Lake Country Tarrar Garden Springs Tarrar Dominion Estates Tarrar Deer Creek North Tarrar Creekside of Crowley Tarrar Bonds Ranch Tarrar Crown Valley Parker Windmill Farms Kaufn Knox Ranch Hood Windsor Hills Ellis Saddlebrook Ellis The Villas of Indian Creek Dento *Valencia on the Lake Dento Shale Creek Wise Shahan Prairie Dento Brookfield Dento Sweetwater Crossing Collin Prestwyck Collin	tt Single-fai Mixed-us fin Single-fai Single-fai Mixed-us fin Single-fai Single-fai Single-fai Single-fai Single-fai Single-fai Single-fai Single-fai	mily smily s	\$150,000 \$150,000 \$125,000 \$125,000 \$125,000 \$150,000 \$150,000 \$150,000 \$250,000 \$175,000 \$175,000 \$175,000	Development Complete / HB Complete Sold Land / Ashton Building / Also Banking Purchased all Finished Lots / All Lots sold in Q4 2017 Development Complete / Sold Phase / Pod Sale HB Complete HB Complete Undeveloped; in the Zoning Process Next Phase Going Through Engineering Development Complete / HB Complete Next Phase Going Through Engineering
Hills of Lake Country Garden Springs Tarrar Dominion Estates Tarrar Deer Creek North Creekside of Crowley Bonds Ranch Crown Valley Windmill Farms Kaufn Knox Ranch Hood Windsor Hills Saddlebrook Ellis The Villas of Indian Creek *Valencia on the Lake Dento Shale Creek Wise Shahan Prairie Dento Brookfield Dento Sweetwater Crossing Collin Prestwyck Collin	it Single-fai	mily smily s	\$150,000 \$125,000 \$125,000 \$125,000 \$150,000 \$150,000 \$150,000 \$450,000 \$250,000 \$175,000 \$175,000	Development Complete / HB Complete Sold Land / Ashton Building / Also Banking Purchased all Finished Lots / All Lots sold in Q4 2017 Development Complete / Sold Phase / Pod Sale HB Complete HB Complete Undeveloped; in the Zoning Process Next Phase Going Through Engineering Development Complete / HB Complete Next Phase Going Through Engineering
Garden Springs Tarrar Dominion Estates Tarrar Deer Creek North Tarrar Creekside of Crowley Tarrar Bonds Ranch Tarrar Crown Valley Parket Windmill Farms Kaufn Knox Ranch Hood Windsor Hills Saddlebrook Ellis The Villas of Indian Creek Pento *Valencia on the Lake Dento Shale Creek Wise Shahan Prairie Dento Brookfield Dento Sweetwater Crossing Collin Prestwyck Collin	tt Single-fai Mixed-us Single-fai Mixed-us Single-fai Single-fai Single-fai Single-fai Single-fai Single-fai	mily Smily S	\$125,000 \$125,000 \$125,000 \$150,000 \$150,000 \$150,000 \$150,000 \$250,000 \$175,000 \$175,000	Development Complete / HB Complete Development Complete / HB Complete Development Complete / HB Complete Sold Land / Ashton Building / Also Banking Purchased all Finished Lots / All Lots sold in Q4 2017 Development Complete / Sold Phase / Pod Sale HB Complete HB Complete Undeveloped; in the Zoning Process Next Phase Going Through Engineering Development Complete / HB Complete Next Phase Going Through Engineering
Dominion Estates Tarrar Deer Creek North Tarrar Creekside of Crowley Tarrar Bonds Ranch Tarrar Crown Valley Parker Windmill Farms Kaufin Knox Ranch Hood Windsor Hills Ellis Saddlebrook Ellis The Villas of Indian Creek Dento *Valencia on the Lake Dento Shale Creek Wise Shahan Prairie Dento Frisco Ranch Dento Brookfield Dento Sweetwater Crossing Collin Prestwyck Collin Oak Hollow Collin	tt Single-fai tt Single-fai tt Single-fai tt Single-fai tt Single-fai tt Single-fai Single-fai Mixed-us Single-fai Mixed-us Single-fai Single-fai Single-fai Single-fai Single-fai Single-fai Single-fai	mily smily s	\$125,000 \$125,000 \$150,000 \$150,000 \$150,000 \$150,000 \$250,000 \$175,000 \$175,000	Development Complete / HB Complete Development Complete / HB Complete Sold Land / Ashton Building / Also Banking Purchased all Finished Lots / All Lots sold in Q4 2017 Development Complete / Sold Phase / Pod Sale HB Complete HB Complete Undeveloped; in the Zoning Process Next Phase Going Through Engineering Development Complete / HB Complete Next Phase Going Through Engineering
Deer Creek North Creekside of Crowley Tarrar Bonds Ranch Tarrar Crown Valley Parket Windmill Farms Kaufn Knox Ranch Hood Windsor Hills Saddlebrook Ellis The Villas of Indian Creek Pento *Valencia on the Lake Dento Shale Creek Wise Shahan Prairie Dento Brookfield Dento Sweetwater Crossing Collin Prestwyck Collin	tt Single-fai tt Single-fai tt Single-fai tt Single-fai Single-fai Mixed-us Single-fai Mixed-us Single-fai Single-fai Single-fai Single-fai Single-fai Single-fai	mily Smily S	\$125,000 \$150,000 \$150,000 \$150,000 \$150,000 \$450,000 \$250,000 \$175,000 \$175,000	Development Complete / HB Complete Sold Land / Ashton Building / Also Banking Purchased all Finished Lots / All Lots sold in Q4 2017 Development Complete / Sold Phase / Pod Sale HB Complete HB Complete Undeveloped; in the Zoning Process Next Phase Going Through Engineering Development Complete / HB Complete Next Phase Going Through Engineering
Creekside of Crowley Bonds Ranch Crown Valley Windmill Farms Kaufn Knox Ranch Windsor Hills Saddlebrook Ellis The Villas of Indian Creek *Valencia on the Lake Dento Shale Creek Wise Shahan Prairie Dento Frisco Ranch Brookfield Dento Sweetwater Crossing Collin Oak Hollow Collin	tt Single-fai tt Single-fai tt Single-fai Single-fai Mixed-us Single-fai Mixed-us Single-fai Single-fai Single-fai Single-fai Single-fai	mily Smily S	\$150,000 \$150,000 \$150,000 \$150,000 \$450,000 \$250,000 \$175,000 \$175,000	Sold Land / Ashton Building / Also Banking Purchased all Finished Lots / All Lots sold in Q4 2017 Development Complete / Sold Phase / Pod Sale HB Complete HB Complete Undeveloped; in the Zoning Process Next Phase Going Through Engineering Development Complete / HB Complete Next Phase Going Through Engineering
Bonds Ranch Crown Valley Parker Windmill Farms Kaufn Knox Ranch Hood Windsor Hills Saddlebrook Ellis The Villas of Indian Creek Poento *Valencia on the Lake Dento Shale Creek Wise Shahan Prairie Dento Frisco Ranch Dento Brookfield Dento Sweetwater Crossing Collin Prestwyck Collin	single-far Single-far Single-far Mixed-us Single-far Mixed-us Single-far Mixed-us n Single-far Single-far Single-far	mily smily s	\$150,000 \$150,000 \$150,000 \$450,000 \$250,000 \$175,000 \$175,000	Purchased all Finished Lots / All Lots sold in Q4 2017 Development Complete / Sold Phase / Pod Sale HB Complete HB Complete Undeveloped; in the Zoning Process Next Phase Going Through Engineering Development Complete / HB Complete Next Phase Going Through Engineering
Crown Valley Parker Windmill Farms Kaufn Knox Ranch Hood Windsor Hills Ellis Saddlebrook Ellis The Villas of Indian Creek Dento *Valencia on the Lake Dento Shale Creek Wise Shahan Prairie Dento Frisco Ranch Dento Brookfield Dento Sweetwater Crossing Collin Prestwyck Collin	Single-fan Mixed-us Single-fan Mixed-us Single-fan Mixed-us n Single-fan Single-fan Single-fan	mily smily se smily se smily se smily se smily smily smily smily se smily smily smily se smily smily smily se smily smily smily se smily smily smily smily smily se smily smil	\$150,000 \$150,000 \$450,000 \$250,000 \$175,000 \$175,000	Q4 2017 Development Complete / Sold Phase / Pod Sale HB Complete HB Complete Undeveloped; in the Zoning Process Next Phase Going Through Engineering Development Complete / HB Complete Next Phase Going Through Engineering
Windmill Farms Kaufn Knox Ranch Hood Windsor Hills Ellis Saddlebrook Ellis The Villas of Indian Creek Dento *Valencia on the Lake Dento Shale Creek Wise Shahan Prairie Dento Frisco Ranch Dento Brookfield Dento Sweetwater Crossing Collin Prestwyck Collin	man Single-fan Mixed-us Single-fan Mixed-us n Single-fan Single-fan Single-fan	mily see see see see see see see see see se	\$150,000 \$450,000 \$250,000 \$175,000 \$175,000	HB Complete HB Complete Undeveloped; in the Zoning Process Next Phase Going Through Engineering Development Complete / HB Complete Next Phase Going Through Engineering
Knox Ranch Hood Windsor Hills Ellis Saddlebrook Ellis The Villas of Indian Creek Dento *Valencia on the Lake Dento Shale Creek Wise Shahan Prairie Dento Frisco Ranch Dento Brookfield Dento Sweetwater Crossing Collin Prestwyck Collin	Mixed-us Single-far Mixed-us n Single-far Single-far	e smily smil	\$450,000 \$250,000 \$175,000 \$150,000 \$175,000	HB Complete Undeveloped; in the Zoning Process Next Phase Going Through Engineering Development Complete / HB Complete Next Phase Going Through Engineering
Windsor Hills Ellis Saddlebrook Ellis The Villas of Indian Creek Dento *Valencia on the Lake Dento Shale Creek Wise Shahan Prairie Dento Frisco Ranch Dento Brookfield Dento Sweetwater Crossing Collin Prestwyck Collin Oak Hollow Collin	Single-far Mixed-us n Single-far Single-far	mily Smily S	\$250,000 \$175,000 \$150,000 \$175,000	Undeveloped; in the Zoning Process Next Phase Going Through Engineering Development Complete / HB Complete Next Phase Going Through Engineering
Saddlebrook Ellis The Villas of Indian Creek Dento *Valencia on the Lake Dento Shale Creek Wise Shahan Prairie Dento Frisco Ranch Dento Brookfield Dento Sweetwater Crossing Collin Prestwyck Collin Oak Hollow Collin	Mixed-us n Single-fai n Single-fai Single-fai	e s mily s mily s mily s	\$175,000 \$150,000 \$175,000	Next Phase Going Through Engineering Development Complete / HB Complete Next Phase Going Through Engineering
The Villas of Indian Creek *Valencia on the Lake Shale Creek Shahan Prairie Dento Frisco Ranch Brookfield Dento Sweetwater Crossing Collin Prestwyck Collin Oak Hollow Collin	n Single-far Single-far Single-far	mily Smily S	\$150,000 \$175,000	Development Complete / HB Complete Next Phase Going Through Engineering
*Valencia on the Lake Dento Shale Creek Wise Shahan Prairie Dento Frisco Ranch Dento Brookfield Dento Sweetwater Crossing Collin Prestwyck Collin Oak Hollow Collin	n Single-far	mily S	\$175,000	Next Phase Going Through Engineering
Shale Creek Wise Shahan Prairie Dento Frisco Ranch Dento Brookfield Dento Sweetwater Crossing Collin Prestwyck Collin Oak Hollow Collin	Single-far	mily		
Shahan Prairie Dento Frisco Ranch Dento Brookfield Dento Sweetwater Crossing Collin Prestwyck Collin Oak Hollow Collin	· ·	Ť	\$100,000	Last Diagram Calina Thursday Englished
Frisco Ranch Dento Brookfield Dento Sweetwater Crossing Collin Prestwyck Collin Oak Hollow Collin	n Single-far	and Ive		Last Phase Going Through Engineering
Brookfield Dento Sweetwater Crossing Collin Prestwyck Collin Oak Hollow Collin	Singis in	iiiiy	\$150,000	Sold Land
Sweetwater Crossing Collin Prestwyck Collin Oak Hollow Collin	n Single-far	mily	\$150,000	Development Complete / HB Complete
Prestwyck Collin Oak Hollow Collin	n Single-far	mily	\$180,000	Sold Land
Oak Hollow Collin	Single-far	mily	\$150,000	Development Complete / HB Complete
	Mixed-us	e !	\$190,000	Development Complete / HB Complete
** * * * * * * * * * * * * * * * * * * *	Single-far	mily	\$100,000	Development Complete / HB Complete
Northpointe Crossing Collin	Single-far	mily	\$100,000	Development Complete / HB Complete
McKinney Greens Collin	Single-far	mily	\$150,000	Development Complete / HB Complete
The Dominion Dallas	Single-far	mily	\$250,000	Development Complete / HB Ongoing
Residences at the Stoneleigh Dallas	Condo	:	\$750,000	Unit Sales Ongoing
Mountain Creek Dallas	Multifam	ily	\$225,000	Development Complete / HB Complete
Chateaus of Coppell Dallas	Single-far	mily	\$350,000	Development Ongoing - HB Building
The Bridges at Preston Parker Crossings	Single-far	mily	\$250,000	Development Complete / HB Complete
*Winn Ridge Dento	n Single-far	mily	\$250,000	Development Complete / HB Complete
*Sutton Fields Dento	n Single-far	mily	\$350,000	Development Complete / HB Complete
*Hillstone Pointe Dento	n Single-far	mily	\$250,000	Phase 1: Delivered 12/2017, Remainder Raw Land Sold to Horton & Lennar
*Northlake Estates Dento	n Single-far	mily	\$300,000	Development Ongoing - HB Building
*Creeks of Legacy Dento	n/Collin Single-far	mily :	\$350,000	Development Ongoing - HB Building
University Place Dallas	5	mily	\$450,000	Development Ongoing - HB Building

*Lakewood Hills	Denton	Single-family	\$450,000	Development Ongoing - HB Building
		,		Development Ongoing - HB Building
Steeplechase	Denton	Single-family	\$500,000	
*Mercer Crossing	Dallas	Mixed-use	\$350,000	Development Ongoing - HB Building
*Ownsby Farms	Collin	Single-family	\$300,000	Development Ongoing - HB Building
*Anna Hurricane Creek	Collin	Single-family	\$300,000	PID Bonds issued; Phase 1: Started 9/2018, Currently Being Developed
*Chalk Hill	Collin	Single-family	\$300,000	Phase 1: Started 9/2018, Currently Being Developed
Windsor Hills	Dallas	Single-family	TBD	Pre-development process.
Walden Pond	Kaufman	Single/Multifamily	TBD	Pre-development process.
Mobberly	Denton	Single-family	TBD	Pre-development process.
*Whitewing Trails	Collin	Single- family/Multifamily	\$281,000	PID Bonds issued; Development ongoing.
Denton - Kings Ridge	Denton	Single/Multifamily	\$250,000	Zoning approved.
*Hickory Farms	Dallas	Single-family	TBD	PID bonds issued.
Dove Creek	Collin	Single-family	\$275,000	Under Development
Preston Hills	Collin	Single-family	\$400,000	Under Development
Founders Park	Tarrant	Single/Multifamily	300,000	Development Complete -HB Building
Barcelona	Collin	Single-family	\$350,000	Phase 3; Under Development
Bloomridge	Collin	Single-family	\$300,000	Phase 2; Under Development
Erwin Farms	Collin	Single-family	\$350,000	Phase 3; Under Development
Enchanted Creek	Collin	Single-family	\$300,000	Engineering Phase 2
Alpha Ranch	Wise/Denton	Single-family	\$225,000	Pre-development process.
Bear Creek	Dallas	Single-family	\$250,000	Phase 3; Under Development
Wade Settlement	Collin	Single-family	\$350,000	Phase 2; Development
Falls of Prosper	Collin	Single-family	\$400,000	Phase 2; Development
*Iron Horse	Dallas	Mixed-use	\$250,000	PID bonds issued; Development Ongoing
*Polo Ridge	Kaufman	Single-family	\$350,000	PID bonds issued; Development Ongoing
*City Point	Tarrant	Mixed-use	\$290,000	PID bonds issued; Development Ongoing
*Edgewood Creek	Denton	Single-family	\$300,000	PID bonds issued; Development Ongoing
*Cartwright Ranch	Kaufman	Single-family	\$220,000	PID bonds issued
*Spiritas Ranch	Denton	Single-family	\$250,000	PID bonds issued; Development Ongoing
*Thunder Rock	Burnet	Mixed-use	\$250,000	PID Bonds issued
*Anna Hurricane North	Collin	Single-family	\$300,000	PID Bonds issued
* Collin Creek Redevelopment	Collin	Mixed-use	\$600,000	PID Bonds issued

^{* —} developments utilizing public improvement districts

Executive Biography

Mehrdad Moayedi is the President and Chief Executive Officer of Centurion. Mr. Moayedi has more than thirty years of direct experience in the development industry. With a background in construction and real estate, Mr. Moayedi employs a comprehensive approach to each Centurion development. Mr. Moayedi has extensive knowledge of the interconnection of all parts of residential real estate development.

Before forming JBM Development in 1986, Mr. Moayedi completed several construction and fee development projects in Northeast Tarrant County, Texas subdivisions as well as various construction and remodeling projects. JBM

Development, along with Centurion American Custom Homes, formed Centurion in 1990. The company has become broadly diversified, with residential developments ranging from upscale high-rise residential towers to affordable housing communities for first-time home buyers.

General Development Financing by Centurion

Centurion and its various affiliated special purpose entities, including the Master Developer, utilize a variety of funding sources for the purchase land and subsequent development or redevelopment thereof. Typically, the applicable Centurion affiliate will obtain an acquisition loan from a lender to fund the acquisition of land. To fund horizontal development of such land, Centurion affiliates use a combination of developer equity, builder earnest money, builder payments under lot contracts, development loans from lending institutions, incentives from local governments (including tax increment grants), public/private partnerships, funds from tax-exempt bonds issued by local governments and backed by special assessments on the developable land and other sources of capital.

Centurion has also recently completed a financing (the "Financing") under which acquisition loans relating to certain projects (the "Financing Projects") owned by various Centurion affiliates were refinanced with the proceeds of securities issued by an unaffiliated newly-formed limited liability company created for the purpose of (i) acquiring the property relating to such Financing Projects, (ii) providing funds for limited infrastructure development by the Centurion affiliates related to such Financing Projects and (iii) issuing the bonds secured by inter alia, the property relating to such Financing Projects and certain proceeds derived from lot contracts relating to such Financing Projects. The Financing was completed for the purpose of refinancing loans related to the Financing Projects at a lower rate and achieving debt service savings, terminating certain covenants and freeing up certain collateral related to the refinanced loans, and providing additional funds for development of a portion of the Financing Projects, which funds are expected to be provided at a lower interest rate than development loans typically available relating to the Financing Projects from traditional lenders. Property relating to the Financing Projects is cross-collateralized under the Financing.

The five Financing Projects are comprised of certain projects located in the Dallas-Fort Worth area, one of which is located in a special district and one of which is located in two public improvement districts. The Development, the Master Developer and the City PID Developers were not involved in such Financing.

(REMAINDER OF PAGE INTENTIONALLY LEFT BLANK)

ACQUISITION OF PROPERTY IN THE DEVELOPMENT AND PHASE #1A-1B FINANCING PLAN

Financing Summaries

Set forth below is a financing summary related to acquisition of land in the District by the Master Developer, MM Celina 294 and MM Celina 40. See "—Master Developer Property Acquisition and Financing" and "—MM Celina 294 and MM Celina 40 – Property Acquisition and Financing" for further information.

LAND ACQUISITION FUNDING SUMMARY

Sources of Funds - Land Acquisition

Pod Developers Concurrent Sale Proceeds (Non-Developer Related Entities) ¹	\$ 98,987,035
Trez Capital – MM 3200 Purchase Loan Proceeds ²	\$ 17,489,200
Trez Capital – MM 294 Loan Proceeds ³	\$ 17,770,086
Earnest Money Proceeds – D.R. Horton ⁴	\$ 4,500,000
Earnest Money Proceeds – M/I Homes ⁴	\$ 4,500 000
Total Land Acquisition Proceeds Available	\$ 143,246,321

Uses of Funds - Land Acquisition

Total Cash Purchase Price of District Lands (3,150 Acres) 5	\$ 124,507,035

Developer Available Funds from Purchase and Sale of District Land ⁶	\$ 18,739,286

⁽¹⁾ Includes proceeds from all Pod Developers but excludes acquisition and internal transfers related to MM Celina 294, LLC and MM Celina 40, LLC. A portion of these proceeds related to the GG TC, LP Purchase was made pursuant to a 1031 land exchange. The total purchase price of such land was \$23,000,000, \$1,250,000 of which was delivered in cash. The value shown reflects only the \$1,250,000 of cash value. See "ACQUISITION OF PROPERTY IN THE DEVELOPMENT AND DEVELOPMENT FINANCING PLAN – Master Developer Property Acquisition and Financing."

Set forth below is a financing summary related to construction of the Phase #1A-1B Improvements in the City PID by the City PID Developers. See "SOURCES AND USES" and "—Master Developer Property Acquisition and Financing" for further information.

PHASE #1A-1B IMPROVMENTS FUNDING SUMMARY

Sources of Funds – Phase #1A-1B Improvements

	Phase #1A	Phase #1B	Total
Net Bond Proceeds *	\$ 9,718,212	\$ 3,581,788	\$ 13,300,000
Trez Capital – MM 294 Loan Proceeds ¹	\$ 17,298,555	\$ -	\$ 17,298,555
Developer Contribution	\$ -	\$ 2,746,947	\$ 2,746,947
Total Sources of Funds *	\$ 27,016,767	\$ 6,328,735	\$ 33,345,502

Uses of Funds – Phase #1A-1B Improvements ²

Road Improvements	\$ 5,884,500	\$ 2,355,015	\$ 8,239,515
Water Improvements	\$ 1,040,720	\$ 614,210	\$ 1,654,930
Sanitary Sewer Improvements	\$ 1,550,000	\$ 644,000	\$ 2,194,000
Storm Drainage Improvements	\$ 1,991,000	\$ 645,506	\$ 2,636,506
Soft and Miscellaneous Costs	\$ 1,963,679	\$ 1,005,879	\$ 2,969,558
District Formation Costs	\$ 500,000	\$ 250,000	\$ 750,000
Bond Issuance Costs	\$ 2,208,909	\$ 814,125	\$ 3,023,034
Total Uses of Funds	\$ 15,138,808	\$ 6,328,735	\$ 21,467,543

 $^{^{(2)} \}quad \text{Reflects total available loan amount. The current outstanding balance as of September 3, 2021, is $3,137,071.71.}$

⁽³⁾ Reflects the total portion of the loan used to fund land acquisition and pay loan origination fees to Trez Capital. The MM 294 Loan has an original funding value of \$35,068,641.

⁽⁴⁾ Earnest money from D.R. Horton and M/I Homes provided per the Lot Purchase & Sale Agreements between the Developer and two builders. See "THE DEVELOPMENT – MM Celina 294 and MM Celina 40 – Lot Purchase and Sale Agreements."

Funding Surplus / (Deficit) on Phase #1A-1B Improvements	\$	11,877,959	\$	-	\$	11,877,959
---	----	------------	----	---	----	------------

^{*} Preliminary, subject to change.

Master Developer Property Acquisition and Financing

<u>Property Acquisition, Concurrent Sales and Subsequent Sale</u>. On August 2, 2021, the Master Developer purchased a 3,150 acre parcel of land, all of which is located in the District, for approximately \$125 million. The majority of the purchase price was funded through the concurrent sale of property to MM Celina 294 and the remaining Pod Developers and certain other parties (the "Concurrent Sales"), each as described below. In addition, on September 2, 2021, the Master Developer sold approximately 62.214 acres in the District to GG LPS 1, LP, an affiliate of Ashton Woods.

The following table summarizes the Concurrent Sales and the Subsequent Sale.

Purchaser	Purchase Price	Acres	Pod/Parcel
Squeaky Dynavest South, LP	\$8,242,353.50	67.578	Parcel 1 Pod 1
DNT 27 Partners, Ltd.	\$3,313,260.72	27.165	Parcel 2 Pod 2
Celina D & T, LLC	\$4,846,027.35	41.511	Parcel 3 Pod 3
DNT 455 Crossing, LLC	\$4,669,632	40.00	Parcel 4 Pod 4
Highland Trails Celina LP	\$14,348,664	123.763	Parcel 5 Pod 5
TR 13 Acres Preston Road, LLC	\$3,449,148.32	27.783	Parcel 6 Pod 6
Cow Mountain Investors, L.P.	\$1,478,862	14.00	Parcel 7 Pod 7; Parcel 8 Pod 8
First Texas Homes, Inc.	\$12,005,000	132.077	Parcel 9 Pod 1
Beazer Homes Texas, L.P.	\$11,270,000	111.194	Parcel 9 Pod 2
Cow Mountain Investors, L.P.	\$408,906.70	11.105	Parcel 9 Pod 2 (excluded from District)
Cow Mountain Investors, L.P.	\$1,374,280	13.575	Subdistrict B (excluded from District)
Mattamy Texas LLC	\$14,283,400	128.578	Parcel 9 Pod 3
Lennar Homes of Texas Land and	\$11,931,500	120.789	Parcel 9 Pod 4
Construction, Ltd.			
GG TC, LP (Ashton Woods affiliate)	$1,250,000^{(1)}$	253.446	Parcel 10 Pod 6 & 7
GG LPS 1, LP (Ashton Woods affiliate)	\$6,116,000	62.214	Parcel 11 Pod 5
MM Celina 294, LLC ⁽²⁾	\$25,520,000	292.217	Parcel 13 Pod 8 and Pod 9
MM Celina 40, LLC ⁽²⁾	\$0 (internal transfer)	38.634	Parcel 14 Pod 10
Total Cash Purchase Price	\$124,507,034.59	1,505.629	

⁽¹⁾ The GG TC, LP Purchase was made pursuant to a 1031 land exchange. The total purchase price of such land pursuant to the GG TC, LP contract was \$23,000,000, \$1,250,000 of which was delivered in cash.

Master Developer Acquisition Loan. The remainder of the purchase price not financed with the Concurrent Sales was financed with a loan provided by Trez Capital (2015) Corporation ("Trez") in the amount of \$17,489,200 (the "MM 3200 Purchase Loan"). The MM 3200 Purchase Loan bears interest at a rate of the greater of (i) ten percent (10%) and (ii) the New York Prime Rate, which is the annual lending rate of interest announced from time to time by the JP Morgan Chase & Co., New York, New York, as its prime rate, plus 6.5%, but in no event at a rate that is greater than the maximum non-usurious rate permitted by federal or Texas law. Payments under the Purchase Loan are interest only payments due monthly, with the full principal of the MM 3200 Purchase Loan payable at maturity. The outstanding balance of the MM 3200 Purchase Loan as of September 3, 2021 is \$3,137,071.71. The MM 3200 Purchase Loan matures on July 30, 2022.

MM Turtle Creek, LLC, an affiliate of the Master Developer, and MM Celina 294, are co-borrowers on the MM 3200 Purchase Loan for the purpose of pledging certain land owned by MM Turtle Creek, LLC and MM Celina 294, respectively, as collateral. In connection with the MM 3200 Purchase Loan, the Major Improvement Loan (as defined herein) and the MM 294 Development Loan (as defined herein) (such loans collectively referred to herein as the "MM Entity Loans"), the Master Developer executed a first lien deed of trust in favor of Trez (the "MM 3200 DOT"), which secures payment of the MM Entity Loans on a cross-collateralized basis, and pledges all of the Master Developer's land in the Development. In connection with

⁽¹⁾ Reflects funds available after fund draws used for land acquisition and loan origination fees. Proceeds of the MM 294 Loan may not be used to fund costs associated with Phase #1B.

⁽²⁾ Per the Service and Assessment Plan. See APPENDIX E.

⁽²⁾ Master Developer Affiliate.

the MM Entity Loans, MM Turtle Creek, LLC executed a first lien deed of trust (the "MM Turtle Creek DOT") which secures payment of the MM Entity Loans on a cross-collateralized basis, and pledges certain land owned by MM Turtle Creek, LLC which is not located in the Development. In connection with the MM Entity Loans, MM Celina 294 executed a third lien deed of trust in favor of Trez (the "MM Celina 294 3rd Lien DOT"), which secures payment of the MM Entity Loans on a cross-collateralized basis, and pledges all of the MM Celina 294's land in the Development.

Accordingly, the MM 3200 Purchase Loan is secured by first lien on MM Celina 3200's property in the District, a first lien on MM Turtle Creek, LLC's unconnected property pledged through the MM Turtle Creek DOT, and a third lien on the MM Celina 294 Property pursuant to the MM Celina 294 3rd Lien DOT, as well as certain assignments of contracts and proceeds of reimbursement rights. The MM 3200 Purchase Loan is personally guaranteed by Mehrdad Moayedi.

Major Improvement Bonds and Major Improvements Loan. The Master Developer is responsible for construction of Major Improvements. Concurrently with the issuance of the Bonds, the District is expected to issue the Major Improvement Bonds. The Major Improvement Bonds are expected to fund the Single-Family Major Improvements which will serve the single-family residential portion of the Development. However, in order to assure the third party homebuilders that the Master Developer has access to funding sufficient to complete the major infrastructure projects serving the portion of the District benefitting the Pod Developers in the event that the sale of the bonds does not occur, the Master Developer secured a loan from Trez in the amount of \$60,600,000 (the "Major Improvements Loan"). The Major Improvements Loan bears interest at a rate of ten percent (10%). Interest on the Major Improvements Loan is payable monthly. The Major Improvements Loan matures on January 30, 2022. The current outstanding balance of the Major Improvements Loan is \$1,000, which amount was advanced to provide for the perfection of the liens related to the Major Improvements Loan.

The Major Improvements Loan is secured by a first lien on MM Celina 3200's property in the District, a first lien on MM Turtle Creek's unconnected property pledged through the MM Turtle Creek DOT, and a third lien on the MM Celina 294 Property pursuant to the MM Celina 294 3rd Lien DOT, as well as certain assignments of contracts and proceeds of reimbursement rights. The Major Improvements Loan is personally guaranteed by Mehrdad Moayedi.

The Master Developer obtained the Major Improvements Loan as part of the due diligence process relating to the sale of portions of land within the District to the Builder Pod Developers. It is expected that the Major Improvements Loan will be terminated upon the issuance of the Major Improvement Bonds and that the Single-Family Major Improvements will be funded with the proceeds of the Major Improvement Bonds.

MM Celina 294 and MM Celina 40 – Property Acquisition and Financing

<u>MM Celina 294 Acquisition and Development Funding</u>. On August 2, 2021, subsequent to the Master Developer's acquisition of the land within the District, MM Celina 294 purchased the MM Celina 294 Property (approximately 292.2 acres within the Development) from the Master Developer at a price of \$25,520,000. MM Celina 294 is an affiliate of the Master Developer owned and controlled by Mehrdad Moayedi.

A \$9,000,000 portion of the purchase price for the MM Celina 294 Property was paid with earnest money delivered to MM Celina 294 from M/I Homes and D.R. Horton. See "THE DEVELOPMENT – Lot Purchase and Sale Agreements in the City PID." To finance the remaining portion of the purchase price of the MM Celina 294 Property and construction of improvements which will benefit the MM Celina 294 Property, MM Celina 294 secured a loan in an amount up to \$35,068,641 from Trez (the "MM 294 Loan"). Interest payments on the MM 294 Loan are due on a monthly basis, and principal reduction payments are due on a quarterly basis starting in March 2023. The March 2023 and June 2023 payments are \$2,650,000. All subsequent quarterly principal reduction payments are \$2,700,000. The full principal of the MM 294 Loan is payable at maturity. The MM 294 Loan matures on July 30, 2024. The current outstanding balance of the MM 294 Loan is \$17,770,086.

The MM 294 Loan is secured by (i) a first lien on the MM Celina 294 Property pursuant to a separate deed of trust executed with respect to the MM 294 Loan, which is not cross collateralized (ii) a third lien on the MM Celina 294 Property pursuant to the MM Celina 294 3rd Lien DOT, which is cross-collateralized as described under "ACQUISITION OF PROPERTY IN THE DEVELOPMENT AND PHASE #1A-1B FINANCING PLAN - <u>Master Developer Acquisition Loan</u>" above and (iii) collateral assignments of rights to certain contracts and sales proceeds. The MM 294 Loan is personally guaranteed by Mehrdad Moayedi.

MM Celina 294 expected to fund development on the MM Celina 294 Property, including the Phase #1A Improvements, through funds provided by the Bonds and through funds provided by the MM 294 Loan. MM Celina 294 will

make the Phase #1A Developer Deposit at closing of the Bonds with respect to the portion of the Phase #1A Improvements not expected to be funded by the Bonds. See "SOURCES AND USES OF FUNDS."

The PID Act provides that the lien for the Assessments is a first and prior lien against an Assessed Property within the City PID and is superior to all other liens and claims except liens or claims for State, county, school district, or municipality ad valorem taxes. Additionally, at or prior to delivery of the Bonds, Trez shall consent to and acknowledge the creation of the City PID, the levy of the Assessments and the City PID Assessments and the subordination of the liens securing the MM 294 Loan to the assessment lien on property within the City PID securing payment of the City PID Assessments. As a result, the lien on the property within the City PID securing the Assessments and the City PID Assessments will have priority over the lien on the property within the City PID securing the MM 294 Loan.

<u>MM Celina 40 Acquisition and Development Funding</u>. On August 2, 2021, the Master Developer conveyed approximately 38.6 acres in the District to MM Celina 40. MM Celina 40 is an affiliate of the Master Developer owned and controlled by Mehrdad Moayedi. Such conveyance was an internal transfer, done at no cost to MM Celina 40. There is currently no outstanding debt of MM Celina 40, nor any outstanding debt secured by a pledge of the MM Celina 40 Property.

MM Celina 40 expects to fund the Phase #1B Improvements benefitting the MM Celina 40 Property using a portion of the proceeds of the Bonds, earnest money deposited by Dream Finder and a loan from a third party lender. MM Celina 40 expects to obtain a third-party development loan after closing of the Bonds. Such loan is expected to be secured, inter alia, by the MM Celina 40 Property. MM Celina 40 will make the Phase #1B Developer Deposit at closing of the Bonds with respect to the portion of the Phase #1B Improvements not expected to be funded by the Bonds. See "SOURCES AND USES OF FUNDS."

The PID Act provides that the lien for the Assessments is a first and prior lien against an Assessed Property within the City PID and is superior to all other liens and claims except liens or claims for State, county, school district, or municipality ad valorem taxes. The lien on the property within the City PID securing the Assessments and the City PID Assessments will have priority over the lien on the property within the City PID securing such development loan when acquired by MM Celina 40.

The Capital Recovery Fee Agreement and the Capital Recovery Fee Bonds

The Development Agreement provides for the payment of certain Capital Recovery Fees as outlined under "THE DEVELOPMENT AGREEMENT – <u>Capital Recovery Fees</u>." The City and the District and the Master Developer have entered into an Amended and Restated Capital Recovery Fees Economic Development Agreement (the "Capital Recovery Fee Agreement") under which the City has agreed to collect such Capital Recovery Fees at the time building permits are issued for each single-family residential lot and deposit all Capital Recovery Fees collected upon the issuance of a building permit for the first 2,011 single-family residential lots in the Development into a segregated interest-bearing account up to an amount not to exceed twenty million dollars (\$20,000,000). All Capital Recovery Fees will be provided to the District as a grant, and such Capital Recovery Fees shall be pledged to the payment of the Capital Recovery Fee Bonds. The Capital Recovery Fee Agreement provides that the proceeds of the Capital Recovery Fee Bonds may be used for the construction, acquisition or reimbursement of or for the Public Improvements or any authorized purpose of the District.

Concurrently with the issuance of the Bonds, the District expects to issue the Capital Recovery Fee Bonds to fund the remaining portion of the costs of the Commercial/MF Major Improvements, which Capital Recovery Fee Bonds shall be secured by payments under the Capital Recovery Fee Agreement paid from Capital Recovery Fees. The Capital Recovery Fees are not pledged to and do not secure the payment of the Bonds.

THE ADMINISTRATOR

The following information has been provided by the Administrator. Certain of the following information is beyond the direct knowledge of the District, the District's Financial Advisor and the Underwriter, and none of the District, the District's Financial Advisor or the Underwriter have any way of guaranteeing the accuracy of such information. The Administrator has reviewed this Limited Offering Memorandum and warrants and represents that the information herein under the caption "THE ADMINISTRATOR" does not contain any untrue statement of a material fact or omit to state any material fact necessary in order to make the statements made herein, in the light of the circumstances under which they are made, not misleading.

The City has entered into an agreement with MuniCap, Inc. (the "Administrator") as the Administrator for the City PID to provide specialized services related to the administration of the City PID needed to support the administration of the City PID. The Administrator is a public finance consulting firm with a specialized consulting practice providing services related

to the formation and administration of special tax and special assessment districts. The Administrator currently acts as the administrator for over 200 special assessment and taxing districts in 30 states, including over 40 public improvement districts in the State. MuniCap periodically donates to certain charitable or public events hosted by the City.

The Administrator will primarily be responsible for preparing the annual update to the Service and Assessment Plan. The MuniCap Agreement includes seven general types of services provided by the Administrator: (i) administrative support services related to the Assessments, (ii) delinquency management, (iii) prepayment of Assessments, (iv) arbitrage rebate services, (v) continuing disclosure services, (vi) accounting and audit coordination, and (vii) IRS compliance monitoring.

APPRAISAL OF PROPERTY WITHIN PHASE #1A-1B OF THE CITY PID

The Appraisal

General. Integra Realty Resources – DFW (the "Appraiser"), prepared an appraisal report for the District dated September 27, 2021, based upon a physical inspection of the land in Phase #1A-1B of the City PID conducted on September 21, 2021 (the "Appraisal"). The Appraisal was prepared at the request of the District. The description herein of the Appraisal is intended to be a brief summary only of the Appraisal as it relates to Phase #1A-1B of the City PID. The Appraisal is attached hereto as APPENDIX H and should be read in its entirety. The conclusions reached in the Appraisal are subject to certain assumptions, hypothetical conditions and qualifications, which are set forth therein. See "APPENDIX H — Appraisal of Property Within Phase #1A-1B of the City PID."

Value Estimates. The Appraisal provides the fee simple estate values for the land in Phase #1A-1B of the City PID as of the expected completion of the Phase #1A-1B Improvements. The Appraisal does not reflect the value of the land in Phase #1A-1B of the City PID as if sold to a single purchaser in a single transaction. See "APPENDIX H — Appraisal of Property Within Phase #1A-1B of the City PID." The proceeds of the Bonds will be used to fund a portion of the Phase #1A-1B Improvements. See "SOURCES AND USES" and "THE PHASE #1A-1B IMPROVEMENTS."

The value estimate for the assessable property within Phase #1A-1B of the City PID using the methodologies described in the Appraisal and subject to the limiting conditions and assumptions set forth in the Appraisal, as of July 1, 2023, is \$38,880,000*. It is noted that the Appraisal also valued the land in Phase #2 and Phase #3 of the City PID, but such valuation is not considered herein.

Value to Assessment Lien Ratios

The value to lien ratio estimates for the property located in Phase #1A-1B of the City PID, based on (i) the appraised value of such property using the methodologies described in the Appraisal and subject to the limiting conditions and assumptions set forth in the Appraisal, and (ii) the lien for the Assessments as provided in the Service and Assessment Plan are as follows:

Property	Use	Estimated Appraised Market Value	Assessment	Value to Lien Ratio
Phase #1A	421 Developed Lots	\$28,650,000	\$9,718,212	2.95
Phase #1B	192 Developed Lots	\$ <u>10,230,000</u>	\$ <u>3,581,788</u>	2.86
		\$38,880,000	\$13,300,000	2.92

Extraordinary Assumptions and Hypothetical Conditions. The Appraisal is based upon a number of hypothetical conditions (factors that are known to be false but are presumed to be true for purposes of the appraisal), extraordinary assumptions (defined as assumptions, directly related to a specific assignment, which, if found to be false, could alter the appraiser's opinions or conclusions), ordinary assumptions, and certain limiting conditions. Such conditions and assumptions are described in the Appraisal. See "APPENDIX H — Appraisal of Property Within Phase #1A-1B of the City PID." If the information supplied to the Appraiser is significantly different than the Appraiser's assumption, the Appraiser's results might be affected.

_

^{*} Preliminary; subject to change.

THE MARKET STUDY

Zonda ("Zonda") prepared a development review and market study of the Development (referred to under this heading as the "Subject Property" or the "Development") dated July 2021 (the "Market Study"). The description herein of the Markey Study is intended to be a brief summary only of the Markey Study as it relates to the Development. The Markey Study is included in Appendix J and should be read in its entirety. The conclusions reached in the Markey Study are subject to certain assumptions, hypothetical conditions and qualifications, which are set forth therein. See APPENDIX J. The Market Study did not specifically address the portion of the Development in the City PID separately, but rather confined its analysis to the Development as a whole. No assurance can be given that the conclusions of the Market study relating to the Development will apply in equal measure to the City PID.

The Market Study includes a description of current and future market conditions, retail market trends, office market trends, and absorption and potential future competition in order to analyze relevant real estate market conditions and economic demographic trends in the appropriate market area relative to the Development to assess demand for the planned product mix to be developed in the Development. See APPENDIX J. The Market Study assessed such current and future market conditions and established recommendations regarding phasing, product mix, pricing and the like for the Development. Such recommendations may differ from the current plans for the Development, and no assurance can be given that the Development will be developed in the manner recommended by the Market Study.

Subject to various assumptions and limiting conditions stated in the Market Study, Zonda determined, among other things:

- 1. **Zonda's research and analysis indicates a strong opportunity exists for the development of the Development.** This is based on several factors, including:
 - Strong demand for new homes in the CMA with nearly 4,000 annual starts (up 31% YOY) and 3,200 annual closings (up 29% YOY).
 - Established strong demand at large-scale MPCs in the CMA (Sutton Fields and Light Farms).
 - Unique ability to introduce 40' wide lot product that can mitigate the impact of rising home prices in the CMA and DFW.
 - Recommended price points that target the core of the new home market in the CMA (\$300,000 to \$500,000 53% of starts).
 - Ability to fill the expected demand void as communities in the CMA build-out (Sutton Field, Light Farms, etc.).
 - Vacant developed lot supply levels in the CMA (13.5 months) are significantly constrained (equilibrium is 20 to 24 months).
- 2. The Development will also face some challenges. They include:
 - Local services near the Subject Property remain limited. While this will evolve over time, residents in the area currently must drive 13 miles to larger format shopping options. Mitigating factor is a Brookshire's grocery store is less than five miles away.
 - While current supply levels in the CMA are constrained, an additional 44,400 future platted lots exist in the CMA (Celina and Prosper ISDs). While these lots are not under active development, supply conditions will need to be monitored.
 - Internal competition for sales will be strong at the Subject Property with between four and seven builders concurrently selling homes on each lot size. Adequate product and price segmentation will be needed to minimize internal cannibalization of sales.
- 3. Based on the proposed lot sizes, Zonda's concluded base prices for the Development range from \$310,990 to \$485,490 (July 2021 dollars). In addition to base prices, Zonda estimated that buyers will spend 3.0% of base prices on options and upgrades and 1.0% of base prices on lot premiums to arrive at an average sale price of \$398,629 (\$164/SF). This creates an attractive market position when compared to large-scale communities such as Sutton Fields (\$307,999 to \$515,950), Light Farms (\$390,000 to \$717,000), Green Meadows (\$380,900 to \$649,990), and Cambridge Crossing (\$490,990 to \$654,990).

- 4. Based upon the proposed lot sizes and Zonda's recommended price points, Zonda estimates that the Subject Property could achieve a peak annual absorption pace of 654 homes sold per year. Zonda's hypothetical build-out of the community occurs over the course of roughly 12 to 13 years with a strong mix of product offered throughout much of the lifecycle of the community. At 654 sales per year, the Subject Property would rank as the most active new home community in the Metroplex. As a comparison, the five most active new home communities in the Metroplex started between 507 and 605 homes between 3Q20 and 2Q21. While aggressive, Zonda believes the combination of attractive pricing, high-volume builder partners, established demand in the CMA, and market-wide supply constraints will allow the Subject Property to achieve these absorption levels.
- 5. Historical conditions and market forecast indicate demand for multifamily units. This is based on several factors, including:
 - Positive unit absorption resulting in high occupancies and positive rent growth;
 - Minimal current apartment stock in the CMA portion of the Frisco submarket;
 - Demand has typically been strongest for one-bedroom units; and
 - Continued job growth and development commencing along the Dallas North Tollway and in the Celina area.
- 6. Based upon Zonda's analysis, the Development can likely build-out over the course of 15 years. While demand exists today for both the for-sale and for-rent residential components of the Development, commercial components will need to come online as additional households/rooftops are added both within the Development and in Celina and as infrastructure improvements are completed (i.e. extension of the Dallas North Tollway).

The Market Study provides certain projections regarding absorption of single-family development in the Development, which projections may differ from the expectations described by MM Celina 294, MM Celina 240 and the Master Developer herein. See APPENDIX J.

MM Celina 294, MM Celina 40, the Master Developer and the Underwriter make no representations as to the accuracy, completeness, assumptions or information contained in the Market Study. The assumptions or qualifications with respect to the Market Study are contained therein. There can be no assurance that any such assumptions will be realized, and MM Celina 294, MM Celina 40, the Master Developer and the Underwriter make no representation as to the reasonableness of such assumptions.

BONDHOLDERS' RISKS

Before purchasing any of the Bonds, prospective investors and their professional advisors should carefully consider all of the risk factors described below which may create possibilities wherein interest may not be paid when due or that the Bonds may not be paid at maturity or otherwise as scheduled, or, if paid, without premium, if applicable. The following risk factors (which are not intended to be an exhaustive listing of all possible risks associated with an investment in the Bonds) should be carefully considered prior to purchasing any of the Bonds. Moreover, the order of presentation of the risks summarized below does not necessarily reflect the significance of such investment risks.

THE BONDS ARE SPECIAL OBLIGATIONS OF THE DISTRICT PAYABLE SOLELY FROM THE PLEDGED REVENUES AND OTHER FUNDS COMPRISING THE TRUST ESTATE, AS AND TO THE EXTENT PROVIDED IN THE INDENTURE. THE BONDS DO NOT GIVE RISE TO A CHARGE AGAINST THE GENERAL CREDIT OR TAXING POWER OF THE DISTRICT OR THE CITY AND ARE PAYABLE SOLELY FROM THE SOURCES IDENTIFIED IN THE INDENTURE. THE OWNERS OF THE BONDS SHALL NEVER HAVE THE RIGHT TO DEMAND PAYMENT THEREOF OUT OF ANY FUNDS OF THE DISTRICT OTHER THAN THE PLEDGED REVENUES, AS AND TO THE EXTENT PROVIDED IN THE INDENTURE. NO OWNER OF THE BONDS SHALL HAVE THE RIGHT TO DEMAND ANY EXERCISE OF THE DISTRICT'S OR THE CITY'S TAXING POWER TO PAY THE PRINCIPAL OF THE BONDS OR THE INTEREST OR REDEMPTION PREMIUM, IF ANY, THEREON. THE DISTRICT SHALL HAVE NO LEGAL OR MORAL OBLIGATION TO PAY THE BONDS OUT OF ANY FUNDS OF THE DISTRICT OTHER THAN THE PLEDGED REVENUES.

THE CITY HAS NOT UNDERTAKEN TO REVIEW THIS OFFICIAL STATEMENT OR ASSUMED ANY RESPONSIBILITY FOR THE MATTERS CONTAINED HEREIN. ALL FINDINGS AND DETERMINATIONS BY THE CITY ARE AND HAVE BEEN MADE FOR ITS OWN INTERNAL USES AND PURPOSES IN PERFORMING ITS DUTIES AND OBLIGATIONS UNDER THE DISTRICT LEGISLATION AND THE DEVELOPMENT AGREEMENT. NOTWITHSTANDING ITS APPROVAL OF THE BONDS FOR PURPOSES OF THE DISTRICT LEGISLATION AND

THE DEVELOPMENT AGREEMENT, THE CITY DOES NOT ENDORSE OR IN ANY MANNER, DIRECTLY OR INDIRECTLY, GUARANTEE OR PROMISE TO PAY THE BONDS FROM ANY TAXES OR OTHER SOURCE OF FUNDS OF THE CITY OR GUARANTEE, WARRANT OR ENDORSE THE CREDITWORTHINESS OR CREDIT STANDING OF THE DISTRICT OR IN ANY MANNER GUARANTEE, WARRANT OR ENDORSE THE INVESTMENT QUALITY OR VALUE OF THE BONDS. THE BONDS ARE PAYABLE SOLELY AS DESCRIBED IN THIS OFFICIAL STATEMENT AND ARE NOT IN ANY MANNER PAYABLE WHOLLY OR PARTIALLY FROM ANY FUNDS OR PROPERTIES OTHERWISE BELONGING TO THE CITY.

The ability of the District to pay debt service on the Bonds as due is subject to various factors that are beyond the District's control. These factors include, among others, (a) the ability or willingness of property owners within the City PID to pay the Assessments, (b) cash flow delays associated with the institution of foreclosure and enforcement proceedings against property within the City PID, (c) general and local economic conditions which may impact real property values, the ability to liquidate real property holdings and the overall value of real property development projects, and (d) general economic conditions which may impact the general ability to market and sell the lots within the City PID, it being understood that poor economic conditions within the City PID, State and region may slow the assumed pace of sales of such lots.

The rate of development of the property in the City PID is directly related to the vitality of the residential housing industry. In the event that the sale of land within the City PID should proceed more slowly than expected and MM Celina 294 and MM Celina 40 are unable to pay the Assessments, only the value of the lands, with improvements, will be available for payment of the debt service on the Bonds, and such value can only be realized through the foreclosure or expeditious liquidation of the lands within the City PID. There is no assurance that the value of such lands will be sufficient for that purpose and the expeditious liquidation of real property through foreclosure or similar means is generally considered to yield sales proceeds in a lesser sum than might otherwise be received through the orderly marketing of such real property.

The Underwriter is not obligated to make a market in or repurchase any of the Bonds, and no representation is made by the Underwriter, the District or the District's Financial Advisor that a market for the Bonds will develop and be maintained in the future. If a market does develop, no assurance can be given regarding future price maintenance of the Bonds.

The District has not applied for or received a rating on the Bonds. The absence of a rating could affect the future marketability of the Bonds. There is no assurance that a secondary market for the Bonds will develop or that holders who desire to sell their Bonds prior to the stated maturity will be able to do so.

Assessment Limitations

Annual Installments of Assessments are billed to property owners in the City PID. Annual Installments are due and payable, and bear the same penalties and interest for non-payment, as for ad valorem taxes of municipalities in Texas as set forth under "ASSESSMENT PROCEDURES" herein. Additionally, Annual Installments established by the Service and Assessment Plan correspond to amounts due under the Reimbursement Agreements and the Administrative Expenses for such year. See "ASSESSMENT PROCEDURES" herein. The unwillingness or inability of a property owner to pay regular property tax bills as evidenced by property tax delinquencies may also indicate an unwillingness or inability to make regular property tax payments and Annual Installments of Assessment payments in the future.

In order to pay debt service on the Bonds, it is necessary that Annual Installments are paid in a timely manner. Due to the lack of predictability in the collection of Annual Installments in the City PID, the District has established a Reserve Account in the Reserve Fund, to be funded from the proceeds of the Bonds, to cover delinquencies. The Annual Installments are secured by the Assessment Lien. However, there can be no assurance that foreclosure proceedings will occur in a timely manner so as to avoid depletion of the Reserve Account and delay in payments of debt service on the Bonds. See "BONDHOLDERS' RISKS—Bondholders' Remedies and Bankruptcy" herein.

Upon an ad valorem tax lien foreclosure event of a property within the City PID, any Assessment that is also delinquent will be foreclosed upon in the same manner as the ad valorem tax lien (assuming all necessary conditions and procedures for foreclosure are duly satisfied). To the extent that a foreclosure sale results in insufficient funds to pay in full both the delinquent ad valorem taxes and the delinquent Assessments, the liens securing such delinquent ad valorem taxes and delinquent Assessments would likely be extinguished. Any remaining unpaid balance of the delinquent Assessments would then be an unsecured personal liability of the original property owner.

Based upon the language of Texas Local Government Code, §372.017(b), case law relating to other types of assessment liens and opinions of the Texas Attorney General, the Assessment Lien as it relates to installment payments that

are not yet due should remain in effect following an ad valorem tax lien foreclosure, with future installment payments not being accelerated. Texas Local Government Code §372.018(d) supports this position, stating that an Assessment Lien runs with the land and the portion of an assessment payment that has not yet come due is not eliminated by foreclosure of an ad valorem tax lien.

The Assessment Lien is superior to any homestead rights of a property owner that were properly claimed after the adoption of the Assessment Ordinance. However, an Assessment Lien may not be foreclosed upon if any homestead rights of a property owner were properly claimed prior to the adoption of the Assessment Ordinance ("Pre-existing Homestead Rights") for as long as such rights are maintained on the property. It is unclear under Texas law whether or not Pre-existing Homestead Rights would prevent the Assessment Lien from attaching to such homestead property or instead cause the Assessment Lien to attach, but remain subject to, the Pre-existing Homestead Rights.

The Assessments and the District Major Improvement Assessments, which District Major Improvement Assessments are pledged to the payment of the Major Improvement Bonds have a lien of equal dignity on the parcels assessed therefor. In the event of partial payments of the Annual Installments of the Assessments and the District Major Improvement Assessments, the Collin County Tax Assessor/Collector advises that such partial payments will be applied to the payment of the Annual Installments of the Assessments and the District Major Improvement Assessments on a pro rata basis unless otherwise directed by the payer of such Annual Installments of the Assessments and the District Major Improvement Assessments.

Under Texas law, in order to establish homestead rights, the claimant must show a combination of both overt acts of homestead usage and intention on the part of the owner to claim the land as a homestead. Mere ownership of the property alone is insufficient and the intent to use the property as a homestead must be a present one, not an intention to make the property a homestead at some indefinite time in the future. As of the date of adoption of the Assessment Ordinance, no such homestead rights had been claimed. Furthermore, MM Celina 294 and MM Celina 40 are not eligible to claim homestead rights and as of the date of the Assessment Ordinance, no party owning property in the City PID could claim homestead rights. Consequently, there are and can be no homestead rights on the Assessed Property superior to the Assessment Lien and, therefore, the Assessment Liens may be foreclosed upon by the City.

Failure by owners of the parcels to pay Annual Installments when due, depletion of the Reserve Fund, delay in foreclosure proceedings, or the inability of the City to sell parcels which have been subject to foreclosure proceedings for amounts sufficient to cover the delinquent installments of Assessments levied against such parcels may result in the inability of the District to make full or punctual payments of debt service on the Bonds.

THE ASSESSMENTS CONSTITUTE A FIRST AND PRIOR LIEN AGAINST THE PROPERTY ASSESSED, SUPERIOR TO ALL OTHER LIENS AND CLAIMS EXCEPT LIENS AND CLAIMS FOR STATE, COUNTY, SCHOOL DISTRICT OR MUNICIPALITY AD VALOREM TAXES AND IS A PERSONAL OBLIGATION OF AND CHARGE AGAINST THE OWNERS OF PROPERTY LOCATED WITHIN THE CITY PID.

Amounts Available Under the Reimbursement Agreements Dependent on Actual Cost of Phase #1A and Phase #1B Improvements

Pursuant to the Phase #1A Reimbursement Agreement, the City has agreed to reimburse the District for the actual costs of the Phase #1A Improvements up to \$9,718,212 plus interest (the "Phase #1A Maximum Reimbursement Amount"). To the extent that the actual cost of the Phase #1A Improvements is less than the Phase #1A Maximum Reimbursement Amount, the District will not receive the Phase #1A Maximum Reimbursement Amount pursuant to the Phase #1A Reimbursement Agreement. As described in the Service and Assessment Plan, the costs of the Phase #1A Improvements is estimated to be \$12,429,899*; however, no assurance can be given that the costs of the Phase #1A Improvements will equal or exceed the Phase #1A Maximum Reimbursement Amount.

Pursuant to the Phase #1B Reimbursement Agreement, the City has agreed to reimburse the District for the actual costs of the Phase #1B Improvements up to \$3,581,788 plus interest (the "Phase #1B Maximum Reimbursement Amount"). To the extent that the actual cost of the Phase #1B Improvements is less than the Phase #1B Maximum Reimbursement Amount, the District will not receive the Phase #1B Maximum Reimbursement Amount pursuant to the Phase #1B Reimbursement Agreement. As described in the Service and Assessment Plan, the costs of the Phase #1B Improvements is estimated to be

-

^{*} Preliminary; subject to change.

\$5,264,610*; however, no assurance can be given that the costs of the Phase #1B Improvements will equal or exceed the Phase #1B Maximum Reimbursement Amount.

Payments of Assessments and Annual Installments in Connections with Amounts Due Under the Reimbursement Agreements May Not Match Amortization of the Bonds

Pursuant to the Reimbursement Agreements, the City has agreed to reimburse the District for the actual costs of the Phase #1A-1B Improvements based on actual costs of the Phase #1A-1B Improvements expended. As described under "— Amounts Available Under the Reimbursement Agreements Dependent on Actual Cost of Phase #1A and Phase #1B Improvements" above, amounts to be paid by the City are dependent upon the amounts expended by the City PID Developers and drawn pursuant to the Construction, Funding and Acquisition Agreements and the interest accruing on such draws pursuant to the Reimbursement Agreements. Accordingly the amortization of the Assessments and payments on the Reimbursement Agreements may not match the amortization on the Bonds.

Redemption Risk related to Refunding of City Obligations Under the Reimbursement Agreements

The City may, at its option, issue bonds or other obligations to refund any of the City's obligations under the Reimbursement Agreements. In the event of the issuance of such obligations by the City, Bonds could be redeemed by the District prior to their maturity.

Competition; Real Estate Market

The successful development of the land within the City PID, the success of the Development, and the sale of residential units therein, once such homes are built, may be affected by unforeseen changes in general economic conditions, fluctuations in the real estate market and other factors beyond the control of the City PID Developers. Moreover, the City PID Developers have the right to modify or change their plans for development of the land within the City PID from time to time, including, without limitation, land use changes, changes in overall land and phasing plans, and changes to the type, mix, size and number of units to be developed. No prediction can be made about the state of the real estate market in the future or the availability of financing for potential home buyers.

Contracts that MM Celina 294 and MM Celina 40 may have with individual homebuilders are subject to a myriad of contractual conditions and contingencies, all or some of which if not complied with, could precipitate a termination or winding up of such contractual arrangement for the sale of lots, causing MM Celina 294 and MM Celina 40 to possibly need to execute a different strategy for the development and sale of lots and residential units within the City PID. As described herein, the Assessments are an imposition against the land only. None of MM Celina 294 and MM Celina 40, or any other subsequent landowner is a guarantor of the Assessments and the recourse for the failure of MM Celina 294 and MM Celina 40 or any other landowner to pay the Assessments is limited to the collection proceedings against the land as described herein.

The 87th Legislature passed HB 1543, which took effect September 1, 2021 and requires a person who proposes to sell or otherwise convey real property within a public improvement district to provide to the purchaser of the property, before the execution of a binding contract of purchase and sale, written notice of the obligation to pay public improvement district assessments, in accordance with Section 5.014, Texas Property Code, as amended. In the event a contract of purchase and sale is entered into without the seller providing the notice, the purchaser is entitled to terminate the contract. If MM Celina 294 and MM Celina 40 or homebuilders within the City PID do not provide the required notice and prospective purchasers of property within the City PID terminate a purchase and sale contract, the anticipated absorption schedule may be affected. No assurance can be given that the projected absorption schedule presented in this Limited Offering Memorandum will be realized.

Risks Related to Current Increase in Costs of Building Materials

As a result of the Pandemic, low supply, high demand, and the ongoing trade war, there have been substantial increases in the cost of lumber and other materials, causing many homebuilders and general contractors to experience budget overruns. The City PID Developers are responsible for the construction of the Phase #1A-1B Improvements. The City PID Developers expect to finance a portion of the costs of the Phase #1A-1B Improvements from proceeds of the Bonds and additional funds provided by the City PID Developers. If the Actual Costs of the Phase #1A-1B Improvements are substantially greater than the estimated costs or if the City PID Developers are unable to access building materials in a timely manner, it may affect the ability of the City PID Developers to complete the Phase #1A-1B Improvements or pay the Assessments when due. There is no way to predict whether such cost increases or low supply of building materials will continue or if such continuance will affect the development of the City PID.

Loss of Tax Exemption

The Indenture contains covenants by the District intended to preserve the exclusion from gross income of interest on the Bonds for federal income tax purposes. As discussed under the caption "TAX MATTERS" herein, interest on the Bonds could become includable in gross income for purposes of federal income taxation, retroactive to the date the Bonds were issued, as a result of future acts or omissions of the District in violation of its covenants in the Indenture.

Tax legislation, administrative actions taken by tax authorities, or court decisions, whether at the federal or State level, may adversely affect the tax-exempt status of interest on the Bonds under federal or State law and could affect the market price or marketability of the Bonds. Any such proposal could limit the value of certain deductions and exclusions, including the exclusion for tax-exempt interest. The likelihood of any such proposal being enacted cannot be predicted. Prospective purchasers of the Bonds should consult their own tax advisors regarding the foregoing matters.

Direct and Overlapping Indebtedness, Assessments and Taxes

The ability of an owner of property within the City PID to pay the Assessments could be affected by the existence of other taxes and assessments imposed upon the property. Public entities whose boundaries overlap those of the City PID currently impose ad valorem taxes on the property within the City PID and will likely do so in the future. Such entities could also impose assessment liens on the property within the City PID. The imposition of additional liens, or for private financing, may reduce the ability or willingness of the landowners to pay the Assessments.

Overlapping City PID Assessment and District Major Improvement Assessment

The property in Phase #1A-1B has been assessed with both the Assessments and the District Major Improvement Assessments. The Assessments and the District Major Improvement Assessments, which District Major Improvement Assessments are pledged to the payment of the Major Improvement Bonds have a lien of equal dignity on the parcels assessed therefor. In the event of partial payments of the Annual Installments of the Assessments and the District Major Improvement Assessments, the Collin County Tax Assessor/Collector advises that such partial payments will be applied to the payment of the Annual Installments of the Assessments and the District Major Improvement Assessments on a pro rata basis unless otherwise directed by the payer of such Annual Installments of the Assessments and the District Major Improvement Assessments.

Depletion of Reserve Account of Reserve Fund

Failure of the owners of property within the City PID to pay the Assessments when due could result in the rapid, total depletion of Reserve Account of the Reserve Fund prior to replenishment from the resale of property upon a foreclosure or otherwise or delinquency redemptions after a foreclosure sale, if any. There could be a default in payments of the principal of and interest on the Bonds if sufficient amounts are not available in the Reserve Account of the Reserve Fund. The Indenture provides that if, after a withdrawal from the Reserve Account of the Reserve Fund, the amount in the Reserve Account of the Reserve Fund is less than the Reserve Account Requirement, the Trustee shall transfer an amount from the Pledged Revenue Fund to the Reserve Account of the Reserve Fund sufficient to cure such deficiency, as described under "SECURITY FOR THE BONDS — Reserve Account of the Reserve Fund" herein.

Hazardous Substance

While governmental taxes, assessments and charges are a common claim against the value of a parcel, other less common claims may be relevant. One of the most serious in terms of the potential reduction in the value that may be realized to the assessment is a claim with regard to a hazardous substance. In general, the owners and operators of a parcel may be required by law to remedy conditions relating to releases or threatened releases of hazardous substances. The federal Comprehensive Environmental Response, Compensation and Liability Act of 1980, sometimes referred to as "CERCLA" or "Superfund Act," is the most well-known and widely applicable of these laws. It is likely that, should any of the parcels of land located in the City PID be affected by a hazardous substance, the marketability and value of parcels would be reduced by the costs of remedying the condition, because the purchaser, upon becoming owner, will become obligated to remedy the condition just as is the seller.

The value of the land within the City PID does not take into account the possible liability of the owner (or operator) for the remedy of a hazardous substance condition of the parcel. The District has not independently verified, and is not aware,

that the owner (or operator) of any of the parcels within the City PID has such a current liability with respect to such parcel; however, it is possible that such liabilities do currently exist and that the District is not aware of them.

Further, it is possible that liabilities may arise in the future with respect to any of the land within the City PID resulting from the existence, currently, of a substance presently classified as hazardous but which has not been released or the release of which is not presently threatened, or may arise in the future resulting from the existence, currently, on the parcel of a substance not presently classified as hazardous but which may in the future be so classified. Further, such liabilities may arise not simply from the existence of a hazardous substance but from the method of handling it. All of these possibilities could significantly affect the value of a parcel that is realizable upon a delinquency.

See "THE DEVELOPMENT — Environmental" for discussion of previous Phase One ESA and Supplemental Report performed on property within the City PID.

100 Year Flood Plain

According to the Federal Emergency Management Agency (FEMA) Flood Insurance Rate Map (FIRM) Community Panel Number 48085C0105J, revised on June 2, 2009 an approximately 985-acre portion of the property in the Development is currently located in Zone A which corresponds to special flood hazard areas subject to inundation by the 100-year flood. Mandatory flood insurance purchase requirements apply in areas designated as Zone A. Approximately 55 acres of such flood plain land, 3.2 acres of which are located in Phase #1A of the City PID, are expected to be reclaimed. All 3.2 reclaimed acres in Phase #1A are expected to be utilized for single-family homes. If such property is reclaimed and a letter of map revision obtained, such flood insurance requirements will not apply. A hydrologic study is currently being performed with respect to such reclamation efforts.

Regulation

Development within the City PID may be subject to future federal, state and local regulations. Approval may be required from various agencies from time to time in connection with the layout and design of development in the City PID, the nature and extent of public improvements, land use, zoning and other matters. Failure to meet any such regulations or obtain any such approvals in a timely manner could delay or adversely affect development in the City PID and property values.

Bankruptcy

The payment of Assessments and the ability of the City to foreclose on the lien of a delinquent unpaid Assessment may be limited by bankruptcy, insolvency or other laws generally affecting creditors' rights or by the laws of the State relating to judicial foreclosure. Although bankruptcy proceedings would not cause the Assessments to become extinguished, bankruptcy of a property owner in all likelihood would result in a delay in prosecuting foreclosure proceedings. Such a delay would increase the likelihood of a delay or default in payment of the principal of and interest on the Bonds, and the possibility that delinquent Assessments might not be paid in full

Bondholders' Remedies and Bankruptcy

In the event of default in the payment of principal of or interest on the Bonds or the occurrence of any other Event of Default under the Indenture, and upon the written request of at least 25% the owners of the Bonds, the Trustee shall proceed to protect and enforce its rights and the rights of the owners of the Bonds under the Indenture by such suits, actions or special proceedings in equity or at law, or by proceedings in the office of any board or officer having jurisdiction, either for mandamus or the specific performance of any covenant or agreement contained therein or in aid or execution of any power granted or for the enforcement of any proper legal or equitable remedy, as the Trustee shall deem most effectual to protect and enforce such rights. The issuance of a writ of mandamus may be sought if there is no other available remedy at law to compel performance of the District's obligations under the Bonds or the Indenture and such obligations are not uncertain or disputed. The remedy of mandamus is controlled by equitable principles, so rests with the discretion of the court, but may not be arbitrarily refused. There is no acceleration of maturity of the Bonds in the event of default and, consequently, the remedy of mandamus may have to be relied upon from year to year. The owners of the Bonds cannot themselves foreclose on property within the City PID or sell property within the City PID in order to pay the principal of and interest on the Bonds. The enforceability of the rights and remedies of the owners of the Bonds further may be limited by laws relating to bankruptcy, reorganization or other similar laws of general application affecting the rights of creditors of political subdivisions such as the District. In this regard, should the District file a petition for protection from creditors under federal bankruptcy laws, the remedy of mandamus or the right of the City to seek judicial foreclosure of its Assessment Lien would be automatically stayed and could not be pursued unless

authorized by a federal bankruptcy judge. See "BONDHOLDERS' RISKS — Bankruptcy Limitation to Bondholders' Rights" herein.

Any bankruptcy court with jurisdiction over bankruptcy proceedings initiated by or against a property owner within the City PID pursuant to the Federal Bankruptcy Code could, subject to its discretion, delay or limit any attempt by the City to collect delinquent Assessments, or delinquent ad valorem taxes, against such property owner.

In addition, in 2006, the Texas Supreme Court ruled in *Tooke v. City of Mexia*, 197 S.W.3d 325 (Tex. 2006) ("Tooke") that a waiver of sovereign immunity must be provided for by statute in "clear and unambiguous" language. In so ruling, the Court declared that statutory language such as "sue and be sued", in and of itself, did not constitute a clear and unambiguous waiver of sovereign immunity. In Tooke, the Court noted the enactment in 2005 of sections 271.151-.160, Texas Local Government Code (the "Local Government Immunity Waiver Act"), which, according to the Court, waives "immunity from suit for contract claims against most local governmental entities in certain circumstances." The Local Government Immunity Waiver Act covers entities such as the District and relates to contracts entered into by local government entities, including the District, for providing goods or services to such local government entities.

The District is not aware of any Texas court construing the Local Government Immunity Waiver Act in the context of whether contractual undertakings of local governments that relate to their borrowing powers are contracts covered by such act. Because it is unclear whether the Texas legislature has effectively waived the District's sovereign immunity from a suit for money damages in the absence of District action, the Trustee or the owners of the Bonds may not be able to bring such a suit against the District for breach of the Bonds or the Indenture covenants. As noted above, the Indenture provides that owners of the Bonds may exercise the remedy of mandamus to enforce the obligations of the District under the Indenture. Neither the remedy of mandamus nor any other type of injunctive relief was at issue in Tooke, and it is unclear whether Tooke will be construed to have any effect with respect to the exercise of mandamus, as such remedy has been interpreted by Texas courts. In general, Texas courts have held that a writ of mandamus may be issued to require public officials to perform ministerial acts that clearly pertain to their duties. Texas courts have held that a ministerial act is defined as a legal duty that is prescribed and defined with a precision and certainty that leaves nothing to the exercise of discretion or judgment, though mandamus is not available to enforce purely contractual duties. However, mandamus may be used to require a public officer to perform legally-imposed ministerial duties necessary for the performance of a valid contract to which the State or a political subdivision of the State is a party (including the payment of money due under a contract).

No Acceleration

The Indenture does not contain a provision allowing for the acceleration of the Bonds in the event of a payment default or other default under the terms of the Bonds or the Indenture.

Bankruptcy Limitation to Bondholders' Rights

The enforceability of the rights and remedies of the owners of the Bonds may be limited by laws relating to bankruptcy, reorganization or other similar laws of general application affecting the rights of creditors of political subdivisions such as the District. The District is authorized under Texas law to voluntarily proceed under Chapter 9 of the Federal Bankruptcy Code, 11 U.S.C. 901-946. The District may proceed under Chapter 9 if it (1) is generally not paying its debts, or unable to meet its debts, as they become due, (2) desires to effect a plan to adjust such debts, and (3) has either obtained the agreement of or negotiated in good faith with its creditors, is unable to negotiate with its creditors because negotiation is impracticable, or reasonably believes that a creditor may attempt to obtain a preferential transfer.

If the District decides in the future to proceed voluntarily under the Federal Bankruptcy Code, the District would develop and file a plan for the adjustment of its debts, and the Bankruptcy Court would confirm the plan if (1) the plan complies with the applicable provisions of the Federal Bankruptcy Code, (2) all payments to be made in connection with the plan are fully disclosed and reasonable, (3) the District is not prohibited by law from taking any action necessary to carry out the plan, (4) administrative expenses are paid in full, (5) all regulatory or electoral approvals required under Texas law are obtained and (6) the plan is in the best interests of creditors and is feasible. The rights and remedies of the owners of the Bonds would be adjusted in accordance with the confirmed plan of adjustment of the District's debt.

Management and Ownership

The management and ownership of the City PID Developers and related property owners could change in the future. Purchasers of the Bonds should not rely on the management experience of such entities. There are no assurances that such

entities will not sell the subject property or that officers will not resign or be replaced. In such circumstances, a new developer or new officers in management positions may not have comparable experience in projects comparable to the Development.

Availability of Utilities

The progress of development within the City PID is also dependent upon the City providing an adequate supply of water and sufficient capacity for the collection and treatment of wastewater. If the City fails to supply water and wastewater services to the property within the City PID, the development of the land in the City PID could be adversely affected.

The City currently does not have sufficient wastewater capacity to serve the expected development in the City PID. The City will construct a wastewater treatment plant to serve the Development. The Master Developer is responsible for the cost of pumping and hauling wastewater generated by the Development until the City's wastewater treatment plant is constructed. However, the City will be responsible for the costs associated with pumping and hauling of wastewater if the City facility is not complete within twenty-four months of the City's receipt of the Master Developer's "Developer Contribution" to the construction of the wastewater treatment plant, which is expected to occur at closing of the Bonds. See "THE DEVELOPMENT AGREEMENT."

The City's failure to timely construct a wastewater treatment plant could result in the Master Developer being responsible for the costs of pumping and hauling wastewater generated by the Development, including those portions of the Development which are no longer owned by the Master Developer, for a period of up to twenty-four months. The incursion of substantial costs associated with wastewater pumping and removal may affect the ability of the Master Developer to make full and timely payment of the portion of the Assessments payable by the Master Developer, which could affect the ability of the District to meet its debt service obligations with respect to the Bonds. See "THE DEVELOPMENT AGREEMENT."

General Risks of Real Estate Investment and Development

Investments in undeveloped or developing real estate are generally considered to be speculative in nature and to involve a high degree of risk. The Development will be subject to the risks generally incident to real estate investments and development. Many factors that may affect the City PID, as well as the operating revenues of the City PID Developers, including those derived from the City PID, are not within the control of the City PID Developers. Such factors include changes in national, regional and local economic conditions; changes in long and short term interest rates; changes in the climate for real estate purchases; changes in demand for or supply of competing properties; changes in local, regional and national market and economic conditions; unanticipated development costs, market preferences and architectural trends; unforeseen environmental risks and controls; the adverse use of adjacent and neighboring real estate; changes in interest rates and the availability of mortgage funds to buyers of the homes to be built in the City PID, which may render the sale of such homes difficult or unattractive; acts of war, terrorism or other political instability; delays or inability to obtain governmental approvals; changes in laws; moratorium; acts of God (which may result in uninsured losses); strikes; labor shortages; energy shortages; material shortages; inflation; adverse weather conditions; contractor or subcontractor defaults; and other unknown contingencies and factors beyond the control of the City PID Developers. Further, the operating revenues of the City PID Developers may be materially affected by conditions in any leases in the City PID or contracts for the sale thereof.

The development in the City PID cannot be initiated or completed without the City PID Developers obtaining a variety of governmental approvals and permits, some of which have already been obtained. Certain permits are necessary to initiate construction of each phase of the City PID and to allow the occupancy of residences and to satisfy conditions included in the approvals and permits. There can be no assurance that all of these permits and approvals can be obtained or that the conditions to the approvals and permits can be fulfilled. The failure to obtain any of the required approvals or fulfill any one of the conditions could cause materially adverse financial results for the City PID Developers.

Additionally, recent demand in the real estate sector has resulted in increases in the prices of commodities used for real estate construction and development. There can be no guarantee that prices of such commodities will not continue to increase in the future which may impact the City PID Developers' ability to complete development within the City PID as described herein.

Dependence Upon MM Celina 294 and MM Celina 40

MM Celina 294 and MM Celina 40, as the owners of all of the parcels in the Phase #1A-1B of the City PID, currently have the obligation for payment of 100% of the Assessments. The ability of MM Celina 294 and MM Celina 40 to make full and timely payment of their portion of the Assessments will directly affect the ability of the District to meet its debt service

obligations with respect to the Bonds. The only assets of the MM Celina 294 and MM Celina 40 are their respective land within the District, related permits and development rights, and minor operating accounts. The source of funding for future land development activities and infrastructure construction to develop the lots proposed for the City PID also consists of proceeds from the Bonds and proceeds of lot sales, as well as possible bank financing and equity contributions by MM Celina 294 and MM Celina 40, as applicable. There can be no assurances given as to the financial ability of MM Celina 294 and MM Celina 40 to advance any funds to the District to supplement revenues from the Assessments if necessary, or as to whether the MM Celina 294 and MM Celina 40 will advance such funds.

Moreover, the City will pay to MM Celina 294 and MM Celina 40 or their designee costs for a portion of the Phase #1A-1B Improvements from proceeds of the Bonds. MM Celina 294 and MM Celina 40 will submit reimbursement requests on a monthly basis for costs actually incurred in developing and constructing the Phase #1A-1B Improvements, and be reimbursed in accordance with the Construction, Funding and Acquisition Agreements and the Indenture. See "THE PHASE #1A-1B IMPROVEMENTS – General" and "THE DEVELOPMENT – Expected Build-Out of Single Family Development in the City PID." There can be no assurances given as to the financial ability of MM Celina 294 and MM Celina 40 to complete such improvements

Exercise of Third Party Property Rights

As described herein under "THE DEVELOPMENT — Existing Mineral Rights, Easements and Other Third Party Property Rights", third parties hold title to certain Third Party Rights applicable to real property within and around the City PID, including reservations of mineral rights and royalty interests and easements, pursuant to various instruments in the chain of title for various tracts of land within and around the City PID.

MM Celina 294 and MM Celina 40 do not expect the existence or exercise of such Third Party Property Rights or other third party real property rights in or around the City PID to have a material adverse effect on the Development, the property within the City PID, or the ability of landowners within the City PID to pay Assessments. However, none of the District, the District's Financial Advisor, the Underwriter, MM Celina 294 and MM Celina 40 or the Administrator provide any assurances as to such expectations.

Agricultural Use Valuation and Redemption Rights

All of the land within the City PID is currently entitled to valuation for ad valorem tax purposes based upon its agricultural use. Under Texas law, an owner of land that is entitled to an agricultural valuation has the right to redeem such property after a tax sale for a period of two years after the tax sale by paying to the tax sale purchaser a 25% premium, if redeemed during the first year, or a 50% premium, if redeemed during the second year, over the purchase price paid at the tax sale and certain qualifying costs incurred by the purchaser. Although Assessments are not considered a tax under Texas law, the PID Act provides that the lien for Assessments may be enforced in the same manner as a lien for ad valorem taxes. This shared enforcement mechanism raises a possibility that the right to redeem agricultural valuation property may be available following a foreclosure of a lien for Assessments, though there is no indication in Texas law that such redemption rights would be available in such a case.

The City PID Developers expect that the agricultural use valuations within the City PID will be terminated by the end as each phase develops.

Successor Trustee

The Indenture provides a contractual limitation which limits the compensation of the Trustee under the terms thereof. In the event that at some point subsequent to the date of the Indenture, the Trustee reasonably expects that the value to be received under the Indenture would otherwise exceed the value limitation established under the terms of the Indenture but for such contractual limitation, the Trustee may seek to (i) amend the Indenture to increase such value if such amendment may be made in accordance with applicable Texas law and the Indenture or (ii) resign as trustee and paying agent pursuant to the terms of the Indenture. Any such amendment to the Indenture (including a supplement appointing a successor trustee) would have to be made in accordance with the terms of the Indenture. Any successor trustee would have to satisfy the qualifications set forth in, and be appointed in accordance with the terms of, the Indenture. Under certain facts and circumstances, a delay in identifying or appointing a qualified successor trustee to assume the duties and responsibilities of trustee under the Indenture and in accordance with applicable Texas law could result in the delay of certain remedies being available to the Owners of the Bonds. See "APPENDIX B — FORM OF INDENTURE" for more information regarding the process of amending or supplementing the Indenture and the appointment of a successor trustee.

The Indenture provides that, if the position of Trustee shall become vacant for any reason, a successor Trustee may be appointed within one year after any such vacancy shall have occurred by the Owners of at least 25% of the aggregate outstanding principal of the Bonds by an instrument or concurrent instruments in writing signed and acknowledged by such Owners or their attorneys-in-fact, duly authorized and delivered to such successor Trustee, with notification thereof being given to the predecessor Trustee and the District. Until such successor Trustee shall have been appointed by the Owners the Bonds, the District shall forthwith (and in no event in excess of 30 days after such vacancy occurs) appoint a Trustee to act hereunder. Copies of any instrument of the District providing for any such appointment shall be delivered by the District to the Trustee so appointed. The District shall mail notice of any such appointment to each Owner of any Outstanding Bonds within 30 days after such appointment. Any appointment of a successor Trustee made by the District immediately and without further act shall be superseded and revoked by an appointment subsequently made by the Owners of Bonds. See "APPENDIX B — FORM OF INDENTURE" for more information regarding the process of amending or supplementing the Indenture and the appointment of a successor trustee.

Potential Future Changes in the PID Act

During prior sessions and interim business of the Texas legislature, various proposals and reports have been presented by committees of Texas Senate and Texas House of Representative which suggest or recommend changes to the PID Act relating oversight of bonds secured by special assessments including adopting requirements relating to levels of build out or adding state level oversight in connection with the issuance of bonds secured by special assessments under the PID Act. To date, no legislation has been introduced to act on such recommendations; however, it is impossible to predict what new proposals may be presented regarding the PID Act and the issuance of special assessment bonds during any upcoming legislative sessions, whether such new proposals or any previous proposals regarding the same will be adopted by the Texas Senate and House of Representatives and signed by the Governor, and, if adopted, the form thereof. It is impossible to predict with certainty the impact that any such future legislation will or may have on the security for the Bonds.

Use of Appraisal

Caution should be exercised in the evaluation and use of valuations included in the Appraisal. The Appraisal is an estimate of market value as of a specified date based upon assumptions and limiting conditions and any extraordinary assumptions specific to the relevant valuation and specified therein. The estimated market value specified in the Appraisal is not a precise measure of value, but is based on a subjective comparison of related activity taking place in the real estate market. The valuation set forth in the Appraisal is based on various assumptions of future expectations and while the appraiser's forecasts for properties in the City PID is considered to be reasonable at the current time, some of the assumptions may not materialize or may differ materially from actual experience in the future. The Bonds will not necessarily trade at values determined solely by reference to the underlying value of the properties in the City PID.

In performing its analysis, the Appraiser makes numerous assumptions with respect to general business, economic and regulatory conditions and other matters, many of which are beyond the Appraiser's, Underwriter's and District's control, as well as certain factual matters. Furthermore, the Appraiser's analysis, opinions and conclusions are necessarily based upon market, economic, financial and other circumstances and conditions existing prior to the valuation and date of the Appraisal.

Master Developer, MM Celina 294 and MM Celina 40 Principal Financial Relationships and Other Matters Relating to the Master Developer, MM Celina 294, MM Celina 40 and Affiliates Thereof

Set forth below is a summary of certain litigation and other matters involving certain affiliates of Centurion. No assurances can be given as to the result of the following lawsuits or any charges related thereto or the impact, if any, of such result on one or more of Mehrdad Moayedi ("Moayedi"), the operations of Centurion, and the Master Developer's, MM Celina 294's or MM Celina 40's ability to continue funding the Development.

Investigation of United Development Funding. Subsidiaries of Centurion American are involved in the development of master planned residential community and mixed-use projects. Some of these projects have previously been developed using funding provided by various entities associated with United Development Funding ("UDF"), including United Development Funding IV, a publicly traded real estate investment trust ("UDF IV"). In connection with governmental investigations of UDF (the "UDF Investigations"), Centurion and some of its employees were contacted in mid-2016 to provide certain information to such governmental fact-finders as part of an information gathering process on the UDF Investigations. Centurion and its employees fully complied with the information gathering process. Neither Centurion nor any of its employees or affiliates have received any information indicating that they are either targets or subjects of any governmental investigation.

Westlake Entrada/Flower Mound Riverwalk Project (the "Entrada/Riverwalk Lawsuit"). In August 2018, a minority owner of one Riverwalk Project entity, FZ WLRW, LLC (the "Westlake Plaintiff"), brought suit against Centurion, LLSF, LLC ("LLSF"), MRW Investors, LLC ("MRW"), and Moayedi (collectively, the "Defendants") and other parties involved in structuring the financing of the Entrada and Riverwalk Projects. Most claims have been nonsuited or dismissed. Following a hearing on Defendants' motions for summary judgment, Moavedi is no longer a Defendant in this case. The only remaining claims are the Westlake Plaintiff's direct and derivative claims for breach of fiduciary duty and breach of contract against LLSF. LLSF filed Motions to exclude each of Westlake Plaintiff's purported experts. Additionally, Former Defendants Centurion American Custom Homes, Inc. d/b/a Centurion American Development Group and MRW ("Former Defendants") have filed a motion for attorneys' fees as prevailing party in a derivative action ("Fee Motion") against the Westlake Plaintiff. Further, On March 25, 2021, Plaintiff's former expert Columbus (Sandy) Alexander filed suit against Plaintiff's law firm (MacDonald Devin, P.C.) regarding unpaid fees for work done in this lawsuit. On May 5, 2021, based upon the affidavit of Sandy Alexander, LLSF and Moayedi moved for sanctions against: (1) Plaintiff; (2) Frank Zaccanelli; (3) Greg Ziegler; and (4) MacDonald Devin, P.C. In lieu of ruling on the Motion for Sanctions, the Court ordered the parties to participate in mediation. The parties participated in an unsuccessful mediation in September 2021, and ruling on a motion for jury trial has been continued until after November 29, 2021. The court has delayed ruling on the motion to exclude and the Fee Motion, and hearings for rulings on such motions are in the process of being scheduled. The Westlake Plaintiff also filed a lis pendens against property owned by MRW in the Riverwalk Project on September 17, 2021.

Rainier Medical Investors LLC & RMI River Walk Investors LP v. Centurion Riverwalk, LLC, et al., in Denton County, Texas. Plaintiff Rainier Medical Investors LLC and Plaintiff RMI River Walk Investors, LP ("Rainier Plaintiffs") brought claims against Defendant Centurion Riverwalk, LLC ("Centurion") and Defendant 2M Riverwalk, LLC ("2M," together with Centurion, "Rainier Defendants") and alleged various causes of action against other defendants, including Defendant Megatel Lakeshores TH, LLC ("Megatel TH"). Megatel TH asserted a cross-petition against Rainier Defendants and Third-Party Defendant Moavedi for statutory fraud, fraudulent inducement, and breach of contract ("Cross-Claims"), On May 27, 2020, Megatel TH non-suited without prejudice its claims against Moayedi. On July 8, 2020, the Court signed an order dismissing, with prejudice, all claims between the Rainier Plaintiffs and Rainier Defendants. On April 29, 2021, Megatel TH filed an agreed scheduling order. However, the Court did not sign the Order because the proposed September 20, 2021 trial date was no longer available. Thereafter, without a signed scheduling order reopening discovery, Megatel TH propounded written discovery to the Rainier Defendants and noticed the depositions of the Rainier Defendants. The Rainier Defendants timely objected as discovery was closed. On June 9, 2021, the Rainier Defendants filed their motion for summary judgment. Thereafter, Megatel TH moved to reopen and to compel discovery. On July 15, the Court heard Megatel TH's motion to enter new scheduling order, motions to quash depositions, and objections to discovery. The judge granted Megatel's motions and re-opened discovery. The Rainier Defendants were ordered by the Court to respond to Megatel TH's written discovery by August 16, 2021. Additionally, the Rainier Defendants' summary judgment motion, which was originally set for hearing on August 11, 2021, was continued by the Court until after November 30, 2021. Further, the Court ordered the depositions of the Rainier Defendants and Non-Party Travis Boghetich. Megatel TH conducted such depositions on September 15, 2021. Currently, there is no trial date set in this case.

Megatel Homes III, LLC v. Wilbow-Windhaven Development Corporation v. Centurion Windhaven, LP, et al.; in Denton County Texas. Plaintiff Megatel Homes III, LLC ("Megatel") brought claims against both Defendant Wilbow Windhaven Development Corp. ("Wilbow"), Defendant Centurion Acquisitions, LP ("CA"), and Defendant CADG Windhaven, LLC ("CADG," collectively with CA, "Centurion Defendants"). Megatel's claims against Wilbow consist of request for Declaratory Judgment; Breach of Contract; and Indemnity. Megatel's claims against CA and CADG consist of Breach of Contract; Fraud; and Indemnity. A Motion to Expunge Lis Pendens was granted by court on October 2, 2020. Megatel re-filed the Lis Pendens and Wilbow filed a Motion to Expunge. The court granted the Motion to Expunge the Lis Pendens on May 19, 2021. No trial date is set.

<u>Megatel Claims</u>. Megatel has brought several additional causes of action against Moayedi, Centurion (and certain of its affiliates) and UDF as listed below. Megatel has asserted various allegations of fraud, RICO violations, conspiracy, breach of fiduciary duty, and others in what Centurion believes to be an attempt to force Moayedi, Centurion and UDF to settle with Megatel. In addition to the filing of the below lawsuits, Megatel has also filed Lis Pendens against property owned by third-parties, has sent letters to Megatel's competitors attempting to interfere with their relationship with Centurion and has possibly partnered with parties believed to be adversarial to Moayedi, Centurion and UDF. Centurion continues to aggressively fight against these actions and against what it believes to be the baseless claims made in the lawsuits.

1. Cause No. 3:20-CV-00688-L: Megatel Homes, LLC, et al. v. Mehrdad Moayedi, et al., in U.S. District Court, Northern District of Texas;

- 2. Cause No. DC-19-08774 in the 160th Judicial District Court, Dallas Co., Texas; Megatel Homes, LLC, et. al. v. United Development Funding L.P., et. al.:
- 3. Cause No. 380-02960-2020 in the 380th District Court, Collin County, Texas; Megatel Homes III, LLC v. MM Plano 54, LLC;
- 4. Cause No. DC-19-18033 in the 160th District Court, Dallas County, Texas; Megatel Homes III, LLC v. CADG Mercer MM Holdings, LLC et. al.;
- 5. Cause No. 219-01995-2021 in the 219th Judicial District Court, Collin County, Texas; Megatel Homes III, LLC v. CTMGT Erwin Farms, LLC and CADG Erwin Farms, LLC;
- 6. Cause No. 199-01546-2021 in the 199th Judicial District Court, Collin County, Texas; Megatel Homes III, LLC v. CTMGT Frontier 80, LLC;
- 7. Cause No. DC-21-08227 in the 68th District Court, Dallas County, Texas; Megatel Homes III, LLC v. MM Finished Lots, LLC and CADG Shady Side, LLC; and
- 8. Cause No. 1-21-0893 in the 439th District Court, Rockwall County, Texas; Megatel Homes III, LLC v. One Verandah, LP and MM Verandah, LLC.
- 9. Cause No. 21-8109-431; Megatel Homes III, LLC v. MM Northlake Phase 203, LLC, as successor in interest to CADG Property Holdings III, LLC.

Infectious Disease Outbreak - COVID-19

The outbreak of COVID-19, a respiratory disease caused by a new strain of coronavirus, has been characterized as a pandemic (the "Pandemic") by the World Health Organization and is currently affecting many parts of the world, including the United States and Texas. On January 31, 2020, the Secretary of the United States Health and Human Services Department declared a public health emergency for the United States. On March 13, 2020, the President of the United States declared the Pandemic a national emergency and the Governor of Texas (the "Governor") declared a state of disaster for all counties in the State in response to the Pandemic. Under State law, the proclamation of a state of disaster by the Governor may not continue for more than 30 days unless renewed. The Governor has renewed his declaration monthly, most recently on August 30, 2021. On March 25, 2020, in response to a request from the Governor, the President issued a Major Disaster Declaration for the State. Subsequently, the President's Coronavirus Guidelines for America and the United States Centers for Disease Control and Prevention called upon Americans to take actions to slow the spread of COVID-19 in the United States.

Pursuant to Chapter 418 of the Texas Government Code, the Governor has broad authority to respond to disasters, including suspending any regulatory statute prescribing the procedures for conducting state business or any order or rule of a state agency that would in any way prevent, hinder, or delay necessary action in coping with the disaster, and issuing executive orders that have the force and effect of law. The Governor has since issued a number of executive orders relating to COVID-19 preparedness and mitigation.

In early March 2021, the Governor issued Executive Order GA-34, effective as of March 10, 2021, which supersedes previous executive orders imposing mask requirements and limiting business capacity. Executive Order GA-34 provides that in counties not in an area of high hospitalization, no mayor or county judge may require face coverings. In counties located in areas with high hospitalizations, Executive Order GA-34 allows a county judge to use COVID-19 mitigation strategies, but the COVID-19 mitigation strategies may not require businesses to operate at less than 50% of total occupancy and may not impose any occupancy limits on churches, schools (including institutions of higher education), or childcare services. Additionally, Executive Order GA-34 prohibits jail time as a penalty for violating orders issued in response to COVID-19 or any penalties for failure to wear face coverings. Executive Order GA-34 remains in full force and effect unless modified, amended, rescinded, or superseded by the Governor. For additional information regarding Executive Orders and other actions of the Governor, see www.gov.texas.gov.

Most of the federal and state actions and policies under the aforementioned disaster declarations are focused on limiting instances where the public can congregate or interact with each other, which affects the operation of businesses and directly impacts the economy. Since the disaster declarations were made, the Pandemic has negatively affected travel, commerce, and financial markets globally, and is widely expected to continue negatively affecting economic growth and financial markets worldwide. Stock values and crude oil prices, in the United States and globally, have seen significant declines attributed to COVID-19 concerns. Texas may be particularly at risk from any global slowdown, given the prevalence of international trade in the State and the risk of contraction in the oil and gas industry and spillover effects into other industries.

Such adverse economic conditions, if they continue, may reduce or negatively affect economic conditions in the City PID and lead to unemployment for property owners within the City PID or may otherwise have a negative impact on the sale

of parcels, lots or homes within the City PID. The Bonds are secured by Contract Revenues consisting of Assessments levied on benefitted property within the City PID. If lot or home sales are negatively impacted by the Pandemic, the City PID Developers will continue to be responsible for the payment of the Assessments on the lots and homes owned by them.

The District continues to monitor the spread of COVID-19 and is working with local, state, and national agencies to address the potential impact of the Pandemic upon the District. While the potential impact of the Pandemic on the District cannot be quantified at this time, the continued outbreak of COVID-19 could have an adverse effect on the District's operations and financial condition. None of the District, the Financial Advisor, the Underwriter or the City PID Developers can predict the impact the Pandemic may have on the District, the financial and operating condition of the City PID Developers, the projected buildout schedule, home prices and buildout values or an investment in the Bonds.

Risk from Weather Events

All of the State, including the City and the District, is subject to extreme weather events that can cause loss of life and damage to property through strong winds, flooding, heavy rains and freezes, including events similar to the severe winter storm that the continental United States experienced in February 2021, which resulted in disruptions in the Electric Reliability Council of Texas power grid and prolonged blackouts throughout the State. It is impossible to predict whether similar events will occur in the future and the impact they may have on the City or the District, including land within the City PID.

Judicial Foreclosures

Judicial foreclosure proceedings are not mandatory; however, the City has covenanted in the Interlocal Agreement to order and cause such actions to be commenced, and the District has covenanted to take all action necessary to pursue Contract Revenues as outlined in the Indenture. In the event a foreclosure is necessary, there could be a delay in payments to owners of the Bonds pending prosecution of the foreclosure proceedings and receipt by the District of the proceeds of the foreclosure sale. It is possible that no bid would be received at the foreclosure sale, and, in such event, there could be an additional delay in payment of the principal of and interest on the Bonds or such payment may not be made in full. Moreover, in filing a suit to foreclose, the City must join other taxing units that have claims for delinquent taxes against all or part of the same property; the proceeds of any sale of property within the District available to pay debt service on the Bonds may be limited by the existence of other tax liens on the property. See "OVERLAPPING TAXES AND DEBT." Collection of delinquent taxes, assessments and the Assessments may be adversely affected by the effects of market conditions on the foreclosure sale price, and by other factors, including taxpayers' right to redeem property within two years of foreclosure for residential and agricultural use property and six months for other property, and by a time-consuming and expensive collection procedure.

No Credit Rating

The District has not applied for or received a rating on the Bonds. Even if a credit rating had been sought for the Bonds, it is not anticipated that such a rating would have been investment grade. The absence of a rating could affect the future marketability of the Bonds. There is no assurance that a secondary market for the Bonds will develop or that holders who desire to sell their Bonds prior to the stated maturity will be able to do so. Occasionally, because of general market conditions or because of adverse history or economic prospects connected with a particular issue, secondary market trading in connection with a particular issue is suspended or terminated. Additionally, prices of issues for which a market is being made will depend upon then generally prevailing circumstances. Such prices could be substantially different from the original purchase price.

Limited Secondary Market for the Bonds

The Bonds may not constitute a liquid investment, and there is no assurance that a liquid secondary market will exist for the Bonds in the event an Owner thereof determines to solicit purchasers for the Bonds. Even if a liquid secondary market exists, there can be no assurance as to the price for which the Bonds may be sold. Such price may be lower than that paid by the current Owners of the Bonds, depending on the progress of development of the City PID subject to the Assessments, existing real estate and financial market conditions and other factors.

TAX MATTERS

Opinion

Bond Counsel will render its opinion that, under existing law, and assuming compliance with certain covenants and the accuracy of certain representations, discussed below, interest on the Bonds is excludable from gross income for federal income tax purposes and is not a specific preference item for purposes of the federal alternative minimum tax. (See APPENDIX F – Form of Bond Counsel's Opinion.)

Section 103 of the Internal Revenue Code of 1986, as amended (the "Code") establishes certain requirements that must be met at and subsequent to the issuance of the Bonds in order for interest on the Bonds to be and remain excludable from federal gross income. Included among these continuing requirements are certain restrictions and prohibitions on the use of bond proceeds, yield and other restrictions on the investment of gross proceeds and other amounts, and the arbitrage rebate requirement that certain earnings on gross proceeds be rebated to the federal government. Failure to comply with these continuing requirements may cause interest on the Bonds to become includable in gross income for federal income tax purposes retroactively to the date of their issuance. The District has covenanted to comply with certain procedures, and has made certain representations and certifications designed to assure compliance with these Code requirements. In rendering its opinion, Bond Counsel will rely on these covenants, on representations and certifications of the District relating to matters solely within its knowledge (which Bond Counsel has not independently verified), and will assume continuing compliance by the District.

The statutes, regulations, published rulings, and court decisions on which Bond Counsel has based its opinion are subject to change by Congress, as well as to subsequent judicial and administrative interpretation by courts and the Internal Revenue Service (the "Service"). No assurance can be given that such law or its interpretation will not change in a manner that would adversely affect the tax treatment of receipt or accrual of interest on, or the acquisition, ownership, market value, or disposition of, the Bonds. No ruling concerning the tax treatment of the Bonds has been sought from the Service, and the opinion of Bond Counsel is not binding on the Service. The Service has an ongoing audit program of tax-exempt obligations to determine whether, in the Service's view, interest on such tax-exempt obligations is excludable from gross income for federal income tax purposes. No assurance can be given regarding whether or not the Service will commence an audit of the Bonds. If such an audit were to be commenced, under current procedures, the Service would treat the District as the taxpayer, and owners of the Bonds would have no right to participate in the audit process. In this regard, in responding to or defending an audit with respect to the Bonds, the District might have different or conflicting interests from those of the owners of the Bonds.

In rendering the foregoing opinions, Bond Counsel will rely upon the representations and certifications of the District made in a certificate dated the date of delivery of the Bonds pertaining to the use, expenditure, and investment of the proceeds of the Bonds and will assume continuing compliance with the provisions of the Order subsequent to the issuance of the Bonds. The Order contains covenants by the District with respect to, among other matters, the use of the proceeds of the Bonds, the manner in which the proceeds of the Bonds are to be invested, the reporting of certain information to the United States Treasury, and rebating any arbitrage profits to the United States Treasury. Failure to comply with any of these covenants would cause interest on the Bonds to be includable in the gross income of the owners thereof from date of the issuance of the Bonds.

The opinions set forth above are based on existing law and Bond Counsel's knowledge of relevant facts on the date of issuance of the Bonds. Such opinions are an expression of professional judgment and are not a guarantee of result. Except as stated above, Bond Counsel expresses no opinion regarding any other federal, state, or local tax consequences under current law or proposed legislation resulting from the receipt or accrual of interest on, or the acquisition, ownership, or disposition of, the Bonds. Further, Bond Counsel assumes no obligation to update or supplement its opinions to reflect any facts or circumstances that may come to its attention or any changes in law that may occur after the issuance date of the Bonds. In addition, Bond Counsel has not undertaken to advise in the future whether any events occurring after the issuance date of the Bonds may affect the tax-exempt status of interest on the Bonds.

Original Issue Discount

Certain of the Bonds (the "Discount Bonds") may be offered and sold to the public at an "original issue discount" ("OID"). OID is the excess of the stated redemption price at maturity (the principal amount) over the "issue price" of such Bonds. In general, the issue price of Discount Bonds is the first price at which a substantial amount of Discount Bonds of the same maturity are sold to the public (other than bond houses, brokers, or similar persons or organizations acting in the capacity of underwriters, placement agents, or wholesalers).

For federal income tax purposes, OID accrues to the owner of a Discount Bond over such Discount Bond's period to maturity based on the constant interest rate method, compounded semiannually (or over a shorter permitted compounding interval selected by the owner). Bond Counsel is of the opinion that the portion of OID that accrues during the ownership period of a Discount Bond (i) is interest excludable from the owner's gross income for federal income tax purposes to the same extent, and subject to the same considerations discussed above, as is other interest on the Bonds, and (ii) is added to the owner's tax basis for purposes of determining gain or loss on the maturity, redemption, sale, or other disposition of that Discount Bond. OID may be treated as continuing to accrue even if payment of the Discount Bonds becomes doubtful in the event that the District encounters financial difficulties, and it is treated as interest earned by cash-basis owners, even though no cash corresponding to the accrual is received in the year of accrual. An owner's adjusted basis in a Discount Bond is increased by accrued OID for purposes of determining gain or loss on sale, exchange, or other disposition of such Discount Bond.

The federal income tax consequences of the acquisition, ownership, redemption, sale, or other disposition of Discount Bonds not purchased in the initial offering at the initial offering price may be determined according to rules different from those described above. Owners of such Discount Bonds should consult their tax advisors regarding the federal, state, and local income tax treatment and consequences of acquisition, ownership, redemption, sale, or other disposition of such Discount Bonds.

Original Issue Premium

Certain maturities of the Bonds (the "Premium Bonds") may be offered and sold to the public at prices greater than their stated redemption prices (the principal amount) payable at maturity ("Bond Premium"). In general, under section 171 of the Code, an owner of a Premium Bond must amortize the bond premium over the remaining term of the Premium Bond, based on the owner's yield over the remaining term of the Premium Bond determined based on constant yield principles (in certain cases involving a Premium Bond callable prior to its stated maturity date, the amortization period and yield may be required to be determined on the basis of an earlier call date that results in the lowest yield on such Bond). An owner of a Premium Bond must amortize the bond premium by offsetting the qualified stated interest allocable to each interest accrual period under the owner's regular method of accounting against the bond premium allocable to that period. In the case of a tax-exempt Premium Bond, if the bond premium allocable to an accrual period exceeds the qualified stated interest allocable to that accrual period, the excess is a nondeductible loss. Under certain circumstances, the owner of a Premium Bond may realize a taxable gain upon disposition of the Premium Bond even though it is sold or redeemed for an amount less than or equal to the owner's original acquisition cost. Owners of any Premium Bonds should consult their own tax advisors regarding the treatment of bond premium for federal income tax purposes, including various special rules relating thereto, and state and local tax consequences, in connection with the acquisition, ownership, amortization of bond premium on, sale, exchange, or other disposition of Premium Bonds.

Collateral Tax Consequences Summary

The following discussion is a brief discussion of certain collateral federal income tax consequences resulting from the purchase, ownership, or disposition of the Bonds. It does not purport to address all aspects of federal taxation that may be relevant to a particular owner of a Bond. This discussion is based on existing statutes, regulations, published rulings, and court decisions, all of which are subject to change or modification, retroactively. Prospective investors should be aware that the ownership of such obligations may result in collateral federal income tax consequences to various categories of persons, such as corporations (including S corporations and foreign corporations), financial institutions, property and casualty and life insurance companies, individual recipients of Social Security and railroad retirement benefits, individuals otherwise eligible for the earned income tax credit, and taxpayers deemed to have incurred or continued indebtedness to purchase or carry obligations the interest on which is excluded from gross income for federal income tax purposes. Interest on the Bonds may be taken into account in determining the tax liability of foreign corporations subject to the branch profits tax imposed by section 884 of the Code.

THE DISCUSSION CONTAINED HEREIN MAY NOT BE EXHAUSTIVE. PROSPECTIVE INVESTORS, INCLUDING THOSE WHO ARE SUBJECT TO SPECIAL PROVISIONS OF THE CODE, SHOULD CONSULT THEIR OWN TAX ADVISORS AS TO THE TAX TREATMENT WHICH MAY BE ANTICIPATED TO RESULT FROM THE PURCHASE, OWNERSHIP, AND DISPOSITION OF TAX-EXEMPT OBLIGATIONS BEFORE DETERMINING WHETHER TO PURCHASE THE BONDS.

Under section 6012 of the Code, owners of tax-exempt obligations, such as the Bonds, may be required to disclose interest received or accrued during each taxable year on their returns of federal income taxation.

Section 1276 of the Code provides for ordinary income tax treatment of gain recognized upon the disposition of a tax exempt obligation, such as the Bonds, if such obligation was acquired at a "market discount" and if the fixed maturity of such obligation is equal to, or exceeds, one year from the date of issue. Such treatment applies to "market discount bonds" to the extent such gain does not exceed the accrued market discount of such bonds; although for this purpose, a de minimis amount of market discount is ignored. A "market discount bond" is one which is acquired by the owner at a purchase price which is less than the stated redemption price at maturity or, in the case of a bond issued at an original issue discount, the "revised issue price" (i.e., the issue price plus accrued original issue discount). The "accrued market discount" is the amount which bears the same ratio of the market discount as the number of days during which the holder holds the obligation bears to the number of days between the acquisition date and the final maturity date.

State, Local, and Foreign Taxes

Investors should consult their own tax advisors concerning the tax implications of the purchase, ownership, or disposition of the Bonds under applicable state or local laws. Foreign investors should also consult their own tax advisors regarding the tax consequences unique to investors who are not United States persons.

Changes in Law

Tax legislation, administrative actions taken by tax authorities, or court decisions, whether at the federal or state level, may adversely affect the tax-exempt status of interest on the Bonds under federal or state law or otherwise prevent owners of the Bonds from realizing the full current benefit of the tax status of such interest. In addition, such legislation or actions (whether currently proposed, proposed in the future, or enacted) and such decisions could affect the market price or marketability of the Bonds.

Prospective purchasers of the Bonds should consult their own tax advisors regarding the foregoing matters.

LEGAL MATTERS

Legal Proceedings

Delivery of the Bonds will be accompanied by the unqualified approving legal opinion of the Attorney General to the effect that the Bonds are valid and legally binding obligations of the District under the Constitution and laws of the State, payable from the proceeds of the Pledged Revenues and, based upon their examination of a transcript of certified proceedings relating to the issuance and sale of the Bonds, the legal opinion of Bond Counsel, to a like effect.

Winstead PC, Dallas, Texas, serves as Bond Counsel and Disclosure Counsel to the District. Locke Lord LLP serves as Underwriter's Counsel. The legal fees paid to Bond Counsel, Disclosure Counsel and Underwriter's Counsel are contingent upon the sale and delivery of the Bonds.

Legal Opinions

The District will furnish the Underwriter a transcript of certain certified proceedings incident to the authorization and issuance of the Bonds. Such transcript will include a certified copy of the approving opinion of the Attorney General of Texas, as recorded in the Bond Register of the Comptroller of Public Accounts of the State, to the effect that the Bonds are valid and binding special obligations of the District. The District will also furnish the legal opinion of Bond Counsel, to the effect that, based upon an examination of such transcript, the Bonds are valid and binding special obligations of the District under the Constitution and laws of the State. The legal opinion of Bond Counsel will further state that the Bonds, including principal of and interest thereon, are payable from and secured by a pledge of and lien on the Pledged Revenues. Bond Counsel will also provide a legal opinion to the effect that interest on the Bonds will be excludable from gross income for federal income tax purposes under Section 103(a) of the Code, subject to the matters described above under the caption "TAX MATTERS," including the alternative minimum tax consequences for corporations. A copy of the opinion of Bond Counsel is attached hereto as "APPENDIX F — Form of Opinion of Bond Counsel."

Except as noted below, Bond Counsel did not take part in the preparation of the Limited Offering Memorandum, and such firm has not assumed any responsibility with respect thereto or undertaken independently to verify any of the information contained therein, except that, in its capacity as Bond Counsel, such firm has reviewed the information describing the Bonds in the Limited Offering Memorandum under the captions or subcaptions "PLAN OF FINANCE — The Bonds" (except for the last paragraph thereof), "DESCRIPTION OF THE BONDS," "SECURITY FOR THE BONDS" (except for the last paragraph

under the subcaption "General" and the last sentence under the subcaption "Pledged Revenues"), "ASSESSMENT PROCEDURES" (except for the subcaptions "Assessment Methodology" and "Assessment Amounts"), "THE DISTRICT," "TAX MATTERS," "LEGAL MATTERS — Legal Proceedings" (except for the last paragraph thereof), "LEGAL MATTERS — Legal Opinions," "CONTINUING DISCLOSURE— The District" (first paragraph only), "REGISTRATION AND QUALIFICATION OF BONDS FOR SALE," "LEGAL INVESTMENTS AND ELIGIBILITY TO SECURE PUBLIC FUNDS IN TEXAS" and APPENDIX B and such firm is of the opinion that the information relating to the Bonds, the Bond Order and the Indenture contained therein fairly and accurately describes the laws and legal issues addressed therein and, with respect to the Bonds, such information conforms to the Bond Order and the Indenture.

The various legal opinions to be delivered concurrently with the delivery of the Bonds express the professional judgment of the attorneys rendering the opinions as to the legal issues explicitly addressed therein. In rendering a legal opinion, the attorney does not become an insurer or guarantor of that expression of professional judgment, of the transaction opined upon, or of the future performance of the parties to the transaction. Nor does the rendering of an opinion guarantee the outcome of any legal dispute that may arise out of the transaction.

Litigation — The District

At the time of delivery and payment for the Bonds, the District will certify that, except as disclosed herein, there is no action, suit, proceeding, inquiry or investigation, at law or in equity, before or by any court, regulatory agency, public board or body, pending or overtly threatened against the District affecting the existence of the District, or seeking to restrain or to enjoin the sale or delivery of the Bonds, the application of the proceeds thereof, in accordance with the Indenture, or the collection or application of Contract Revenues securing the Bonds, or in any way contesting or affecting the validity or enforceability of the Bonds, the Bond Order, the Interlocal Agreement, the Reimbursement Agreement, the Indenture, any action of the District contemplated by any of the said documents, or the collection or application of the Pledged Revenues, or in any way contesting the completeness or accuracy of this Limited Offering Memorandum or any amendment or supplement thereto, or contesting the powers of the District or its authority with respect to the Bonds or any action of the District contemplated by any documents relating to the Bonds.

Litigation — The City PID Developer

At the time of delivery and payment for the Bonds, the City PID Developers will certify that, except as disclosed herein, there is no action, suit, proceeding, inquiry or investigation, at law or in equity, before or by any court, regulatory body, public board or body pending, or, to the best knowledge of the City PID Developers, threatened against or affecting the City PID Developers wherein an unfavorable decision, ruling or finding would have a material adverse effect on the financial condition or operations of the City PID Developers or its manager or member or would adversely affect (1) the transactions contemplated by, or the validity or enforceability of, the Bonds, the Indenture, the Bond Order, the Service and Assessment Plan, Construction, Funding and Acquisition Agreement, the Development Agreement or the Bond Purchase Agreement, or otherwise described in this Limited Offering Memorandum, or (2) the tax-exempt status of interest on the Bonds (individually or in the aggregate, a "Material Adverse Effect"). Additionally, principals of the City PID Developers and their affiliated entities have been and are parties to pending and threatened litigation related to their commercial and real estate development activities. Such litigation occurs in the ordinary course of business and is not expected to have a Material Adverse Effect.

SUITABILITY FOR INVESTMENT

Investment in the Bonds poses certain economic risks. See "BONDHOLDERS' RISKS". The Bonds are not rated by any nationally recognized municipal securities rating service. No dealer, broker, salesman or other person has been authorized by the District or the Underwriter to give any information or make any representations, other than those contained in this Limited Offering Memorandum, and, if given or made, such other information or representations must not be relied upon as having been authorized by either of the foregoing. Additional information will be made available to each prospective investor, including the benefit of a site visit to the District and the opportunity to ask questions of the City PID Developers, as such prospective investor deems necessary in order to make an informed decision with respect to the purchase of the Bonds.

ENFORCEABILITY OF REMEDIES

While the Bonds are not subject to registration under the Securities Act, the District has determined that the Bonds are not suitable for investment by persons other than Approved Investors. Prospective investors should have such knowledge and experience in financial and business matters as to be capable of evaluating the merits and risks of an investment in the

Bonds and should have the ability to bear the economic risks of such prospective investment, including a complete loss of such investment.

The remedies available to the owners of the Bonds upon an event of default under the Indenture are in many respects dependent upon judicial actions, which are often subject to discretion and delay. See "BONDHOLDERS' RISKS — Remedies and Bankruptcy." Under existing constitutional and statutory law and judicial decisions, including the federal bankruptcy code, the remedies specified by the Indenture and the Bonds may not be readily available or may be limited. The various legal opinions to be delivered concurrently with the delivery of the Bonds will be qualified, as to the enforceability of the remedies provided in the various legal instruments, by limitations imposed by bankruptcy, reorganization, insolvency or other similar laws affecting the rights of creditors and enacted before or after such delivery.

NO RATING

No application for a rating on the Bonds has been made to any rating agency, nor is there any reason to believe that the District would have been successful in obtaining an investment grade rating for the Bonds had application been made.

CONTINUING DISCLOSURE

The District

Pursuant to Rule 15c2-12 of the Securities and Exchange Commission (the "Rule"), the District and MuniCap, Inc. (the "Dissemination Agent") will enter into a Continuing Disclosure Agreement (the "District Disclosure Agreement") for the benefit of the Owners of the Bonds (including owners of beneficial interests in the Bonds), to provide, by certain dates prescribed in the District Disclosure Agreement, certain financial information and operating data relating to the District (collectively, the "District Reports"). The specific nature of the information to be contained in the District Reports is set forth in "APPENDIX G-1 — FORM OF DISTRICT DISCLOSURE AGREEMENT." Under certain circumstances, the failure of the District to comply with its obligations under the District Disclosure Agreement constitutes an event of default thereunder. Such a default will not constitute an event of default under the Indenture, but such event of default under the District Disclosure Agreement would allow the Owners of the Bonds (including owners of beneficial interests in the Bonds) to bring an action for specific performance.

The District has agreed to update information and to provide notices of certain specified events only as provided in the District Disclosure Agreement. The District has not agreed to provide other information that may be relevant or material to a complete presentation of its financial results of operations, condition, or prospects or agreed to update any information that is provided in this Limited Offering Memorandum, except as provided in the District Disclosure Agreement. The District makes no representation or warranty concerning such information or concerning its usefulness to a decision to invest in or sell the Bonds at any future date. The District disclaims any contractual or tort liability for damages resulting in whole or in part from any breach of the District Disclosure Agreement or from any statement made pursuant to the District Disclosure Agreement.

The City PID Developers

The City PID Developers, the Administrator, and the Dissemination Agent will enter into a Continuing Disclosure Agreement (the "City PID Developer Disclosure Agreement") for the benefit of the Owners of the Bonds (including owners of beneficial interests in the Bonds), to provide, by certain dates prescribed in the City PID Developer Disclosure Agreement, certain information regarding the Development and the Phase #1A-1B Improvements (collectively, the "City PID Developer Reports"). The specific nature of the information to be contained in the City PID Developer Reports is set forth in "APPENDIX G-2 — FORM OF CITY PID DEVELOPER DISCLOSURE AGREEMENT." Under certain circumstances, the failure of the City PID Developers or the Administrator to comply with their respective obligations under the City PID Developer Disclosure Agreement constitutes an event of default thereunder. Such a default will not constitute an event of default under the Indenture, but such event of default under the City PID Developer Disclosure Agreement would allow the Owners of the Bonds (including owners of beneficial interests in the Bonds) to bring an action for specific performance.

The City PID Developers have agreed to provide (i) certain updated information to the Administrator, which consultant will prepare and provide such updated information in report form and (ii) notices of certain specified events, only as provided in the City PID Developer Disclosure Agreement. The City PID Developers have not agreed to provide other information that may be relevant or material to a complete presentation of its financial results of operations, condition, or prospects or agreed to update any information that is provided in this Limited Offering Memorandum, except as provided in the City PID Developer

Disclosure Agreement. The City PID Developers make no representation or warranty concerning such information or concerning its usefulness to a decision to invest in or sell the Bonds at any future date. The City PID Developers disclaim any contractual or tort liability for damages resulting in whole or in part from any breach of the City PID Developer Disclosure Agreement or from any statement made pursuant to the City PID Developer Disclosure Agreement.

UNDERWRITING

REGISTRATION AND QUALIFICATION OF BONDS FOR SALE

The sale of the Bonds has not been registered under the Federal Securities Act of 1933, as amended, in reliance upon the exemption provided thereunder by Section 3(a)(2); and the Bonds have not been qualified under the Securities Act of Texas in reliance upon various exemptions contained therein; nor have the Bonds been qualified under the securities acts of any other jurisdiction. The District assumes no responsibility for qualification of the Bonds under the securities laws of any jurisdiction in which the Bonds may be sold, assigned, pledged, hypothecated or otherwise transferred. This disclaimer of responsibility for qualification for sale or other disposition of the Bonds shall not be construed as an interpretation of any kind with regard to the availability of any exemption from securities registration provisions.

LEGAL INVESTMENT AND ELIGIBILITY TO SECURE PUBLIC FUNDS IN TEXAS

Section 1201.041 of the Public Security Procedures Act (Chapter 1201, Texas Government Code, as amended) provide that the Bonds are negotiable instruments and investment securities governed by Chapter 8, Texas Business and Commerce Code, as amended, and are legal and authorized investments for insurance companies, fiduciaries, trustees, or for the sinking funds of municipalities or other political subdivisions or public agencies of the State. With respect to investment in the Bonds by municipalities or other political subdivisions or public agencies of the State, the PFIA requires that the Bonds be assigned a rating of at least "A" or its equivalent as to investment quality by a national rating agency. See "NO RATING" above. In addition, various provisions of the Texas Finance Code provide that, subject to a prudent investor standard, the Bonds are legal investments for state banks, savings banks, trust companies with capital of one million dollars or more, and savings and loan associations. The Bonds are eligible to secure deposits to the extent of their market value. No review by the District has been made of the laws in other states to determine whether the Bonds are legal investments for various institutions in those states. No representation is made that the Bonds will be acceptable to public entities to secure their deposits or acceptable to such institutions for investment purposes.

The District made no investigation of other laws, rules, regulations or investment criteria which might apply to such institutions or entities or which might limit the suitability of the Bonds for any of the foregoing purposes or limit the authority of such institutions or entities to purchase or invest in the Bonds for such purposes.

INVESTMENTS

The District invests its funds in investments authorized by Texas law in accordance with investment policies approved by the Board of Directors. Both Texas law and the District's investment policies are subject to change.

Under Texas law, the District is authorized to invest in (1) obligations, including letters of credit, of the United States or its agencies and instrumentalities, including the Federal Home Loan Banks; (2) direct obligations of the State or its agencies and instrumentalities; (3) collateralized mortgage obligations directly issued by a federal agency or instrumentality of the United States, the underlying security for which is guaranteed by an agency or instrumentality of the United States; (4) other obligations, the principal and interest of which are unconditionally guaranteed or insured by or backed by the full faith and credit of, the State or the United States or their respective agencies and instrumentalities, including obligations that are fully guaranteed or insured by the Federal Deposit Insurance Corporation or by the explicit full faith and credit of the United States; (5) obligations of states, agencies, counties, cities, and other political subdivisions of any state rated as to investment quality by a nationally recognized investment rating firm not less than A or its equivalent; (6) bonds issued, assumed or guaranteed by the State of Israel; (7) interest-bearing banking deposits that are guaranteed or insured by the Federal Deposit Insurance

Corporation or its successor or the National Credit Union Share Insurance Fund or its successor; (8) interest-bearing banking deposits other than those described by clause (7) if (A) the funds invested in the banking deposits are invested through: (i) a broker with a main office or branch office in this State that the District selects from a list the governing body or designated investment committee of the entity adopts as required by Section 2256.025, Texas Government Code; or (ii) a depository institution with a main office or branch office in the State that the District selects; (B) the broker or depository institution selected as described by (A) above arranges for the deposit of the funds in the banking deposits in one or more federally insured depository institutions, regardless of where located, for the investing entity's account; (C) the full amount of the principal and accrued interest of the banking deposits is insured by the United States or an instrumentality of the United States; and (D) the District appoints as its custodian of the banking deposits issued for its account: (i) the depository institution selected as described by (A) above; (ii) an entity described by Section 2257.041(d), Texas Government Code; or (iii) a clearing broker dealer registered with the SEC and operating under Securities and Exchange Commission Rule 15c3-3; (9) (i) certificates of deposit and share certificates issued by or through an institution that either has its main office or a branch office in the State, and are guaranteed or insured by the Federal Deposit Insurance Corporation or the National Credit Union Insurance Fund, or are secured as to principal by obligations described in the clauses (1) through (8) or in any other manner and amount provided by law for District deposits, or (ii) certificates of deposits where (a) the funds are invested by the District through (I) a broker that has its main office or a branch office in the State and is selected from a list adopted by the District as required by law or (II) a depository institution that has its main office or a branch office in the State that is selected by the District; (b) the broker or the depository institution selected by the District arranges for the deposit of the funds in certificates of deposit in one or more federally insured depository institutions, wherever located, for the account of the District; (c) the full amount of the principal and accrued interest of each of the certificates of deposit is insured by the United States or an instrumentality of the United States, and (d) the District appoints the depository institution selected under (a) above, a custodian as described by Section 2257.041(d) of the Texas Government Code, or a clearing broker-dealer registered with the Securities and Exchange Commission and operating pursuant to Securities and Exchange Commission Rule 15c3-3 (17 C.F.R. Section 240.15c3-3) as custodian for the District with respect to the certificates of deposit; (10) fully collateralized repurchase agreements that have a defined termination date, are fully secured by a combination of cash and obligations described in clause (1) above or clause (12) below, which are pledged to the District, held in the District's name, and deposited at the time the investment is made with the District or with a third party selected and approved by the District and are placed through a primary government securities dealer, as defined by the Federal Reserve, or a financial institution doing business in the State; (11) securities lending programs if (i) the securities loaned under the program are 100% collateralized, a loan made under the program allows for termination at any time and a loan made under the program is either secured by (a) obligations that are described in clauses (1) through (8) above, (b) irrevocable letters of credit issued by a state or national bank that is continuously rated by a nationally recognized investment rating firm at not less than A or its equivalent or (c) cash invested in obligations described in clauses (1) through (8) above, clauses (13) through (15) below, or an authorized investment pool; (ii) securities held as collateral under a loan are pledged to the District, held in the District's name and deposited at the time the investment is made with the District or a third party designated by the District; (iii) a loan made under the program is placed through either a primary government securities dealer or a financial institution doing business in the State; and (iv) the agreement to lend securities has a term of one year or less; (12) certain bankers' acceptances with the remaining term of 270 days or less, if the short-term obligations of the accepting bank or its parent are rated at least A-1 or P-1 or the equivalent by at least one nationally recognized credit rating agency; (13) commercial paper with a stated maturity of 365 days or less that is rated at least A-1 or P-1 or the equivalent by either (a) two nationally recognized credit rating agencies or (b) one nationally recognized credit rating agency if the paper is fully secured by an irrevocable letter of credit issued by a U.S. or state bank; (14) no-load money market mutual funds registered with and regulated by the Securities and Exchange Commission that provide the District with a prospectus and other information required by the Securities Exchange Act of 1934 or the Investment Company Act of 1940 and comply with federal Securities and Exchange Commission Rule 2a-7; and (15) no-load mutual funds registered with the Securities and Exchange Commission that have an average weighted maturity of less than two years, and have a duration of one year or more and are invested exclusively in obligations described in this paragraph or have a duration of less than one year and the investment portfolio is limited to investment grade securities, excluding asset-backed securities. In addition, bond proceeds may be invested in guaranteed investment contracts that have a defined termination date and are secured by obligations, including letters of credit, of the United States or its agencies and instrumentalities in an amount at least equal to the amount of bond proceeds invested under such contract, other than the prohibited obligations described in the next succeeding paragraph.

The District may invest in such obligations directly or through government investment pools that invest solely in such obligations provided that the pools are rated no lower than "AAA" or "AAA-m" or an equivalent by at least one nationally recognized rating service. The District may also contract with an investment management firm registered under the Investment Advisers Act of 1940 (15 U.S.C. Section 80b-1 et seq.) or with the State Securities Board to provide for the investment and management of its public funds or other funds under its control for a term up to two years, but the District retains ultimate responsibility as fiduciary of its assets. In order to renew or extend such a contract, the District must do so by order, ordinance,

or resolution. The District is specifically prohibited from investing in: (1) obligations whose payment represents the coupon payments on the outstanding principal balance of the underlying mortgage-backed security collateral and pays no principal; (2) obligations whose payment represents the principal stream of cash flow from the underlying mortgage-backed security and bears no interest; (3) collateralized mortgage obligations that have a stated final maturity of greater than 10 years; and (4) collateralized mortgage obligations the interest rate of which is determined by an index that adjusts opposite to the changes in a market index.

Under Texas law, the District is required to invest its funds under written investment policies that primarily emphasize safety of principal and liquidity; that address investment diversification, yield, maturity, and the quality and capability of investment management; and that includes a list of authorized investments for District funds, the maximum allowable stated maturity of any individual investment, the maximum average dollar-weighted maturity allowed for pooled fund groups, methods to monitor the market price of investments acquired with public funds, a requirement for settlement of all transactions, except investment pool funds and mutual funds, on a delivery versus payment basis, and procedures to monitor rating changes in investments acquired with public funds and the liquidation of such investments consistent with the PFIA. All District funds must be invested consistent with a formally adopted "Investment Strategy Statement" that specifically addresses each fund's investment. Each Investment Strategy Statement will describe its objectives concerning: (1) suitability of investment type, (2) preservation and safety of principal, (3) liquidity, (4) marketability of each investment, (5) diversification of the portfolio, and (6) yield.

Under Texas law, District investments must be made "with judgment and care, under prevailing circumstances, that a person of prudence, discretion, and intelligence would exercise in the management of the person's own affairs, not for speculation, but for investment, considering the probable safety of capital and the probable income to be derived." At least quarterly the investment officers of the District shall submit an investment report detailing: (1) the investment position of the District, (2) that all investment officers jointly prepared and signed the report, (3) the beginning market value, the ending market value and the fully accrued interest for the reporting period of each pooled fund group, (4) the book value and market value of each separately listed asset and fund type invested at the beginning and end of the reporting period by the type of asset and fund type invested, (5) the maturity date of each separately invested asset, (6) the account or fund or pooled fund group for which each individual investment was acquired, and (7) the compliance of the investment portfolio as it relates to: (a) adopted investment strategy statements and (b) state law. No person may invest District funds without express written authority from the Board of Directors.

Under Texas law the District is additionally required to: (1) annually review its adopted policies and strategies; (2) adopt a rule, order, ordinance or resolution stating that it has reviewed its investment policy and investment strategies and records any changes made to either its investment policy or investment strategy in the respective rule, order, ordinance or resolution; (3) require any investment officers' with personal business relationships or relatives with firms seeking to sell securities to the District to disclose the relationship and file a statement with the Texas Ethics Commission and the Board of Directors; (4) require the registered principal of firms seeking to sell securities to the District to: (a) receive and review the District's investment policy, (b) acknowledge that reasonable controls and procedures have been implemented to preclude investment transactions conducted between the District and the business organization that are not authorized by the District's investment policy (except to the extent that this authorization is dependent on an analysis of the makeup of the District's entire portfolio, requires an interpretation of subjective investment standards or relates to investment transactions of the entity that are not made through accounts or other contractual arrangements over which the business organization has accepted discretionary investment authority), and (c) deliver a written statement attesting to these requirements; (5) perform an annual audit of the management controls on investments and adherence to the District's investment policy; (6) provide specific investment training for the officers of the District; (7) restrict reverse repurchase agreements to not more than 90 days and restrict the investment of reverse repurchase agreement funds to no greater than the term of the reverse repurchase agreement; (8) restrict the investment in no-load mutual funds in the aggregate to no more than 15% of the entity's monthly average fund balance, excluding bond proceeds and reserves and other funds held for debt service; (9) require local government investment pools to conform to the new disclosure, rating, net asset value, yield calculation, and advisory board requirements; and (10) at least annually review, revise, and adopt a list of qualified brokers that are authorized to engage in investment transactions with the District.

INFORMATION RELATING TO THE TRUSTEE

The District has appointed Wilmington Trust, National Association, a national banking association organized under the laws of the United States, to serve as Trustee. The Trustee is to carry out those duties assignable to it under the Indenture. Except for the contents of this section, the Trustee has not reviewed or participated in the preparation of this Limited Offering

Memorandum and assumes no responsibility for the contents, accuracy, fairness or completeness of the information set forth in this Limited Offering Memorandum or for the recitals contained in the Indenture or the Bonds, or for the validity, sufficiency, or legal effect of any of such documents.

Furthermore, the Trustee has no oversight responsibility, and is not accountable, for the use or application by the District of any of the Bonds authenticated or delivered pursuant to the Indenture or for the use or application of the proceeds of such Bonds by the District. The Trustee has not evaluated the risks, benefits, or propriety of any investment in the Bonds and makes no representation, and has reached no conclusions, regarding the value or condition of any assets or revenues pledged or assigned as security for the Bonds, the technical or financial feasibility of the project, or the investment quality of the Bonds, about all of which the Trustee expresses no opinion and expressly disclaims the expertise to evaluate.

INFORMATION RELATING TO THE FINANCIAL ADVISOR

SAMCO Capital Markets, Inc. is acting as Financial Advisor (the "Financial Advisor") to the District in connection with the issuance of the Bonds. The Financial Advisor's fee for services rendered with respect to the sale of the Bonds is contingent upon the issuance and delivery of the Bonds. The Financial Advisor has not been engaged by the District to compile, create or interpret any information in this Limited Offering Memorandum. Any information contained in this Limited Offering Memorandum concerning the City, the District, the Master Developer, the City PID Developers, the Development, the Service and Assessment Plan, any other information and any information about outside parties has not been independently verified by the Financial Advisor, and inclusion of such information is not, and should not, be construed as a representation by Financial Advisor as to its accuracy or completeness or otherwise. The Financial Advisor is not a public accounting firm and has not been engaged by the District or the District to review or audit any information in this Limited Offering Memorandum in accordance with accounting standards. No person is permitted to rely upon the participation of the Financial Advisor as an implicit or explicit expression of opinion as to such completeness and accuracy. The Financial Advisor does not assume any responsibility for the covenants and representations contained in any of the legal documents with respect to the federal income tax status of the Bonds, or the possible impact of any present, pending or future actions taken by any legislative or judicial body. The participation of the Financial Advisor should not be seen as a recommendation to buy or sell the Bonds, and investors should seek the advice of their accountants, lawyers and registered representatives for advice as appropriate.

SOURCES OF INFORMATION

General

The information contained in this Limited Offering Memorandum has been obtained primarily from the District's records, the Master Developer and its representatives, the City PID Developers and other sources believed to be reliable. In accordance with its responsibilities under the federal securities law, the Underwriter has reviewed the information in this Limited Offering Memorandum in accordance with, and as part of, its responsibilities to investors under the federal securities laws as applied to the facts and circumstances of the transaction, but the Underwriter does not guarantee the accuracy or completeness of such information. The information and expressions of opinion herein are subject to change without notice, and neither the delivery of this Limited Offering Memorandum or any sale hereunder will create any implication that there has been no change in the financial condition or operations of the District, the Master Developer or the City PID Developers described herein since the date hereof. This Limited Offering Memorandum contains, in part, estimates and matters of opinion that are not intended as statements of fact, and no representation or warranty is made as to the correctness of such estimates and opinions or that they will be realized. The summaries of the statutes, resolutions, ordinances, indentures and engineering and other related reports set forth herein are included subject to all of the provisions of such documents. These summaries do not purport to be complete statements of such provisions and reference is made to such documents for further information.

Source of Certain Information

The information contained in this Limited Offering Memorandum relating to the description of the Phase #1A-1B Improvements generally and, in particular, the information included in the sections captioned "PLAN OF FINANCE — Development Plan and Plan of Finance," "THE PHASE #1A-1B IMPROVEMENTS," "THE DEVELOPMENT," "THE MASTER DEVELOPER," "BONDHOLDERS' RISKS" (only as it pertains to the Master Developer, the City PID Developers, the Phase #1A-1B Improvements, the Major Improvements and the Development), "LEGAL MATTERS — Litigation — The City PID Developer" and "CONTINUING DISCLOSURE — The City PID Developers" has been provided by the City PID Developers and the Master Developer, as applicable.

Experts

The information regarding the Service and Assessment Plan in this Limited Offering Memorandum has been provided by the Administrator, and has been included in reliance upon the authority of such firm as experts in the field of development planning and finance.

The information regarding the Appraisal in this Limited Offering Memorandum has been provided by Integra Realty Resources – DFW, and has been included in reliance upon the authority of such firm as experts in the field of the appraisal of real property.

The information regarding the Market Study in this Limited Offering Memorandum has been provided by Zonda, and has been included in reliance upon the authority of such firm as experts in the field of the real property market analysis.

Information Concerning Centurion VP of Entitlements Sean Terry

In December 2020, the Federal Bureau of Investigation executed a search warrant on the home of Sean Terry, VP of Entitlements of Centurion. Centurion has been made aware of the search warrant. Centurion is investigating the matter internally. To date, the FBI has not served Centurion with a subpoena or warrant relating to such matters. Management of Centurion does not believe that the matter will have a material adverse effect on Centurion, the City PID Developers, the Master Developer or their operations.

Updating of Limited Offering Memorandum

If, subsequent to the date of the Limited Offering Memorandum, the District learns, through the ordinary course of business and without undertaking any investigation or examination for such purposes, or is notified by the Underwriter, of any adverse event which causes the Limited Offering Memorandum to be materially misleading, and unless the Underwriter elects to terminate its obligation to purchase the Bonds, the District will promptly prepare and supply to the Underwriter an appropriate amendment or supplement to the Limited Offering Memorandum satisfactory to the Underwriter; provided, however, that the obligation of the District to so amend or supplement the Limited Offering Memorandum will terminate when the District delivers the Bonds to the Underwriter, unless the Underwriter notifies the District on or before such date that less than all of the Bonds have been sold to ultimate customers; in which case the District delivers the Bonds) until all of the Bonds have been sold to ultimate customers.

FORWARD-LOOKING STATEMENTS

Certain statements included or incorporated by reference in this Limited Offering Memorandum constitute "forward-looking statements" within the meaning of the United States Private Securities Litigation Reform Act of 1995, Section 21e of the United States Securities Exchange Act of 1934, as amended, and Section 27A of the Securities Act. Such statements are generally identifiable by the terminology used such as "plan," "expect," "estimate," "project," "anticipate," "budget" or other similar words.

THE ACHIEVEMENT OF CERTAIN RESULTS OR OTHER EXPECTATIONS CONTAINED IN SUCH FORWARD LOOKING STATEMENTS INVOLVE KNOWN AND UNKNOWN RISKS, UNCERTAINTIES AND OTHER FACTORS WHICH MAY CAUSE ACTUAL RESULTS, PERFORMANCE OR ACHIEVEMENTS DESCRIBED TO BE MATERIALLY DIFFERENT FROM ANY FUTURE RESULTS, PERFORMANCE OR ACHIEVEMENTS EXPRESSED OR IMPLIED BY SUCH FORWARD-LOOKING STATEMENTS. THE DISTRICT DOES NOT PLAN TO ISSUE ANY UPDATES OR REVISIONS TO THOSE FORWARD-LOOKING STATEMENTS IF OR WHEN ANY OF ITS EXPECTATIONS, OR EVENTS, CONDITIONS OR CIRCUMSTANCES ON WHICH SUCH STATEMENTS ARE BASED OCCUR, OTHER THAN AS DESCRIBED UNDER "CONTINUING DISCLOSURE" HEREIN.

AUTHORIZATION AND APPROVAL

The Board of Directors is expected to approve by Bond Order the form and content of this Preliminary Limited Offering Memorandum and has authorized this Preliminary Limited Offering Memorandum to be used by the Underwriter in connection with the marketing and sale of the Bonds.



APPENDIX A

GENERAL INFORMATION REGARDING THE CITY AND SURROUNDING AREA

Background

The District is located in the City. City is located in north central Collin and Denton Counties, 40 miles north of Dallas and 15 miles northwest of the City of McKinney. Access to the City is provided by State Highway 289, Dallas Pkwy, FM 455 & FM 428. The City's location as part of the growing Dallas-Fort Worth Metroplex has resulted in rapid growth over the last several years. Through a series of recent annexations, the City has increased in area. The City currently covers approximately 40 square miles. The City's 2010 census population was 6,028. As of January 1, 2021, the City's current population estimate is 22,793.

City Government

The City is a political subdivision and is a home rule municipality of the State of Texas, duly organized and existing under the laws of the State, including the City's Home Rule Charter. The City adopted a Home Rule Charter on May 12, 2007. The City operates under a Council/Manager form of government with a City Council comprised of the Mayor and six Council members who are elected for staggered three-year terms. The City Council formulates operating policy for the City while the City Manager is the chief administrative officer.

The current members of the City Council and their respective expiration of terms of office are as follows:

		Term Expires
Name	<u>Place</u>	(May)
Sean Terry	Mayor	2023
Justin Steiner	Place 1	2022
Jay Pierce	Place 2	2024
Andy Hopkins	Place 3	2024
Wendie Wigginton	Place 4	2023
Mindy Koehne	Place 5, Mayor Pro Tem	2023
Chad Anderson	Place 6	2022

Mayor Terry is currently employed as an executive officer of an affiliate of the City PID Developers and the Master Developer. Mayor Terry has filed the requisite conflict waivers with the City. Mayor Terry has also abstained from all City Council deliberations and votes relating to the District, the City PID and the levy of Assessments.

The principal administrators of the City include the following:

<u>Name</u>	<u>Position</u>
Jason Laumer	City Manager
Karla Stovall	Assistant City Manager
Vicki Tarrant	City Secretary
Robin Bromiley	Finance Director

(REMAINDER OF PAGE INTENTIONALLY LEFT BLANK)

Major Employers

The primary employers in the City are set forth in the table below.

<u>Employer</u>	Product or Service	Employees
Celina ISD	Education	730
Keller Williams Prosper Celina	Real Estate	175
City of Celina	Government	155
Settlers Ridge Care Center	Nursing Facility	100
Gold Start Team – Keller Williams	Real Estate	100
Brookshire	Retail Grocery	57
McDonald's	Restaurant	45
Good Hope Cemetery	Cemetery	32
Chemtrade Logistics	Chemical Products	30
Celina Ready-Mix Concrete	Concrete Supplier	25
Nicks & Dimes, Inc.	Amusement Park	25

Source: Municipal Advisory Council of Texas

Historical Employment in Collin County

Average Annual⁽¹⁾ 2021(2) 2020 2019 2018 2017 Civilian Labor Force 588,895 570,623 571,831 551,297 532,035 Total Employed 562,107 534,617 554,215 532,841 513,526 Total Unemployed 26,788 36,006 17,616 18,456 18,509 Unemployment Rate 4.5%6.3% 3.1% 3.3% 3.5%

[REMAINDER OF PAGE INTENTIONALLY LEFT BLANK]

⁽¹⁾ Source: Texas Workforce Commission.

 $^{^{(2)}}$ Source: Data through July 2021.

Surrounding Economic Activity

The major employers of municipalities surrounding the City and the District are set forth in the table below

City of McKinney	City of Frisco	City of Plano	City of Denton
Approximately 11 miles from the City	Approximately 12 miles from the City	Approximately 21 miles from the City	Approximately 21 miles from the City
Employee Employee	<u>Employer</u> <u>Employees</u>	Employer Employees	Employer Employees
Raytheon Space & Airborne Systems 3,09	Frisco ISD 7,048	JP Morgan Chase 4,934	University of North Texas 4,614
McKinney Independent School District 2,80	City of Frisco 1,641	Capital One Finance 4,537	Denton ISD 4,417
Torchmark/United American 1,64	Conifer 903	Bank of America Home Loans 4,500	Peterbilt Motors-Headquarters & Plant 3,075
City of McKinney 1,36	T-Mobile USA 900	Toyota Motor North America 3,815	Texas Woman's University 1,875
Encore Wire Corp. 1,35	Baylor Medical Center 663	NTT Data, Inc. 3,134	Denton County 1,803
Collin College 85	Mario Sinacola & Sons Excavating 603	Liberty Mutual Insurance Company 2,854	City of Denton 1,757
Baylor Medical Center 70	Oracle 500	Ericsson 2,703	Denton State Supported Living Center 1,700
Medical Center of McKinney 67	IKEA Frisco 423	J.C. Penny Co. Inc 2,420	Texas Presbyterian Hospital 1,076
Timber Blind 35	Baylor Scott & White Centennial Hosp. 400	USAA 2,092	Medical City Denton 950
Watson and Chain 35	UT Southwestern/Texas Health Hosp. 300	Fannie Mae 2,000	Sally Beauty Holdings, Inc. 950
Pilot Point	manee	(17)	City of Lewisville
Bolivar Sanger		Leonard Wolfe City (60)	Approximately 23 miles from the City
577	Weston Anna		Employer Employees
Aubrey	Celina (75)	Aberfovie Fairlie	Lewisville ISD 3,076
Krugerville	Melissa Blu	e Ridge Celeste Aberroyie	Wal-Mart 1,136
Krum (77) (200)		White Rock	Bed Bath & Beyond 825
[380] Cross Donds	Prosper	Co	City of Lewisville 776
Denton Cross Postos (380)	(m) (m)	Merit (4)	TIAA-CREF 650
Ponder	(McKinney Princeton	Neylandville	Mary Kay 626
377 Little Flor	Enjoyeeu (360)	Farmersville	HOYA Vision Care 566
Corinth	FIISCO	Floyd (360) Greenville Campbel	Medical Center of Lewisville 532
Argyle	0		SYSCO 476
Justin Highland Village The Co		@ 6	Othofix 451
	iony	Caddo Mills	City of Carrollton
(14) (277) Lewisville			Approximately 24 miles from the City
Flower Mound	Plano Murphy Wylie Lavor		Employer Employees
Roanoke		Cash Lone O	Halliburton Energy Services 1,000
(14) (21) Carro		Royse City (6	McKesson Corporation 999
Keller Grapevine Farm	Richardson	Fate (94	Thomson Reuters 950
Bran	Codond	Quinlan West	Western Extrusions Corporation 900
	Rowlett	Tawakoni East Tay	
677 S	The state of the s	Lake 7.	Baylor Medical Center 640
North Euless	Park		Brandt 550
Richland Hills Irving	Nestin Nestin	Poetry (4) Ables Springs	Fairway Mortgage Co 550
Haltom City	Sunnyvale	(20)	A E R Manufacturing 500
	Dallas Mesquite		Hilton Reservations World Wide LLC 450



APPENDIX B FORM OF INDENTURE



INDENTURE OF TRUST

by and between

NORTH PARKWAY MUNICIPAL MANAGEMENT DISTRICT NO. 1 (the "DISTRICT")

AND

WILMINGTON TRUST, NATIONAL ASSOCIATION (the "TRUSTEE")

Dated as of October 1, 2021

Securing

\$13,300,000

NORTH PARKWAY MUNICIPAL MANAGEMENT DISTRICT NO. 1 CONTRACT REVENUE BONDS, SERIES 2021 (LEGACY HILLS PUBLIC IMPROVEMENT DISTRICT PHASE #1A-1B IMPROVEMENTS)

Table of Contents

		Page
ARTICLE I DEFINITION	ONS, FINDINGS AND INTERPRETATION	6
Section 1.1	Definitions	
Section 1.2	Findings	
Section 1.3	Table of Contents, Titles and Headings	13
Section 1.4	<u>Interpretation</u>	
ARTICLE II THE BON	VDS	12
Section 2.1	Security for the Bonds	
Section 2.1 Section 2.2	Limited Obligations	
Section 2.3	Authorization for Indenture	
Section 2.4	Contract with Owners and Trustee	
	RIZATION; GENERAL TERMS AND PROVISIONS REGARI	
Section 3.1	Authorization	
Section 3.2	Date, Denomination, Maturities, Interest	
Section 3.3	Conditions Precedent to Delivery of Bonds	
Section 3.4	Medium, Method and Place of Payment	
Section 3.5	Execution and Registration of Bonds	
Section 3.6	Ownership	
Section 3.7	Registration, Transfer and Exchange	
Section 3.8	<u>Cancellation</u>	
Section 3.9	Temporary Bonds	
Section 3.10	Replacement Bonds	20
Section 3.11	Book-Entry Only System	21
Section 3.12	Successor Securities Depository: Transfer Outside Book-En	<u>ıtry-</u>
Only Sys		
Section 3.13	Payments to Cede & Co	22
ARTICLE IV REDEMI	PTION OF BONDS BEFORE MATURITY	22
Section 4.1	Limitation on Redemption	
Section 4.2	Mandatory Sinking Fund Redemption	
Section 4.3	Optional Redemption	
Section 4.4	Extraordinary Redemption	
Section 4.5	Partial Redemption	
Section 4.6	Notice of Redemption to Owners	
Section 4.7	Payment Upon Redemption	
Section 4.7	Effect of Redemption	
Section 4.0	Effect of Redemption	20
	F THE BONDS	
Section 5.1	Form Generally	26
Section 5.2	CUSIP Registration.	26
Section 5.3	Legal Opinion	27

ARTICLE VI FUNDS A	AND ACCOUNTS	27
Section 6.1	Establishment of Funds and Accounts	27
Section 6.2	Initial Deposits to Funds and Accounts	28
Section 6.3	Pledged Revenue Fund	28
Section 6.4	Bond Fund	29
Section 6.5	Project Fund	30
Section 6.6	Redemption Fund	32
Section 6.7	Reserve Fund	32
Section 6.8	Rebate Fund; Rebate Amount	33
Section 6.9	Administrative Fund	33
Section 6.11	Investment of Funds	
Section 6.12	Security of Funds	35
ARTICLE VII COVEN	ANTS	35
Section 7.1	Collection and Enforcement of Contract Payments	35
Section 7.2	Against Encumbrances	
Section 7.4	Records; Accounts; Accounting Reports	36
Section 7.5	Covenants to Maintain Tax-Exempt Status	36
ARTICLE VIII LIABIL	ITY OF DISTRICT	39
ARTICLE IX THE TRU	JSTEE	
Section 9.1	Trustee as Registrar and Paying Agent	40
Section 9.2	Trustee Entitled to Indemnity	40
Section 9.3	Responsibilities of the Trustee	
Section 9.4	Property Held in Trust	
Section 9.5	Trustee Protected in Relying on Certain Documents	
Section 9.6	Compensation	
Section 9.7	Permitted Acts.	
Section 9.8	Resignation of Trustee	
Section 9.9	Removal of Trustee	
Section 9.10	Successor Trustee	
Section 9.11	Transfer of Rights and Property to Successor Trustee	
Section 9.12	Merger, Conversion or Consolidation of Trustee	
Section 9.13	<u>Trustee To File Continuation Statements</u>	
Section 9.14	<u>Trustee Representations</u>	47
Section 9.15	Construction of Indenture	47
ARTICLE X MODIFIC	ATION OR AMENDMENT OF THIS INDENTURE	48
Section 10.1	Amendments Permitted	
Section 10.2	Owners' Meetings	49
Section 10.3	Procedure for Amendment with Written Consent of Owners	49
Section 10.4	Effect of Supplemental Indenture	50
Section 10.5	Endorsement or Replacement of Bonds Issued After	
	Amendments	
Section 10.6	Amendatory Endorsement of Bonds	50
Section 10.7	Waiver of Default	50

ARTICLE XI DEFAULT	Γ AND REMEDIES	51
Section 11.1	Events of Default	51
Section 11.2	Immediate Remedies for Events of Default	51
Section 11.3	Restriction on Owner's Action	
Section 11.4	Application of Revenues and Other Money After Event of	
<u>Default</u>	53	
Section 11.5	Effect of Waiver	54
Section 11.6	Evidence of Ownership of Bonds	54
Section 11.7	No Acceleration	
Section 11.8	Mailing of Notice	55
Section 11.9	Exclusion of Bonds	55
ARTICLE XII GENERA	AL COVENANTS AND REPRESENTATIONS	55
Section 12.1	Representations as to Pledged Revenues	55
Section 12.2	Accounts; Periodic Reports and Certificates	55
Section 12.3	General	55
ARTICLE XIII SPECIA	L COVENANTS	5 <i>€</i>
Section 13.1	Further Assurances; Due Performance	
Section 13.2	Other Obligations or Other Liens; Additional Obligations;	
Additiona	1 Bonds	56
Section 13.3	Books of Record	56
ARTICLE XIV PAYME	NT AND CANCELLATION OF THE BONDS AND	
SATISFACTION	OF THE INDENTURE	57
Section 14.1	Trust Irrevocable	
Section 14.2	Satisfaction of Indenture	
Section 14.3	Bonds Deemed Paid	
ARTICLE XV MISCEL	LANEOUS	58
Section 15.1	Benefits of Indenture Limited to Parties	58
Section 15.2	Successor is Deemed Included in All References to Predecessor	
Section 15.3	Execution of Documents and Proof of Ownership by Owners	_
Section 15.4	Waiver of Personal Liability	
Section 15.5	Notices to and Demands on District and Trustee	
Section 15.6	Partial Invalidity	
Section 15.7	Applicable Laws	60
Section 15.8	Payment on Business Day	
Section 15.9	Counterparts	
Section 15.10	City a Third Party Beneficiary	
Section 15.11	Amendment of Construction Funding Agreement and	
	nent Agreement	61

Exhibits

EXHIBIT "A" – FORM OF BOND

EXHIBIT "B" – INTERLOCAL AGREEMENT

INDENTURE OF TRUST

THIS INDENTURE, dated as of October 1, 2021, is by and between NORTH PARKWAY MUNICIPAL MANAGEMENT DISTRICT NO. 1 (the "District" or "Issuer"), located in the corporate limits of the City of Celina, Texas (the "City"), and WILMINGTON TRUST, NATIONAL ASSOCIATION, duly organized, existing and authorized to accept and execute trusts of the character set forth herein, with an administrative office in Dallas, Texas, as trustee (together with its successors, the "Trustee"). Capitalized terms used in the preambles, recitals and granting clauses and not otherwise defined shall have the meanings assigned thereto in Article I.

WHEREAS, the District was created in 2019 by the Texas Legislature as a municipal management district pursuant to Chapter 3986, Texas Special District Local Laws Code (the "District Legislation"), under the authority provided in Sections 52 and 52-a, Article III, Texas Constitution, and Section 59, Article XVI, Texas Constitution, and operates in accordance with (i) the District Legislation and (ii) Chapter 375, Texas Local Government Code (except as otherwise provided by the District Legislation) (the "MMD Act", together with the District Legislation, the "Act");

WHEREAS, pursuant to the District Legislation, the Issuer was originally created as the North Celina Municipal Management District No. 3, and pursuant to an order adopted by the Texas Commission on Environmental Quality, has changed its name to North Parkway Municipal Management District No. 1;

WHEREAS, pursuant to Section 3986.0302(a) of the District Legislation, the District has the power to provide, design, construct, acquire, improve, relocate, operate, maintain, or finance any improvement project authorized under the Act;

WHEREAS, the City and Dynavest Joint Venture entered into that certain "Development, Settlement, and Annexation Agreement" as of September 8, 2020, as amended by the "First Amendment to Development, Settlement, and Annexation Agreement" between the City, the District, and MM Celina 3200, LLC (the "Developer"), and by the "Second Amendment to Development, Settlement, and Annexation Agreement" between the City, the District, and the Developer (collectively, the "Development Agreement") for the design, construction, and financing of a mixed-use residential and commercial development within the City and the District;

WHEREAS, Section 5.1 of the Development Agreement provides that upon request of the Developer, the City would consider the creation of a public improvement district to finance the improvements described in a service and assessment plan;

WHEREAS, on August 9, 2021, a petition signed by the requisite owners of taxable real property representing more than fifty percent (50%) of the appraised value of taxable real property liable for assessment and owners of real property who constitute more than fifty percent (50%) of all record owners of property that is liable for assessment within the proposed Legacy Hills Public Improvement District (the "PID") was submitted to and filed with the City Secretary requesting that the PID be created within the boundaries of the City pursuant to the provisions of

the Public Improvement District Act, Chapter 372, Texas Local Government Code, as amended (the "PID Act");

WHEREAS, the aforementioned petition was submitted in compliance with the provisions of Section 372.005 of the PID Act;

WHEREAS, notice of a public hearing to consider the advisability of the improvements was published in a newspaper of general circulation in the City on August 16, 2021, disclosing the intention of the City to consider the creation of a public improvement district;

WHEREAS, written notice of the scheduled public hearing was mailed on August 17, 2021 to each property owner located within the proposed PID;

WHEREAS, on September 14, 2021, the City held a public hearing conforming to the requirements of Section 372.009 of the PID Act on the advisability of the improvements and the formation of the PID;

WHEREAS, pursuant to Section 372.009(b) of the PID Act, the City, on September 14, 2021, passed and approved a resolution making certain findings as to the advisability of the improvements, the nature of the improvements, the boundaries of the proposed public improvement district, the method of assessment, and the apportionment of costs between the PID and the City, and authorizing creation of the PID thereby establishing the exact boundaries of the PID;

WHEREAS, such resolution took effect immediately and was filed with the County Clerk of Collin County within seven (7) days of its adoption;

WHEREAS, a Service and Assessment Plan (as defined herein) was prepared and reviewed by the staff of the City and submitted to the City Council of the City for review on September 28, 2021;

WHEREAS, based upon the method of apportionment in the Service and Assessment Plan, the City prepared and filed assessment rolls describing the assessments to be levied against each parcel of property within Phases #1A-1B of the PID, all as provided in Section 372.016 of the PID Act;

WHEREAS, a notice was published on September [29], 2021, in the *Dallas Morning News*, a newspaper of general circulation within the City limits evidencing the intention of the City to consider the Assessments (as defined herein) at a public hearing;

WHEREAS, written notice of the scheduled public hearing was delivered as required by law, to each property owner residing within the PID;

WHEREAS, a public hearing was conducted before the City Council of the City on the Service and Assessment Plan and Assessment Rolls on October 12, 2021, in the manner required by law to hear and pass on any objections to the Assessments, Service and Assessment Plan and Assessment Rolls;

WHEREAS, the Service and Assessment Plan provided that the cost of the improvements authorized by Section 372.003 of the PID Act and benefitting Phase #1A-1B of the PID and described in the Service and Assessment Plan (the "Phase #1A-1B Improvements") will be paid by Assessments levied against property located within Phases #1A-1B of the PID,

WHEREAS, the Service and Assessment Plan apportions the cost of the Phases #1A-1B Improvements on the basis of the projected value of the property in Phase #1A-1B of the PID as determined by the City, without regard to improvements on such property, as set out in the Service and Assessment Plan, with such an apportionment resulting in the imposition of equal shares of the cost on property similarly benefited within Phases #1A-1B of the PID;

WHEREAS, the City Council of the City has adopted the Assessment Ordinance (as defined herein) approving the Service and Assessment Plan for the PID and levied the Phase #1A Assessments on each parcel of property within Phase #1A of the PID and the Phase #1B Assessments on each parcel of property within Phase #1B of the PID, all as provided in Section 372.017 of the PID Act;

WHEREAS, the Service and Assessment Plan for the PID was filed with the County Clerk of Collin County within seven (7) days of its approval;

WHEREAS, pursuant to the Assessment Ordinance, the City permitted the Assessments to be paid in installments, fixed the rate of interest on installment payments, established the penalties and interest on delinquent installments, and established the procedure for collection of the Assessments; and the Assessment Ordinance provides the mechanism and procedure that will be utilized to collect and enforce the Assessments in periodic installments;

WHEREAS, the Phase #1A-1B Improvements are authorized improvements of the Issuer pursuant to Section 375.112 of the MMD Act, will benefit the Issuer and the City, respectively, and upon completion, the Phase #1A-1B Improvements will be conveyed, after their conveyance the Issuer, to the City and are otherwise provided for the benefit of the City and the Issuer;

WHEREAS, the Issuer is authorized by Section 3986.0302 of the District Legislation to finance authorized improvements by contracting with a governmental entity to carry out such financing;

WHEREAS, pursuant to Section 3986.0302(c) of the District Legislation, the implementation of the Phase #1A-1B Improvements is a governmental function or service for the purposes of Chapter 791, Texas Government Code ("Chapter 791"), and therefore, the City is authorized pursuant to Chapter 791, Texas Government Code, to enter into contracts for the provision of the facilities, improvements and services which the City and the Issuer have lawful authority to provide and to cover the expenses necessary to administer, maintain and operate the improvements and facilities;

WHEREAS, the City is further authorized to enter into such a contract with the District pursuant to Section 375.281 of the MMD Act;

WHEREAS, the City and the Issuer have entered into that certain Phase #1A Reimbursement Agreement (as defined herein) pursuant to which the City has agreed to reimburse the Issuer for costs of the Phase #1A Improvements reimbursed to the Phase #1A Developer (as defined herein) by the District from proceeds of the Bonds (as defined herein);

WHEREAS, the City and the Issuer have entered into that certain Phase #1B Reimbursement Agreement (as defined herein) pursuant to which the City has agreed to reimburse the Issuer for costs of the Phase #1B Improvements reimbursed to the Phase #1B Developer (as defined herein) by the District from proceeds of the Bonds (as defined herein);

WHEREAS, the Issuer and the City have entered into that certain Interlocal Agreement dated as of October 12, 2021 (the "Interlocal Agreement"), pursuant to which (i) the City has agreed to pay all collected Assessments and Assessment Revenues to the Issuer, and (ii) the Issuer has agreed to issue contract revenue bonds secured by the Assessment Revenues to be received by the Issuer pursuant to the Interlocal Agreement ("Contract Revenues") to finance the construction of the Phase #1A Improvements and the Phase #1B Improvements;

WHEREAS, a copy of the Interlocal Agreement is attached hereto as Exhibit "B" and made a part hereof for all purposes;

WHEREAS, on October 6, 2021, the Board of Directors of the Issuer duly adopted that certain order (the "Bond Order") authorizing the issuance of the \$13,300,000 North Parkway Municipal Management District No. 1 Contract Revenue Bonds, Series 2021 (Legacy Hills Public Improvement District Phase #1A-1B Improvements) (the "Bonds");

WHEREAS, the terms and conditions of the Bonds and the pledge of the Contract Revenues derived from the Interlocal Agreement while any of the Bonds remain Outstanding will be controlled by the provisions of this Indenture, any Supplemental Indenture, the Bond Order, the Interlocal Agreement, the Act, and the PID Act;

WHEREAS, the Board of Directors of the Issuer has determined that the Bonds should be issued in accordance with this Indenture;

WHEREAS, the Trustee has agreed to accept the trusts herein created upon the terms set forth in this Indenture;

NOW, THEREFORE, the District, in consideration of the foregoing premises and acceptance by the Trustee of the trusts herein created, of the purchase and acceptance of the Bonds by the Owners thereof, and of other good and valuable consideration, the receipt and sufficiency of which are hereby acknowledged, does hereby GRANT, CONVEY, PLEDGE, TRANSFER, ASSIGN, and DELIVER to the Trustee for the benefit of the Owners, a security interest in all of the money, rights and properties described in the Granting Clauses hereof, as follows (collectively, the "Trust Estate"):

FIRST GRANTING CLAUSE

The Pledged Revenues, as herein defined, and all money and investments held in the Pledged Funds, including any contract or any evidence of indebtedness related thereto or other rights of the District to receive any of such money or investments related thereto, whether now existing or hereafter coming into existence, and whether now or hereafter acquired;

SECOND GRANTING CLAUSE

All right, title and interest of the Issuer in and to the Interlocal Agreement, the Phase #1A Reimbursement Agreement and the Phase #1B Reimbursement Agreement; and

THIRD GRANTING CLAUSE

Any and all other property or money of every name and nature which is, from time to time hereafter by delivery or by writing of any kind, conveyed, pledged, assigned or transferred, to the Trustee as additional security hereunder by the District or by anyone on its behalf or with its written consent, and the Trustee is hereby authorized to receive any and all such property or money at any and all times and to hold and apply the same subject to the terms thereof;

TO HAVE AND TO HOLD the Trust Estate, whether now owned or hereafter acquired, unto the Trustee and its successors or assigns;

IN TRUST NEVERTHELESS, upon the terms and trusts herein set forth for the benefit of all present and future Owners of the Bonds from time to time issued under and secured by this Indenture, and for enforcement of the payment of the Bonds in accordance with their terms, and for the performance of and compliance with the obligations, covenants, and conditions of this Indenture;

PROVIDED, HOWEVER, if the District or its assigns shall well and truly pay, or cause to be paid, the principal or Redemption Price of and the interest on all the Bonds at the times and in the manner stated in the Bonds, according to the true intent and meaning thereof, then this Indenture and the rights hereby granted shall cease, terminate and be void; otherwise this Indenture is to be and remain in full force and effect;

THIS INDENTURE FURTHER WITNESSETH, and it is expressly declared, that all Bonds issued and secured hereunder are to be issued, authenticated, and delivered and the Trust Estate hereby created, assigned, and pledged is to be dealt with and disposed of under, upon and subject to the terms, conditions, stipulations, covenants, agreements, trusts, uses, and purposes as hereinafter expressed, and the District has agreed and covenanted, and does hereby agree and covenant, with the Trustee and with the respective Owners from time to time of the Bonds as follows:

ARTICLE I DEFINITIONS, FINDINGS AND INTERPRETATION

Section 1.1 Definitions

Unless otherwise expressly provided or unless the context clearly requires otherwise in this Indenture, the following terms shall have the meanings specified below:

"Account" means any of the accounts established pursuant to Section 6.1 of this Indenture.

"Additional Obligations" means any bonds or obligations, including specifically any installment contracts, reimbursement agreements, temporary note or time warrants secured in whole or in part by revenues of the District other than the Contract Revenues securing the Bonds, issued in accordance with the Act.

"Administrative Expenses" mean the administrative, organization, maintenance and operation costs associated with, or incident to, the administration, organization, maintenance and operation of the PID or costs related to the administration of the assessments or issuance of bonds by the District, including, but not limited to, the costs of: (i) creating and organizing the PID, including conducting hearings, preparing notices and petitions, and all costs incident thereto, including engineering fees, legal fees and consultant fees, (ii) the annual administrative, organization, maintenance, and operation costs and expenses associated with, or incident and allocable to, the administration, organization, and operation of the PID, (iii) computing, levying, billing and collecting Assessments or the Annual Installments thereof, (iv) maintaining the record of installments of the Assessments and the system of registration and transfer of the Bonds, (v) paying and redeeming the Bonds, (vi) investing or depositing of monies, (vii) complying with the PID Act and other laws applicable to the Bonds, (viii) the Trustee fees and expenses relating to the Bonds, including reasonable attorney's fees, (ix) legal counsel, engineers, accountants, financial advisors, investment bankers or other consultants and advisors, and (x) administering the construction of the Authorized Improvements. Administrative Expenses do not include payment of the actual principal of, redemption premium, if any, and interest on the Bonds. Funds for Administrative Expenses collected and not expended for actual Administrative Expenses in one year shall be carried forward and applied to reduce Administrative Expenses in subsequent years to avoid the over-collection of amounts to pay Administrative Expenses.

"Administrative Fund" means that Fund established by Section 6.1 and administered pursuant to Section 6.9 hereof.

"Administrator" means, initially, Municap, Inc., or an employee or designee of the City who shall have the responsibilities provided in the Service and Assessment Plan or any other agreement or document approved by the City related to the duties and responsibilities of the administration of the PID.

"Annual Debt Service" means, for each Bond Year, the sum of (i) the interest due on the Outstanding Bonds in such Bond Year, assuming that the Outstanding Bonds are retired as

scheduled (including by reason of Sinking Fund Installments), and (ii) the principal amount of the Outstanding Bonds due in such Bond Year (including any Sinking Fund Installments due in such Bond Year).

- "Annual Installment" has the meaning ascribed to it in the Interlocal Agreement.
- "Annual Service Plan Update" has the meaning ascribed to it in the Interlocal Agreement.
- "Applicable Laws" means the District Legislation, the MMD Act, the PID Act, and all other laws or statutes, rules, or regulations, and any amendments thereto, of the State of Texas or of the United States, by which the District and its powers, securities, operations, and procedures are, or may be, governed or from which its powers may be derived.
 - "Assessed Parcel" has the meaning ascribed to it in the Interlocal Agreement.
- "Assessment Ordinance" means the Assessment Ordinance passed and approved by the City Council on October 12, 2021, that levied the Assessments.
 - "Assessment Revenue" has the meaning ascribed to it in the Interlocal Agreement.
 - "Assessments" has the meaning ascribed to it in the Interlocal Agreement.
- "Authorized Denomination" means \$25,000 and any integral multiple of \$1,000 in excess thereof.
 - "Board of Directors" means the Board of Directors of the District.
 - "Bond" means any of the Bonds.
- "Bond Counsel" means Winstead PC, Dallas, Texas or any other attorney or firm of attorneys designated by the District that are nationally recognized for expertise in rendering opinions as to the legality and tax-exempt status of securities issued by public entities.
- "Bond Date" means the date designated as the initial date of the Bonds by Section 3.2(a) of this Indenture.
- "Bond Documents" means this Indenture, the Bond Order, the Bonds, and all other documents executed by the District relating to the Bonds.
- "Bond Fund" means the Fund established pursuant to Section 6.1 and administered as provided in Section 6.4.
- "Bond Order" means an Order passed and approved by the Board of Directors on October 6, 2021 authorizing the issuance of the Bonds pursuant to this Indenture.
- "Bond Year" means the one-year period beginning on September 15 in each year and ending on September 14 in the following year.

"Bonds" means the District's bonds authorized to be issued by Section 3.1 of this Indenture entitled "North Parkway Municipal Management District No. 1 Contract Revenue Bonds, Series 2021 (Legacy Hills Public Improvement District Phase #1A-1B Improvements)" that are primarily secured by Contract Revenues received by the District pursuant to the Interlocal Agreement.

"Business Day" means any day other than a Saturday, Sunday or legal holiday in the State of Texas observed as such by the District or the Trustee.

"Certification for Payment" means a certificate, in substantially the forms attached to the Phase #1A Construction Funding Agreement and Phase #1B Construction Funding Agreement, as applicable, presented to the Trustee to request funding for Phase #1A Costs or Phase #1B Costs, as applicable, from money on deposit in the Project Fund.

"City Representative" means the City Manager or any official or agent of the City authorized by the City Council to undertake the action referenced herein.

"Closing Date" means the date of the initial delivery of and payment for the Bonds.

"Code" means the Internal Revenue Code of 1986, as amended, including applicable regulations, published rulings and court decisions.

"Contract Payments" means the payments to be made by the City to the District pursuant to the Interlocal Agreement, payable by the City from the Assessment Revenues collected by the City, including Prepayments and Foreclosure Proceeds, all as described in the Interlocal Agreement.

"Contract Revenues" means the revenues received by the District pursuant to the Interlocal Agreement from Assessment Revenues resulting from the City's collection of Assessments and Annual Installments for the Assessed Parcels in the PID.

"Defeasance Securities" means Investment Securities then authorized by applicable law for the investment of funds to defease public securities.

"Designated Payment/Transfer Office" means (i) with respect to the initial Paying Agent/Registrar named in this Indenture, the transfer/payment office located in Dallas, Texas, or such other location designated by the Paying Agent/Registrar and (ii) with respect to any successor Paying Agent/Registrar, the office of such successor designated and located as may be agreed upon by the District and such successor.

"Development Agreement" has the meaning assigned to such term in the recitals hereto.

"District Certificate" means a certificate signed by the District Representative and delivered to the Trustee.

"District Legislation" means Chapter 3986, Texas Special District Local Laws Code.

"District Order" means written instructions by the District, executed by a District Representative.

"District Representative" means the President or Vice President of the Board of Directors or any official or agent of the District authorized by the Board of Directors to undertake the action referenced herein.

"DTC" means The Depository Trust Company of New York, New York, or any successor securities depository.

"DTC Participant" means brokers and dealers, banks, trust companies, clearing corporations, and certain other organizations on whose behalf DTC was created to hold securities to facilitate the clearance and settlement of securities transactions among DTC Participants.

"Foreclosure Proceeds" has the meaning ascribed to it in the Interlocal Agreement.

"Fund" means any of the funds established pursuant to Section 6.1 of this Indenture.

"Indenture" means this Indenture of Trust as originally executed or as it may be from time to time supplemented or amended by one or more indentures supplemental hereto and entered into pursuant to the applicable provisions hereof.

"Independent Financial Consultant" means any consultant or firm of such consultants appointed by the District who, or each of whom: (i) is judged by the District, as the case may be, to have experience in matters relating to the issuance and/or administration of the Bonds; (ii) is in fact independent and not under the domination of the District; (iii) does not have any substantial interest, direct or indirect, with or in the District, or any owner of real property in the District, or any real property in the District; and (iv) is not connected with the District as an officer or employee of the District, but who may be regularly retained to make reports to the District.

"Initial Bonds" means the Initial Bonds as set forth in Exhibit A to this Indenture.

"Interest Payment Date" means the date or dates upon which interest on the Bonds is scheduled to be paid until their respective dates of maturity or prior redemption, such dates being on March 15 and September 15 of each year, commencing March 15, 2022.

"Interlocal Agreement" means the Interlocal Agreement entered into by the City and the District, a copy of which is attached hereto as Exhibit B and is incorporated herein.

"Investment Securities" means those authorized investments described in the Public Funds Investment Act, Texas Government Code, Chapter 2256, as amended; and provided that investments are, at the time made, included in and authorized by the District's official investment policy as approved by the Board of Directors from time to time.

"Maximum Annual Debt Service" means the largest Annual Debt Service for any Bond Year after the calculation is made through the final maturity date of any Outstanding Bonds.

"Outstanding" means, as of any particular date when used with reference to the Bonds, all Bonds authenticated and delivered under this Indenture except (i) any Bond that has been canceled by the Trustee (or has been delivered to the Trustee for cancellation) at or before such date, (ii) any Bond for which the payment of the principal or Redemption Price of and interest on such Bond shall have been made as provided in Article IV, and (iii) any Bond in lieu of or in substitution for which a new Bond shall have been authenticated and delivered pursuant to Section 3.10 herein.

"Owner" means the Person who is the registered owner of a Bond or Bonds, as shown in the Register, which shall be Cede & Co., as nominee for DTC, so long as the Bonds are in bookentry-only form and held by DTC as securities depository in accordance with Section 3.11 herein.

"Paying Agent/Registrar" means initially the Trustee, or any successor thereto as provided in this Indenture.

"Person" or "Persons" means any individual, corporation, partnership, limited liability company, joint venture, association, joint-stock company, trust, unincorporated organization or government or any agency or political subdivision thereof.

"Phase #1A Assessment Revenue" has the meaning ascribed to it in the Interlocal Agreement.

"Phase #1A Assessment Roll" has the meaning ascribed to it in the Interlocal Agreement.

"Phase #1A Assessments" has the meaning ascribed to it in the Interlocal Agreement.

"Phase #1A Developer" means MM Celina 294, LLC, a Texas limited liability company.

"Phase #1A Construction Funding Agreement" means the "Legacy Hills Public Improvement District Phase #1A Construction, Funding, and Acquisition Agreement" among the District, the City and MM Celina 294, LLC relating to the Phase #1A Improvements, dated as of October 12, 2021.

"Phase #1A Costs" means the costs of the Phase #1A Improvements.

"Phase #1A Improvements" has the meaning ascribed to it in the Interlocal Agreement.

"Phase #1A Reimbursement Agreement" has the meaning ascribed to it in the Interlocal Agreement.

"Phase #1B Assessment Revenue" has the meaning ascribed to it in the Interlocal Agreement.

"Phase #1B Assessment Roll" has the meaning ascribed to it in the Interlocal Agreement.

- "Phase #1B Assessments" has the meaning ascribed to it in the Interlocal Agreement.
- "Phase #1B Developer" means MM Celina 40, LLC, a Texas limited liability company.
- "Phase #1B Construction Funding Agreement" means the "Legacy Hills Public Improvement District Phase #1B Construction, Funding, and Acquisition Agreement" among the District, the City and MM Celina 40, LLC relating to the Phase #1B Improvements, dated as of October 12, 2021.
 - "Phase #1 B Costs" means the costs of the Phase #1B Improvements.
 - "Phase #1B Improvements" has the meaning ascribed to it in the Interlocal Agreement.
- "Phase #1B Reimbursement Agreement" has the meaning ascribed to it in the Interlocal Agreement.
- "Phase #1A-1B Improvements" has the meaning ascribed to it in the Interlocal Agreement.
- "PID Act" means Texas Local Government Code, Chapter 372, Improvement Districts in Municipalities and Counties, Subchapter A, Public Improvement Districts, as amended.
- "Pledged Funds" means the Pledged Revenue Fund, the Bond Fund, the Project Fund, the Reserve Fund, and the Redemption Fund.
- "Pledged Revenue Fund" means that fund established pursuant to Section 6.1 and administered pursuant to Section 6.3 herein.
- "Pledged Revenues" means the sum of (i) Contract Revenues and (ii) the money held in any of the Pledged Funds.
 - "Prepayment" means the payment of an Assessment before the due date thereof.
- "Project Fund" means the fund established pursuant to Section 6.1 and administered pursuant to Section 6.5 herein.
 - "Purchaser" means the initial purchaser of the Bonds.
- "Rebate Amount" has the meaning set forth in Section 1.148-1(b) of the Regulations (as such term is defined in Article VII of this Indenture).
- "Rebate Fund" means that fund established pursuant to Section 6.1 and administered pursuant to Section 6.8 herein.
- "Record Date" means the close of business on the last calendar (whether or not a Business Day) day of the month next preceding an Interest Payment Date.
- "Redemption Fund" means that fund established pursuant to Section 6.1 and administered pursuant to Section 6.6 herein.

"Redemption Prices" means, when used with respect to any Bond or portion thereof, the redemption prices shown in Section 4.3 of this Indenture.

"Refunding Bonds" means bonds issued pursuant to the Act and/or Chapter 1207 of the Texas Government Code or any other applicable law of the State of Texas (each, as amended) to refund all or any portion of the then Outstanding Bonds.

"Register" means the register specified in Article III of this Indenture.

"Reserve Fund Requirement" means the least of: (i) Maximum Annual Debt Service on the Bonds as of the date of issuance, (ii) 125% of average Annual Debt Service on the Bonds as of the date of issuance, or (iii) 10% of the proceeds (per section 148 of the Code) of the Bonds; provided, however, that such amount shall be reduced by the amount of any transfers made pursuant to subsection (c) of Section 6.7; and provided further that as a result of an optional redemption pursuant to Section 4.3, the Reserve Fund Requirement shall be reduced by a percentage equal to the pro rata principal amount of Bonds redeemed by such optional redemption divided by the total principal amount of the Outstanding Bonds prior to such redemption. As of the date of delivery of the Bonds, the Reserve Fund Requirement is \$_______, which is the Maximum Annual Debt Service on the Bonds as of the date of issuance.

"Reserve Fund" means that fund established pursuant to Section 6.1 and administered pursuant to Section 6.7 herein.

"Service and Assessment Plan" means the Service and Assessment Plan, including the Assessment Rolls, approved by the City Council of the City on October 12, 2021, as updated and amended from time to time.

"Sinking Fund Installment" means the amount of money to redeem or pay at maturity the principal of Bonds payable from such installments at the times and in the amounts provided in Section 4.2 herein.

"Stated Maturity" means the date the Bonds, or any portion of the Bonds, as applicable, are scheduled to mature without regard to any redemption or prepayment.

"Supplemental Indenture" means an indenture which has been duly executed by the District Representative pursuant to a resolution passed and approved by the Board of Directors and which indenture amends or supplements this Indenture, but only if and to the extent that such indenture is specifically authorized hereunder.

"Tax Certificate" means the Certificate as to Tax Exemption delivered by the District on the Closing Date for the Bonds setting forth the facts, estimates and circumstances in existence on the Closing Date which establish that it is not expected that the proceeds of the Bonds will be used in a manner that would cause the interest on such Bonds to be included in the gross income of the Owners thereof for Federal income tax purposes.

"Trustee" means Wilmington Trust, National Association, duly organized, existing and authorized to accept and execute trusts of the character set forth herein, with an administrative office in Dallas, Texas, and its successors, and any other corporation or association that may at

any time be substituted in its place, as provided in Article IX, such entity to serve as Trustee and Paying Agent/Registrar for the Bonds.

"Trust Estate" means the Trust Estate described in the granting clauses of this Indenture.

Section 1.2 Findings

The declarations, determinations and findings declared, made and found in the preamble to this Indenture are hereby adopted, restated and made a part of the operative provisions hereof.

Section 1.3 <u>Table of Contents, Titles and Headings</u>

The table of contents, titles, and headings of the Articles and Sections of this Indenture have been inserted for convenience of reference only and are not to be considered a part hereof and shall not in any way modify or restrict any of the terms or provisions hereof and shall never be considered or given any effect in construing this Indenture or any provision hereof or in ascertaining intent, if any question of intent should arise.

Section 1.4 <u>Interpretation</u>

- (a) Unless the context requires otherwise, words of the masculine gender shall be construed to include correlative words of the feminine and neuter genders and vice versa, and words of the singular number shall be construed to include correlative words of the plural number and vice versa.
- (b) Words importing persons include any individual, corporation, limited liability company, partnership, joint venture, association, joint stock company, trust, unincorporated organization or government or agency or political subdivision thereof.
- (c) Any reference to a particular Article or Section shall be to such Article or Section of this Indenture unless the context shall require otherwise.
- (d) This Indenture and all the terms and provisions hereof shall be liberally construed to effectuate the purposes set forth herein to sustain the validity of this Indenture.

ARTICLE II THE BONDS

Section 2.1 Security for the Bonds

The Bonds, as to both principal and interest, are and shall be equally and ratably secured by and payable from a first lien on and pledge of the Trust Estate.

The lien on and pledge of the Pledged Revenues shall be valid and binding and fully perfected from and after the Closing Date, which is the date of the delivery of this Indenture, without physical delivery or transfer of control of the Pledged Revenues, the filing of this Indenture or any other act; all as provided in Texas Government Code, Chapter 1208, as amended, which applies to the issuance of the Bonds and the pledge of the Pledged Revenues

granted by the District under this Indenture, and such pledge is therefore valid, effective and perfected. If Texas law is amended at any time while the Bonds are Outstanding such that the pledge of the Pledged Revenues granted by the District under this Indenture is to be subject to the filing requirements of Texas Business and Commerce Code, Chapter 9, as amended, then in order to preserve to the registered owners of the Bonds the perfection of the security interest in said pledge, the District agrees to take such measures as it determines are reasonable and necessary under Texas law to comply with the applicable provisions of Texas Business and Commerce Code, Chapter 9, as amended, and enable a filing to perfect the security interest in said pledge to occur.

Section 2.2 Limited Obligations

The Bonds are special and limited obligations of the District, payable solely from and secured solely by the Trust Estate, including the Pledged Revenues and the Pledged Funds; and the Bonds shall never be payable out of funds raised or to be raised by taxation or from any other revenues, properties or income of the District.

Section 2.3 Authorization for Indenture

The terms and provisions of this Indenture and the execution and delivery hereof by the District to the Trustee have been duly authorized by official action of the Board of Directors. The District has ascertained and it is hereby determined and declared that the execution and delivery of this Indenture is necessary to carry out and effectuate the purposes set forth in the preambles of this Indenture and that each and every covenant or agreement herein contained and made is necessary, useful or convenient in order to better secure the Bonds and is a contract or agreement necessary, useful and convenient to carry out and effectuate the purposes herein described.

Section 2.4 Contract with Owners and Trustee.

- (a) The purposes of this Indenture are to establish a lien and the security for, and to prescribe the minimum standards for the authorization, issuance, execution and delivery of, the Bonds and to prescribe the rights of the Owners, and the rights and duties of the District and the Trustee.
- (b) In consideration of the purchase and acceptance of any or all of the Bonds by those who shall purchase and hold the same from time to time, the provisions of this Indenture shall be a part of the contract of the District with the Owners, and shall be deemed to be and shall constitute a contract among the District, the Owners, and the Trustee.

ARTICLE III

AUTHORIZATION; GENERAL TERMS AND PROVISIONS REGARDING THE BONDS

Section 3.1 Authorization.

The Bonds are hereby authorized to be issued and delivered in accordance with the Constitution and laws of the State of Texas, including particularly the Act and the PID Act. The Bonds shall be issued in the aggregate principal amount of \$13,300,000 for the purpose of (i) paying a portion of the Costs of the Phase #1A-1B Improvements, (ii) paying a portion of the

interest on the Bonds during and after the period of acquisition and construction of the Phase #1A-1B Improvements, (iii) funding a reserve fund for payment of principal of and interest on Bonds, (iv) paying Administrative Expenses payable from Bond proceeds, if any, and (v) paying certain costs of issuance of the Bonds.

Section 3.2 Date, Denomination, Maturities, Interest.

- (a) The Bonds shall be dated the date of the initial delivery thereof (the "Bond Date") and shall be issued in Authorized Denominations. The Bonds shall be in fully registered form, without coupons, and shall be numbered separately from R-1 upward, except the Initial Bond, which shall be numbered T-1.
- (b) Interest shall accrue and be paid on each Bond from the later of the Bond Date or the most recent Interest Payment Date to which interest has been paid or provided for, at the rate per annum set forth below until the principal thereof has been paid on the maturity date specified below or otherwise provided for. Such interest shall be payable semiannually on March 15 and September 15 of each year, commencing March 15, 2022, and computed on the basis of a 360-day year of twelve 30-day months.
- (c) The Bonds shall mature on September 15 in the years and in the principal amounts and shall bear interest as set forth below:

•	\$ % Term Bond, Due on September 15, 20, Priced to Yield	_%
•	\$ % Term Bond, Due on September 15, 20, Priced to Yield	<u>%</u>
•	\$ % Term Bond, Due on September 15, 20 , Priced to Yield	%

(d) The Bonds shall be subject to mandatory sinking fund redemption, optional redemption, and extraordinary optional redemption prior to maturity as provided in Article IV herein, and shall otherwise have the terms, tenor, denominations, details, and specifications as set forth in the Form of Bond set forth in Exhibit A to this Indenture.

Section 3.3 Conditions Precedent to Delivery of Bonds.

The Bonds shall be executed by the District and delivered to the Trustee, whereupon the Trustee shall authenticate the Bonds and, upon payment of the purchase price of the Bonds, shall deliver the Bonds upon the order of the District, but only upon delivery to the Trustee of:

- (a) a certified copy of the Assessment Ordinance and the Service and Assessment Plan;
 - (b) a copy of the executed Interlocal Agreement;
 - (c) a copy of the executed Phase #1A Reimbursement Agreement;
 - (d) a copy of the executed Phase #1B Reimbursement Agreement;

- (e) a certified copy of the Bond Order;
- (f) a copy of this Indenture executed by the Trustee and the District;
- (g) a copy of the executed Phase #1A Construction Funding Agreement;
- (h) a copy of the executed Phase #1B Construction Funding Agreement; and
- (i) a District Certificate directing the authentication and delivery of the Bonds, describing the Bonds to be authenticated and delivered, designating the Purchasers to whom the Bonds are to be delivered, stating the purchase price of the Bonds and stating that all items required by this Section are therewith delivered to the Trustee in form and substance satisfactory to the District.

Section 3.4 Medium, Method and Place of Payment.

- (a) Principal of and interest on the Bonds shall be paid in lawful money of the United States of America, as provided in this Section.
- (b) Interest on the Bonds shall be payable to the Owners thereof as shown in the Register at the close of business on the relevant Record Date; provided, however, that in the event of nonpayment of interest on a scheduled Interest Payment Date, and for 30 days thereafter, a new record date for such interest payment (a "Special Record Date") will be established by the Trustee, if and when funds for the payment of such interest have been received from the District. Notice of the Special Record Date and of the scheduled payment date of the past due interest (the "Special Payment Date," which shall be 15 days after the Special Record Date) shall be sent at least five (5) Business Days prior to the Special Record Date by United States mail, first class postage prepaid, to the address of each Owner of a Bond appearing in the Register at the close of business on the last Business Day preceding the date of mailing such notice.
- (c) Interest on the Bonds shall be paid by check, dated as of the Interest Payment Date, and sent, first class United States mail, postage prepaid, by the Paying Agent/Registrar to each Owner at the address of each as such appears in the Register or by such other customary banking arrangement acceptable to the Paying Agent/Registrar and the Owner; provided, however, the Owner shall bear all risk and expense of such other banking arrangement.
- (d) The principal of each Bond shall be paid to the Owner of such Bond on the due date thereof, whether at the maturity date or the date of prior redemption thereof, upon presentation and surrender of such Bond at the Designated Payment/Transfer Office of the Paying Agent/Registrar.
- (e) If the date for the payment of the principal of or interest on the Bonds is other than a Business Day, the date for such payment shall be the next succeeding Business Day, and payment on such date shall for all purposes be deemed to have been made on the due date thereof as specified in Section 3.2 of this Indenture.

(f) Unclaimed payments of amounts due hereunder shall be segregated in a special account and held in trust, uninvested by the Paying Agent/Registrar, for the account of the Owner of the Bonds to which such unclaimed payments pertain. Subject to any escheat, abandoned property, or similar law of the State of Texas, any such payments remaining unclaimed by the Owners entitled thereto for two (2) years after the applicable payment or redemption date shall be applied to the next payment or payments on such Bonds thereafter coming due and, to the extent any such money remains after the retirement of all Outstanding Bonds, shall be paid to the District to be used for any lawful purpose. Thereafter, none of the District, the Paying Agent/Registrar, or any other Person shall be liable or responsible to any holders of such Bonds for any further payment of such unclaimed money or on account of any such Bonds, subject to any applicable escheat law or similar law of the State of Texas.

Section 3.5 Execution and Registration of Bonds.

- (a) The Bonds shall be executed on behalf of the District by the President or Vice President of the Board of Directors and attested to by the Secretary or any Assistant Secretary of the District, each by their manual or facsimile signatures, and the official seal of the District shall be impressed or placed in facsimile thereon. Such facsimile signatures on the Bonds shall have the same effect as if each of the Bonds had been signed manually and in person by each of said officers, and such facsimile seal on the Bonds shall have the same effect as if the official seal of the District had been manually impressed upon each of the Bonds.
- (b) In the event that any officer of the District whose manual or facsimile signature appears on the Bonds ceases to be such officer before the authentication of such Bonds or before the delivery thereof, such manual or facsimile signature nevertheless shall be valid and sufficient for all purposes as if such officer had remained in such office.
- be entitled to any security or benefit of this Indenture unless and until there appears thereon the Certificate of Trustee substantially in the form provided herein, duly authenticated by manual execution by an officer or duly authorized signatory of the Trustee. It shall not be required that the same officer or authorized signatory of the Trustee sign the Certificate of Trustee on all of the Bonds. In lieu of the executed Certificate of Trustee described above, the Initial Bond delivered at the Closing Date shall have attached thereto the Comptroller's Registration Certificate substantially in the form provided herein, manually executed by the Comptroller of Public Accounts of the State of Texas, or by his duly authorized agent, which certificate shall be evidence that the Initial Bond has been duly approved by the Attorney General of the State of Texas, is a valid and binding obligation of the District, and has been registered by the Comptroller of Public Accounts of the State of Texas.
- (d) On the Closing Date, one Initial Bond representing the entire principal amount of all Bonds, payable in stated installments to the Purchaser, or its designee, executed with the manual or facsimile signatures of the President or Vice President of the Board of Directors, and attested by the Secretary or Assistant Secretary of the Board of Directors, approved by the Attorney General, and registered and manually signed by the Comptroller of Public Accounts, will be delivered to the Purchaser or its designee. Upon payment for the Initial Bond, the Trustee shall cancel the Initial Bond and deliver to DTC on behalf of the Purchaser one registered

17

definitive Bond for each year of maturity of the Bonds, in the aggregate principal amount of all Bonds for such maturity, registered in the name of Cede & Co., as nominee of DTC.

Section 3.6 Ownership.

- (a) The District, the Trustee, the Paying Agent/Registrar and any other Person may treat the Person in whose name any Bond is registered as the absolute owner of such Bond for the purpose of making and receiving payment as provided herein (except interest shall be paid to the Person in whose name such Bond is registered on the relevant Record Date) and for all other purposes, whether or not such Bond is overdue, and neither the District nor the Trustee, nor the Paying Agent/Registrar, shall be bound by any notice or knowledge to the contrary.
- (b) All payments made to the Owner of any Bond shall be valid and effectual and shall discharge the liability of the District, the Trustee and the Paying Agent/Registrar upon such Bond to the extent of the sums paid.

Section 3.7 <u>Registration, Transfer and Exchange</u>.

- (a) So long as any Bond remains Outstanding, the District shall cause the Paying Agent/Registrar to keep at the Designated Payment/Transfer Office a Register in which, subject to such reasonable regulations as it may prescribe, the Paying Agent/Registrar shall provide for the registration and transfer of Bonds in accordance with this Indenture. The Paying Agent/Registrar represents and warrants that it will file and maintain a copy of the Register with the District and shall cause the Register to be current with all registration and transfer information as from time to time may be applicable.
- (b) A Bond shall be transferable only upon the presentation and surrender thereof at the Designated Payment/Transfer Office of the Paying Agent/Registrar with such endorsement or other evidence of transfer as is acceptable to the Paying Agent/Registrar. No transfer of any Bond shall be effective until entered in the Register.
- (c) The Bonds shall be exchangeable upon the presentation and surrender thereof at the Designated Payment/Transfer Office of the Paying Agent/Registrar for a Bond or Bonds of the same maturity and interest rate and in any Authorized Denomination and in an aggregate principal amount equal to the unpaid principal amount of the Bond presented for exchange. The Trustee is hereby authorized to authenticate and deliver Bonds exchanged for other Bonds in accordance with this Section.
- (d) The Trustee is hereby authorized to authenticate and deliver Bonds transferred or exchanged in accordance with this Section. A new Bond or Bonds will be delivered by the Paying Agent/Registrar, in lieu of the Bond being transferred or exchanged, at the Designated Payment/Transfer Office, or sent by United States mail, first class, postage prepaid, to the Owner or his designee. Each transferred Bond delivered by the Paying Agent/Registrar in accordance with this Section shall constitute an original contractual obligation of the District and shall be entitled to the benefits and security of this Indenture to the same extent as the Bond or Bonds in lieu of which such transferred Bond is delivered.

- (e) Each exchange Bond delivered in accordance with this Section shall constitute an original contractual obligation of the District and shall be entitled to the benefits and security of this Indenture to the same extent as the Bond or Bonds in lieu of which such exchange Bond is delivered.
- (f) No service charge shall be made to the Owner for the initial registration, subsequent transfer, or exchange for a different Authorized Denomination of any of the Bonds. The Paying Agent/Registrar, however, may require the Owner to pay a sum sufficient to cover any tax or other governmental charge that is authorized to be imposed in connection with the registration, transfer, or exchange of a Bond.
- (g) Neither the District nor the Paying Agent/Registrar shall be required to issue, transfer, or exchange any Bond or portion thereof called for redemption prior to maturity within forty-five (45) days prior to the date fixed for redemption; provided, however, such limitation shall not be applicable to an exchange by the Owner of the uncalled principal balance of a Bond.

Section 3.8 Cancellation.

All Bonds paid or redeemed before scheduled maturity in accordance with this Indenture, and all Bonds in lieu of which exchange Bonds or replacement Bonds are authenticated and delivered in accordance with this Indenture, shall be cancelled, and proper records shall be made regarding such payment, redemption, exchange, or replacement. The Paying Agent/Registrar shall dispose of cancelled Bonds in accordance with the records retention requirements of the Trustee.

Section 3.9 <u>Temporary Bonds</u>.

- (a) Following the delivery and registration of the Initial Bond and pending the preparation of definitive Bonds, the proper officers of the District may execute and, upon the District's request, the Trustee shall authenticate and deliver, one or more temporary Bonds that are printed, lithographed, typewritten, mimeographed or otherwise produced, in any Authorized Denomination, substantially of the tenor of the definitive Bonds in lieu of which they are delivered, without coupons, and with such appropriate insertions, omissions, substitutions and other variations as the officers of the District executing such temporary Bonds may determine, as evidenced by their signing of such temporary Bonds.
- (b) Until exchanged for Bonds in definitive form, such Bonds in temporary form shall be entitled to the benefit and security of this Indenture.
- (c) The District, without unreasonable delay, shall prepare, execute and deliver to the Trustee the Bonds in definitive form; thereupon, upon the presentation and surrender of the Bond or Bonds in temporary form to the Paying Agent/Registrar, the Paying Agent/Registrar shall cancel the Bonds in temporary form and the Trustee shall authenticate and deliver in exchange therefore a Bond or Bonds of the same maturity and series, in definitive form, in the Authorized Denomination, and in the same aggregate principal amount, as the Bond or Bonds in temporary form surrendered. Such exchange shall be made without the making of any charge therefor to any Owner.

Section 3.10 Replacement Bonds.

- (a) Upon the presentation and surrender to the Paying Agent/Registrar of a mutilated Bond, the Trustee shall authenticate and deliver in exchange therefor a replacement Bond of like tenor and principal amount, bearing a number not contemporaneously outstanding. The District or the Paying Agent/Registrar may require the Owner of such Bond to pay a sum sufficient to cover any tax or other governmental charge that is authorized to be imposed in connection therewith and any other expenses connected therewith.
- (b) In the event that any Bond is lost, apparently destroyed or wrongfully taken, the Trustee, pursuant to the applicable laws of the State of Texas and in the absence of notice or knowledge that such Bond has been acquired by a bona fide purchaser, shall authenticate and deliver a replacement Bond of like tenor and principal amount bearing a number not contemporaneously outstanding, provided that the Owner first complies with the following requirements;
 - (i) furnishes to the Paying Agent/Registrar satisfactory evidence of his or her ownership of and the circumstances of the loss, destruction or theft of such Bond;
 - (ii) furnishes such security or indemnity as may be required by the Paying Agent/Registrar and the Trustee to save them and the District harmless;
 - (iii) pays all expenses and charges in connection therewith, including, but not limited to, printing costs, legal fees, fees of the Trustee and the Paying Agent/Registrar and any tax or other governmental charge that is authorized to be imposed; and
 - (iv) satisfies any other reasonable requirements imposed by the District and the Trustee.
- (c) After the delivery of such replacement Bond, if a bona fide purchaser of the original Bond in lieu of which such replacement Bond was issued presents for payment such original Bond, the District and the Paying Agent/Registrar shall be entitled to recover such replacement Bond from the Person to whom it was delivered or any Person taking therefrom, except a bona fide purchaser, and shall be entitled to recover upon the security or indemnity provided therefor to the extent of any loss, damage, cost, or expense incurred by the District, the Paying Agent/Registrar or the Trustee in connection therewith.
- (d) In the event that any such mutilated, lost, apparently destroyed or wrongfully taken Bond has become or is about to become due and payable, the Paying Agent/Registrar, in its discretion, instead of issuing a replacement Bond, may pay such Bond if it has become due and payable or may pay such Bond when it becomes due and payable.
- (e) Each replacement Bond delivered in accordance with this Section shall constitute an original additional contractual obligation of the District and shall be entitled to the benefits and security of this Indenture to the same extent as the Bond or Bonds in lieu of which such replacement Bond is delivered.

Section 3.11 <u>Book-Entry Only System.</u>

The Bonds shall initially be issued in book-entry-only form and shall be deposited with DTC, which is hereby appointed to act as the securities depository therefor, in accordance with the letter of representations from the District to DTC. On the Closing Date the definitive Bonds shall be issued in the form of a single typewritten certificate for each maturity thereof registered in the name of Cede & Co., as nominee for DTC.

With respect to Bonds registered in the name of Cede & Co., as nominee of DTC, the District and the Paying Agent/Registrar shall have no responsibility or obligation to any DTC Participant or to any Person on behalf of whom such a DTC Participant holds an interest in the Bonds. Without limiting the immediately preceding sentence, the District and the Paying Agent/Registrar shall have no responsibility or obligation with respect to (i) the accuracy of the records of DTC, Cede & Co. or any DTC Participant with respect to any ownership interest in the Bonds, (ii) the delivery to any DTC Participant or any other Person, other than an Owner, as shown on the Register, of any notice with respect to the Bonds, including any notice of redemption, or (iii) the payment to any DTC Participant or any other Person, other than an Owner, as shown in the Register, of any amount with respect to principal of, premium, if any, or interest on the Bonds. Notwithstanding any other provision of this Indenture to the contrary, the District and the Paying Agent/Registrar shall be entitled to treat and consider the Person in whose name each Bond is registered in the Register as the absolute owner of such Bond for the purpose of payment of principal of, premium, if any, and interest on Bonds, for the purpose of giving notices of redemption and other matters with respect to such Bond, for the purpose of registering a transfer with respect to such Bond, and for all other purposes whatsoever. The Paying Agent/Registrar shall pay all principal of, premium, if any, and interest on the Bonds only to or upon the order of the respective Owners as shown in the Register, as provided in this Indenture, and all such payments shall be valid and effective to fully satisfy and discharge the District's obligations with respect to payment of principal of, premium, if any, and interest on the Bonds to the extent of the sum or sums so paid. No Person other than an Owner, as shown in the Register, shall receive a Bond certificate evidencing the obligation of the District to make payments of amounts due pursuant to this Indenture. Upon delivery by DTC to the Paying Agent/Registrar of written notice to the effect that DTC has determined to substitute a new nominee in place of Cede & Co., and subject to the provisions in this Indenture with respect to interest checks or drafts being mailed to the registered owner at the close of business on the relevant Record Date, the word "Cede & Co." in this Indenture shall refer to such new nominee of DTC.

Section 3.12 <u>Successor Securities Depository: Transfer Outside Book-Entry-Only</u> System.

In the event that the District determines that DTC is incapable of discharging its responsibilities described herein and in the letter of representations from the District to DTC, the District shall (i) appoint a successor securities depository, qualified to act as such under Section 17(a) of the Securities Exchange Act of 1934, as amended, notify DTC and DTC Participants of the appointment of such successor securities depository and transfer one or more separate Bonds to such successor securities depository; or (ii) notify DTC and DTC Participants of the availability through DTC of certificated Bonds and cause the Paying Agent/Registrar to transfer

one or more separate registered Bonds to DTC Participants having Bonds credited to their DTC accounts. In such event, the Bonds shall no longer be restricted to being registered in the Register in the name of Cede & Co., as nominee of DTC, but may be registered in the name of the successor securities depository, or its nominee, or in whatever name or names Owners transferring or exchanging Bonds shall designate, in accordance with the provisions of this Indenture.

Section 3.13 Payments to Cede & Co.

Notwithstanding any other provision of this Indenture to the contrary, so long as any Bonds are registered in the name of Cede & Co., as nominee of DTC, all payments with respect to principal of, premium, if any, and interest on such Bonds, and all notices with respect to such Bonds shall be made and given, respectively, in the manner provided in the blanket letter of representations from the District to DTC.

ARTICLE IV REDEMPTION OF BONDS BEFORE MATURITY

Section 4.1 <u>Limitation on Redemption</u>.

The Bonds shall be subject to redemption before their scheduled maturity only as provided in this Article IV.

Section 4.2 <u>Mandatory Sinking Fund Redemption</u>.

(a) The Bonds are subject to mandatory sinking fund redemption prior to their respective maturities and will be redeemed by the District in part at a price of 100% of the principal amount thereof, plus accrued and unpaid interest to the redemption date, from money available for such purpose in the Principal and Interest Account of the Bond Fund pursuant to Article VI, on the dates and in the respective sinking fund installments as set forth in the following schedule:

\$ Term Bond, Maturing on September 15, 20

Redemption Dates	Sinking Fund Installments
(September 15)	

\$ Term Bond, Maturin	ng on September 15, 20
Redemption Dates (September 15)	Sinking Fund Installments

Term Bond, Maturing on September 15, 20

Redemption Dates (September 15)	Sinking Fund Installments

At least forty-five (45) days prior to each sinking fund redemption date, the Trustee shall select a principal amount of Bonds of such maturity equal to the Sinking Fund Installment amount of such Bonds to be redeemed, shall call such Bonds for redemption on such scheduled mandatory redemption date, and shall give notice of such redemption, as provided in Section 4.6.

- The principal amount of Bonds of a stated maturity required to be redeemed on any redemption date pursuant to subparagraph (a) of this Section 4.2 shall be reduced, at the option of the District, by the principal amount of any Bonds of such maturity which, at least 45 days prior to the sinking fund redemption date shall have been acquired by the District at a price not exceeding the principal amount of such Bonds plus accrued unpaid interest to the date of purchase thereof, and delivered to the Trustee for cancellation.
- The principal amount of Bonds of a stated maturity required to be redeemed on any redemption date pursuant to subparagraph (a) of this Section 4.2 shall be reduced on a pro rata basis among Sinking Fund Installments by the principal amount of any Bonds of such maturity which, at least 45 days prior to the sinking fund redemption date, shall have been redeemed pursuant to the optional redemption, extraordinary optional redemption or

extraordinary mandatory redemption provisions hereof and not previously credited to a mandatory sinking fund redemption.

Section 4.3 Optional Redemption.

The District reserves the right and option to redeem Bonds before their scheduled maturity dates, in whole or in part, on any date on or after September 15, 20__, such redemption date or dates to be fixed by the District, at a redemption price equal to par plus accrued interest to the date fixed for redemption (the "Redemption Price").

Section 4.4 <u>Extraordinary Redemption</u>.

- (a) <u>Extraordinary Optional Redemption</u>. The District reserves the right and option to redeem Bonds before their respective scheduled maturity dates, in whole or in part, on the fifteenth day of any month, at 100% of the principal amount of such Bonds, or portions thereof, to be redeemed plus accrued and unpaid interest to the date of redemption from amounts on deposit in the Redemption Fund as a result of Contract Revenues derived from Prepayments and transferred to the Redemption Fund pursuant to Section 6.3(d) (including related transfers to the Redemption Fund as provided in Section 6.7(c)) and transfers to the Redemption Fund made pursuant to Sections 6.3(e), 6.4(c), 6.5(d), 6.5(f), 6.7(a), 6.7(c), 6.7(e), 6.7(f), or 6.7(h) hereof.
- (b) <u>Extraordinary Mandatory Redemption</u>. The Bonds are subject to extraordinary mandatory redemption before their respective scheduled maturity dates, in whole or in part, on the next scheduled Interest Payment Date at a redemption price equal to 100% of the aggregate principal amount of the Bonds, or portions thereof, to be redeemed plus accrued interest to the date of redemption to the extent that money is transferred to the Redemption Fund as a result of unexpended amounts in the Project Fund as provided in Section 6.5(d) hereof.

Section 4.5 <u>Partial Redemption</u>.

- (a) If less than all of the Bonds are to be redeemed pursuant to Sections 4.2, 4.3 or 4.4, Bonds shall be redeemed in minimum principal amounts of \$25,000 or any integral of \$1,000 in excess thereof by any method selected by the Trustee resulting in a random selection. Each Bond shall be treated as representing the number of Bonds that is obtained by dividing the principal amount of such Bond by the smallest Authorized Denomination for such Bond.
- (b) A portion of a single Bond of a denomination greater than an Authorized Denomination may be redeemed, but only in a principal amount equal to \$25,000 or any integral of \$1,000 in excess thereof. The Trustee shall treat each \$1,000 portion of such Bond as though it were a single bond for purposes of selection for redemption. No redemption shall result in a Bond in a denomination of less than the Authorized Denomination in effect at that time.
- (c) Upon surrender of any Bond for redemption in part, the Trustee in accordance with Section 3.7 of this Indenture, shall authenticate and deliver and exchange the Bond or Bonds in an aggregate principal amount equal to the unredeemed portion of the Bond so surrendered, such exchange being without charge.

Section 4.6 Notice of Redemption to Owners.

- (a) The Trustee shall give notice of any redemption of Bonds by sending notice by first class United States mail, postage prepaid, not less than 30 days before the date fixed for redemption, to the Owner of each Bond or portion thereof to be redeemed, at the address shown in the Register.
- (b) The notice shall state the redemption date, the Redemption Price or the amount of Bonds to be redeemed plus accrued interest to the date thereof, as applicable, the place at which the Bonds are to be surrendered for payment, and, if less than all the Bonds Outstanding are to be redeemed, and subject to Section 4.5 hereof, an identification of the Bonds or portions thereof to be redeemed, any conditions to such redemption and that on the redemption date, if all conditions, if any, to such redemption have been satisfied, such Bond shall become due and payable.
- (c) Any notice given as provided in this Section shall be conclusively presumed to have been duly given, whether or not the Owner receives such notice.
- (d) The District has the right to rescind any optional redemption or extraordinary optional redemption described in Section 4.3 or 4.4 by written notice to the Trustee on or prior to the date fixed for redemption. Any notice of redemption shall be cancelled and annulled if for any reason funds are not available on the date fixed for redemption for the payment in full of the Bonds then called for redemption, and such cancellation shall not constitute an Event of Default under this Indenture. The Trustee shall mail notice of rescission of redemption in the same manner notice of redemption was originally provided.
- (e) With respect to any optional redemption of the Bonds, unless the Trustee has received funds sufficient to pay the Redemption Price of the Bonds to be redeemed before giving of a notice of redemption, the notice may state the District may condition redemption on the receipt of such funds by the Trustee on or before the date fixed for the redemption, or on the satisfaction of any other prerequisites set forth in the notice of redemption. If a conditional notice of redemption is given and such prerequisites to the redemption and sufficient funds are not received, the notice shall be of no force and effect, the District shall not redeem the Bonds and the Trustee shall give notice, in the manner in which the notice of redemption was given, that the Bonds have not been redeemed.

Section 4.7 <u>Payment Upon Redemption</u>.

- (a) The Trustee shall make provision for the payment of the Bonds to be redeemed on such date by setting aside and holding in trust an amount from the Redemption Fund or otherwise received by the Trustee from the District and shall use such funds solely for the purpose of paying (i) the Redemption Price on the Bonds being optionally redeemed or (ii) the principal amount plus accrued interest thereon of the Bonds being extraordinarily redeemed.
- (b) Upon presentation and surrender of any Bond called for redemption at the designated corporate trust office of the Trustee on or after the date fixed for redemption, the Trustee shall pay the Redemption Price or principal amount plus accrued interest thereon, as applicable, on such Bond to the date of redemption from the money set aside for such purpose.

Section 4.8 <u>Effect of Redemption</u>.

Notice of redemption having been given as provided in Section 4.6 of this Indenture, the Bonds or portions thereof called for redemption shall become due and payable on the date fixed for redemption provided that funds for the payment of the principal amount and premium, if any, plus accrued unpaid interest on such Bonds to the date fixed for redemption are on deposit with the Trustee; thereafter, such Bonds or portions thereof shall cease to bear interest from and after the date fixed for redemption, whether or not such Bonds are presented and surrendered for payment on such date.

ARTICLE V FORM OF THE BONDS

Section 5.1 Form Generally.

- (a) The Bonds, including the Registration Certificate of the Comptroller of Public Accounts of the State of Texas, the Certificate of the Trustee, and the Assignment to appear on each of the Bonds, (i) shall be substantially in the form set forth in Exhibit A to this Indenture with such appropriate insertions, omissions, substitutions, and other variations as are permitted or required by this Indenture, and (ii) may have such letters, numbers, or other marks of identification (including identifying numbers and letters of the Committee on Uniform Securities Identification Procedures of the American Bankers Association) and such legends and endorsements (including any reproduction of an opinion of counsel) thereon as, consistently herewith, may be determined by the District or by the officers executing such Bonds, as evidenced by their execution thereof.
- (b) Any portion of the text of any Bonds may be set forth on the reverse side thereof, with an appropriate reference thereto on the face of the Bonds.
- (c) The definitive Bonds shall be typewritten, printed, lithographed, or engraved, and may be produced by any combination of these methods or produced in any other similar manner, all as determined by the officers executing such Bonds, as evidenced by their execution thereof.
- (d) The Initial Bond submitted to the Attorney General of the State of Texas may be typewritten and photocopied or otherwise reproduced.

Section 5.2 CUSIP Registration.

The District may secure identification numbers through CUSIP Global Services, managed by S&P Global Market Intelligence, on behalf of the American Bankers Association, and may authorize the printing of such numbers on the face of the Bonds. It is expressly provided, however, that the presence or absence of CUSIP numbers on the Bonds shall be of no significance or effect as regards the legality thereof and neither the District, the Trustee, nor the attorneys approving said Bonds as to legality are to be held responsible for CUSIP numbers incorrectly printed on the Bonds.

Section 5.3 <u>Legal Opinion</u>.

The approving legal opinion of Winstead PC, Bond Counsel, may be printed on or attached to each Bond over the certification of the President or Vice President of the District, which may be executed in facsimile.

ARTICLE VI FUNDS AND ACCOUNTS

Section 6.1 Establishment of Funds and Accounts.

- (a) Creation of Funds. The following Funds are hereby created and established under this Indenture:
 - (i) Pledged Revenue Fund;
 - (ii) Bond Fund;
 - (iii) Project Fund;
 - (iv) Reserve Fund;
 - (v) Redemption Fund;
 - (vi) Rebate Fund; and
 - (vii) Administrative Fund.
 - (b) Creation of Accounts.
 - (i) The following Accounts are hereby created and established under the Bond Fund:
 - (A) Capitalized Interest Account; and
 - (B) Principal and Interest Account.
 - (ii) The following Accounts are hereby created and established under the Project Fund;
 - (A) Phase #1A Improvements Account;
 - (B) Phase #1B Improvements Account;
 - (C) Phase #1A Developer Improvement Account;
 - (D) Phase #1B Developer Improvement Account; and
 - (E) Costs of Issuance Account.

- (iii) The following Account is hereby created and established under the Pledged Revenue Fund:
 - (A) Bond Pledged Revenue Account.
- (c) Each Fund and Account created within such Fund shall be maintained by the Trustee separate and apart from all other funds and accounts of the District. The Pledged Funds shall constitute trust funds which shall be held in trust by the Trustee as part of the Trust Estate solely for the benefit of the Owners of the Bonds.
- (d) Interest earnings and profit on each respective Fund and Account established by this Indenture shall be applied or withdrawn for the purposes of such Fund or Account as specified below.

Section 6.2 <u>Initial Deposits to Funds and Accounts.</u>

(a)	The	proceeds	from	the	sale	of t	the	Bonds	shall	be	paid	to	the	Trustee	and
	depos	sited or tra	ansferi	ed b	y the	Trus	stee	as follo	ws:						
	(i)	to the C	onital	izad	Intor	act A	1000	unt of t	ha Da	nd I	Fund.	Φ			

(i)	to the Capitalized Interest Account of the Bond Fund: \$;
-----	--	---

(ii) to the Reserve Fund: \$

- (iii) to the Phase #1A Improvements Account of the Project Fund: \$;
- (iv) to the Phase #1B Improvements Account of the Project Fund: \$_____;

((\mathbf{v})	to the Administrative Fund: \$; and
٨	` '	, to the Hammishan of and, \$, 4111

(vi) to the Costs of Issuance Account of the Project Fund: \$.

	(b)	Fund	s recei	ived fr	om MN	1 Cel	lina 29	4, Ll	LC o	n the Clo	sing D	ate	in th	e amour	nt of
\$		sha	ll be o	deposit	ted into	the ?	Phase :	#1 A	Deve	eloper In	provei	nen	t Aco	count of	f the
Project	Fund	and	from	MM	Celina	40,	LLC	on	the	Closing	Date	in	the	amoun	t of
\$		sha	ll be o	deposi	ted into	the	Phase	#1B	Deve	eloper Im	provei	nen	t Aco	count of	f the
Project	Fund.														

Section 6.3 <u>Pledged Revenue Fund</u>.

(a) Upon receipt thereof, while the Bonds are Outstanding and beginning with the first year in which Contract Revenues are received, the District shall transfer to the Trustee the Contract Revenues for deposit into the Pledged Revenue Fund. From amounts deposited to the Pledged Revenue Fund, the District shall transfer or cause to be transferred Pledged Revenues with the Trustee as follows: (i) first, to the Bond Pledged Revenue Account of the Pledged Revenue Fund in an amount sufficient to pay debt service, including Sinking Fund Installments, on the Bonds next coming due, (ii) second, to the Reserve Fund in an amount to cause the amount in the Reserve Fund to equal the Reserve Fund Requirement, and (iii) third, to pay other costs permitted or authorized by the Act and the PID Act.

- (b) From time to time as needed to pay the obligations relating to the Bonds, but no later than five (5) Business Days before each Interest Payment Date, the Trustee shall withdraw from the Bond Pledged Revenue Account and transfer to the Principal and Interest Account of the Bond Fund, an amount, taking into account any amounts then on deposit in such Principal and Interest Account and any expected transfers from the Capitalized Interest Account to the Principal and Interest Account, such that the amount on deposit in the Principal and Interest Account equals the principal (including any Sinking Fund Installments) and interest due on the Bonds on the next Interest Payment Date.
- (c) If, after the foregoing transfers and any transfer from the Reserve Fund as provided in Section 6.7 herein, there are insufficient funds to make the payments provided in paragraph (b) above, the Trustee shall apply the available funds in the Principal and Interest Account first to the payment of interest, then to the payment of principal (including any Sinking Fund Installments) on the Bonds.
- (d) Notwithstanding Section 6.3(a) hereof, the Trustee shall deposit Contract Revenues derived from Prepayments, and identified as such by the Administrator, to the Pledged Revenue Fund and as soon as practicable after such deposit shall transfer such Contract Revenues to the Redemption Fund.
- (e) Notwithstanding Section 6.3(a) hereof, the Trustee shall deposit Contract Revenues derived from Foreclosure Proceeds, and identified as such by the Administrator, to the Pledged Revenue Fund and as soon as practicable after such deposit shall transfer such Contract Revenues first to the Reserve Fund to restore any transfers from the Reserve Fund made with respect to the Assessed Parcel or Assessed Parcels to which the Foreclosure Proceeds relate, and second to the Redemption Fund.
- (f) After satisfaction of the requirement to provide for the payment of the principal and interest on the Bonds and to fund any deficiency that may exist in the Reserve Fund, the Trustee, at the direction of the District and the City, may apply any Pledged Revenues remaining for any lawful purpose for which Pledged Revenues may be used under the Act and the PID Act.

Section 6.4 Bond Fund.

- (a) On each Interest Payment Date, the Trustee shall withdraw from the Principal and Interest Account and transfer to the Paying Agent/Registrar the principal (including any Sinking Fund Installments) and interest then due and payable on the Bonds, less any amount to be used to pay interest on the Bonds on such Interest Payment Date from the Capitalized Interest Account as provided below.
- (b) If amounts in the Principal and Interest Account are insufficient for the purposes set forth in paragraph (a) above, the Trustee shall withdraw from the Reserve Fund, as provided in Section 6.7(e) herein, amounts to cover the amount of such insufficiency. Amounts so withdrawn from the Reserve Fund shall be deposited in the Principal and Interest Account and transferred to the Paying Agent/Registrar.
- (c) Money in the Capitalized Interest Account shall be used for the payment of interest on the Bonds on the following dates and in the following amounts:

<u>Date</u>	<u>Amount</u>
March 15, 2022	\$
September 15, 2022	\$
March 15, 2023	\$
September 15, 2023	\$

Any amounts on deposit to the Capitalized Interest Account after the payment of interest on the dates and in the amounts listed above shall be transferred to the Phase #1A Improvements Account of the Project Fund or the Phase #1B Improvements Account of the Project Fund, as applicable, or if the Phase #1A Improvements Account of the Project Fund and the Phase #1B Improvements Account have been closed as provided in Section 6.5(f) herein, such amounts shall be transferred to the Redemption Fund to be used to redeem Bonds and the Capitalized Interest Account shall be closed.

Section 6.5 <u>Project Fund</u>.

- (a) Money on deposit in the Project Fund shall be used for the purposes specified in Section 3.1 hereof.
- (b) Any funds received at Closing pursuant to the Phase #1A Construction Funding Agreement and the Phase #1B Construction Funding Agreement shall be applied as provided therein. Such provisions and procedures are herein incorporated by reference and deemed set forth herein in full.
- (c) Disbursements from the Costs of Issuance Account of the Project Fund shall be made by the Trustee to pay costs of issuance of the Bonds pursuant to the instructions on the memorandum to be issued (the "Closing Memorandum") as of the Closing Date.
- (d) Funds in the Phase #1A Improvements Account and the Phase #1A Developer Improvement Account shall be used to pay the Phase #1A Costs. Disbursements from the Phase #1A Improvements Account or the Phase #1A Developer Improvement Account to pay Phase #1A Costs shall be made by the Trustee upon receipt by the Trustee of a properly executed and completed Certification for Payment (attached as Exhibit C to the Phase #1A Construction Funding Agreement). The Trustee shall disburse amounts first from the Phase #1A Improvements Account, from the Phase #1A Developer Improvement Account, to pay Phase #1A Costs as provided in the Phase #1A Construction Funding Agreement. Each properly executed and completed Certification for Payment shall set forth the amount of the Phase #1A Costs to be paid from the Phase #1A Improvements Account and the Phase #1A Developer Improvement Account.
- (e) Funds in the Phase #1B Improvements Account and the Phase #1B Developer Improvement Account shall be used to pay the Phase #1B Costs. Disbursements from the Phase #1B Improvements Account or the Phase #1B Developer Improvement Account to pay Phase

#1B Costs shall be made by the Trustee upon receipt by the Trustee of a properly executed and completed Certification for Payment (attached as Exhibit C to the Phase #1B Construction Funding Agreement). The Trustee shall disburse amounts first from the Phase #1B Improvements Account, and second, upon depletion of the Phase #1B Improvements Account, from the Phase #1B Developer Improvement Account, to pay Phase #1B Costs as provided in the Phase #1B Construction Funding Agreement. Each properly executed and completed Certification for Payment shall set forth the amount of the Phase #1B Costs to be paid from the Phase #1B Improvements Account and the Phase #1B Developer Improvement Account.

- If the District Representative determines in his or her sole discretion that amounts (f) then on deposit in the Phase #1A Improvements Account or the Phase #1B Improvements Account of the Project Fund, as applicable, are not expected to be expended for purposes of the thereof due to the abandonment, or constructive abandonment, of the Phase #1A Improvements or the Phase #1B Improvements such that, in the opinion of the District Representative, it is unlikely that the amounts in the Phase #1A Improvements Account or the Phase #1B Improvements Account of the Project Fund, as applicable, will ever be expended for the purposes of the Phase #1A Improvements Account or the Phase #1B Improvements Account of the Project Fund, as applicable, the District Representative shall file a District Order, approved in writing by the City, with the Trustee which identifies the amounts then on deposit in the Phase #1A Improvements Account or the Phase #1B Improvements Account of the Project Fund, as applicable, that are not expected to be used for purposes of the Phase #1A Improvements Account or the Phase #1B Improvements Account of the Project Fund, as applicable. If such District Order is so filed with respect to the Phase #1A Improvements Account, the amounts on deposit in the Phase #1A Improvements Account or the Phase #1B Improvements Account of the Project Fund, as applicable, shall be transferred, at the election of the District, to the Redemption Fund to redeem Bonds on the earliest practicable date after notice of redemption has been provided in accordance with this Indenture.
- (g) In making any determination pursuant to this Section, the District Representative may conclusively rely upon a certificate of an Independent Financial Consultant.
- (h) Upon the filing of a District Order stating that all Phase #1A-1B Improvements have been completed and that (i) all Phase #1A Costs and Phase #1B Costs have been paid, or (ii) that any such Phase #1A Costs are not required to be paid from the Phase #1A Improvements Account and Phase #1B Costs are not required to be paid from Phase #1B Improvements Account of the Project Fund, the Trustee shall transfer the amount, if any, remaining within the Project Fund to the Bond Fund or the Redemption Fund, as directed by a District Order filed with the Trustee, and the Project Fund shall be closed. If the Phase #1A Improvements Account or the Phase #1B Improvements Account of the Project Fund, as applicable, is closed as provided above, the Trustee shall transfer any remaining amount in the Phase #1A Developer Improvement Account to the Phase #1B Developer or the Phase #1B Developer Improvement Account or the Phase #1B Developer Improvement Account or the Phase #1B Developer Improvement Account, as applicable.
- (i) Upon a determination by the District Representative that all costs of issuance of the Bonds have been paid, any amounts remaining in the Costs of Issuance Account shall be transferred to the Phase #1A Improvements Account or the Phase #1B Improvements Account of

the Project Fund, as applicable, and used to pay Costs or to the Principal and Interest Account of the Bond Fund and used to pay interest on the Bonds, as directed by the District in a District Order filed with the Trustee, and the Costs of Issuance Account shall be closed.

Section 6.6 Redemption Fund.

The Trustee shall cause to be deposited to the Redemption Fund from the Bond Pledged Revenue Account of the Pledged Revenue Fund an amount sufficient to redeem Bonds as provided in Sections 4.3 and 4.4 on the dates specified for redemption as provided in Sections 4.3 and 4.4. Amounts on deposit in the Redemption Fund shall be used and withdrawn by the Trustee to redeem Bonds as provided in Article IV.

Section 6.7 Reserve Fund.

- (a) The District agrees with the Owners of the Bonds, to accumulate, and when accumulated, maintain in the Reserve Fund an amount equal to not less than the Reserve Fund Requirement. All amounts deposited in the Reserve Fund shall be used and withdrawn by the Trustee for the purpose of making transfers to the Principal and Interest Account of the Bond Fund as provided in this Indenture.
- (b) Whenever a transfer is made from the Reserve Fund to the Bond Fund due to a deficiency in the Bond Fund as provided in subsection (e) of this Section 6.7, the Trustee shall provide written notice thereof to the District, specifying the amount withdrawn and the source of said funds.
- (c) Whenever Bonds are to be redeemed with Contract Revenues derived from Prepayments pursuant to Section 4.4, a proportionate amount in the Reserve Fund, as directed by the District Representative, shall be transferred on the Business Day prior to the redemption date by the Trustee to the Redemption Fund to be applied to the redemption of Bonds. The amount so transferred from the Reserve Fund shall be equal to a percentage of the amount of the Bonds redeemed with such percentage equal to the lesser of: (i) the amount required to be in the Reserve Fund, as a percentage of the Outstanding Bonds prior to the redemption, and (ii) the amount actually in the Reserve Fund, as a percentage of the Outstanding Bonds prior to the redemption.
- (d) Whenever, on any Interest Payment Date, or on any other date at the written request of a District Representative, the amount in the Reserve Fund exceeds the Reserve Fund Requirement, the Trustee shall provide written notice to the District Representative of the amount of the excess. Such excess shall be transferred to the Principal and Interest Account to be used for the payment of interest on the Bonds on the next Interest Payment Date in accordance with Section 6.4 hereof, unless within thirty (30) days of such notice to the District Representative, the Trustee receives a District Order instructing the Trustee to apply such excess: (i) to pay amounts due under Section 6.8 hereof or (ii) to the Phase #1A Improvements Account or the Phase #1B Improvements Account of the Project Fund, as applicable, if such application and the expenditure of funds is expected to occur within three years of the date of this Indenture if the excess is proceeds of the Bonds.

- (e) Whenever, on any principal payment date or Interest Payment Date, the amount on deposit in the Bond Fund is insufficient to pay the debt service on the Bonds due on such date, the Trustee shall transfer from the Reserve Fund to the Bond Fund the amounts necessary to cure such deficiency.
- (f) At final maturity of the Bonds, the amount on deposit in the Reserve Fund shall be transferred to the Redemption Fund and applied to the payment of the Bonds.
- (g) If, after a Reserve Fund withdrawal, the amount on deposit in the Reserve Fund is less than the Reserve Fund Requirement, the Trustee shall transfer from the Pledged Revenue Fund to the Reserve Fund the amount of such deficiency, in accordance with Section 6.3.
- (h) If the amount held in the Reserve Fund together with the amount held in the Bond Fund and Redemption Fund is sufficient to pay the principal amount and redemption premium, if any, of all Outstanding Bonds on the next Interest Payment Date, together with the unpaid interest accrued on such Bonds as of such Interest Payment Date, the money shall be transferred to the Redemption Fund and thereafter used to redeem all Bonds as of such Interest Payment Date.

Section 6.8 Rebate Fund; Rebate Amount.

- (a) The "Rebate Fund" is to be held by the Trustee in accordance with the terms and provisions of this Indenture. Amounts on deposit in the Rebate Fund shall be used solely for the purpose of paying amounts due the United States Government in accordance with the Code.
- (b) In order to assure that the Rebate Amount is paid to the United States rather than to a third party, investments of funds on deposit in the Rebate Fund shall be made in accordance with the Code and the Tax Certificate.
- (c) The Trustee conclusively shall be deemed to have complied with the provisions of this Section and Section 7.4(h) and shall not be liable or responsible if it follows the instructions of the District and shall not be required to take any action under this Section and Section 7.4(h) in the absence of written instructions from the District.
- (d) If on any Computation Date (hereinafter defined), the amount on deposit in the Rebate Fund exceeds the Rebate Amount, the District may direct the Trustee, pursuant to a District Order, to transfer the amount in excess of the Rebate Amount to the Bond Fund.

Section 6.9 Administrative Fund.

- (a) The District shall deposit or cause to be deposited to the Administrative Fund the portion of the Contract Revenues allocated each year to pay Administrative Expenses.
- (b) Money in the Administrative Fund shall be held by the Trustee separate and apart from the other Funds created and administered hereunder and used as directed by a District Order solely for the purpose of paying Administrative Expenses.

(c) The District may draw money from the Administrative Fund to pay Administrative Expenses incurred by the District (including the costs of issuing the Bonds) and Administrative Expenses incurred by the City, in either case, by delivery to the Trustee of a District Order or other written disbursement request. The Trustee shall deposit into the Administrative Fund all amounts required to be transferred to such Administrative Fund from the Pledged Revenue Fund pursuant to Section 6.3 hereof. Such amounts shall be applied by the District to pay Administrative Expenses as they become due.

Fees or charges incurred by the District payable to the Trustee in satisfaction of the District's liability to the Trustee for the services described herein shall be paid from the Administrative Fund. Other Administrative Expenses shall be paid from the Administrative Fund upon receipt by the Trustee of a District Order or other written disbursement request.

Section 6.10 Investment of Funds.

- Money in any Fund established pursuant to this Indenture shall be invested by the Trustee as directed by the District pursuant to a District Order filed with the Trustee at least two (2) days in advance of the making of such investment in time deposits or certificates of deposit secured in the manner required by law for public funds, or be invested in Investment Securities; provided that all such deposits and investments shall be made in such manner (which may include repurchase agreements for such investment with any primary dealer of such agreements) that the money required to be expended from any Fund will be available at the proper time or times. Such investments shall be valued each year in terms of current market value as of September 30. In the absence of a District Order filed with the Trustee, the Trustee shall have no responsibility to invest or reinvest money in any Fund established pursuant to this Indenture. For purposes of maximizing investment returns, to the extent permitted by law, money in such Funds may be invested in common investments of the kind described above, or in a common pool of such investments which shall be kept and held at an official depository bank, which shall not be deemed to be or constitute a commingling of such money or funds provided that safekeeping receipts or certificates of participation clearly evidencing the investment or investment pool in which such money is invested and the share thereof purchased with such money or owned by such Fund are held by or on behalf of each such Fund. If necessary, such investments shall be promptly sold to prevent any default.
- (b) Obligations purchased as an investment of money in any Fund shall be deemed to be part of such Fund or Account, subject, however, to the requirements of this Indenture for transfer of interest earnings and profits resulting from investment of amounts in Funds and Accounts. Whenever in this Indenture any money is required to be transferred by the District to the Trustee, such transfer may be accomplished by transferring a like amount of Investment Securities.
- (c) The Trustee and its affiliates may act as sponsor, advisor, depository, principal or agent in the acquisition or disposition of any investment. The Trustee shall not incur any liability for losses arising from any investments made pursuant to this Section. The Trustee shall not be required to determine the suitability or legality of any investments.

- (d) Investments in any and all Funds and Accounts may be commingled in a separate fund or funds for purposes of making, holding and disposing of investments, notwithstanding provisions herein for transfer to or holding in or to the credit of particular Funds or Accounts of amounts received or held by the Trustee hereunder, provided that the Trustee shall at all times account for such investments strictly in accordance with the Funds and Accounts to which they are credited and otherwise as provided in this Indenture.
- (e) The Trustee will furnish the District monthly cash transaction statements which include detail for all investment transactions made by the Trustee hereunder; and, unless the Trustee receives a written request, the Trustee is not required to provide brokerage confirmations so long as the Trustee is providing such monthly cash transaction statements.

Section 6.11 Security of Funds.

All Funds heretofore created or reaffirmed, to the extent not invested as herein permitted, shall be secured in the manner and to the fullest extent required by law for the security of public funds, and such Funds shall be used only for the purposes and in the manner permitted or required by this Indenture.

ARTICLE VII COVENANTS

Section 7.1 Collection and Enforcement of Contract Payments.

For so long as any Bonds are Outstanding, the District covenants, agrees and warrants that it will take and pursue all actions permissible under Applicable Laws and the Interlocal Agreement to cause the Contract Payments to be paid and the liens thereon enforced continuously, in the manner and to the maximum extent permitted by Applicable Laws and the Interlocal Agreement, and to cause no reduction, abatement or exemption in the Contract Payments.

Section 7.2 <u>Against Encumbrances</u>.

- (a) The District shall not create and, to the extent Pledged Revenues are received, shall not suffer to remain, any lien, encumbrance or charge upon the Pledged Revenues, other than that specified in Section 9.6 of this Indenture, or upon any other property pledged under this Indenture, except the pledge created for the security of the Bonds, and other than a lien or pledge subordinate to the lien and pledge of such property related to the Bonds.
- (b) So long as Bonds are Outstanding hereunder, the District shall not issue any bonds, notes or other evidences of indebtedness other than the Bonds secured by any pledge of or other lien or charge on the Pledged Revenues or other property pledged under this Indenture, other than a lien or pledge subordinate to the lien and pledge of such property related to the Bonds.

Section 7.3 <u>Records; Accounting Reports.</u>

The District hereby covenants and agrees that so long as any of the Bonds are Outstanding or any interest thereon remains outstanding and unpaid, it will keep and maintain a proper and complete system of records and accounts pertaining to the Contract Revenues. The Trustee and holder or holders of any Bonds or any duly authorized agent or agents of such holders shall have the right at all reasonable times to inspect all such records, accounts, and data relating thereto, upon written request to the District by the Trustee or duly authorized representative, as applicable. The District shall provide the Trustee or duly authorized representative, as applicable, an opportunity to inspect such books and records relating to the Bonds during the District's regular business hours and on a mutually agreeable date not later than thirty days after the District receives such request.

Section 7.4 <u>Covenants to Maintain Tax-Exempt Status.</u>

(a) <u>Definitions</u>. When used in this Section, the following terms shall have the following meanings:

"Computation Date" has the meaning set forth in Section 1.148-1(b) of the Regulations.

"Gross Proceeds" means any proceeds as defined in Section 1.148-1 (b) of the Regulations, and any replacement proceeds as defined in Section 1.148-1 (c) of the Regulations, of the Bonds.

"Investment" has the meaning set forth in Section 1.148-1 (b) of the Regulations.

"Nonpurpose Investment" means any investment property, as defined in section 148(b) of the Code, in which Gross Proceeds of the Bonds are invested and which is not acquired to carry out the governmental purposes of the Bonds.

"Regulations" means any proposed, temporary or final Income Tax Regulations issued pursuant to sections 103 and 141 through 150 of the Code, and 103 of the Internal Revenue Code of 1954, which are applicable to the Bonds. Any reference to any specific Regulation shall also mean, as appropriate, any proposed, temporary or final Income Tax Regulation designed to supplement, amend or replace the specific Regulation referenced.

"Yield" of (1) any Investment has the meaning set forth in Section 1.148-5 of the Regulations; and (2) the Bonds has the meaning set forth in Section 1.148-4 of the Regulations.

(b) Not to Cause Interest to Become Taxable. The District shall not use, permit the use of, or omit to use Gross Proceeds or any other amounts (or any property the acquisition, construction or improvement of which is to be financed directly or indirectly with Gross Proceeds) in a manner which if made or omitted, respectively, would cause the interest on any Bond to become includable in the gross income, as defined in section 61 of the Code, of the owner thereof for federal income tax purposes. Without limiting the generality of the foregoing, unless and until the District receives a written opinion of counsel nationally recognized in the

field of municipal bond law to the effect that failure to comply with such covenant will not adversely affect the exemption from federal income tax of the interest on any Bond, the District shall comply with each of the specific covenants in this Section.

- (c) <u>No Private Use or Private Payments</u>. Except as permitted by section 141 of the Code and the Regulations and rulings thereunder, the District shall at all times prior to the last Stated Maturity of Bonds:
 - (i) Not use or permit the use of such Gross Proceeds (including all contractual arrangements with terms different than those applicable to the general public) or any property acquired, constructed or improved with such Gross Proceeds in any activity carried on by any person or entity (including the United States or any agency, department and instrumentality thereof) other than a state or local government, unless such use is solely as a member of the general public; and
 - (ii) not directly or indirectly impose or accept any charge or other payment by any person or entity who is treated as using Gross Proceeds of the Bonds or any property the acquisition, construction or improvement of which is to be financed or refinanced directly or indirectly with such Gross Proceeds, other than taxes of general application within the District or interest earned on investments acquired with such Gross Proceeds pending application for their intended purposes.

(d) No Private Loan.

- (i) Except to the extent permitted by section 141 of the Code and the Regulations and rulings thereunder, the District shall not use Gross Proceeds of the Bonds to make or finance loans to any person or entity other than a state or local government. For purposes of the foregoing covenant, such Gross Proceeds are considered to be "loaned" to a person or entity if: (1) property acquired, constructed or improved with such Gross Proceeds is sold or leased to such person or entity in a transaction which creates a debt for federal income tax purposes; (2) capacity in or service from such property is committed to such person or entity under a take-or-pay, output or similar contract or arrangement; or (3) indirect benefits, or burdens and benefits of ownership, of such Gross Proceeds or any property acquired, constructed or improved with such Gross Proceeds are otherwise transferred in a transaction which is the economic equivalent of a loan.
- (ii) In reliance on a certification made by the City, the District covenants and agrees that the levied Assessments will meet the requirements of the "tax assessment loan exception" within the meaning of Section 1.141-5(d) of the Regulations on the date the Bonds are delivered and will ensure that the Bonds continue to meet such requirements for so long as the Bonds are Outstanding hereunder.
- (e) <u>Not to Invest at Higher Yield</u>. Except to the extent permitted by section 148 of the Code and the Regulations and rulings thereunder, the District shall not at any time prior to the final Stated Maturity of the Bonds directly or indirectly invest Gross Proceeds in any Investment (or use Gross Proceeds to replace money so invested) if, as a result of such investment, the Yield

from the Closing Date of all Investments acquired with Gross Proceeds (or with money replaced thereby), whether then held or previously disposed of, exceeds the Yield of the Bonds.

- (f) Not Federally Guaranteed. Except to the extent permitted by section 149(b) of the Code and the Regulations and rulings thereunder, the District shall not take or omit to take any action which would cause the Bonds to be federally guaranteed within the meaning of section 149(b) of the Code and the Regulations and rulings thereunder.
- (g) <u>Information Report</u>. The District shall timely file the information required by section 149(e) of the Code with the Secretary of the Treasury on Form 8038-G or such other form and in such place as the Secretary of the Treasury may prescribe.
- (h) <u>Rebate of Arbitrage Profits</u>. Except to the extent otherwise provided in section 148(f) of the Code and the Regulations and rulings thereunder:
 - (i) The District shall account for all Gross Proceeds (including all receipts, expenditures and investments thereof) on its books of account separately and apart from all other funds (and receipts, expenditures and investments thereof) and shall retain all records of accounting for at least six years after the day on which the last Outstanding Bond is discharged. However, to the extent permitted by law, the District may commingle Gross Proceeds of the Bonds with other money of the District, provided that the District separately accounts for each receipt and expenditure of Gross Proceeds and the obligations acquired therewith.
 - (ii) Not less frequently than each Computation Date, the District shall calculate the Rebate Amount in accordance with rules set forth in section 148(f) of the Code and the Regulations and rulings thereunder. The District shall maintain such calculations with its official transcript of proceedings relating to the issuance of the Bonds until six years after the final Computation Date.
 - As additional consideration for the purchase of the Bonds by the Purchasers and the loan of the money represented thereby and in order to induce such purchase by measures designed to ensure the excludability of the interest thereon from the gross income of the owners thereof for federal income tax purposes, the District shall, pursuant to a District Order, direct the Trustee to transfer to the Rebate Fund from the funds or subaccounts designated in such District Order and direct the Trustee to pay to the United States from the Rebate Fund the amount that when added to the future value of previous rebate payments made for the Bonds equals (i) in the case of a Final Computation Date as defined in Section 1.148-3(e)(2) of the Regulations, one hundred percent (100%) of the Rebate Amount on such date; and (ii) in the case of any other Computation Date, ninety percent (90%) of the Rebate Amount on such date. In all cases, the rebate payments shall be made at the times, in the installments, to the place and in the manner as is or may be required by section 148(f) of the Code and the Regulations and rulings thereunder, and shall be accompanied by Form 8038-T or such other forms and information as is or may be required by section 148(f) of the Code and the Regulations and rulings thereunder.

- (iv) The District shall exercise reasonable diligence to assure that no errors are made in the calculations and payments required by paragraphs (ii) and (iii), and if an error is made, to discover and promptly correct such error within a reasonable amount of time thereafter (and in all events within one hundred eighty (180) days after discovery of the error), including payment to the United States of any additional Rebate Amount owed to it, interest thereon, and any penalty imposed under Section 1.148-3(h) of the Regulations.
- (i) Not to Divert Arbitrage Profits. Except to the extent permitted by section 148 of the Code and the Regulations and rulings thereunder, the District shall not, at any time prior to the earlier of the Stated Maturity or final payment of the Bonds, enter into any transaction that reduces the amount required to be paid to the United States pursuant to Subsection (h) of this Section because such transaction results in a smaller profit or a larger loss than would have resulted if the transaction had been at arm's-length and had the Yield of the Bonds not been relevant to either party.
- (j) <u>Elections</u>. The District hereby directs and authorizes the President and Vice President of the Board of Directors, or the Administrator, individually or jointly, to make elections permitted or required pursuant to the provisions of the Code or the Regulations, as they deem necessary or appropriate in connection with the Bonds, in the Tax Certificate or similar or other appropriate certificate, form or document.

ARTICLE VIII LIABILITY OF DISTRICT

The District shall not incur any responsibility in respect of the Bonds or this Indenture other than in connection with the duties or obligations explicitly herein or in the Bonds assigned to or imposed upon it. The District shall not be liable in connection with the performance of its duties hereunder, except for its own willful default or act of bad faith. The District shall not be bound to ascertain or inquire as to the performance or observance of any of the terms, conditions, covenants or agreements of the Trustee herein or of any of the documents executed by the Trustee in connection with the Bonds, or as to the existence of a default or event of default thereunder.

In the absence of bad faith, the District may conclusively rely, as to the truth of the statements and the correctness of the opinions expressed therein, upon certificates or opinions furnished to the District and conforming to the requirements of this Indenture. The District shall not be liable for any error of judgment made in good faith unless it shall be proved that it was negligent in ascertaining the pertinent facts.

Neither the Owners nor any other Person shall have any claim against the District or any of its officers, officials, agents, or employees for damages suffered as a result of the District's failure to perform in any respect any covenant, undertaking, or obligation under any Bond Documents or as a result of the incorrectness of any representation in, or omission from, any of the Bond Documents, except to the extent that any such claim relates to an obligation, undertaking, representation, or covenant of the District, in accordance with the Bond Documents and the Act. Any such claim shall be payable only from Pledged Revenues or the Administrative

Expenses. Nothing contained in any of the Bond Documents shall be construed to preclude any action or proceeding in any court or before any governmental body, agency, or instrumentality against the District or any of its officers, officials, agents, or employees to enforce the provisions of any of the Bond Documents or to enforce all rights of the Owners of the Bonds by mandamus or other proceeding at law or in equity.

The District may rely on and shall be protected in acting or refraining from acting upon any notice, resolution, request, consent, order, certificate, report, warrant, bond, or other paper or document believed by it to be genuine and to have been signed or presented by the proper party or proper parties. The District may consult with counsel with regard to legal questions, and the opinion of such counsel shall be full and complete authorization and protection in respect of any action taken or suffered by it hereunder in good faith and in accordance therewith.

Whenever in the administration of its duties under this Indenture, the District shall deem it necessary or desirable that a matter be proved or established prior to taking or suffering any action hereunder, such matter (unless other evidence in respect thereof be herein specifically prescribed) may, in the absence of willful misconduct on the part of the District, be deemed to be conclusively proved and established by a certificate of the Trustee, an Independent Financial Consultant, an independent inspector or Administrator or other person designated by the Board of Directors to so act on behalf of the District, and such certificate shall be full warrant to the District for any action taken or suffered under the provisions of this Indenture upon the faith thereof, but in its discretion the District may, in lieu thereof, accept other evidence of such matter or may require such additional evidence as to it may seem reasonable.

In order to perform its duties and obligations hereunder, the District may employ such persons or entities as it deems necessary or advisable. The District shall not be liable for any of the acts or omissions of such persons or entities employed by it in good faith hereunder, and shall be entitled to rely, and shall be fully protected in doing so, upon the opinions, calculations, determinations, and directions of such persons or entities.

ARTICLE IX THE TRUSTEE

Section 9.1 Trustee as Registrar and Paying Agent

The Trustee accepts and agrees to execute the respective trusts imposed by this Indenture but only upon the terms set forth in this Article IX. The Trustee is hereby designated and agrees to act as Registrar and Paying Agent for and in respect to the Bonds.

Section 9.2 <u>Trustee Entitled to Indemnity</u>

The Trustee shall be under no obligation to institute any suit, or to undertake any proceeding under this Indenture, or to enter any appearance or in any way defend in any suit in which it may be made defendant, or to take any steps in the execution of the trusts hereby created or in the enforcement of any rights and powers hereunder, until it shall be indemnified, to the extent permitted by law, to its satisfaction against any and all costs and expenses, outlays, and counsel fees and other reasonable disbursements, and against all liability except as a consequence of its own negligence or willful misconduct; provided however in no event shall the

Trustee request or require indemnification as a condition for making any deposits, payments, or transfers when required hereunder or to deliver any notice when required hereunder. Nevertheless, the Trustee may begin suit, or appear in and defend suit, or do anything else in its judgment proper to be done by it as the Trustee, without indemnity, and in such case the Trustee may make transfers from the Pledged Revenue Fund to pay all costs and expenses, outlays, and counsel fees and other reasonable disbursements properly incurred in connection therewith and shall be entitled to a preference therefor over any Bonds Outstanding hereunder.

Section 9.3 <u>Responsibilities of the Trustee</u>.

- (a) The recitals contained in this Indenture and in the Bonds shall be taken as the statements of the District and the Trustee assumes no responsibility for the correctness of the same. The Trustee makes no representations as to the validity or sufficiency of this Indenture or the Bonds or with respect to the security afforded by this Indenture, and the Trustee shall incur no liability with respect thereto. Except as otherwise expressly provided in this Indenture, the Trustee shall have no responsibility or duty with respect to: (i) the issuance of Bonds for value; (ii) the application of the proceeds thereof, except to the extent that such proceeds are received by it in its capacity as Trustee; (iii) the application of any money paid to the District or others in accordance with this Indenture, except as to the application of any money paid to it in its capacity as Trustee; or (iv) any calculation of arbitrage or rebate under the Code.
- (b) The Trustee, prior to the occurrence of an Event of Default (hereinafter defined) with respect to the Bonds and after the curing or waiving of all Events of Default which may have occurred, undertakes to perform such duties and only such duties as are specifically set forth in this Indenture and no implied covenants or obligations shall be read into this Indenture against the Trustee (it being agreed that the permissive right of the Trustee to do things enumerated in this Indenture shall not be construed as a duty). If an Event of Default has occurred and is continuing, the Trustee shall exercise the rights and powers vested in it by this Indenture and use the same degree of care and skill in their exercise as a prudent person would exercise or use under the circumstances in the conduct of such person's own affairs.
- (c) The Trustee may not be relieved from liability for its own negligent action, its own negligent failure to act or its own willful misconduct, except that:
 - (i) this paragraph does not limit the effect of the previous paragraph of this Section;
 - (ii) the Trustee shall not be liable for any action taken, or error of judgment made in good faith by any one of its responsible officers, employees or agents unless it is proved that the Trustee was negligent in ascertaining the pertinent facts;
 - (iii) the Trustee shall not be liable with respect to any action it takes or omits to take in good faith in accordance with a direction received by it pursuant to this Indenture or in accordance with the exercising of any trust or power conferred upon it pursuant to this Indenture; and
 - (iv) no provision of this Indenture shall require the Trustee to expend or risk its own funds or otherwise incur any financial liability in the performance of any of its duties hereunder, or in the exercise of any of its rights of powers if it shall have grounds for

believing that repayment of such funds or adequate indemnity against such risk or liability is not assured to it.

- (d) The Trustee shall not be liable for any action taken or omitted by it in the performance of its duties under this Indenture, except for such losses, damages or expenses which have been finally adjudicated by a court of competent jurisdiction to have directly resulted from the Trustee's its own negligence or willful misconduct. In no event shall the Trustee be liable for incidental, indirect, punitive, special or consequential loss or damages whatsoever (including, but not limited to, loss of profit) in connection with or arising from this Indenture, irrespective of whether the Trustee has been advised of the likelihood of such loss or damage and regardless of the form of action.
- (e) The Trustee may execute any of the trusts or powers hereunder or perform any duties hereunder either directly or by or through agents or attorneys and the Trustee shall not be responsible for any acts or omissions of any such attorney or agent appointed with due care.
- (f) The Trustee shall not be required to take notice, and shall not be deemed to have notice, of any default or Event of Default unless the Trustee shall be notified specifically of the default or Event of Default in a written instrument or document delivered to it by the District. In the absence of delivery of a notice satisfying those requirements, the Trustee may assume conclusively that there is no Event of Default.
- (g) Neither the Trustee nor any of its directors, officers, employees, agents or affiliates shall be responsible for nor have any duty to monitor the performance or any action of the District, or any of its directors, members, officers, agents, affiliates or employee, nor shall it have any liability in connection with the malfeasance or nonfeasance by such party. The Trustee may assume performance by all Persons of their respective obligations. The Trustee shall have no enforcement or notification obligations relating to breaches of representations or warranties of any other Person.
- (h) In the event that any assets held hereunder shall be attached, garnished or levied upon by any court order, or the delivery thereof shall be stayed or enjoined by an order of a court, or any order, judgment or decree shall be made or entered by any court order affecting such assets, the Trustee is hereby expressly authorized, in its sole discretion, to respond as it deems appropriate or to comply with all writs, orders or decrees so entered or issued, or which it is advised by legal counsel of its own choosing is binding upon it, whether with or without jurisdiction. In the event that the Trustee obeys or complies with any such writ, order or decree it shall not be liable to any of the parties or to any other person, firm or corporation, should, by reason of such compliance notwithstanding, such writ, order or decree be subsequently reversed, modified, annulled, set aside or vacated.
- (i) The Trustee shall not be responsible or liable for any failure or delay in the performance of its obligations under this Indenture arising out of or caused, directly or indirectly, by circumstances beyond its control, including without limitation, any act or provision of any present or future law or regulation or governmental authority; acts of God; earthquakes; fires; floods; wars; terrorism; civil or military disturbances; sabotage; epidemics; riots; interruptions, loss or malfunctions of utilities, computer (hardware or software) or communications service;

accidents; labor disputes; acts of civil or military authority or governmental actions; or the unavailability of the Federal Reserve Bank wire or telex or other wire or communication facility.

Every provision of this Indenture that in any way relates to the Trustee is subject to this Section. The Trustee shall not be liable for interest on any money received by it except as the Trustee may agree in writing with the District.

Section 9.4 <u>Property Held in Trust.</u>

All money and securities held by the Trustee at any time pursuant to the terms of this Indenture shall be held by the Trustee in trust for the purposes and under the terms and conditions of this Indenture.

Section 9.5 <u>Trustee Protected in Relying on Certain Documents.</u>

The Trustee may request, conclusively rely on and shall be protected in acting upon any order, notice, request, consent, waiver, certificate, statement, affidavit, requisition, bond, e-mail, electronic transmission, or other document provided to the Trustee in accordance with the terms of this Indenture that it shall in good faith reasonably believe to be genuine and to have been adopted or signed by the proper board or Person or to have been prepared and furnished pursuant to any of the provisions of this Indenture, or upon the written opinion of any counsel, architect, engineer, insurance consultant, management consultant, or accountant believed by the Trustee to be qualified in relation to the subject matter, and the Trustee shall be under no duty to make any investigation or inquiry into any statements contained or matters referred to in any such instrument. The Trustee may consult with counsel, who may or may not be Bond Counsel, and the opinion of such counsel shall be full and complete authorization and protection in respect of any action taken or suffered by it in good faith and in accordance therewith.

Whenever the Trustee shall deem it necessary or desirable that a matter be proved or established prior to taking or suffering any action under this Indenture, such matter may be deemed to be conclusively proved and established by a District Certificate, unless other evidence in respect thereof be hereby specifically prescribed. Such District Certificate shall be full warrant for any action taken or suffered in good faith under the provisions hereof, but in its discretion the Trustee may in lieu thereof accept other evidence of such fact or matter or may require such further or additional evidence as it may deem reasonable. Except as otherwise expressly provided herein, any request, order, notice, or other direction required or permitted to be furnished pursuant to any provision hereof by the District to the Trustee shall be sufficiently executed if executed in the name of the District by the District Representative.

The Trustee shall not be under any obligation to see to the recording or filing of this Indenture, or otherwise to the giving to any Person of notice of the provisions hereof except as expressly required in Section 9.13 herein.

Section 9.6 Compensation.

Unless otherwise provided by contract with the Trustee, the Trustee shall transfer from the Administrative Fund, from time to time, reasonable compensation for all services rendered by it hereunder, including its services as Paying Agent/Registrar, together with all its reasonable

expenses, charges, and other disbursements and those of its counsel, agents and employees, incurred in and about the administration and execution of the trusts hereby created and the exercise of its powers and the performance of its duties hereunder, subject to any limit on the amount of such compensation or recovery of expenses or other charges as shall be prescribed by specific agreement, and the Trustee shall have a lien therefor on any and all funds at any time held by it hereunder prior to any Bonds Outstanding: provided, however, notwithstanding anything herein to the contrary, the aggregate value of fees paid to the Trustee under this Indenture shall not exceed the dollar limitation set forth in Section 2274.002(a)(2) of the Texas Government Code.. None of the provisions contained in this Indenture shall require the Trustee to expend or risk its own funds or otherwise incur financial liability in the performance of any of its duties or in the exercise of any of its rights or powers, if in the judgment of the Trustee there are reasonable grounds for believing that the repayment of such funds or liability is not reasonably assured to it. If the District shall fail to make any payment required by this Section, the Trustee may make such payment from any money in its possession under the provisions of this Indenture (with the exception of the Rebate Fund) and shall be entitled to a preference therefor over any Bonds Outstanding hereunder.

Section 9.7 Permitted Acts.

The Trustee and its directors, officers, employees, or agents may become the owner of or may in good faith buy, sell, own, hold and deal in Bonds and may join in any action that any Owner of Bonds may be entitled to take as fully and with the same rights as if it were not the Trustee. The Trustee may act as depository, and permit any of its officers or directors to act as a member of, or in any other capacity with respect to, the District or any committee formed to protect the rights of holders of Bonds or to effect or aid in any reorganization growing out of the enforcement of the Bonds or this Indenture, whether or not such committee shall represent the holders of a majority of the Bonds.

Section 9.8 Resignation of Trustee.

The Trustee may at any time resign and be discharged of its duties and obligations hereunder by giving not fewer than 60 days of notice, specifying the date when such resignation shall take effect, to the District and each Owner of any Outstanding Bond. Such resignation shall take effect upon the appointment of a successor as provided in Section 9.10 and the acceptance of such appointment by such successor. In the event that a successor Trustee has not been approved within ninety (90) days of such notice, the Trustee has the right to seek appointment of a successor Trustee from a court of competent jurisdiction and shall be reimbursed for its costs and expenses (including reasonable attorneys' fees).

Section 9.9 Removal of Trustee.

The Trustee may be removed at any time on 30 days' advance written notice to the Trustee by (i) the Owners of at least a majority of the aggregate Outstanding principal of the Bonds by an instrument or concurrent instruments in writing signed and acknowledged by such Owners or by their attorneys-in-fact, duly authorized and delivered to the District, or (ii) so long as the District is not in default under this Indenture, the District. Copies of each such instrument shall be delivered by the District to the Trustee and any successor thereof. The Trustee may also

be removed at any time for any breach of trust or for acting or proceeding in violation of, or for failing to act or proceed in accordance with, any provision of this Indenture with respect to the duties and obligations of the Trustee by any court of competent jurisdiction upon the application of the District or the Owners of not less than 10% of the aggregate Outstanding principal of the Bonds.

Section 9.10 Successor Trustee.

If the Trustee shall resign, be removed, be dissolved, or become incapable of acting, or shall be adjudged a bankrupt or insolvent, or if a receiver, liquidator, or conservator of the Trustee or of its property shall be appointed, or if any public officer shall take charge or control of the Trustee or of its property or affairs, the position of the Trustee hereunder shall thereupon become vacant.

If the position of Trustee shall become vacant for any of the foregoing reasons or for any other reason, a successor Trustee may be appointed within one year after any such vacancy shall have occurred by the Owners of at least twenty-five percent (25%) of the aggregate Outstanding principal of the Bonds by an instrument or concurrent instruments in writing signed and acknowledged by such Owners or their attorneys-in-fact, duly authorized and delivered to such successor Trustee, with notification thereof being given to the predecessor Trustee and the District.

Until such successor Trustee shall have been appointed by the Owners of the Bonds, the District shall forthwith appoint a Trustee to act hereunder. Copies of any instrument of the District providing for any such appointment shall be delivered by the District to the Trustee so appointed. The District shall mail notice of any such appointment to each Owner of any Outstanding Bonds within thirty (30) days after such appointment. Any appointment of a successor Trustee made by the District immediately and without further act shall be superseded and revoked by an appointment subsequently made by the Owners of Bonds.

If in a proper case no appointment of a successor Trustee shall be made within 45 days after the giving by any Trustee of any notice of resignation in accordance with Section 9.8 herein or after the occurrence of any other event requiring or authorizing such appointment, the Trustee or any Owner of Bonds may apply to any court of competent jurisdiction for the appointment of such a successor, and the court may thereupon, after such notice, if any, as the court may deem proper, appoint such successor and the District shall be responsible for the costs of such appointment process.

Any successor Trustee appointed under the provisions of this Section shall be a commercial bank or trust company or national banking association (i) having a capital and surplus and undivided profits aggregating at least \$50,000,000, if there be such a commercial bank or trust company or national banking association willing and able to accept the appointment on reasonable and customary terms, and (ii) authorized by law to perform all the duties of the Trustee required by this Indenture.

Each successor Trustee shall mail, in accordance with the provisions of the Bonds, notice of its appointment to the Trustee, to any rating agency which, at the time of such appointment, is providing a rating on the Bonds and each of the Owners of the Bonds.

The Trustee shall not be responsible or liable for the acts or omissions of any successor trustee, nor shall it be responsible or liable for any costs of appointment or transition of such successor trustee.

Section 9.11 Transfer of Rights and Property to Successor Trustee.

Any successor Trustee appointed under the provisions of Section 9.10 shall execute, acknowledge, and deliver to its predecessor and the District an instrument in writing accepting such appointment, and thereupon such successor, without any further act, deed, or conveyance, shall become fully vested with all money, estates, properties, rights, immunities, powers, duties, obligations, and trusts of its predecessor hereunder, with like effect as if originally appointed as Trustee. However, the Trustee then ceasing to act shall nevertheless, on request of the District or of such successor, execute, acknowledge, and deliver such instruments of conveyance and further assurance and do such other things as may reasonably be required for more fully and certainly vesting and confirming in such successor all the rights, immunities, powers, and trusts of such Trustee and all the right, title, and interest of such Trustee in and to the Trust Estate, and shall pay over, assign, and deliver to such successor any money or other properties subject to the trusts and conditions herein set forth. Should any deed, conveyance, or instrument in writing from the District be required by such successor for more fully and certainly vesting in and confirming to it any such money, estates, properties, rights, powers, duties, or obligations, any and all such deeds, conveyances, and instruments in writing, on request and so far as may be authorized by law, shall be executed, acknowledged, and delivered by the District.

Section 9.12 Merger, Conversion or Consolidation of Trustee.

Any corporation or association into which the Trustee may be converted or merged or with which it may be consolidated or any corporation or association resulting from any merger, conversion or consolidation to which it shall be a party or any corporation or association to which the Trustee may sell or transfer all or substantially all of its corporate trust business shall be the successor to such Trustee hereunder and will have and succeed to the rights, powers, duties, immunities and privileges as its predecessor, without any further act, deed or conveyance, provided that such corporation or association shall be a commercial bank or trust company or national banking association qualified to be a successor to such Trustee under the provisions of Section 9.10, or a trust company that is a wholly-owned subsidiary of any of the foregoing.

Section 9.13 <u>Trustee To File Continuation Statements</u>.

If necessary, and after receipt of copies of the originally filed financing statements, if any, the Trustee may file or cause to be filed, such continuation statements as may be required by the Texas Uniform Commercial Code, as from time to time in effect (the "UCC"), in order to continue perfection of the security interest of the Trustee in such items of tangible or intangible

personal property and any fixtures as may have been granted to the Trustee pursuant to this Indenture in the time, place and manner required by the UCC.

Section 9.14 <u>Trustee Representations</u>.

- (a) <u>Certificate of Interested Parties Form 1295</u>. The Trustee represents and warrants that it is exempt from the requirements of Section 2252.908 of the Texas Government Code, as amended, pursuant to subsection (c)(4) thereof, and, accordingly, the Trustee is not required to file a Certificate of Interested Parties Form 1295 otherwise prescribed thereunder.
- (b) No Boycott of Israel; No Business With Sanctioned Countries. The Trustee hereby verifies that it and its parent company, wholly- or majority-owned subsidiaries, and other affiliates, if any, do not boycott Israel and, to the extent this Indenture is a contract for goods or services, will not boycott Israel during the term of this Indenture. The foregoing verification is made solely to comply with Section 2271.002, Texas Government Code, and to the extent such Section does not contravene applicable State or federal law. As used in the foregoing verification, 'boycott Israel' means refusing to deal with, terminating business activities with, or otherwise taking any action that is intended to penalize, inflict economic harm on, or limit commercial relations specifically with Israel, or with a person or entity doing business in Israel or in an Israeli-controlled territory, but does not include an action made for ordinary business purposes. The Trustee understands 'affiliate' to mean an entity that controls, is controlled by, or is under common control with the Trustee and exists to make a profit.

The Trustee represents that neither it nor any of its respective parent companies, wholly-or majority-owned subsidiaries, and other affiliates, if any, is a company identified on a list prepared and maintained by the Texas Comptroller of Public Accounts under Section 2252.153 or Section 2270.0201, Texas Government Code, and posted on any of the following pages of such officer's internet website:

```
https://comptroller.texas.gov/purchasing/docs/sudan-list.pdf, https://comptroller.texas.gov/purchasing/docs/iran-list.pdf, or https://comptroller.texas.gov/purchasing/docs/fto-list.pdf.
```

The foregoing representation is made solely to comply with Section 2252.152, Texas Government Code, and to the extent such Section does not contravene applicable Federal law and excludes the Trustee and any of its respective parent companies, wholly- or majority-owned subsidiaries, and other affiliates, if any, that the United States government has affirmatively declared to be excluded from its federal sanctions regime relating to Sudan or Iran or any federal sanctions regime relating to a foreign terrorist organization. The Trustee understands "affiliate" to mean any entity that controls, is controlled by, or is under common control with the Trustee and exists to make a profit.

Section 9.15 Construction of Indenture.

The Trustee may construe any of the provisions of this Indenture insofar as the same may appear to be ambiguous or inconsistent with any other provision hereof, and any construction of

any such provisions hereof by the Trustee in good faith shall be binding upon the Owners of the Bonds.

ARTICLE X MODIFICATION OR AMENDMENT OF THIS INDENTURE

Section 10.1 Amendments Permitted.

This Indenture and the rights and obligations of the District and of the Owners of the Bonds may be modified or amended at any time by a Supplemental Indenture, except as provided below, pursuant to the affirmative vote at a meeting of Owners of the Bonds, or with the written consent without a meeting, of the Owners of the Bonds of at least fifty one percent (51%) of the aggregate principal amount of the Bonds then Outstanding and District approval of such modification or amendment. No such modification or amendment shall (i) extend the maturity of any Bond or reduce the interest rate thereon, or otherwise alter or impair the obligation of the District to pay the principal of, and the interest and any premium on, any Bond, without the express consent of the Owner of such Bond, or (ii) permit the creation by the District of any pledge or lien upon the Pledged Revenues superior to or on a parity with the pledge and lien created for the benefit of the Bonds (except as otherwise permitted by Applicable Laws or this Indenture), or reduce the percentage of Bonds required for the amendment hereof. Any such amendment may not modify any of the rights, immunities, indemnities, or obligations of the Trustee without its written consent.

This Indenture and the rights and obligations of the District and of the Owners may also be modified or amended at any time by a Supplemental Indenture, without the consent of any Owners, only to the extent permitted by law and only for any one or more of the following purposes:

- (i) to add to the covenants and agreements of the District in this Indenture contained, other covenants and agreements thereafter to be observed, or to limit or surrender any right or power herein reserved to or conferred upon the District;
- (ii) to make modifications not adversely affecting any Outstanding Bonds in any material respect;
- (iii) to make such provisions for the purpose of curing any ambiguity, or of curing, correcting or supplementing any defective provision contained in this Indenture, or in regard to questions arising under this Indenture, as the District and the Trustee may deem necessary or desirable and not inconsistent with this Indenture, and that shall not adversely affect the rights of the Owners of the Bonds;
- (iv) to authorize a series of Refunding Bonds, and, in connection therewith, to specify and determine the matters and things referred to in the Indenture and also any other matters and things relative to such Refunding Bonds which are not in conflict with the Indenture as theretofore in effect, or to amend, modify, or rescind any such authorization, specification, or determination at any time prior to the first delivery of such Refunding Bonds; and

(v) to make such additions, deletions or modifications as may be necessary or desirable to assure exemption from federal income taxation of interest on the Bonds.

Before the District and the Trustee may enter into any amendment to this Indenture, there must be delivered to the Trustee and the District an opinion of Bond Counsel stating that such amendment (i) is authorized or permitted under this Indenture and the Applicable Laws, (ii) complies with their respective terms, (iii) will, upon execution and delivery thereof, be valid and binding on the District in accordance with its terms, and (iv) will not adversely affect the exclusion of interest on the Bonds from gross income for federal income tax purposes, to the extent such Bonds are issued on a tax-exempt basis.

Section 10.2 Owners' Meetings

The District may at any time call a meeting of the Owners of the Bonds. In such event the District is authorized to fix the time and place of said meeting and to provide for the giving of notice thereof, and to fix and adopt rules and regulations for the conduct of said meeting.

Section 10.3 Procedure for Amendment with Written Consent of Owners.

The District and the Trustee may at any time adopt a Supplemental Indenture amending the provisions of the Bonds or of this Indenture, to the extent that such amendment is permitted by Section 10.1 herein, to take effect when and as provided in this Section. A copy of such Supplemental Indenture, together with a request to Owners for their consent thereto, shall be mailed by first class mail, by the Trustee to each Owner of Bonds from whom consent is required under this Indenture, but failure to mail copies of such Supplemental Indenture and request shall not affect the validity of the Supplemental Indenture when assented to as in this Section provided.

Such Supplemental Indenture shall not become effective unless there shall be filed with the Trustee the written consents of the Owners as required by this Indenture and a notice shall have been mailed as hereinafter in this Section provided. Each such consent shall be effective only if accompanied by proof of ownership of the Bonds for which such consent is given, which proof shall be such as is permitted by Section 11.6 herein. Any such consent shall be binding upon the Owner of the Bonds giving such consent and on any subsequent Owner (whether or not such subsequent Owner has notice thereof), unless such consent is revoked in writing by the Owner giving such consent or a subsequent Owner by filing such revocation with the Trustee prior to the date when the notice hereinafter in this Section provided for has been mailed.

After the Owners of the required percentage of Bonds shall have filed their consents to the Supplemental Indenture, the District shall mail a notice to the Owners in the manner hereinbefore provided in this Section for the mailing of the Supplemental Indenture, stating in substance that the Supplemental Indenture has been consented to by the Owners of the required percentage of Bonds and will be effective as provided in this Section (but failure to mail copies of said notice shall not affect the validity of the Supplemental Indenture or consents thereto). Proof of the mailing of such notice shall be filed with the Trustee. A record, consisting of the papers required by this Section 10.3 to be filed with the Trustee, shall be proof of the matters therein stated until the contrary is proved. The Supplemental Indenture shall become effective

upon the filing with the Trustee of the proof of mailing of such notice, and the Supplemental Indenture shall be deemed conclusively binding (except as otherwise hereinabove specifically provided in this Article) upon the District and the Owners of all Bonds at the expiration of sixty (60) days after such filing, except in the event of a final decree of a court of competent jurisdiction setting aside such consent in a legal action or equitable proceeding for such purpose commenced within such sixty (60) day period.

Section 10.4 Effect of Supplemental Indenture.

From and after the time any Supplemental Indenture becomes effective pursuant to this Article X, this Indenture shall be deemed to be modified and amended in accordance therewith, the respective rights, duties, and obligations under this Indenture of the District and all Owners of Bonds Outstanding shall thereafter be determined, exercised and enforced hereunder subject in all respects to such modifications and amendments, and all the terms and conditions of any such Supplemental Indenture shall be deemed to be part of the terms and conditions of this Indenture for any and all purposes.

Section 10.5 Endorsement or Replacement of Bonds Issued After Amendments.

The District may determine that Bonds issued and delivered after the effective date of any action taken as provided in this Article X shall bear a notation, by endorsement or otherwise, in form approved by the District, as to such action. In that case, upon demand of the Owner of any Bond Outstanding at such effective date and presentation of his Bond for that purpose at the designated office of the Trustee or at such other office as the District may select and designate for that purpose, a suitable notation shall be made on such Bond. The District may determine that new Bonds, so modified as in the opinion of the District is necessary to conform to such Owners' action, shall be prepared, executed, and delivered. In that case, upon demand of the Owner of any Bonds then Outstanding, such new Bonds shall be exchanged at the designated office of the Trustee without cost to any Owner, for Bonds then Outstanding, upon surrender of such Bonds.

Section 10.6 <u>Amendatory Endorsement of Bonds</u>.

The provisions of this Article X shall not prevent any Owner from accepting any amendment as to the particular Bonds held by such Owner, provided that due notation thereof is made on such Bonds.

Section 10.7 Waiver of Default.

With the written consent of at least fifty one percent (51%) in aggregate principal amount of the Bonds then Outstanding, the Owners may waive compliance by the District with certain past defaults under the Indenture and their consequences. Any such consent shall be conclusive and binding upon the Owners and upon all future Owners.

ARTICLE XI DEFAULT AND REMEDIES

Section 11.1 Events of Default.

Each of the following occurrences or events shall be and is hereby declared to be an "Event of Default," to wit:

- (i) The failure of the District to deposit the Pledged Revenues to the Bond Pledged Revenue Account of the Pledged Revenue Fund;
- (ii) The failure of the District to enforce its right to receive Contract Payments pursuant to the Interlocal Agreement;
- (iii) The failure to make payment of principal of or interest on the Bonds when the same becomes due and payable, and such failure is not remedied within thirty (30) days thereafter; and
- (iv) Default in the performance or observance of any covenant, agreement or obligation of the District under this Indenture and the continuation thereof for a period of sixty (60) days after written notice to the District by the Trustee, or by the Owners of at least 51% of the aggregate Outstanding principal amount of the Bonds, with a copy to the Trustee, specifying such default and requesting that the failure be remedied.

Section 11.2 <u>Immediate Remedies for Events of Default.</u>

- (a) Subject to Article VIII, upon the happening and continuance of any of the Events of Default described in Section 11.1, the Trustee, upon the direction of Owners of the principal amount at least 51% of the Bonds then Outstanding, may proceed against the District for the purpose of protecting and enforcing the rights of the Owners under this Indenture, by action seeking mandamus or by other suit, action, or special proceeding in equity or at law, in any court of competent jurisdiction, for any relief to the extent permitted by Applicable Laws, including, but not limited to, the specific performance of any covenant or agreement contained herein, or injunction; provided, however, that no action for money damages against the District may be sought or shall be permitted.
- (b) THE PRINCIPAL OF THE BONDS SHALL NOT BE SUBJECT TO ACCELERATION UNDER ANY CIRCUMSTANCES.
- (c) If the assets of the Trust Estate are sufficient to pay all amounts due with respect to Outstanding Bonds, in the selection of Trust Estate assets to be used in the payment of Bonds due under this Article, the District shall determine, in its absolute discretion, and shall instruct the Trustee by District Order, which Trust Estate assets shall be applied to such payment and shall not be liable to any Owner or other Person by reason of such selection and application. In the event that the District shall fail to deliver to the Trustee such District Order, the Trustee shall select and liquidate or sell Trust Estate assets as provided in the following paragraph, and shall not be liable to any Owner, or other Person, or the District by reason of such selection, liquidation or sale.

Whenever money is to be applied pursuant to this Article XI, irrespective of and whether other remedies authorized under this Indenture shall have been pursued in whole or in part, the Trustee may cause any or all of the assets of the Trust Estate, including Investment Securities, to be sold. The Trustee may so sell the assets of the Trust Estate and all right, title, interest, claim and demand thereto and the right of redemption thereof, in one or more parts, at any such place or places, and at such time or times and upon such notice and terms as the Trustee may deem appropriate and as may be required by law and apply the proceeds thereof in accordance with the provisions of this Section. Upon such sale, the Trustee may make and deliver to the purchaser or purchasers a good and sufficient assignment or conveyance for the same, which sale shall be a perpetual bar both at law and in equity against the District, and all other Persons claiming such properties. No purchaser at any sale shall be bound to see to the application of the purchase money proceeds thereof or to inquire as to the authorization, necessity, expediency, or regularity of any such sale. Nevertheless, if so requested by the Trustee, the District shall ratify and confirm any sale or sales by executing and delivering to the Trustee or to such purchaser or purchasers all such instruments as may be necessary or, in the judgment of the Trustee, proper for the purpose which may be designated in such request.

Section 11.3 Restriction on Owner's Action.

- No Owner shall have any right to institute any action, suit or proceeding at law or in equity for the enforcement of this Indenture or for the execution of any trust thereof or any other remedy hereunder, unless (i) a default has occurred and is continuing of which the Trustee has been notified in writing, (ii) such default has become an Event of Default and the Owners of 25% of the aggregate principal amount of the Bonds then Outstanding have made written request to the Trustee and offered it reasonable opportunity either to proceed to exercise the powers hereinbefore granted or to institute such action, suit or proceeding in its own name, (iii) the Owners have furnished to the Trustee indemnity as provided in Section 9.2 herein, (iv) the Trustee has for sixty (60) days after such notice failed or refused to exercise the powers hereinbefore granted, or to institute such action, suit, or proceeding in its own name, (v) no direction inconsistent with such written request has been given to the Trustee during such sixty (60) day period by the Owners of a majority of the aggregate principal amount of the Bonds then Outstanding, and (vi) notice of such action, suit, or proceeding is given to the Trustee; however, no one or more Owners of the Bonds shall have any right in any manner whatsoever to affect, disturb, or prejudice this Indenture by its, his or their action or to enforce any right hereunder except in the manner provided herein, and that all proceedings at law or in equity shall be instituted and maintained in the manner provided herein and for the equal benefit of the Owners of all Bonds then Outstanding. The notification, request and furnishing of indemnity set forth above shall, at the option of the Trustee, be conditions precedent to the execution of the powers and trusts of this Indenture and to any action or cause of action for the enforcement of this Indenture or for any other remedy hereunder.
- (b) Subject to Article VIII, nothing in this Indenture shall affect or impair the right of any Owner to enforce, by action at law, payment of any Bond at and after the maturity thereof, or on the date fixed for redemption or the obligation of the District to pay each Bond issued hereunder to the respective Owners thereof at the time and place, from the source and in the manner expressed herein and in the Bonds.

52

(c) In case the Trustee or any Owners of Bonds shall have proceeded to enforce any right under this Indenture and such proceedings shall have been discontinued or abandoned for any reason or shall have been determined adversely to the Trustee or any Owners, then and in every such case the District, the Trustee and the Owners shall be restored to their former positions and rights hereunder, and all rights, remedies and powers of the Trustee shall continue as if no such proceedings had been taken.

Section 11.4 Application of Revenues and Other Money After Event of Default.

(a) All money, securities, funds and Pledged Revenues and the income therefrom received by the Trustee pursuant to any right given or action taken under the provisions of this Article shall, after payment of the cost and expenses of the proceedings resulting in the collection of such amounts, the expenses (including its counsel), liabilities, and advances incurred or made by the Trustee and the fees of the Trustee in carrying out this Indenture, during the continuance of an Event of Default, the Trustee, on behalf of the District, notwithstanding Section 11.2 hereof, be applied by the Trustee to the payment of interest and principal or Redemption Price then due on Bonds, as follows:

FIRST: To the payment to the Owners of Bonds entitled thereto all installments of interest then due in the direct order of maturity of such installments, and, if the amount available shall not be sufficient to pay in full any installment, then to the payment thereof ratably, according to the amounts due on such installment, to the Owners entitled thereto, without any discrimination or preference; and

SECOND: To the payment to the Owners entitled thereto of the unpaid principal of Outstanding Bonds, or Redemption Price or the amount to be redeemed plus accrued interest to the date thereof, as applicable, of any Bonds which shall have become due, whether at maturity or by call for redemption and, if the amounts available shall not be sufficient to pay in full all the Bonds due on any date, then to the payment thereof ratably, according to the amounts of principal due and to the Owners entitled thereto, without any discrimination or preference.

Within ten (10) days of receipt of such good and available funds, the Trustee may fix a record and payment date for any payment to be made to Owners of the Bonds pursuant to this Section 11.4.

- (b) In the event funds are not adequate to cure any of the Events of Default described in Section 11.1, the available funds shall be allocated to the Bonds that are Outstanding in proportion to the quantity of Bonds that are currently due and in default under the terms of this Indenture.
- (c) The restoration of the District to its prior position after any and all Events of Default have been cured, as provided in Section 11.3, shall not extend to or affect any subsequent default or Event of Default under this Indenture or impair any right consequent thereon.

Section 11.5 Effect of Waiver.

No delay or omission of the Trustee, or any Owner, to exercise any right or power accruing upon any default or Event of Default shall impair any such right or power or shall be construed to be a waiver of any such default or Event of Default or an acquiescence therein; and every power and remedy given by this Indenture to the Trustee or the Owners, respectively, may be exercised from time to time and as often as may be deemed expedient.

Section 11.6 Evidence of Ownership of Bonds.

- (a) Any request, consent, revocation of consent or other instrument which this Indenture may require or permit to be signed and executed by the Owners of Bonds may be in one or more instruments of similar tenor, and shall be signed or executed by such Owners in person or by their attorneys duly appointed in writing. Proof of the execution of any such instrument, or of any instrument appointing any such attorney, or the holding by any Person of the Bonds shall be sufficient for any purpose of this Indenture (except as otherwise herein expressly provided) if made in the following manner:
 - (i) The fact and date of the execution of such instruments by any Owner of Bonds or the duly appointed attorney authorized to act on behalf of such Owner may be provided by a guarantee of the signature thereon by a bank or trust company or by the certificate of any notary public or other officer authorized to take acknowledgments of deeds, that the Person signing such request or other instrument acknowledged to him the execution thereof, or by an affidavit of a witness of such execution, duly sworn to before such notary public or other officer. Where such execution is by an officer of a corporation or association or a member of a partnership, on behalf of such corporation, association or partnership, such signature guarantee, certificate, or affidavit shall also constitute sufficient proof of his authority.
 - (ii) The ownership of Bonds and the amount, numbers and other identification and date of holding the same shall be proved by the Register.
- (b) Except as otherwise provided in this Indenture with respect to revocation of a consent, any request or consent by an Owner of Bonds shall bind all future Owners of the same Bond in respect of anything done or suffered to be done by the District or the Trustee in accordance therewith.

Section 11.7 No Acceleration.

In the event of the occurrence of an Event of Default under Section 11.1 hereof, the right of acceleration of any Stated Maturity is not granted as a remedy hereunder and the right of acceleration under this Indenture is expressly denied.

Section 11.8 <u>Mailing of Notice</u>.

Any provision in this Article for the mailing of a notice or other document to Owners shall be fully complied with if it is mailed, first class postage prepaid, only to each Owner at the address appearing upon the Register.

Section 11.9 Exclusion of Bonds.

Bonds owned or held by or for the account of the District will not be deemed Outstanding for the purpose of consent or other action or any calculation of Outstanding Bonds provided for in this Indenture, and the District shall not be entitled with respect to such Bonds to give any consent or take any other action provided for in this Indenture.

ARTICLE XII GENERAL COVENANTS AND REPRESENTATIONS

Section 12.1 <u>Representations as to Pledged Revenues</u>.

- (a) The District represents and warrants that it is authorized by Applicable Laws to authorize and issue the Bonds, to execute and deliver this Indenture and to pledge the Pledged Revenues in the manner and to the extent provided in this Indenture, and that the Pledged Revenues are and will be and remain free and clear of any pledge, lien, charge, or encumbrance thereon or with respect thereto prior to, or of equal rank with, the pledge and lien created in or authorized by this Indenture except as expressly provided herein.
- (b) The District shall at all times, to the extent permitted by Applicable Laws, defend, preserve and protect the pledge of the Pledged Revenues and all the rights of the Owners and the Trustee, under this Indenture against all claims and demands of all Persons whomsoever.
- (c) The District will take all steps reasonably necessary and appropriate, and will direct the Trustee to take all steps reasonably necessary and appropriate, to collect delinquent Contract Payments and any other amounts pledged to the payment of the Bonds to the fullest extent permitted by the Act and other Applicable Laws.

Section 12.2 <u>Accounts; Periodic Reports and Certificates.</u>

The Trustee shall keep or cause to be kept proper books of record and accounts (separate from all other records and accounts) in which complete and correct entries shall be made of its transactions relating to the Funds and Accounts established by this Indenture and which shall at all times be subject to inspection by the District, and the Owner or Owners of not less than 10% in principal amount of any Bonds then Outstanding or their representatives duly authorized in writing.

Section 12.3 General.

The District shall do and perform or cause to be done and performed all acts and things required to be done or performed by or on behalf of the District under the provisions of this Indenture.

ARTICLE XIII SPECIAL COVENANTS

Section 13.1 Further Assurances; Due Performance.

- (a) At any and all times the District will duly execute, acknowledge and deliver, or will cause to be done, executed and delivered, all and every such further acts, conveyances, transfers, and assurances in a manner as the Trustee shall reasonably require for better conveying, transferring, pledging, and confirming unto the Trustee, all and singular, the revenues, Funds, Accounts and properties constituting the Pledged Revenues, and the Trust Estate hereby transferred and pledged, or intended so to be transferred and pledged.
- (b) The District will duly and punctually keep, observe and perform each and every term, covenant and condition on its part to be kept, observed and performed, contained in this Indenture.

Section 13.2 Other Obligations or Other Liens; Additional Obligations.

- (a) The District reserves the right, subject to the provisions contained in this Section 13.2, to issue Additional Obligations under other indentures or similar agreements or other obligations which do not constitute or create a lien on the Trust Estate and are not payable from Pledged Revenues.
- (b) The District will not create or voluntarily permit to be created any debt, lien or charge on the Trust Estate, and, will not do or omit to do or suffer to be or omitted to be done any matter or things whatsoever whereby the lien of this Indenture or the priority hereof might or could be lost or impaired; and further covenants that it will pay or cause to be paid or will make adequate provisions for the satisfaction and discharge of all lawful claims and demands which if unpaid might by law be given precedence over or any equality with this Indenture as a lien or charge upon the Pledged Revenues or Pledged Funds; provided, however, that nothing in this Section shall require the District to apply, discharge, or make provision for any such lien, charge, claim, or demand so long as the validity thereof shall be contested by it in good faith, unless thereby, in the opinion of Bond Counsel or counsel to the Trustee, the same would endanger the security for the Bonds.
- (c) Notwithstanding any contrary provisions of this Indenture, the District shall not issue additional bonds, notes, or other obligations under this Indenture, secured by any pledge of or other lien or charges on the Pledged Revenues or other property of the Trust Estate pledged under this Indenture other than Refunding Bonds. The District reserves the right to issue Refunding Bonds, the proceeds of which would be utilized to refund all or any portion of the Outstanding Bonds or Outstanding Refunding Bonds and to pay all costs incident to the Refunding Bonds, as authorized by the laws of the state of Texas.

Section 13.3 Books of Record.

The District shall cause to be kept full and proper books of record and accounts, in which full, true and proper entries will be made of all dealing, business and affairs of the District, which relate to the Pledged Revenues, the Pledged Funds, and the Bonds.

The Trustee shall have no responsibility with respect to the financial and other information received by it pursuant to this Section 13.3 except to receive and retain same, subject to the Trustee's document retention policies, and to distribute the same in accordance with the provisions of this Indenture. Specifically, but without limitation, the Trustee shall have no duty to review such information, is not considered to have notice of the contents of such information or a default or Event of Default based on such contents, and has no duty to verify the accuracy of such information.

ARTICLE XIV PAYMENT AND CANCELLATION OF THE BONDS AND SATISFACTION OF THE INDENTURE

Section 14.1 <u>Trust Irrevocable</u>.

The trust created by the terms and provisions of this Indenture is irrevocable until the Bonds secured hereby are fully paid or provision is made for their payment as provided in this Article.

Section 14.2 Satisfaction of Indenture.

If the District shall pay or cause to be paid, or there shall otherwise be paid to the Owners, principal of and interest on all of the Bonds, at the times and in the manner stipulated in this Indenture, and all amounts due and owing with respect to the Bonds have been paid or provided for, then the pledge of the Trust Estate and all covenants, agreements, and other obligations of the District to the Owners of such Bonds, shall thereupon cease, terminate, and become void and be discharged and satisfied. In such event, the Trustee shall execute and deliver to the District copies of all such documents as it may have evidencing that principal of and interest on all of the Bonds has been paid so that the District may determine if this Indenture is satisfied; if so, the Trustee shall pay over or deliver all money held by it in the in Funds and Accounts held hereunder to the Person entitled to receive such amounts, or, if no Person is entitled to receive such amounts, then to the District.

Section 14.3 Bonds Deemed Paid.

All Outstanding Bonds shall prior to the Stated Maturity or redemption date thereof be deemed to have been paid and to no longer be deemed Outstanding if (i) in case any such Bonds are to be redeemed on any date prior to their Stated Maturity, the Trustee shall have given notice of redemption on said date as provided herein, (ii) there shall have been deposited with the Trustee money in an amount which shall be sufficient, and/or Defeasance Securities the principal of and the interest on which when due will provide money which, together with any money deposited with the Trustee at the same time, shall be sufficient to pay when due the principal of and interest on of the Bonds to become due on such Bonds on and prior to the redemption date or Stated Maturity thereof, as the case may be, (iii) the Trustee shall have received a report by an independent certified public accountant selected by the District verifying the sufficiency of the money and/or Defeasance Securities deposited with the Trustee to pay when due the principal of and interest on of the Bonds to become due on such Bonds on and prior to the redemption date or Stated Maturity thereof, as the case may be, and (iv) if the Bonds are then rated, the Trustee shall

have received written confirmation from each rating agency that such deposit will not result in the reduction or withdrawal of the rating on the Bonds. Neither Defeasance Securities nor money deposited with the Trustee pursuant to this Section nor principal or interest payments on any such Defeasance Securities shall be withdrawn or used for any purpose other than, and shall be held in trust for, the payment of the principal of and interest on the Bonds and shall not be part of the Trust Estate. Any cash received from such principal of and interest on such Defeasance Securities deposited with the Trustee, if not then needed for such purpose, shall, be reinvested in Defeasance Securities as directed in writing by the District maturing at times and in amounts sufficient to pay when due the principal of and interest on the Bonds on and prior to such redemption date or Stated Maturity thereof, as the case may be. Any payment for Defeasance Securities purchased for the purpose of reinvesting cash as aforesaid shall be made only against delivery of such Defeasance Securities.

ARTICLE XV MISCELLANEOUS

Section 15.1 Benefits of Indenture Limited to Parties.

Except as provided in Section 15.10 hereof, nothing in this Indenture, expressed or implied, is intended to give to any Person other than the District, the Trustee and the Owners, any right, remedy, or claim under or by reason of this Indenture. Except as provided in Section 15.10 hereof, any covenants, stipulations, promises or agreements in this Indenture by and on behalf of the District shall be for the sole and exclusive benefit of the Owners and the Trustee. This Indenture and the exhibits hereto set forth the entire agreement and understanding of the parties related to this transaction and supersedes all prior agreements and understandings, oral or written.

Section 15.2 Successor is Deemed Included in All References to Predecessor.

Whenever in this Indenture or any Supplemental Indenture either the District or the Trustee is named or referred to, such reference shall be deemed to include the successors or assigns thereof, and all the covenants and agreements in this Indenture contained by or on behalf of the District or the Trustee shall bind and inure to the benefit of the respective successors and assigns thereof whether so expressed or not.

Section 15.3 Execution of Documents and Proof of Ownership by Owners.

Any request, declaration, or other instrument which this Indenture may require or permit to be executed by Owners may be in one or more instruments of similar tenor, and shall be executed by Owners in person or by their attorneys duly appointed in writing.

Except as otherwise herein expressly provided, the fact and date of the execution by any Owner or his attorney of such request, declaration, or other instrument, or of such writing appointing such attorney, may be proved by the certificate of any notary public or other officer authorized to take acknowledgments of deeds to be recorded in the state in which he purports to act, that the Person signing such request, declaration, or other instrument or writing acknowledged to him the execution thereof, or by an affidavit of a witness of such execution, duly sworn to before such notary public or other officer.

Except as otherwise herein expressly provided, the ownership of registered Bonds and the amount, maturity, number, and date of holding the same shall be proved by the Register. Any request, declaration or other instrument or writing of the Owner of any Bond shall bind all future Owners of such Bond in respect of anything done or suffered to be done by the District or the Trustee in good faith and in accordance therewith.

Section 15.4 Waiver of Personal Liability.

No member, officer, agent, or employee of the District shall be individually or personally liable for the payment of the principal of, or interest or any premium on, the Bonds; but nothing herein contained shall relieve any such member, officer, agent, or employee from the performance of any official duty provided by law.

Section 15.5 Notices to and Demands on District and Trustee.

(a) Except as otherwise expressly provided in this Indenture, all notices or other instruments required or permitted under this Indenture, including any District Certificate or District Order, shall be in writing and shall be telexed, delivered by hand, mailed by first class mail, postage prepaid, or transmitted by facsimile or e-mail and addressed as follows:

If to the District: North Parkway Municipal Management

District No. 1

500 Winstead Building 2728 N. Harwood Street Dallas, Texas 75201 Attn: Ross S. Martin rmartin@winstead.com Fax: 214-745-5390

If to the Trustee Wilmington Trust, National Association

or the Paying Agent/Registrar: 15950 North Dallas Parkway

Suite 550

Dallas, Texas 75248 Attn: Regina Vasquez

rvasquez@wilmingtontrust.com

Fax: 972-385-0844

If to the City: City of Celina

142 N. Ohio Street Celina, Texas 75009 Attn: City Manager

Any such notice, demand, or request may also be transmitted to the appropriate party by telegram or telephone and shall be deemed to be properly given or made at the time of such transmission if, and only if, such transmission of notice shall be confirmed in writing and sent as specified above.

Any of such addresses may be changed at any time upon written notice of such change given to the other party by the party effecting the change. Notices and consents given by mail in accordance with this Section shall be deemed to have been given five Business Days after the date of dispatch; notices and consents given by any other means shall be deemed to have been given when received.

- (b) The Trustee shall mail to each Owner of a Bond notice of (i) any substitution of the Trustee; or (ii) the redemption or defeasance of all Bonds Outstanding.
- (c) The Trustee agrees to accept and act upon instructions or directions pursuant to the Indenture sent by unsecured e-mail, facsimile transmission or other similar unsecured electronic methods, provided, however, that the District shall provide to the Trustee an incumbency certificate listing designated persons authorized to provide such instructions, which incumbency certificate shall be amended whenever a person is to be added or deleted from the listing. If the District elects to give the Trustee e-mail or facsimile instructions (or instructions by a similar electronic method) and the Trustee in its discretion elects to act upon such instructions, the Trustee's understanding of such instructions shall be deemed controlling. The Trustee shall not be liable for any losses, costs or expenses arising directly or indirectly from the Trustee's reliance upon and compliance with such instructions notwithstanding such instructions conflict or are inconsistent with a subsequent written instruction. The District agrees to assume all risks arising out of the use of such electronic methods to submit instructions and directions to the Trustee, including without limitation the risk of the Trustee acting on unauthorized instructions, and the risk or interception and misuse by third parties.

Section 15.6 Partial Invalidity.

If any Section, paragraph, sentence, clause, or phrase of this Indenture shall for any reason be held illegal or unenforceable, such holding shall not affect the validity of the remaining portions of this Indenture. The District hereby declares that it would have adopted this Indenture and each and every other Section, paragraph, sentence, clause, or phrase hereof and authorized the issue of the Bonds pursuant thereto irrespective of the fact that any one or more Sections, paragraphs, sentences, clauses, or phrases of this Indenture may be held illegal, invalid, or unenforceable.

Section 15.7 Applicable Laws.

This Indenture shall be governed by and enforced in accordance with the laws of the State of Texas applicable to contracts made and performed in the State of Texas. With respect to this Indenture and any conflicts arising therefrom, the parties hereby (i) irrevocably submit to the exclusive jurisdiction of any federal district or state district court with jurisdiction in Collin County, Texas, (ii) waive any objection to laying of venue in any such action or proceeding in such courts, and (iii) waive any objection that such courts are an inconvenient forum or do not have jurisdiction over any party. Each of the parties hereto hereby waives the right to trial by jury with respect to any litigation directly or indirectly arising out of, under or in connection with this Indenture.

Section 15.8 <u>Payment on Business Day.</u>

In any case where the date of the maturity of interest or of principal (and premium, if any) of the Bonds or the date fixed for redemption of any Bonds or the date any action is to be taken pursuant to this Indenture is other than a Business Day, the payment of interest or principal (and premium, if any) or the action need not be made on such date but may be made on the next succeeding day that is a Business Day with the same force and effect as if made on the date required and no interest shall accrue for the period from and after such date.

Section 15.9 <u>Counterparts</u>.

This Indenture may be executed in counterparts, each of which shall be deemed an original.

Section 15.10 City a Third Party Beneficiary.

The City is a third party beneficiary of this Indenture and may enforce any right, remedy, or claim hereunder as if a party hereto.

Section 15.11 <u>Amendment of Phase #1A Construction Funding Agreement, Phase #1B Construction Funding Agreement and Development Agreement.</u>

The District, the Phase #1A Developer and the City may amend the Phase #1A Construction Funding Agreement from time to time without the consent or approval of the Owners or the Trustee. The District, the Phase #1B Developer and the City may amend the Phase #1B Construction Funding Agreement from time to time without the consent or approval of the Owners or the Trustee. The District, the City and MM Celina 3200 may amend the Development Agreement from time to time without the consent or approval of the Owners or the Trustee.

[Signature page follows]

IN WITNESS WHEREOF, the be executed all as of the date hereof.	District and the Trustee have caused this Indenture of Trust to
	NORTH PARKWAY MUNICIPAL MANAGEMENT DISTRICT NO. 1
	By:President, North Parkway Municipal Management District No. 1
Attest:	
Secretary, North Parkway Municipal M District No. 1	Ianagement
[DISTRICT SEAL]	
	WILMINGTON TRUST, NATIONAL ASSOCIATION, as Trustee

By:_____

Authorized Officer

EXHIBIT A

(a) Form of Bond

NEITHER THE FAITH AND CREDIT NOR THE TAXING POWER OF THE CITY OF CELINA, TEXAS, THE DISTRICT, THE STATE OF TEXAS, OR ANY OTHER POLITICAL CORPORATION, SUBDIVISION OR AGENCY THEREOF IS PLEDGED TO THE PAYMENT OF THE PRINCIPAL OF OR INTEREST ON THIS BOND.

REGISTERED No			REGISTERED \$
	St PARKWAY MUNICI CONTRACT REVI	States of America, rate of Texas PAL MANAGEMENT I ENUE BOND, SERIES 2 NT DISTRICT PHASE 3	
INTEREST RATE %	MATURITY DATE	DATE OF DELIVERY	CUSIP NUMBER ———
North Parkway Municipal Management District No. 1 (the "District"), for value received, hereby promises to pay, solely from the Trust Estate, to			
or registered assigns,	on the Maturity Date,	as specified above, the su	ım of
		DC	DLLARS
unless this Bond sha	ll have been sooner ca	lled for redemption and	the payment of the principal

Capitalized terms appearing herein that are defined terms in the Indenture defined below, have the meanings assigned to them in the Indenture. Reference is made to the Indenture for such definitions and for all other purposes.

to be paid semiannually on March 15 and September 15 of each year, commencing

15, 20 , until maturity or prior redemption.

hereof shall have been paid or provision for such payment shall have been made, and to pay interest on the unpaid principal amount hereof from the later of the Date of Delivery, as specified above, or the most recent Interest Payment Date to which interest has been paid or provided for until such principal amount shall have been paid or provided for, at the per annum rate of interest specified above, computed on the basis of a 360-day year of twelve 30-day months, such interest

The principal of this Bond shall be payable without exchange or collection charges in lawful money of the United States of America upon presentation and surrender of this Bond at corporate trust office in Dallas, Texas (the "Designated Payment/Transfer Office"), of Wilmington Trust, National Association, as trustee and paying agent/registrar (the "Trustee", which term includes any successor trustee under the Indenture), or, with respect to a successor trustee and paying agent/registrar, at the Designated Payment/Transfer Office of such successor. Interest on this Bond is payable by check dated as of the Interest Payment Date, mailed by the Trustee to the registered owner at the address shown on the registration books kept by the Trustee or by such other customary banking arrangements acceptable to the Trustee, requested by, and at the risk and expense of, the Person to whom interest is to be paid. For the purpose of the payment of interest on this Bond, the registered owner shall be the Person in whose name this Bond is registered at the close of business on the "Record Date," which shall be the last day of the month next preceding such Interest Payment Date; provided, however, that in the event of nonpayment of interest on a scheduled Interest Payment Date, and for 30 days thereafter, a new record date for such interest payment (a "Special Record Date") will be established by the Trustee, if and when funds for the payment of such interest have been received from the District. Notice of the Special Record Date and of the scheduled payment date of the past due interest (the "Special Payment Date," which shall be 15 days after the Special Record Date) shall be sent at least five Business Days prior to the Special Record Date by United States mail, first class postage prepaid, to the address of each Owner of a Bond appearing on the books of the Trustee at the close of business on the last Business Day preceding the date of mailing such notice.

If a date for the payment of the principal of or interest on the Bonds is not a Business Day, then the date for such payment shall be the next succeeding Business Day, and payment on such date shall have the same force and effect as if made on the original date payment was due.

This Bond is one of a duly authorized issue of contract revenue bonds of the District having the designation specified in its title (herein referred to as the "Bonds"), dated as of the date of delivery and issued in the aggregate principal amount of \$13,300,000 and issued, with the limitations described herein, pursuant to an Indenture of Trust, dated as of October 1, 2021 (the "Indenture"), by and between the District and the Trustee, to which Indenture reference is hereby made for a description of the amounts thereby pledged and assigned, the nature and extent of the lien and security, the respective rights thereunder to the holders of the Bonds, the Trustee, and the District, and the terms upon which the Bonds are, and are to be, authenticated and delivered and by this reference to the terms of which each holder of this Bond hereby consents. All Bonds issued under the Indenture are equally and ratably secured by the amounts thereby pledged and assigned. The Bonds are being issued for the purpose of (i) paying a portion of the Costs of the Phase #1A-1B Improvements, (ii) paying a portion of the interest on the Bonds during and after the period of acquisition and construction of the Phase #1A-1B Improvements, (iii) funding a reserve fund for payment of principal of and interest on Bonds, (iv) paying Administrative Expenses payable from Bond proceeds, if any, and (v) paying the costs of issuing the Bonds. The Bonds are limited obligations of the District payable solely from the Trust Estate (as defined in the Indenture). Reference is hereby made to the Indenture, copies of which are on file with and available upon request from the Trustee, for the provisions, among others, with respect to the nature and extent of the duties and obligations of the District, the Trustee and the Owners. The

Owner of this Bond, by the acceptance hereof, is deemed to have agreed and consented to the terms, conditions and provisions of the Indenture.

Notwithstanding any provision hereof, the Indenture may be released and the obligation of the District to make money available to pay this Bond may be defeased by the deposit of money and/or certain Defeasance Securities sufficient for such purpose as described in the Indenture.

The Bonds are issuable as fully registered bonds only in Authorized Denominations, subject to the provisions of the Indenture authorizing redemption in denominations of \$25,000 and any multiple of \$1,000 in excess thereof.

The Bonds are subject to sinking fund redemption prior to their respective maturities and will be redeemed by the District in part at a price equal to the principal amount thereof plus accrued and unpaid interest thereon to the date set for redemption from money available for such purpose in the Redemption Fund pursuant to Article VI of the Indenture, on the dates and in the principal amounts as set forth in the following schedule:

[To be copied from Section 4.2 of the Indenture.]

At least forty-five (45) days prior to each sinking fund redemption date, the Trustee shall select a principal amount of Bonds of such maturity equal to the Sinking Fund Installment amount of such Bonds to be redeemed, shall call such Bonds for redemption on such scheduled mandatory sinking fund redemption date, and shall give notice of such redemption, as provided in Section 4.6 of the Indenture.

The principal amount of Bonds of a stated maturity required to be redeemed on any sinking fund redemption date shall be reduced, at the option of the District, by the principal amount of any Bonds of such maturity which, at least 45 days prior to the sinking fund redemption date shall have been acquired by the District at a price not exceeding the principal amount of such Bonds plus accrued and unpaid interest to the date of purchase thereof, and delivered to the Trustee for cancellation.

The principal amount of Bonds required to be redeemed on any sinking fund redemption date shall be reduced on a pro rata basis among Sinking Fund Installments by the principal amount of any Bonds which, at least 45 days prior to the sinking fund redemption date, shall have been redeemed pursuant to the optional redemption, extraordinary optional redemption, or extraordinary mandatory redemption provisions of the Indenture and not previously credited to a mandatory sinking fund redemption.

The District reserves the right and option to redeem Bonds before their scheduled maturity dates, in whole or in part, on any date on or after September 15, 20__, such redemption date or dates to be fixed by the District, at a redemption price equal to par plus accrued interest to the date fixed for redemption (the "Redemption Price").

The District reserves the right and option to redeem Bonds before their respective scheduled maturity dates, in whole or in part, on the first day of any month, at 100% of the

principal amount of such Bonds, or portions thereof, to be redeemed plus accrued and unpaid interest to the date of redemption from amounts on deposit in the Redemption Fund as a result of Contract Revenues derived from Prepayments that are transferred to the Redemption Fund pursuant to the Indenture.

The Bonds are subject to extraordinary mandatory redemption before their respective scheduled maturity dates, in whole or in part, on the next scheduled Interest Payment Date at a redemption price equal to 100% of the aggregate principal amount of the Bonds, or portions thereof, to be redeemed plus accrued interest to the date of redemption to the extent that money is transferred to the Redemption Fund as a result of unexpended amounts in the Project Fund as provided in the Indenture.

The Trustee shall give notice of any redemption of Bonds by sending notice by first class United States mail, postage prepaid, not less than 30 days before the date fixed for redemption, to the Owner of each Bond or portion thereof to be redeemed, at the address shown on the Register. The notice shall state the redemption date, the Redemption Price or the amount of Bonds to be redeemed plus accrued interest to the date thereof, as applicable, the place at which the Bonds are to be surrendered for payment, and, if less than all the Bonds Outstanding are to be redeemed, an identification of the Bonds or portions thereof to be redeemed, any conditions to such redemption and that on the redemption date, if all conditions, if any, to such redemption have been satisfied, such Bond shall become due and payable. Any notice so given shall be conclusively presumed to have been duly given, whether or not the Owner receives such notice.

The Indenture permits, with certain exceptions as therein provided, the amendment thereof and the modification of the rights and obligations of the District and the rights of the holders of the Bonds under the Indenture at any time Outstanding affected by such modification. The Indenture also contains provisions permitting the holders of specified percentages in aggregate principal amount of the Bonds at the time Outstanding, on behalf of the holders of all the Bonds, to waive compliance by the District with certain past defaults under the Bond Order or the Indenture and their consequences. Any such consent or waiver by the holder of this Bond or any predecessor Bond evidencing the same debt shall be conclusive and binding upon such holder and upon all future holders thereof and of any Bond issued upon the transfer thereof or in exchange therefor or in lieu thereof, whether or not notation of such consent or waiver is made upon this Bond.

As provided in the Indenture, this Bond is transferable upon surrender of this Bond for transfer at the Designated Payment/Transfer Office, with such endorsement or other evidence of transfer as is acceptable to the Trustee, and upon delivery to the Trustee of such certifications and/or opinion of counsel as may be required under the Indenture for the transfer of this Bond. Upon satisfaction of such requirements, one or more new fully registered Bonds of the same Stated Maturity, of Authorized Denominations, bearing the same rate of interest, and for the same aggregate principal amount will be issued to the designated transferee or transferees.

Neither the District nor the Trustee shall be required to issue, transfer or exchange any Bond called for redemption where such redemption is scheduled to occur within 45 calendar days of the transfer or exchange date; provided, however, such limitation shall not be applicable to an exchange by the registered owner of the uncalled principal balance of a Bond.

The District, the Trustee, and any other Person may treat the Person in whose name this Bond is registered as the owner hereof for the purpose of receiving payment as herein provided (except interest shall be paid to the Person in whose name this Bond is registered on the Record Date or Special Record Date, as applicable) and for all other purposes, whether or not this Bond be overdue, and neither the District nor the Trustee shall be affected by notice to the contrary.

NEITHER THE FULL FAITH AND CREDIT NOR THE GENERAL TAXING POWER OF THE CITY OF CELINA, TEXAS, THE DISTRICT, THE STATE OF TEXAS, OR ANY OTHER POLITICAL SUBDIVISION THEREOF IS PLEDGED TO THE PAYMENT OF THE BONDS.

IT IS HEREBY CERTIFIED AND RECITED that the issuance of this Bond and the series of which it is a part is duly authorized by law; that all acts, conditions and things required to be done precedent to and in the issuance of the Bonds have been properly done and performed and have happened in regular and due time, form and manner, as required by law; and that the total indebtedness of the District, including the Bonds, does not exceed any Constitutional or statutory limitation.

[SIGNATURES TO FOLLOW]

IN WITNESS	WHEREOF,	the Board of I	Directors o	of the Distri	ct has caus	ed this l	Bond to
be executed under the	official seal of	of the District.					

President, North Parkway Municipal Management District No. 1

Secretary, North Parkway Municipal Management District No. 1

[District Seal]

((b)	Form	of Com	ntroller's	Regist	ration	Certificate	,
١	U,	1 01111	or Com	puoners	ICCEIST	Ianon	Cornina	•

The following Registration Certificate of Comptroller of Public Accounts shall appear on the Initial Bond;

REGISTRATION CERTIFICATE OF COMPTROLLER OF PUBLIC ACCOUNTS

OFFICE OF THE COMPTROLLER OF PUBLIC ACCOUNTS	§ §	REGISTER NO.
THE STATE OF TEXAS	§ §	
I HEREBY CERTIFY THAT there		•

I HEREBY CERTIFY THAT there is on file and of record in my office a certificate to the effect that the Attorney General of the State of Texas has approved this Bond, and that this Bond has been registered this day by me.

WIIIVESS WII	SIGIVIT ORL	AND SEAL OF		
		G 11	CD 11' A	

Comptroller of Public Accounts of the State of Texas

[SEAL]

CERTIFICATE OF TRUSTEE

It is hereby certified that this is one of the Bonds of the series of Bonds referred to in the within mentioned Indenture.

	WILMINGTON TRUST, NATIONAL ASSOCIATION, as Trustee
DATED:	
	By: Authorized Signatory

(d) Form of Assignment.

ASSIGNMENT

FOR VALUE RECEIVED, the undersigned hereby sells, assigns, and transfers unto (print or typewrite name, address and zip code of transferee):				
(Social Security or other identifying number:) the within Bond and all rights hereunder and hereby irrevocably constitutes and appoints to transfer the within Bond on the books kept for registration hereof, with full power of substitution in the premises.				
Date:				
Signature Guaranteed By:	NOTICE: The signature on this Assignment must correspond with the name of the registered owner as it appears on the face of the within Bond in every particular and must be guaranteed in a manner acceptable to the Trustee			
Authorized Signatory				

- (e) The Initial Bond shall be in the form set forth in paragraphs (a) through (d) of this section, except for the following alterations:
 - (i) immediately under the name of the Bond the heading "INTEREST RATE" and "MATURITY DATE" shall both be completed with the expression "As Shown Below," and the reference to the "CUSIP NUMBER" shall be deleted;
 - (ii) in the first paragraph of the Bond, the words "on the Maturity Date specified above" shall be deleted and the following will be inserted: "on September 15 in each of the years, in the principal installments and bearing interest at the per annum rates set forth in the following schedule:

Years Principal Installments Interest Rates

(Information to be inserted from Section 3.2(c) hereof); and

(iii) the Initial Bond shall be numbered T-1.

EXHIBIT B

INTERLOCAL AGREEMENT



APPENDIX C FORM OF INTERLOCAL AGREEMENT



INTERLOCAL AGREEMENT BETWEEN THE CITY OF CELINA, TEXAS AND NORTH PARKWAY MUNICIPAL MANAGEMENT DISTRICT NO. 1

THIS INTERLOCAL AGREEMENT (this "Agreement") is entered into by and between the City of Celina, Texas (the "City" or "Celina") a home rule the City organized, created and established pursuant to Article XI, Section 5 of the Constitution of the State of Texas, and the North Parkway Municipal Management District No. 1 (the "District"), a political subdivision of the State of Texas created and operating under Article XVI, Section 59 and Article III, Sections 52 and 52-a of the Constitution of the State of Texas (collectively known as the "Parties"), and will take effect as of October 12, 2021.

WHEREAS, capitalized terms used but not otherwise defined in these recitals shall have the meanings given to them in Section 1.1 hereof;

WHEREAS, the District was created in 2019 by the Texas Legislature as a municipal management district pursuant to Chapter 3986, Texas Special District Local Laws Code (the "District Legislation"), and operates in accordance with (i) the District Legislation and (ii) Chapter 375, Texas Local Government Code (except as otherwise provided by the District Legislation) (the "MMD Act", together with the District Legislation, the "Act");

WHEREAS, pursuant to the District Legislation, the District was originally created as the North Celina Municipal Management District No. 3 and, pursuant to a resolution adopted by the Board of Directors of the District, has changed its name to North Parkway Municipal Management District No. 1;

WHEREAS, pursuant to Section 3986.0302(a) of the District Legislation, the District has the power to provide, design, construct, acquire, improve, relocate, operate, maintain, or finance any improvement project authorized under the Act;

WHEREAS, the City and Dynavest Joint Venture entered into that certain "Development, Settlement, and Annexation Agreement" as of September 8, 2020, as amended by the "First Amendment to Development, Settlement, and Annexation Agreement" between the City, the District, and MM Celina 3200, LLC, and by the "Second Amendment to Development, Settlement, and Annexation Agreement" between the City, the District, and MM Celina 3200, LLC (collectively, the "Development Agreement") for the design, construction, and financing of a mixed-use residential and commercial development within the City and the District;

WHEREAS, Section 5.1 of the Development Agreement provides that the City would consider the creation of a public improvement district to finance the improvements described in a service and assessment plan pursuant to Chapter 372, Texas Local Government Code (the "PID Act") upon request;

WHEREAS, pursuant to the PID Act, the City authorized creation of the Legacy Hills Public Improvement District (the "PID");

WHEREAS, property within the PID will be developed in phases, and assessments for each phase have been or will be levied against the assessed property within such phase to pay the costs of improvements that confer a special benefit on the assessed property within such phase;

WHEREAS, Phase #1A and Phase #1B of the PID will be the first phases to be developed and financed;

WHEREAS, Service and Assessment Plan (as defined herein) for the PID was prepared and reviewed by the staff of the City and/or the administrator of the PID and submitted to the City Council of the City for review;

WHEREAS, based upon the method of apportionment in the Service and Assessment Plan, the City prepared and filed an assessment roll setting forth the assessment to be levied against each parcel of assessed property within Phase #1A-1B of the PID, as provided in Section 372.016 of the PID Act;

WHEREAS, the Service and Assessment Plan provides that the cost of the Phase #1A Improvements and the Phase #1B Improvements, as applicable (collectively, the "Phase #1A-1B Improvements"), as authorized by Section 372.003 of the PID Act and described in the Service and Assessment Plan will be paid by assessments levied against parcels of assessed property located within Phase #1A of the PID (the "Phase #1A Assessments") and by assessments levied against parcels of assessed property located within Phase #1B of the PID (the "Phase #1B Assessments" and, together with the Phase #1A Assessments, the "Assessments"), as applicable, and that following the collection of the Phase #1A Assessments and the Phase #1B Assessments by the City, the Phase #1A Assessment Revenues and the Phase #1B Assessment Revenues will be transferred to the District in accordance with the provisions of this Agreement;

WHEREAS, the City Council of the City adopted the Assessment Ordinance approving the Service and Assessment Plan and levied the Phase #1A Assessments and the Phase #1B Assessments, all as provided in Section 372.017 of the PID Act;

WHEREAS, pursuant to the Assessment Ordinance, the City permitted the Assessments to be paid in installments, fixed the rate of interest on installment payments, established the penalties and interest on delinquent installments, and established the procedure for collection of the Assessments; and the Assessment Ordinance provides the mechanism and procedure that will be utilized to collect and enforce the Assessments in periodic installments;

WHEREAS, the Phase #1A-1B Improvements are authorized improvements of the District pursuant to Section 375.112 of the MMD Act, will benefit the PID, the District and the City, respectively, and upon completion, the Phase #1A-1B Improvements will be conveyed to the District for subsequent conveyance to the City;

WHEREAS, the District is authorized by Section 3986.0302 of the District Legislation to finance the Phase #1A-1B Improvements by contracting with a governmental entity to carry out such financing;

WHEREAS, pursuant to Section 3986.0302(c) of the District Legislation, the implementation of the Phase #1A-1B Improvements is a governmental function or service for the purposes of Chapter 791, Texas Government Code ("Chapter 791"), and therefore, the City is authorized pursuant to Chapter 791 to enter into this Agreement for the provision of the facilities, improvements and services which the City and the District have lawful authority to provide and to cover the expenses necessary to administer, maintain and operate the improvements and facilities;

WHEREAS, the City is further authorized to enter into this Agreement with the District pursuant to Section 375.281 of the MMD Act;

WHEREAS, the District and the City intend to enter into this Agreement pursuant to which the City has agreed to remit all Assessment Revenues to the District to secure the District's issuance of contract revenue bonds, the proceeds of which will be used to finance the construction of the Phase #1A-1B Improvements;

WHEREAS, the District has the authority pursuant to Section 3986.0504 of the District Legislation to issue bonds payable wholly or partly from contract payments to pay for any authorized District purpose;

WHEREAS, on October 6, 2021, the Board of Directors of the District has adopted that certain order (the "Bond Order") authorizing the issuance of the \$13,300,000 North Parkway Municipal Management District No. 1 Special Assessment Contract Revenue Bonds, Series 2021 (Legacy Hills Public Improvement District Phase #1A-1B Improvements) (the "Bonds");

WHEREAS, the terms and conditions of the Bonds, and the pledge of the Assessment Revenues derived from this Agreement while any of the Bonds remain outstanding will be controlled by the provisions of the Indenture, the Bond Order, this Agreement, the Act, and the PID Act;

NOW, THEREFORE, for and in consideration of the mutual covenants hereinafter set forth, the City and the District hereby contract, covenant and agree as follows:

ARTICLE 1 DEFINITIONS

SECTION 1.01. RECITALS. The Parties hereto contract, covenant and agree that all matters set forth in the recitals of this Agreement are accurate and true to the extent permitted by law.

SECTION 1.02. DEFINITIONS. Unless the context requires otherwise, the following terms shall have the meanings hereinafter set forth. Capitalized terms used herein and not otherwise

defined shall have the meanings assigned thereto in the Service and Assessment Plan or the Indenture.

- "Additional Bonds" shall mean the additional parity bonds issued for the purpose of refunding the Bonds and authorized to be issued in accordance with the terms of the Indenture.
- "Administrative Expenses" shall have the meaning assigned to such term in the Service and Assessment Plan.
- "Administrator" shall mean any entity that the City contracts with to administer the Service and Assessment Plan.
- "Agreement" shall mean this instrument as originally executed or as it may from time to time be supplemented or amended by one or more agreements supplemental hereto entered into pursuant to the applicable provisions hereof.
- "Annual Installment" shall have the meaning ascribed to such term in the Service and Assessment Plan.
- "Annual Service Plan Update" shall mean the annual review and update of the Service and Assessment Plan required by the PID Act and the Service and Assessment Plan.
- "Assessed Parcel" shall mean any Parcel within Phase #1A or Phase #1B of the PID, as applicable, against which an Assessment is levied (Assessed Parcel does not include Non-Benefited Property).
- "Assessment Ordinance" shall mean the ordinance authorizing the levy of Assessments by the City and passed and approved by the City Council on October 12, 2021.
- "Assessment Revenues" shall mean, collectively, the Phase #1A Assessment Revenues and the Phase #1B Assessment Revenues.
- "Assessment Rolls" shall mean collectively, the Phase #1A Assessment Roll and the Phase #1B Assessment Roll.
- "Assessments" shall mean, collectively, the Phase #1A Assessments and Phase #1B Assessments.
- "**Bonds**" shall mean the District's Special Assessment Contract Revenue Bonds, Series 2021 (Legacy Hills Public Improvement District Phase #1A-1B Improvements).
- "**Debt**" shall mean any bond, note, or other evidence of indebtedness incurred, entered into, or issued by the City related exclusively to the PID.
- "Delinquent Collection Costs" shall have the meaning set forth in the Service and Assessment Plan.

- "District" shall mean the North Parkway Municipal Management District No. 1.
- "Foreclosure Proceeds" shall mean the proceeds, including interest and penalty interest, received by the City from the enforcement of the Assessments against any Assessed Parcel or Assessed Parcels, whether by foreclosure of lien or otherwise, but excluding and net of all Delinquent Collection Costs.
- "Indenture" shall mean the Indenture of Trust by and between the District and the Trustee and dated as of October 1, 2021, and any supplement or amendment thereto, relating to the Bonds.
- "Non-Benefited Property" shall mean Parcels within the boundaries of Phase #1A-1B of the PID that accrue no special benefit from the Phase #1A-1B Improvements, including Public Property.
- "Parcel" shall mean a property identified by either a tax map identification number assigned by the Collin Central Appraisal District for real property tax purpose, by metes and bounds description, by lot and block number in a final subdivision plat recorded in the Official Public Records of Collin County, or by any other means determined by the City.
 - "Phase #1A" shall have the meaning given to it in the Service and Assessment Plan.
- "Phase #1A Assessment Fund" shall mean the fund to which Phase #1A Assessment Revenues shall be deposited pursuant to this Agreement.
- "Phase #1A Assessment Revenues" shall mean all revenue received and collected by the City from the collection of the Phase #1A Assessments and Annual Installments thereof, including foreclosure proceeds and prepayments.
- "Phase #1A Assessment Roll" shall mean collectively, the Phase #1A Assessment Roll attached as Appendix G to the Service and Assessment Plan or any other assessment roll for each of the Phase #1A Improvements in an amendment or supplement to the Service and Assessment Plan or in an Annual Service Plan Update, and related the Phase #1A Improvements and the Phase #1A Reimbursement Agreement, as updated, modified, or amended from time to time in accordance with the terms of the Service and Assessment Plan and the PID Act.
- "Phase #1A Assessments" shall mean the assessments levied in Phase #1A as provided for in the Assessment Ordinance and in the Service and Assessment Plan, including any supplemental assessments or reallocation of such assessments levied in accordance with Sections 372.019 and 372.020 of the PID Act.
- "Phase #1A Construction, Funding, and Acquisition Agreement" means the Legacy Hills Public Improvement District Phase #1A Construction, Funding, and Acquisition Agreement by and between the District, MM Celina 294, LLC, and the City dated as of October 12, 2021.
- "Phase #1A Improvements" shall have the meaning given to it in the Service and Assessment Plan

- "Phase #1A Reimbursement Agreement" shall mean the Legacy Hills Public Improvement District Phase #1A Reimbursement Agreement by and between the City and the District dated as of October 12, 2021.
 - "Phase #1B" shall have the meaning given to it in the Service and Assessment Plan.
- "Phase #1B Assessment Fund" shall mean the fund to which Phase #1B Assessment Revenues shall be deposited pursuant to this Agreement.
- "Phase #1B Assessment Revenues" shall mean all revenue received and collected by the City from the collection of the Phase #1B Assessments and Annual Installments thereof, including foreclosure proceeds and prepayments.
- "Phase #1B Assessment Roll" shall mean collectively, the Phase #1B Assessment Roll attached as Appendix [H] to the Service and Assessment Plan or any other assessment roll for each of the Phase #1B Improvements in an amendment or supplement to the Service and Assessment Plan or in an Annual Service Plan Update, and related the Phase #1B Improvements and the Phase #1B Reimbursement Agreement, as updated, modified, or amended from time to time in accordance with the terms of the Service and Assessment Plan and the PID Act.
- "Phase #1B Assessments" shall mean the assessments levied in Phase #1B as provided for in the Assessment Ordinance and in the Service and Assessment Plan, including any supplemental assessments or reallocation of such assessments levied in accordance with Sections 372.019 and 372.020 of the PID Act.
- "Phase #1B Construction, Funding, and Acquisition Agreement" means the Legacy Hills Public Improvement District Phase #1B Construction, Funding, and Acquisition Agreement by and between the District, MM Celina 40, LLC, and the City dated as of October 12, 2021.
- "Phase #1B Improvements" shall have the meaning given to it in the Service and Assessment Plan.
- "Phase #1B Reimbursement Agreement" shall mean the Legacy Hills Public Improvement District Phase #1B Reimbursement Agreement by and between the City and the District dated as of October 12, 2021.
 - "Phase #1A-1B Improvements" shall have the meaning given to it in the recitals hereto.
 - "PID" shall mean the Legacy Hills Public Improvement District created by the City.
 - "PID Act" shall mean Chapter 372, Texas Local Government Code, as amended.
- "Public Property" shall mean property, real property, right of way and easements located within the boundaries of the PID that is owned by or irrevocably offered for dedication to the federal government, the State of Texas, Collin County, the City, a school district, a public utility provider or

any other political subdivision or public agency, whether in fee simple, through an easement, or by plat.

"Reimbursement Agreements" shall mean, collectively, the Phase #1A Reimbursement Agreement and the Phase #1B Reimbursement Agreement.

"Service and Assessment Plan" shall mean that certain Legacy Hills Public Improvement District Service and Assessment Plan, approved by the City Council of the City pursuant to the Assessment Ordinance dated October 12, 2021, as amended or updated from time to time, including in any Annual Service Plan Update.

"**Trustee**" shall mean Wilmington Trust, National Association, in its role as Trustee for the Bonds, and its successors and assigns.

ARTICLE I

INCORPORATION OF RECITALS

The RECITALS set forth in the Preamble hereof are incorporated herein and shall have the same force and effect as if set forth in this Article.

ARTICLE II

SCOPE OF AGREEMENT

This Agreement establishes provisions for the District to finance and acquire the Phase #1A-1B Improvements and convey the Phase #1A-1B Improvements to the City (Article III), the apportionment, levying, collection of Assessments on the Assessed Parcels (Article IV), and the pledge of Assessment Revenues to payment of the Bonds (Article V).

ARTICLE III

DISTRICT'S AGREEMENT TO ACQUIRE PHASE #1A-1B IMPROVEMENTS AND ISSUE BONDS

Pursuant to Section 4.1 of the Development Agreement, the District will acquire the Phase #1A Improvements from MM Celina 294, LLC and the Phase #1B Improvements from MM Celina 40, LLC and convey them to the City. The District shall reimburse MM Celina 294, LLC and MM Celina 40, LLC for any advances or, if bond proceeds are available, pay costs of construction using such proceeds of the Bonds.

In accordance with the Development Agreement, the City hereby requests, and the District hereby agrees, that it will proceed, as promptly as it deems practicable, with the financing of Phase #1A-1B Improvements, all in the manner hereinafter described, for the benefit of the City and the District. The District agrees to pursue, as appropriate, the approvals necessary to issue the aggregate principal amount of Bonds to finance the Phase #1A-1B Improvements, to pay costs of issuance, and

to pay Administrative Expenses, if applicable. The District further agrees that it will proceed, as and when appropriate, with the issuance of bonds to refund the Bonds, and to pay all costs of issuance relating to any such refunding bonds.

ARTICLE IV

ASSESSMENTS

Section 4.01 Preliminary Matters.

- (a) The City shall update the Service and Assessment Plan at least once per year in the manner described in the PID Act.
- (b) Assessments on any portion of the Assessed Parcels will bear a direct proportional relationship to and be less than or equal to the special benefit received by such Assessed Parcels from the Phase #1A Improvements and the Phase #1B Improvements, as applicable.
- The City, through its City Manager, may request any additions to the Phase #1A-1B (c) Improvements or any component thereof whenever the City deems such changes to be necessary and appropriate; provided, however, that no such change shall (a) impair the ability of the District to make scheduled principal and interest payments when due on Bonds, (b) reduce the amount of the Assessments or cause the benefit to be received by the Assessed Property from the Phase #1A-1B Improvements to be less than the amount of the Assessments, (c) cause to be included in the Phase #1A-1B Improvements any property not constituting property useful in the performance of the City's powers, projects and purposes, (d) cause the Phase #1A-1B Improvements or any such component thereof to have an estimated useful life materially shorter than the estimated useful life of the Phase #1A-1B Improvements or such component prior to such change, or (e) include any property or improvement not authorized by the PID Act or the Act. Any such change shall be implemented by the City's filing with the District a description of such change and the adoption of an updated Service and Assessment Plan. Upon such filing, the description of the Phase #1A-1B Improvements contained in the Service and Assessment Plan shall be deemed to have been modified in accordance therewith. No such change shall constitute an amendment, change, modification or alteration of this Agreement.
- Section 4.02 <u>Payment of Costs of Phase #1A Improvements and the Phase #1B Improvements</u>. The District and the City hereby agree to review and approve disbursement requests to pay costs of (i) the Phase #1A Improvements consistent with the terms of the Phase #1A Construction, Funding, and Acquisition Agreement and (ii) the Phase #1B Improvements consistent with the terms of the Phase #1B Construction, Funding, and Acquisition Agreement.

Section 4.03 Collection of Assessments.

(a) The City, as authorized by the PID Act and other applicable law, shall continuously collect or cause to be collected Assessments levied pursuant to the Assessment Ordinance and the Service and Assessment Plan during the term of this Agreement in the manner and to the extent permitted or required by the PID Act and any applicable law. The City will not permit a reduction,

abatement, or exemption in the Assessments due on any portion of the Assessed Parcels until the Assessments related to that particular portion of the Assessed Parcels are no longer outstanding, whether as a result of payment in full, defeasance, or otherwise. The City or the Collin County Tax Assessor-Collector (as described below) shall collect the Assessments consistent with the requirements of the PID Act and the City's policies and standard practices applicable to the collection of the City taxes and assessments, as required by law. All Administrative Expenses incurred by the City shall be paid by the District, or by the Trustee on behalf of the District, in accordance with invoices submitted by the City or the Administrator to the District for such purpose, from the Administrative Expense portion of the Annual Installment of the Assessments.

- (b) Notwithstanding anything to the contrary contained herein or in the Service and Assessment Plan, the Phase #1A Assessment Revenues collected annually will be deposited by the City in the Phase #1A Assessment Fund and the Phase #1B Assessment Revenues collected annually will be deposited by the City in the Phase #1B Assessment Fund within seven business days of receipt thereof and used thereafter to pay debt service due on the Bonds and to make other authorized expenditures in accordance with this Agreement, the Service and Assessment Plan, and the PID Act.
- (c) Further notwithstanding anything to the contrary contained herein, the City agrees to use best efforts to contract with Collin County Tax-Assessor Collector for the collection of the Assessments such that the Assessments will be included on the ad valorem tax bill(s) for the Assessed Parcels and will be collected as part of and in the same manner as ad valorem taxes. All Administrative Expenses incurred by the City and the Collin County Tax Assessor-Collector shall be paid by the District, or by the Trustee on behalf of the District, in accordance with invoices submitted by the City or the Administrator to the District for such purpose from the Administrative Expense portion of the Annual Installments of the Assessments.

Section 4.04 Assessment Funds.

- (a) The City shall establish the Phase #1A Assessment Fund and the Phase #1B Assessment Fund. The Phase #1A Assessment Fund and the Phase #1B Assessment Fund shall each be maintained, administered and controlled (including signatory authority) by the City and shall not be commingled with any other funds of the City except as provided herein. The funds in the Phase #1A Assessment Fund and the Phase #1B Assessment Fund shall be dedicated solely to the payment of debt service due on the Bonds, Delinquent Collection Costs, and Administrative Expenses. Funds in the Phase #1A Assessment Fund and the Phase #1B Assessment Fund shall be deposited and disbursed in accordance with this Agreement and the Indenture.
- (b) On or before February 15 of each year, the City shall withdraw (i) from the Phase #1A Assessment Fund an amount equal to all collected and not previously transferred Phase #1A Assessment Revenues and shall pay such aggregate amount to the District and (ii) from the Phase #1B Assessment Fund an amount equal to all collected and not previously transferred Phase #1B Assessment Revenues and shall pay such aggregate amount to the District. Unless otherwise so requested by the District, the District hereby directs the City to deposit such Assessment Revenues, and the City agrees to deposit the Assessment Revenues and any other payment under this

Agreement, on the dates specified herein, with the Trustee in accordance with written instructions delivered to the City by the District.

Section 4.05 <u>Mandatory Prepayment of Bonds from Assessment Prepayments.</u>

- (a) The Bonds shall be subject to mandatory prepayment from any prepaid Assessment as provided in the Indenture.
- (b) The City shall give the District and the Trustee written notice of the receipt by the City of prepaid Assessments within seven business days of such receipt and shall specify in such written notice the date on which such prepaid Assessments will be transferred to the District. The City shall deposit any amount received as a prepayment of a Phase #1A Assessment in the Phase #1A Assessment Fund or as a prepayment of a Phase #1B Assessment in the Phase #1B Assessment Fund within seven business days of receipt thereof and shall transfer such prepayment to the District, for deposit in the District account specified in the manner provided in Section 4.04(b) hereof, within fifteen business days of the City's receipt thereof.
- Section 4.06 Approval of Assessments through Landowner Consent. The owners of the Assessed Parcels ("Owners") will execute one or more "Landowner Consent(s)" (herein so called) in which the Owners approved and accepted the apportionment of Assessments in the Service and Assessment Plan and the levy of the Assessments by the City. The Landowner Consent(s) further (a) evidences that the Assessments are covenants running with the land that will bind any and all current and successor owners of the applicable Assessed Parcels to the Assessments, including applicable penalties and interest thereon, as and when due and payable thereunder, (b) provides that subsequent purchasers of such land take their title subject to and expressly assume the terms and provisions of the Assessments; and (c) provides that the lien created by the levy of the Assessments is a first and prior lien on the Assessed Parcels, subject only to liens for ad valorem taxes of the City, Collin County, school district, special district or other political subdivision, or a lien of the Department of Treasury of the United States of America.
- Section 4.07 <u>Transfer to Trustee Permitted</u>. The District's right, title and interest to the Assessment Revenues shall be the sole and exclusive property of District and no other third party shall have any claim or right to such funds unless the District transfers its rights to the Trustee. The District has the right to convey, transfer, assign, mortgage, pledge, or otherwise encumber, in whole or in part, all or any portion of the District's right, title, or interest under this Agreement including, but not limited to, any right, title or interest of the District in and to payment of the Assessment Revenues to the Trustee for the benefit of the holders of the Bonds.

Section 4.08 Obligation Absolute.

- (a) Neither the faith and credit nor the taxing power of the City, the District, the State of Texas nor any political subdivision or agency thereof is pledged to the payment of the Bonds and the on-going administrative expenses of the District relating to the Bonds.
- (b) The obligation of the City to make the payments required to be made by it pursuant hereto, solely from the sources and in the manner provided herein, is absolute and unconditional, and

until such time as the debt service due on the Bonds and such other payments for Bond-related administrative costs shall have been paid in full, the City shall not discontinue or suspend any unpaid Assessment or dissolve the PID. The City's liability for payment of any funds under this Agreement is limited to payment of funds in the Assessment Fund. The City shall have no obligation to pay funds from any other source including the City's general operating funds.

- Section 4.09 <u>Pledge</u>. Subject only to the provisions of this Agreement permitting the application thereof for the purposes and on the terms and conditions set forth herein, in order to secure the payment of the Bonds in accordance with the provisions of this Agreement, the Act, and the PID Act, the City hereby pledges to the District, and grants thereto a lien on and a security interest in all of the Assessment Revenues. Said pledge shall constitute a first lien on and security interest in such assets, which shall immediately attach to such assets and be effective, binding and enforceable against the City, its successors, purchasers of any of such assets, creditors and all others asserting rights therein, to the extent set forth in, and in accordance with, this Agreement, irrespective of whether those parties have notice of the pledge of, lien on and security interest in such assets and without the need for any physical delivery, recordation, filing or further act.
- Section 4.10 <u>Summary of the City Responsibilities</u>. The City's responsibilities with respect to the Assessments are as specified herein and as follows:
- (a) The City shall have the responsibility for administration, assessment, collection or payment of any amounts (subject to the limitations described herein) as provided in this Agreement, the Assessment Ordinance and the Service and Assessment Plan.
- (b) In addition to the obligations specified herein, the City's obligations with respect to the Assessments are to:
 - (i) Use its best efforts to enter into an agreement with the Collin County Tax Assessor-Collector or other third party to collect the Assessments;
 - (ii) Establish the assessment account provided in the Service and Assessment Plan (referred to herein as the Assessment Fund) to receive the funds collected from Assessments;
 - (iii) Direct the Administrator to take all reasonable efforts to collect Annual Installments and Assessments including foreclosure of any lien securing any delinquent Assessment or Annual Installment thereof as provided in Section 6.01 and Exhibit "A";
 - (iv) Deposit Phase #1A Assessment Revenues into the Phase #1A Assessment Fund;
 - (v) Deposit Phase #1B Assessment Revenues into the Phase #1B Assessment Fund; and
 - (vi) Transfer funds out of the Phase #1A Assessment Fund and the Phase #1B Assessment Fund to the Trustee as provided in this Agreement.

ARTICLE V

ACQUISITION AND CONVEYANCE OF THE PHASE #1A-1B IMPROVEMENTS

Section 5.01 <u>Acquisition and Conveyance of Phase #1A-1B Improvements</u>. When in accordance with applicable City ordinances, the City hereby agrees to accept one or more conveyances from the District, and the District hereby agrees to convey to the City, from time to time, one or more of the Phase #1A-1B Improvements in accordance with the provisions of the Development Agreement and the Reimbursement Agreements. Upon acceptance by the City of Phase #1A-1B Improvements or portion thereof, all right, title and interest in such Phase #1A-1B Improvements or portion thereof shall vest in the City without further action on the part of the City or the District.

ARTICLE VI

REPRESENTATIONS, WARRANTIES, AND COVENANTS; ADDITIONAL AGREEMENTS

Section 6.01 <u>Covenants, Representations and Warranties of the City; Additional Agreements</u>. The City makes the following covenants, representations and warranties and additional agreements for the benefit of the District:

- (a) The City is a home-rule municipal corporation and political subdivision of the State of Texas, duly incorporated, organized and existing under the Constitution and general laws of the State, and has full legal right, power and authority under the PID Act and other applicable law (i) to enter into, execute and deliver this Agreement, (ii) to adopt the Assessment Ordinance, and (iii) to carry out and consummate the transactions contemplated by this Agreement.
- (b) The City shall, to the extent authorized by applicable law, approve all necessary documents and orders required to effectuate the Service and Assessment Plan and Assessment Ordinance.
- (c) The City shall comply with all requirements of the PID Act so as to assure the timely collection of Assessments and the Annual Installments thereof. The City agrees that the basic expected timeline for the collection of Assessments and the anticipated procedures for pursuing the collection of delinquent Assessments is set forth in Exhibit A, which is intended to illustrate the general procedures expected to be followed in enforcing the payment of delinquent Assessments.
- (d) The City shall determine or cause to be determined, in accordance with Exhibit A attached hereto, whether or not any Owners are delinquent in the payment of their Assessments and, if such delinquencies exist, the City shall order and cause to be commenced, substantially as described in Exhibit A, after the determination of such delinquency, and thereafter diligently cause to be prosecuted pursuant to any then-existing contract with the Collin County Tax Assessor-Collector or, if no contract, pursuant to Texas law, an action for the enforcement of the City's assessment liens, an action in court to foreclose the lien of any Assessment or Annual Installment thereof not paid when due.

- (e) The City shall not issue or incur any Debt payable from the Assessments.
- (f) The City shall not initiate proceedings under the PID Act to modify the amount of the Assessments if such modification would adversely affect the security for the Bonds.
- (g) The City shall provide, or cause to be provided to, the District information needed regarding the PID and the Assessments as may be needed for the District's compliance with any continuing disclosure agreement relating to the Bonds, including, but not limited to the information set forth on Exhibit "B" hereto not later than February 15 of each year beginning February 15, 2022 and continuing until the Bonds are no longer outstanding.
- (h) The City shall cause to be provided to the District an opinion of counsel to the City in the form attached hereto as Exhibit "C" not later than two business days prior to the closing of the Bonds.
- (i) Regarding the use or disposition of the Phase #1A-1B Improvements, the City shall not take any action, or fail to take any action, if such action or failure to take such action would adversely affect the exclusion from gross income of interest on the Bonds under section 103 of the Internal Revenue Code of 1986. Without limiting the generality of the foregoing, the City shall comply with the requirements of a federal tax certificate to be provided to the City by the District and, if required by bond counsel to the District, evidence the City's agreement to comply with the provisions of a federal tax certificate related to the City's use of the Phase #1A-1B Improvements.

All representations, covenants and warranties of the City under this Agreement survive the issuance of the Bonds.

Section 6.02 <u>Representations of District</u>. The District makes the following representations for the benefit of the City:

- (a) The District represents that the District is a duly authorized political subdivision of the State, created under authority of Section 59, Article XVI and Sections 52 and 52-a, Article III of the Texas Constitution, and pursuant to the District Legislation has the ability to issue the Bonds.
- (b) The District represents that the District has the power and authority to enter into this Agreement, and has taken all action necessary to cause this Agreement to be executed and delivered, and this Agreement has been duly and validly executed and delivered on behalf of the District.

ARTICLE VII

DEFAULT AND REMEDIES

Section 7.01 Event of Default. The occurrence, from time to time, of any one or more of the following events shall constitute an "Event of Default" under this Agreement:

- (a) A failure by the City to remit any Assessment Revenues to the District when and as the same shall become due and payable to the District in accordance with the provisions of this Agreement.
- (b) Either of the City or the District (a "Party") shall be deemed in default under this Agreement (which shall be deemed a breach hereunder) if such Party fails to materially perform, observe or comply with any of its covenants, agreements or obligations hereunder or breaches or violates any of its representations contained in this Agreement.
- Section 7.02 <u>District Remedies</u>. If an Event of Default shall have occurred and be continuing, the District and the Trustee, either collectively or individually, shall have the right:
- (a) by mandamus, suit, action or proceeding, to compel the City and its officers, agents or employees to perform each and every term, provision and covenant of the City contained in this Agreement, and to require the carrying out of any or all such covenants and agreements of the City and the fulfillment of all duties imposed upon it by this Agreement;
- (b) to the extent permitted by applicable law, by suit, action or proceeding in equity, to enjoin any acts or things which are unlawful, or the violation of any of the rights of the District or the Trustee; or
- (c) to the extent permitted by applicable law, by suit, action or proceeding in any court of competent jurisdiction in Collin County, Texas, to require the City and its officers and employees to account as if it and they were the trustees of an express trust.
- Section 7.03 <u>City Remedies</u>. If an Event of Default shall have occurred and be continuing, the City shall have the right:
- (a) by mandamus, suit, action or proceeding, to compel the District and its officers, agents or employees to perform each and every term, provision and covenant of the District contained in this Agreement, and to require the carrying out of any or all such covenants and agreements of the District and the fulfillment of all duties imposed upon it by this Agreement; or
- (b) to the extent permitted by applicable law, by suit, action or proceeding in equity, to enjoin any acts or things which are unlawful, or the violation of any of the rights of the City.
- Section 7.04 <u>Remedies Not Exclusive</u>. No remedy herein conferred upon or reserved to the City, the District, or the Trustee is intended to be exclusive of any other remedy or remedies, and each and every such remedy, to the extent permitted by law, shall be cumulative and in addition to any other remedy given hereunder or now or hereafter existing at law or in equity or otherwise.
- Section 7.05 <u>Termination of Proceedings</u>. In case any proceedings taken on account of any Event of Default shall have been discontinued or abandoned for any reason or shall have been determined adversely to the party bringing such proceedings, then in every such case, subject to any determination in such proceedings, the parties shall be restored to their former positions and rights

hereunder, severally and respectively, and all rights, remedies, powers and duties of the parties hereto shall continue as though no such proceedings had been taken.

Section 7.06 No Waiver of Default. No delay or omission of the City, the District or the Trustee to exercise any right or power arising upon the occurrence of any default or Event of Default shall impair any such right or power or shall be construed to be a waiver of any such default or Event of Default or an acquiescence therein, and every power and remedy given by this Agreement to the City, the District, or the Trustee may be exercised from time to time and as often as may be deemed expedient.

ARTICLE VIII

GENERAL PROVISIONS

Section 8.01 <u>Term</u>. This Agreement shall terminate upon the later of the payment in full of (i) the outstanding Bonds or (ii) any bonds issued by the District and secured by the Assessment Revenues to be received by the District pursuant to this Agreement, if such bonds are not issued pursuant to the Indenture.

Section 8.02 Notices. Any notice, communication, or disbursement required to be given or made hereunder shall be in writing and shall be given or made by e-mail, hand delivery, overnight courier, or by United States mail, certified or registered mail, return receipt requested, postage prepaid, at the addresses set forth below or at such other addresses as any be specified in writing by any Party hereto to the other parties hereto. Each notice which shall be mailed or delivered in the manner described above shall be deemed sufficiently given, served, sent, and received for all purpose at such time as it is received by the addressee (with return receipt, the delivery receipt or the affidavit of messenger being deemed conclusive evidence of such receipt) at the following addresses:

To the City: Attn: City Manager

City of Celina, Texas

142 N. Ohio

Celina, Texas 75009

Email: jlaumer@celina-tx.gov

With a copy to: Attn: Julie Fort

Messer, Fort & McDonald 6371 Preston Road, Suite 200

Frisco, Texas 75034

Email: julie@txmunicipallaw.com

To the MMD: Attn: Ross Martin

Winstead PC

2728 N. Harwood Street, Suite 500

Dallas, Texas 75201

Email: rmartin@winstead.com

To the Trustee: Wilmington Trust, National Association

15950 North Dallas Parkway

Suite 550

Dallas, Texas 75248 Attn: Regina Velasquez

rvelasquez@wilmingtontrust.com

Section 8.03 <u>Construction of Certain Terms</u>. For all purposes of this Agreement, except as otherwise expressly provided or unless the context otherwise requires, the following rules of construction shall apply:

- (a) Words importing a gender include either gender.
- (b) Words importing the singular include the plural and vice versa.
- (c) A reference to a document includes an amendment, supplement, or addition to, or replacement, substitution, or novation of, that document but, if applicable, only if such amendment, supplement, addition, replacement, substitution, or novation is permitted by and in accordance with that applicable document.
- (d) Any term defined herein by reference to another instrument or document shall continue to have the meaning ascribed thereto whether or not such other instrument or document remains in effect.
- (e) A reference to any Party includes that Party's permitted successors and assigns, if any.
- (f) All references in this Agreement to designated "Articles," "Sections," and other subdivisions are to the designated Articles, Sections, and other subdivisions of this Agreement. All references in this Agreement to "Exhibits" are to the designated Exhibits to this Agreement.
- (g) The words "herein," "hereof," "hereto," "hereby," "hereunder," and other words of similar import refer to this Agreement as a whole and not to the specific Section or provision where such word appears.
- (h) The words "including" and "includes," and words of similar import, are deemed to be followed by the phrase "without limitation."
- (i) Unless the context otherwise requires, a reference to the "Assessed Parcels" or the "Phase #1A-1B Improvements" is deemed to be followed by the phrase "or a portion thereof."
- (j) Every "request," "order," "demand," "direction," "application," "appointment," "notice," "statement," "certificate," "consent," "approval," "waiver," "identification," or similar action under this Agreement by any Party shall, unless the form of such instrument is specifically provided, be in writing duly signed by a duly authorized representative of such Party.

- (k) The Parties hereto acknowledge that each such Party and their respective counsel have participated in the drafting and revision of this Agreement. Accordingly, the Parties agree that any rule of construction that disfavors the drafting Party shall not apply in the interpretation of this Agreement.
- (l) This Agreement and all the terms and provisions hereof shall be liberally construed to effectuate the purposes set forth herein.
- Section 8.04 <u>Titles and Headings</u>. The titles of the Articles, and the headings of the sections of this Agreement are solely for convenience of reference, are not a part of this Agreement, and shall not be deemed to affect the meaning, construction, or effect of any of its provisions.
- Section 8.05 <u>Amendments</u>. This Agreement may be amended, modified, revised or changed by written instrument executed by the Parties.
- Section 8.06 <u>Time</u>. In computing the number of days for purposes of this Agreement, all days will be counted, including Saturdays, Sundays, and legal holidays; however, if the final day of any time period falls on a Saturday, Sunday, or legal holiday, then the final day will be deemed to be the next day that is not a Saturday, Sunday, or legal holiday.
- Section 8.07 <u>Counterparts</u>. This Agreement may be executed in any number of counterparts, each of which will be deemed to be an original, and all of which will together constitute the same instrument.
- Section 8.08 <u>Entire Agreement</u>. This Agreement contains the entire agreement of the Parties.
- Section 8.09 <u>Severability; Waiver</u>. If any provision of this Agreement is illegal, invalid, or unenforceable, under present or future laws, it is the intention of the parties that the remainder of this Agreement not be affected and, in lieu of each illegal, invalid, or unenforceable provision, a provision be added to this Agreement which is legal, valid, and enforceable and is as similar in terms to the illegal, invalid, or enforceable provision as is possible.

Any failure by a Party to insist upon strict performance by the other Party of any material provision of this Agreement will not be deemed a waiver or of any other provision, and such Party may at any time thereafter insist upon strict performance of any and all of the provisions of this Agreement.

Section 8.10 <u>Third Party Beneficiary</u>. The Trustee is a third party beneficiary of this Agreement and is entitled to the rights and benefits hereunder and may enforce the provisions hereof as if the Trustee was a party hereto.

[Signature Page Follows]

IN WITNESS WHEREOF, the Parties hereto acting under authority of their respective governing bodies have caused this Agreement to be duly executed in several counterparts, each of which shall constitute an original.

	THE CITY OF CELINA
Date Approved:	By: Name: Title:
	NORTH PARKWAY MUNICIPAL MANAGEMENT DISTRICT NO. 1
Date Approved:	By: Name: Title:

EXHIBIT "A"

BASIC EXPECTED TIMELINE FOR ASSESSMENT COLLECTIONS AND PURSUIT OF DELINQUENCIES $^{\mathrm{1}}$

<u>Date</u>	Delinquency Clock (Days)	<u>Activity</u>			
January 31	(Duys)	Annual Installments of Assessments are due.			
February 1	1	Annual Installments of Assessments Delinquent if not received.			
February 15	15	The City forwards payment to District for all collections received as of February 15, along with detailed breakdown. Subsequent payments and relevant details will follow monthly thereafter.			
		The City and/or Administrator should be aware of actual and specific delinquencies.			
		District and/or Administrator should be aware if Reserve Fund needs to be utilized for debt service payments on March 1. If there is to be a shortfall, the Trustee and Dissemination Agent should be immediately notified in writing.			
		District and/or Administrator should also be aware if, based on collections, there will be a shortfall for September payment.			
		District and/or Administrator should determine if previously collected surplus funds, if any, plus actual collections will be fully adequate for debt service in March and September.			
		At this point, if total delinquencies are under 5% and if there is adequate funding for March and September payments, no further action is anticipated for collection of Annual Installments of Assessments except that the City and the Administrator, working with the City Attorney or an appropriate designee, will begin process to cure deficiency. For properties delinquent by more than one year or if the delinquency exceeds \$10,000 the matter will be referred for commencement of foreclosure.			
		If there are over 5% delinquencies or if there is inadequate funding in the Pledged Revenue Fund for transfer to the Principal and Interest Account of such amounts as shall be required for the full March and September payments, the collection-foreclosure			

¹ Illustrates anticipated dates and procedures for pursuing the collection of delinquent Annual Installments of Assessments, which dates and procedures are subject to adjustment by the Issuer.

-

properties.

Trustee pays bond interest payments to bondholders.

Reserve Fund payment to Bond Fund may be required if Assessments are below approximately 50% collection rate.

procedure will proceed against all delinquent

District, or the Trustee, on behalf of the District, to notify Dissemination Agent of the occurrence of draw on the Reserve Fund and, following receipt of such notice, Dissemination Agent to notify MSRB of such draw on the Reserve Fund for debt service.

Use of Reserve Fund for debt service payment should trigger commencement of foreclosure on delinquent properties.

The City determines whether any Annual Installments of Assessments are delinquent and, if such delinquencies exist, the City commences as soon as practicable appropriate and legally permissible actions to obtain such delinquent Annual Installments of Assessments.

The City to notify the District, and the District and/or Administrator to notify Dissemination Agent of any delinquencies to be included in the Annual Report.

If any property owner with ownership of property responsible for more than \$10,000 of the Annual Installments of Assessments is delinquent or if a total of delinquencies is over 5%, or if it is expected that Reserve Fund moneys will need to be utilized for either the March or September bond payments, the District shall work with The City Attorney's office, or the appropriate designee, to satisfy payment of all delinquent Annual Installments of Assessments.

Preliminary Foreclosure activity commences, and The City to notify the District. District to notify Trustee and Dissemination Agent of the commencement of preliminary foreclosure activity.

If Trustee has not received Foreclosure Schedule and Plan of Collections, Trustee to request same.

If the City has not provided the District with a Foreclosure Schedule and Plan of Collections, and the District has not provided the Trustee with Foreclosure Schedule and Plan of Collections, and if instructed by the bondholders to begin foreclosure under Section 7.2 of the Indenture, Trustee requests that the District commence foreclosure or provide plan for collection.

July 1 150/151

28/29

March 1

August 15

195/196

The designated lawyers or law firm will be preparing the formal foreclosure documents and will provide periodic updates to the Dissemination Agent for dissemination through the MSRB. The goal for the foreclosure actions is a filing by no later than June 1 (day 121/122).

Foreclosure action to be filed with the court.

City notifies Trustee and Dissemination Agent of Foreclosure filing status in writing. Dissemination Agent notifies bondholders.

If bondholders and Dissemination Agent have not been notified of a foreclosure action, Dissemination Agent will notify the Issuer that it is appropriate to file action.

A committee of not less than twenty-five (25%) of the Owners may request a meeting with the Mayor, the City Manager, or other responsible official of the City to discuss the City's actions in pursuing the repayment of any delinquencies. This would also occur after day 30 if it is apparent that a Reserve Fund draw is required. Further, if delinquencies exceed five percent (5%), Owners may also request a meeting with the City at any time to discuss the City's plan and progress on collection and foreclosure activity. If the City is not diligently proceeding with the foreclosure process, the Owners may seek an action for mandamus or specific performance to direct the City to pursue the collections of delinquent Annual Installments of Assessments.

EXHIBIT "B"

CONTINUING DISCLOSURE INFORMATION

- (i) A copy of any update or amendment to the Service and Assessment Plan, including each Annual Update
- (ii) The aggregate taxable assessed valuation for parcels or lots within Phase #1A-1B of the PID based on the most recent certified tax roll available to the City.
- (iii) With respect to single-family residential lots, until building permits have been issued for parcels or lots representing, in the aggregate, 95% of the total Assessments levied within each of Phase #1A-1B of the PID, such SAP Update shall include the following:
 - (A) The aggregate number of building permits issued with the District;
 - (B) the number of new homes in Phase #1A-1B of the PID for which a certificate of occupancy has been issued during such Fiscal Year; and
 - (C) the aggregate number of new homes within Phase #1A-1B of the PID for which a certificate of occupancy has been issued since filing the initial Annual Issuer Report for Fiscal Year ended September 30, 2021.
- (iv) Listing of any property or property owners in the District representing more than twenty percent (20%) of the levy of Assessments, the amount of the levy of Assessments against such landowners, and the percentage of such Assessments relative to the entire levy of Assessments within the District, all as of the October 1 billing date for the Fiscal Year.
- (v) Collection and delinquency history of the Assessments within Phase #1A-1B of the PID for the past five Fiscal Years, in the following format:

Collection and Delinquent History of Assessments in Phase #1A-1B of the PID

	Collected in			Delinquent	Delinquent	Delinquent	Delinquent	Total
	Fiscal Year	Assessment	Parcels	Amount	Percentage	Amount	Percentage	Assessments
	Ending 9/30	<u>Billed</u>	Levied	as of 3/1	as of 3/1	<u>as of 9/1</u>	as of 9/1	Collected(1)
	20	\$			_	_		\$
(1)	Collected as of	, 20	Includes \$	attribut	able to Prepayments.			

- (vi) Total amount of Prepayments collected, as of the April 1 of the calendar year immediately succeeding such Fiscal Year, in each case with respect to the most recent billing period (generally, October 1 of the preceding calendar year through January 31 of the current calendar year).
- (vii) The amount of delinquent Assessments by Fiscal Year:
 - (A) which are subject to institution of foreclosure proceedings (but as to which such proceedings have not been instituted);

- (B) which are currently subject to foreclosure proceedings which have not been concluded;
- (C) which have been reduced to judgment but not collected;
- (D) which have been reduced to judgment and collected; and
- (E) the result of any foreclosure sales of assessed property within Phase #1A-1B of the PID if such assessed property represents more than one percent (1%) of the total amount of Assessments.

EXHIBIT "C"

FORM OF OPINION OF COUNSEL TO THE CITY

[LETTERHEAD OF MESSER, FORT & MCDONALD, PLLC], 2021

City of Celina, Attn: City Manager 142 N. Ohio Street Celina, Texas 76201 North Parkway Municipal Management District No. 1 c/o Ross Martin 2728 N. Harwood St., Ste. 500 Dallas, Texas 75218

Winstead PC 500 Winstead Building 2728 N. Harwood Street Dallas, Texas 75218

Ladies and Gentlemen:

This firm has acted as special counsel to the City of Celina, Texas (the "City") and are rendering this opinion for limited purposes in connection with the levy of Assessments (as defined herein), the execution of the Reimbursement Agreements (as defined herein) and the execution of an Interlocal Agreement (as defined herein) by the City, a political subdivision of the State of Texas.

The City has formed the "Legacy Hills Public Improvement District" (the "PID") and assessments were levied in certain phases of the PID (the "Assessments") pursuant to Ordinance No. [______] and enacted by the City Council of the City (the "City Council") on October 12, 2021 (the "Bond Ordinance") and pursuant to the provisions of Subchapter A of the Public Improvement District Assessment Act, Chapter 372, Texas Local Government Code, as amended (the "Act") in connection with that certain Phase #1A Reimbursement Agreement and that certain Phase #1B Reimbursement Agreement, each by and between the City and North Parkway Municipal Management District No. 1 (the "District") dated as of October 12, 2021 (the "Reimbursement Agreements"). The City and the District have entered into that certain Interlocal Agreement dated as of October 12, 2021 (the "Interlocal Agreement") pursuant to which the City has agreed to transfer Assessment revenues collected by the City to the District in connection with the District's issuance of its "Contract Revenue Bonds, Series 2021 (Legacy Hills Public Improvement District Phase #1A-1B Improvements)." This opinion is being delivered pursuant to the Interlocal Agreement. Capitalized terms not defined herein shall have the same meanings as in the Interlocal Agreement, unless otherwise stated herein.

In our capacity as special counsel to the City, and for the purposes of rendering this opinion, we have reviewed the following (the "Reviewed Documents"):

(a) Resolution No. 2021-_R (the "Creation Resolution"), enacted by the City Council on September 14, 2021;

(b) The Assessment Ordinance;

(c) That certain "Development, Settlement, and Annexation Agreement" between the City and Dynavest Joint Venture as of September 8, 2020, as amended by the "First Amendment to Development, Settlement, and Annexation Agreement" between the City, the District, and MM Celina 3200, LLC, and by the "Second Amendment to Development, Settlement, and Annexation Agreement" between the City, the District, and MM Celina 3200, LLC (collectively, the "Development Agreement");

(d) The Reimbursement Agreements;

- (e) That certain Legacy Hills Public Improvement District Phase #1A Construction, Funding, and Acquisition Agreement among the City, the District and MM Celina 294, LLC dated October 12, 2021; and
- (f) That certain Legacy Hills Public Improvement District Phase #1B Construction, Funding, and Acquisition Agreement among the City, the District and MM Celina 40, LLC dated October 12, 2021.

In rendering the opinions expressed below, we have, with your concurrence and without any inquiry or other investigation, made and relied upon the following assumptions: (a) the due authorization, execution and delivery of each of the Reviewed Documents by all parties thereto other than the City; (b) the genuineness of all signatures to the Reviewed Documents; (c) the correctness and truthfulness of all the statements of fact contained in the Reviewed Documents; (d) the authenticity of the Reviewed Documents; (e) the conformity to original documents of the Reviewed Documents submitted to us as copies; and (f) the additional assumptions set forth on **Exhibit A** attached to this letter and the exclusions set forth on **Exhibit B** attached to this letter. Our opinions are limited to matters expressly stated herein and no opinion is to be inferred or may be implied beyond the matters expressly stated.

In rendering the opinions set forth below, we have also relied upon: (a) the representations and warranties contained in the Reviewed Documents and (b) the resolutions and other documents of the parties to the Reviewed Documents authorizing or approving the Reviewed Documents (collectively, the "Reliance Materials"). We have not made any independent or other investigation, review, analysis, or inquiry as to any of the facts, matters, circumstances or legal opinions or conclusions contained in the Reviewed Documents or Reliance Materials or the accuracy or completeness thereof. Additionally, we have assumed that none of the Reviewed Documents or Reliance Materials contains any untrue statement of a material fact or omits to state a material fact necessary to make the statements made, in light of the circumstances in which they are made, not misleading. We have not made any examination of any accounting or financial matters, and we express no opinion with respect thereto.

The opinions expressed herein are subject to the correctness in understanding that no beneficiary to this opinion letter may rely on this opinion letter to the extent that such beneficiary or its counsel has actual knowledge of any applicable laws, facts, or circumstances which would make any opinion expressed herein incorrect, subject to question, or require further investigation of any laws, facts or circumstances.

Whenever our opinion or advice with respect to the existence or absence of facts is indicated to be based on our knowledge, we are referring to the actual knowledge of the Messer, Fort & McDonald, PLLC attorneys who have given attention to matters concerning the City during the course of our representation of the City in connection with the Reviewed Documents, which knowledge has been obtained by such attorneys in their capacity as such. In particular, our response does not include matters known to any attorney of our firm in a capacity other than as special counsel to the City. Further, the words "our knowledge," "our actual knowledge" and similar expressions used in this opinion letter are intended to be limited to the actual knowledge of Julie Fort of our firm who have been directly involved in representing the City. We have not undertaken any independent investigation to determine the existence or absence of such facts, and no inference as to our knowledge concerning such facts should be drawn from the fact that such limited representation has been undertaken by us.

Based upon and subject to the foregoing and the additional qualifications and assumptions set forth herein, we are of the opinion that:

- 1. The City is a Texas political subdivision and has all necessary power and authority to enter into and perform its obligations under the Reviewed Documents. The City has taken or obtained all actions, approvals, consents and authorizations required of it by applicable laws in connection with the execution of the Reviewed Documents and the performance of its obligations thereunder.
- 2. To the best of our knowledge, there is no action, suit, proceeding, inquiry or investigation at law or in equity, before or by any court, public board or body, pending, or threatened against the City: (a) affecting the existence of the City or the titles of its officers to their respective offices, (b) in any way questioning the formation or existence of the District, (c) affecting, contesting or seeking to prohibit, restrain or enjoin the delivery of any of the Bonds, or the payment, collection or application of any amounts pledged or to be pledged to pay the principal of and interest on the Bonds, including the Assessments in Phase #1A and in Phase #1B of the District pursuant to the provisions of the Assessment Ordinance and the Service and Assessment Plan referenced therein, (d) contesting or affecting the validity or enforceability or the City's performance of the Reviewed Documents, (e) contesting the exclusion of the interest on the Bonds from federal income taxation, or (f) which may result in any material adverse change relating to the financial condition of the City.
- 3. The Reviewed Documents have been duly authorized, executed and delivered by the City and remain legal, valid and binding obligations of the City enforceable against the City in accordance with their terms. However, the enforceability of the obligations of the City under such Reviewed Documents may be limited or otherwise affected by (a) bankruptcy, insolvency, reorganization, moratorium and other laws affecting the rights of creditors generally, (b) principles of equity, whether considered at law or in equity, or (c) the application of Texas law relating to action by future councils and relating to governmental immunity applicable to governmental entities.
- 4. The performance by the City of the obligations under the Reviewed Documents will not violate any provision of any Federal or Texas constitutional or statutory provision.

- 5. No further consent, approval, authorization, or order of any court or governmental agency or body or official is required to be obtained by the City as a condition precedent to the performance by the City of its obligations under the Reviewed Documents.
- 6. The execution and delivery of the Reviewed Documents and the compliance with the provisions of the Reviewed Documents under the circumstances contemplated thereby, to the best of our knowledge: (a) do not and will not in any material respect conflict with or constitute on the part of the City a breach of or default under any agreement to which the City is a party or by which it is bound, and (b) do not and will not in any material respect conflict with or constitute on the part of the City a violation, breach of or default under any existing law, regulation, court order or consent decree to which the City is subject.

The foregoing opinions are, with your concurrence, predicated on, limited by and qualified in their entirety by the following:

- (a) The foregoing opinions are based on and limited to the laws of the State of Texas, and we render no opinion with respect to the federal laws of the United States or to the laws of any other jurisdiction.
- (b) We express no opinion with respect to the enforceability of provisions of the Reviewed Documents that relate to (i) mediation or arbitration; (ii) limitations or restrictions on, or waiver of, legal or equitable remedies; (iii) indemnity or release; (iv) limitations or restrictions on assignment or transfer of rights, interests or property; (v) the rights or obligations of third parties; (vi) evidentiary standards; (vii) waiver of rights to notice or the obligations of good faith, fair, dealing, diligence or reasonableness; (viii) self-help, subrogation, delay or omission to enforce rights or remedies, contribution or severability; (ix) the availability of specific performance, injunctive relief or any other equitable remedy (regardless of whether such question is considered in a proceeding in equity or at law); (x) fixed, stipulated or liquidated damages; (xi) the making of determinations in the sole and absolute (or similarly described) discretion of a party to the Reviewed Documents; (xii) authorizing any party to exercise any rights other than in accordance with applicable law; (xiii) liability of any party for payment of any amount payable under the Reviewed Documents to the extent such amounts (A) accrue, or are attributable to any period of time, after the termination of any of the Reviewed Documents, (B) allow any other party to recover more than the "benefit of its bargain" or (C) exceed the amount of any party's actual damages; (xiv) rendering inapplicable any otherwise applicable law (other than those laws which by their terms may be rendered inapplicable); (xv) requiring all amendments, waivers and terminations be in writing or requiring disregard of any course of dealing between the parties; (xvi) establishing any obligation of the parties as absolute or unconditional regardless of the occurrence or non-occurrence or existence or non-existence of any event or other state of facts; (xvii) obligations of the parties by reference to and/or incorporation of any provision of any agreement other than the Reviewed Documents, or that consist of or employ provisions (whether operative or definitional) contained in any such other agreement; (xviii) obligating any party to take action it has no legal right to take, or to take or not take an action if taking or failing to take the same would constitute, or aid or abet, a violation of applicable law; (xix) certain agreements of nonsignatories, or obligations of signatories with respect to non-signatories or other persons or entities, whether or not signatories, not under the control of such signatories; (xx) selection of venue; (xxi) modifying the time at which any applicable statute of limitation begins to run or at which any cause of action begins to accrue; (xxii) an exemption from any sales or other taxes; (xiii) disclaiming

or limiting warranties implied by or required pursuant to law; (xxiv) waiving the defense that an adequate remedy at law exists; and (xxv) waiving any suretyship defenses.

- (c) The validity, binding effect, and enforceability of the Reviewed Documents may be limited by (i) applicable bankruptcy, insolvency, reorganization, receivership, moratorium, liquidation, redemption, conservatorship, rearrangement, fraudulent conveyance, or other similar statutes, regulations or laws affecting creditor's rights and remedies generally; (ii) general principles of equity; (iii) judicial discretion; (iv) the exercise by political subdivisions or governmental authorities or corporations acting on their behalf of sovereign or governmental immunity, legislative or governmental powers, police powers, taxing powers, or rights of appropriation; and (v) applicable court decisions relating to a duty or obligation to mitigate damages.
- (d) We express no opinion regarding the effect of the laws of usury or similar laws regarding interest rate limitations on the provisions of the Reviewed Documents.
- (e) We express no opinion with respect to the matters described on $\underline{\text{Exhibit B}}$ attached to this letter.
- (f) The opinions set forth herein are also subject to the qualification that enforceability of the Reviewed Documents may be limited by (i) the provisions of Section 130.002 of the Texas Civil Practice and Remedies Code regarding limitations on indemnifications; (ii) Section 28 of the Texas Property Code regarding prompt payment to contractors and subcontractors; (iii) Section 16.071 of the Texas Civil Practice and Remedies Code regarding the time period for a claimant to give notice of a claim for damages as a condition precedent to the right to sue on a contract; (iv) Section 16.070 of the Texas Civil Practice and Remedies Code regarding permitted contractual limitations on when a claimant may bring suit on a contract; (v) Section 38.02 of the Texas Civil Practice and Remedies Code providing for the notice time period in order for a claimant to recover attorneys' fees; (vi) the "express negligence" and "clear and conspicuous" rules adopted by the Texas Supreme Court, as applied to any indemnity or release provisions in the Reviewed Documents; (vii) Section 35.52 of the Texas Business and Commerce Code; (viii) Section 162.001 et seq. of the Texas Property Code; (ix) Section 302.002 of the Texas Finance Code; (x) Section 28.009 of the Texas Property Code; and (xi) claims of sovereign or governmental immunity by political subdivisions or governmental authorities or corporations acting on their behalf.

We express no opinion as to the laws of any jurisdiction other than the laws of Texas and the laws of the United States of America. The opinions expressed above concern only the effect of the laws (excluding the principles of conflict of laws) of Texas and the United States of America as currently in effect.

We assume there are no material misstatements in the legal opinions delivered by the other parties and entities to this transaction.

This opinion letter has been rendered solely for the benefit of the addressees named above in connection with the transactions described therein, and may not be used, circulated, quoted, relied upon or otherwise referred to for any other purpose or by any other person without our prior written consent. This opinion letter does not constitute a warranty or guarantee or an opinion as to matters of fact and should not be construed or relied upon as such. This opinion letter is as of the date hereof only, and we undertake no, and hereby disclaim any, obligation to advise you of any change in any matter set forth herein.

Very truly yours,

MESSER, FORT & MCDONALD, PLLC JULIE FORT



APPENDIX D FORMS OF REIMBURSEMENT AGREEMENTS



LEGACY HILLS PUBLIC IMPROVEMENT DISTRICT PHASE #1A REIMBURSEMENT AGREEMENT

This Legacy Hills Public Improvement District Phase #1A Reimbursement Agreement (this "Reimbursement Agreement") is executed by and between the CITY OF CELINA, TEXAS (the "City"), and NORTH PARKWAY MUNICIPAL MANAGEMENT DISTRICT NO. 1, a special district created under Sections 52 and 52-a, Article III, and Section 59, Article XVI, Texas Constitution and Chapter 3986, Texas Special District Local Laws Code (the "MMD Act"), formerly known as NORTH CELINA MUNICIPAL MANAGEMENT DISTRICT NO. 3 (the "MMD") (individually referred to as a "Party" and collectively as the "Parties") to be effective October 12, 2021 (the "Effective Date").

RECITALS

WHEREAS, capitalized terms used in this Reimbursement Agreement shall have the meanings given to them in this Reimbursement Agreement or in the *Legacy Hills Public Improvement District Service and Assessment Plan*, dated October 12, 2021, as the same may be amended, supplemented, and updated from time to time (the "SAP") approved by Ordinance No. ______ passed and approved by the City Council on October 12, 2021; and

WHEREAS, on September 14, 2021 the City Council passed and approved Resolution No. 2021-84R authorizing the creation of the Legacy Hills Public Improvement District (the "<u>District</u>") covering approximately 331.531 acres of land described by metes and bounds in said Resolution (the "<u>District Property</u>"); and

WHEREAS, the purpose of the District is to finance public improvements (the "<u>Authorized Improvements</u>") as provided by Chapter 372, Texas Local Government Code, as amended (the "<u>PID Act</u>") that promote the interests of the City and confer a special benefit on the Assessed Property within the District; and

WHEREAS, the District Property is being developed in accordance with that certain Development, Settlement and Annexation Agreement, between the City and Dynavest Joint Venture, a joint venture formed under the laws of the State of Texas with its principal place of business in Dallas, Texas, effective as of September 8, 2020, as amended by the First Amendment to Development, Settlement and Annexation Agreement, between the City, MM Celina 3200, LLC, a Texas limited liability company ("MM Celina 3200"), and the MMD, effective on August 2, 2021, as amended by the Second Amendment to Development, Settlement and Annexation Agreement, between the City, MM Celina 3200, and the MMD, effective as of September 14, 2021, and as may be further amended (the "Development Agreement"); and

WHEREAS, the District Property is being developed in phases, and special assessments for each phase have been or will be levied against the Assessed Property within such phase to pay the costs of Authorized Improvements that confer a special benefit on the Assessed Property within such phase; and

WHEREAS, Phase #1A Improvements (as defined in the SAP) are to be constructed within Phase #1A of the District Property ("Phase #1A"), as described and depicted in the SAP; and

WHEREAS, following construction of the Phase #1A Improvements, MM Celina 294, LLC (the "<u>Developer</u>") will convey to the MMD the completed Phase #1A Improvements and the MMD will dedicate, convey or otherwise provide to the City the completed Phase #1A Improvements, in accordance with the PID and the terms of the Construction Funding Agreement; and

WHEREAS, on September 28, 2021, the City Council passed and approved Resolution No. _____ determining, among other things, the estimated costs of the Phase #1A Improvements; and

WHEREAS, on October 12, 2021, the City Council passed and approved Ordinance No.

(the "Assessment Ordinance") which, among other things, approved the SAP (including the Phase #1A Assessment Roll), levied assessments, and established the dates upon which interest on assessments will begin to accrue and collection of assessments will begin; and

WHEREAS, in addition to approving the SAP, the Assessment Ordinance levied assessments against property within Phase #1A of the District (the "Phase #1A Assessed Property") for the Phase #1A Improvements in accordance with the Phase #1A Assessment Roll attached as Appendix G to the SAP; and

WHEREAS, the City, the MMD, and the Developer have entered into that certain "Legacy Hills Public Improvement District Phase #1A Construction, Funding, and Acquisition Agreement" dated as of October 12, 2021 (the "Construction Funding Agreement") for the construction of the Phase #1A Improvements; and

WHEREAS, the SAP established \$9,718,212 as the portion of the cost of the Phase #1A Improvements to be assessed against the Phase #1A Assessed Property (the "Phase #1A Improvements Costs"); and

WHEREAS, the SAP allocated the Phase #1A Improvements Costs to the Phase #1A Assessed Property, and the SAP contemplated the allocation of the Phase #1A Improvements Costs among the single family residential lots to be created from the subdivision of the Phase #1A Assessed Property; and

WHEREAS, assessments against the Phase #1A Assessed Property ("Phase #1A Assessments") are reflected on the Phase #1A Assessment Roll as approved by the City Council; and

WHEREAS, the SAP and the Assessment Ordinance provide, in part, that an assessment or assessments may be paid in full, and if an assessment is not paid in full, it shall be due and

payable in Annual Installments plus interest for a period of 30 years or until the assessment is paid in full; and

WHEREAS, the Phase #1A Assessment Revenue (as defined in the Interlocal Agreement and Administrative Expenses shall be deposited as required by the PID Act and as directed by this Agreement and the Interlocal Agreement (as defined herein) into an assessment fund created pursuant to the terms of the Interlocal Agreement that is segregated from all other funds of the City (the "Phase #1A Assessment Fund"); and

WHEREAS, the MMD is authorized by Section 3986.0504 and Section 3986.0505 of the MMD Act to issue bonds secured by contract revenues; and

WHEREAS, the Phase #1A Assessment Revenue deposited into the Phase #1A Assessment Fund shall be used transferred to the MMD in accordance with the terms hereof and the terms of the Interlocal Agreement to secure contract revenue bonds by the MMD (the "Contract Revenue Bonds"), the proceeds of which will pay or reimburse the Developer and its assigns for the Phase #1A Improvements Costs advanced by the Developer, in an amount not to exceed \$9,718,212, plus interest; and

WHEREAS, the MMD and the City have entered into that "Interlocal Agreement Between the City of Celina, Texas and North Parkway Municipal Management District No. 1" dated as of October 12, 2021 (the "Interlocal Agreement") pertaining to certain matters related to the Contract Revenue Bonds and the Assessments; and

WHEREAS, the obligations of the City to use the Phase #1A Assessments hereunder is authorized by the PID Act;

NOW, THEREFORE, FOR AND IN CONSIDERATION OF THE MUTUAL COVENANTS OF THE PARTIES SET FORTH IN THIS REIMBURSEMENT AGREEMENT AND FOR VALUABLE CONSIDERATION THE RECEIPT AND ADEQUACY OF WHICH ARE ACKNOWLEDGED, THE PARTIES AGREE AS FOLLOWS:

- 1. The recitals in the "WHEREAS" clauses of this Reimbursement Agreement are true and correct, create obligations of the Parties, and are incorporated as part of this Reimbursement Agreement for all purposes.
- 2. Strictly subject to the terms, conditions, and requirements and solely from the Phase #1A Assessment Revenues as herein provided and in the Interlocal Agreement, the City agrees to pay the MMD, and the MMD shall be entitled to receive from the City, the amount equal to the actual costs of the Phase #1A Improvements paid by the Developer for the Phase #1A Improvements Costs that were within budgeted costs, or authorized overrun costs, that were paid by the Developer and for which a Certification of Payment form has been submitted and approved, pursuant to the Construction Funding Agreement, plus interest on

the unpaid balance in accordance with the terms of this Reimbursement Agreement until September 1, 2051 or the last date on which any bonds issued by the MMD and secured by the Phase #1A Assessments are outstanding (the "Maturity Date"), and which shall be paid to the MMD in a principal amount not to exceed \$9,718,212 (the "Reimbursement Amount"), plus interest accrued, as hereinafter provided. The City has created the Phase #1A Assessment Fund. The Reimbursement Amount is payable from monies to be deposited in the Phase #1A Assessment Fund, as described below:

- a. The Reimbursement Amount is payable solely from the Phase #1A Assessment Revenue received and collected by the City and deposited into the Phase #1A Assessment Fund. The Phase #1A Assessment Revenue shall be received, collected and deposited into the Phase #1A Assessment Fund as provided in the Interlocal Agreement.
- b. The unpaid Reimbursement Amount shall bear simple interest per annum at the rate of _____%. The interest rate has been approved by the City Council and is authorized by the PID Act and was determined based upon the *S&P High Yield Municipal Bond Index*, a daily publication that publishes this interest rate index, which the highest average index rate for tax-exempt bonds reported in the previous month was _____%. The interest rate of 4.50% contained herein complies with Subsections 372.023(e)(1) and (e)(2) of the PID Act.
- 3. The amount of the Reimbursement Amount that has not been paid, plus the interest accrued as described in Section 2(b) above, are collectively, the "Unpaid Balance." The Unpaid Balance is secured by and payable solely from the Phase #1A Assessment Revenue received and collected by the City and deposited into the Phase #1A Assessment Fund. No other City funds, revenue, taxes, or income of any kind shall be used to pay the Unpaid Balance, even if the Unpaid Balance is not paid in full by the Maturity Date. This Reimbursement Agreement shall not, under any circumstances, give rise to or create a charge against the general credit or taxing power of the City or a debt or other obligation of the City payable from any source other than Phase #1A Assessment Revenue received, collected and deposited into the Phase #1A Assessment Fund. The MMD further agrees to look solely to the Phase #1A Assessment Revenue, and not the City's general fund or any other revenues, taxes, income, property, or other funds of the City for reimbursement of the Unpaid Balance. The City covenants that it will comply with the provisions of this Reimbursement Agreement, the Interlocal Agreement, the Construction Funding Agreement, the Development Agreement, and the PID Act, including provisions relating to the administration of the District and the enforcement and collection of taxes and assessments, and all other covenants provided therein. Notwithstanding its collection efforts, if, solely as a result of nonpayment by any owner of any Phase #1A Assessed Parcel, the City fails to receive all or any part of the Phase #1A Assessment Revenue and, as a result, is unable to make transfers from the Phase #1A Assessment Revenue Fund for

- payments to the MMD as required under this Reimbursement Agreement, such failure and inability shall not constitute a Failure or Default by the City under this Reimbursement Agreement.
- 4. The City shall have the right to refund or repay the Unpaid Balance under this Reimbursement Agreement through the issuance of bonds by the City (the "City Bonds"); provided that such City Bonds may not be secured by any portion of the Phase #1A Assessment Revenues unless the City Bonds are issued in an amount sufficient, when combined with any available funds of the MMD to repay the portion of principal of and interest on the Contract Revenue Bonds applicable to the Unpaid Balance (including any accrued interest to the date of redemption thereof). If City Bonds are issued, the net proceeds of such City Bonds shall be used, in accordance with the terms of the indenture of trust relating to the City Bonds.

5. Assignment

- a. This Agreement may only be assigned by the MMD (i) to a trustee in connection with a trust indenture relating to the issuance of the Contract Revenue Bonds as contemplated herein; or (ii) to the Developer as provided in Section 5(b), provided that no such assignment to the Developer may be made while the Contract Revenue Bonds are outstanding. If assigned to the Developer, the Developer has the right to convey, transfer, assign, mortgage, pledge, or otherwise encumber, in whole or in part without the consent of (but with written notice to) the City and the MMD, the Developer's right, title, or interest under this Reimbursement Agreement including, but not limited to, any right, title, or interest of the Developer in and to payment of the Unpaid Balance (any of the foregoing, a "Transfer," and the person or entity to whom the Transfer is made, a "Transferee"). Notwithstanding the foregoing, however, no Transfer shall be effective until five days after notice of the Transfer is received by the City, including for each Transferee the information required by Section 9 below. The City may rely on any notice of a Transfer received from the Developer without obligation to investigate or confirm the validity or occurrence of such Transfer.
- b. The MMD and the City have entered into this Reimbursement Agreement for the sole purpose of the MMD's issuance of the Contract Revenue Bonds by February 15, 2022. This Agreement is a contract to which the MMD is a party and such assigned Phase #1A Assessment Revenue shall be provided as contract revenues, as outlined herein and the Interlocal Agreement, to secure the payment of debt service for the Contract Revenue Bonds issued by MMD pursuant to the MMD Act and in order to reimburse the Developer for costs of the Phase #1A Improvements paid for by the Developer. If the MMD does not issue the Contract Revenue Bonds by February 15, 2022, the City and the MMD agree to terminate the Interlocal Agreement, and the MMD shall (i) assign all rights, title, and interest to this

Reimbursement Agreement to the Developer within three (3) business days of the Developer's request, and (ii) the MMD shall have no claim to amounts collected in the Phase #1A Assessment Fund and shall not be obligated to issue the Contract Revenue Bonds. Upon such Assignment, the MMD shall no longer be a party to this Agreement, and the City and the Developer shall enter into any amendments or amendments and restatements to this Reimbursement Agreement necessary to effect payment of the Unpaid Balance to the Developer.

- 6. **Issuance of Contract Revenue Bonds by the MMD.** The Interlocal Agreement describes the issuance of the Contract Revenue Bonds by the MMD and provides:
 - (i) The obligation of the City to pledge the Phase #1A Assessment Revenue to the MMD and the MMD's obligation to issue contract revenue bonds secured by the pledge of the Phase #1A Assessment Revenue, and any conditions relating thereto;
 - (ii) City, Administrator, MMD, and bond trustee responsibilities with respect to the deposit, use, and investment of Phase #1A Assessment Revenue, including annual installments, prepayments of Phase #1A Assessment Revenue and foreclosure proceeds (net of delinquency costs);
 - (iii) The method and timing of payment of Administrative Expenses from that portion of the Phase #1A Assessment Revenue that is budgeted to pay Administrative Expenses;
 - (iv) City, Administrator, MMD, and bond trustee responsibilities with respect to the billing and collection procedures for the Assessments, enforcement of the Assessments, and the collection of delinquent Assessments or annual installments, and the timing thereof;
 - (v) The procedures for disbursement of bond proceeds for Costs of the Phase #1A Improvements;
 - (vi) The timing for termination of assignment of the Phase #1A Assessment Revenue and procedures related thereto;
 - (vii) The events of default under the Interlocal Agreement and remedies available to the parties; and
 - (viii) Any other provisions deemed necessary to fully evidence and secure the pledge of the assigned Phase #1A Assessment Revenue to payment of the Contract Revenue Bonds, to conform to procedures and terms in a related trust indenture, or to obtain Attorney General approval of such Contract Revenue Bonds.
- 7. The obligations of the City under this Reimbursement Agreement are non-recourse and payable only from the Phase #1A Assessment Fund and such obligations do not create a debt or other obligation payable from any other City revenues, taxes, income, or property. None of the City or any of its elected or appointed officials or any of its officers or

- employees shall incur any liability hereunder to the MMD or any other party in their individual capacities by reason of this Reimbursement Agreement or their acts or omissions under this Reimbursement Agreement.
- 8. Nothing in this Reimbursement Agreement is intended to constitute a waiver by the City of any remedy the City may otherwise have outside this Reimbursement Agreement against the MMD, any Transferee, or any other person or entity involved in the design, construction or installation of the Phase #1A Improvements. Nothing herein shall be constructed, nor is intended, to affect the City's or MMD's rights and duties to perform their respective obligations under other agreements, regulations and ordinances.
- 9. This Reimbursement Agreement is being executed and delivered, and is intended to be performed in the State of Texas. Except to the extent that the laws of the United States may apply to the terms hereof, the substantive laws of the State of Texas shall govern the validity, construction, enforcement, and interpretation of this Reimbursement Agreement. In the event of a dispute involving this Reimbursement Agreement, venue for such dispute shall lie in any court of competent jurisdiction in Collin County, Texas.
- 10. Any notice required or contemplated by this Reimbursement Agreement shall be signed by or on behalf of the Party giving the Notice, and shall be deemed effective as follows: (i) when delivered by a national company such as FedEx or UPS with evidence of delivery signed by any person at the delivery address regardless of whether such person was the named addressee; or (ii) 72 hours after the notice was deposited with the United States Postal Service, Certified Mail, Return Receipt Requested. Any Party may change its address by delivering written notice of such change in accordance with this section. All Notices given pursuant to this Section shall be addressed as follows:

To the City: Attn: City Manager

City of Celina, Texas

142 N. Ohio

Celina, Texas 75009

With a copy to: Attn: Julie Fort

Messer, Fort & McDonald 6371 Preston Road, Suite 200

Frisco, Texas 75034

And to: Attn: Robert Dransfield

Norton Rose Fulbright US LLP 2200 Ross Avenue, Suite 3600

Dallas, Texas 75201

To the MMD: Attn: Ross Martin

Winstead PC

2728 N. Harwood Street, Suite 500

Dallas, Texas 75201 Email: rmartin@winstead.com

11. Notwithstanding anything herein to the contrary, nothing herein shall otherwise authorize or permit the use by the City of the Phase #1A Assessments contrary to the provisions of the PID Act.

12. Remedies:

- a. If either Party fails to perform an obligation imposed on such Party by this Reimbursement Agreement (a "Failure") and such Failure is not cured after written notice and the expiration of the cure periods provided in this section, then such Failure shall constitute a "Default." Upon the occurrence of a Failure by a nonperforming Party, the other Party shall notify the non-performing Party and all Transferees of the non-performing Party in writing specifying in reasonable detail the nature of the Failure. The non-performing Party to whom notice of a Failure is given shall have at least 30 days from receipt of the notice within which to cure the Failure; however, if the Failure cannot reasonably be cured within 30 days and the non-performing Party has diligently pursued a cure within such 30-day period and has provided written notice to the other Party that additional time is needed, then the cure period shall be extended for an additional 30 day period so long as the nonperforming Party is diligently pursuing a cure. Any Transferee shall have the same rights as the Developer to enforce the obligations of the City under this Reimbursement Agreement and shall also have the right, but not the obligation, to cure any alleged Failure by the Developer within the same time periods that are provided to the Developer. The election by a Transferee to cure a Failure by the Developer shall constitute a cure by the Developer but shall not obligate the Transferee to be bound by this Reimbursement Agreement with respect to Developer obligations under this Reimbursement Agreement unless the Transferee agrees to be bound.
- b. If the MMD is in Default, the City shall have available all remedies at law or in equity, provided that no Default by the MMD shall: (1) affect the obligations of the City to use the amounts transferred to the Phase #1A Assessment Fund as provided in Sections 2 and 3 of this Reimbursement Agreement; or (2) entitle the City to terminate this Reimbursement Agreement.
- c. If the City is in Default, the MMD's sole and exclusive remedies shall be to: (1) seek a writ of mandamus to compel performance by the City; or (2) seek specific enforcement of this Reimbursement Agreement.

- 13. The failure by a Party to insist upon the strict performance of any provision of this Reimbursement Agreement by the other Party, or the failure by a Party to exercise its rights upon a Default by the other Party shall not constitute a waiver of such Party's right to insist and demand strict compliance by such other Party with the provisions of this Reimbursement Agreement.
- 14. The City does not waive or surrender any of its governmental powers, immunities, or rights except to the extent permitted by law and necessary to allow the MMD to enforce its remedies under this Reimbursement Agreement.
- 15. Nothing in this Reimbursement Agreement, express or implied, is intended to or shall be construed to confer upon or to give to any person or entity other than the City and the MMD any rights, remedies, or claims under or by reason of this Reimbursement Agreement, and all covenants, conditions, promises, and agreements in this Reimbursement Agreement shall be for the sole and exclusive benefit of the City and the MMD.
- 16. The Parties acknowledge that each has been actively involved in negotiating this Reimbursement Agreement. Accordingly, the rule of construction that any ambiguities are to be resolved against the drafting Party will not apply to interpreting this Reimbursement Agreement. In the event of any dispute over the meaning or application of any provision of this Reimbursement Agreement, the provision will be interpreted fairly and reasonably and neither more strongly for nor against any Party, regardless of which Party originally drafted the provision.
- 17. In this Reimbursement Agreement, time is of the essence and compliance with the times for performance herein is required.
- 18. The City represents and warrants that this Reimbursement Agreement has been approved by official action by the City Council of the City in accordance with all applicable public notice requirements (including, but not limited to, notices required by the Texas Open Meetings Act) and that the individual executing this Reimbursement Agreement on behalf of the City has been duly authorized to do so. The MMD represents and warrants that this Reimbursement Agreement has been approved by appropriate action of the MMD, and that the individual executing this Reimbursement Agreement on behalf of the MMD has been duly authorized to do so. Each Party respectively acknowledges and agrees that this Reimbursement Agreement is binding upon such Party and is enforceable against such Party, in accordance with its terms and conditions and to the extent provided by law.
- 19. This Reimbursement Agreement constitutes the entire agreement between the Parties and supersedes all prior agreements, whether oral or written, covering the subject matter of this Reimbursement Agreement. This Reimbursement Agreement shall not be modified or amended except in writing signed by the Parties. If any provision of this Reimbursement Agreement is determined by a court of competent jurisdiction to be unenforceable for any

- reason, then: (a) such unenforceable provision shall be deleted from this Reimbursement Agreement; (b) the unenforceable provision shall, to the extent possible and upon mutual agreement of the parties, be rewritten to be enforceable and to give effect to the intent of the Parties; and (c) the remainder of this Reimbursement Agreement shall remain in full force and effect and shall be interpreted to give effect to the intent of the Parties.
- 20. This Reimbursement Agreement may be executed in any number of counterparts, each of which shall be deemed an original.
- 21. The Parties agree that at any time after execution of this Reimbursement Agreement, they will, upon request of another Party, execute and deliver such further documents and do such further acts and things as the other Party may reasonably request in order to effectuate the terms of this Reimbursement Agreement. This provision shall not be construed as limiting or otherwise hindering the legislative discretion of the City Council seated at the time that this Reimbursement Agreement is executed or any future City Council.
- 22. The term of this Reimbursement Agreement is thirty (30) years, or until the Unpaid Balance is paid in full, whichever occurs first.
- 23. Each Party shall use good faith, due diligence and reasonable care in the performance of its respective obligations under this Reimbursement Agreement, and time shall be of the essence in such performance; however, in the event a Party is unable, due to force majeure, to perform its obligations under this Reimbursement Agreement, then the obligations affected by the force majeure shall be temporarily suspended. Within three (3) business days after the occurrence of a force majeure, the Party claiming the right to temporarily suspend its performance, shall give Notice to all the Parties, including a detailed explanation of the force majeure and a description of the action that will be taken to remedy the force majeure and resume full performance at the earliest possible time. The term "force majeure" shall include events or circumstances that are not within the reasonable control of Party whose performance is suspended and that could not have been avoided by such Party with the good faith exercise of good faith, due diligence and reasonable care.

[SIGNATURE PAGES TO FOLLOW]

Executed by MMD and City to be effective	e on the Effective Date.
ATTEST:	CITY OF CELINA
Vicki Tarrant, City Secretary	Mindy Koehne, Mayor Pro-Tem

[Signature Page for Legacy Hills PID Phase #1A Reimbursement Agreement]

MMD:	
	NORTH PARKWAY MUNICIPAL MANAGEMENT DISTRICT NO. 1
	By: Name: Greg Leveling
	Its: President
ATTEST:	
By:	
Robert Klarer, Secretary	

[Signature Page for Legacy Hills PID Phase #1A Reimbursement Agreement]

LEGACY HILLS PUBLIC IMPROVEMENT DISTRICT PHASE #1B REIMBURSEMENT AGREEMENT

This Legacy Hills Public Improvement District Phase #1B Reimbursement Agreement (this "Reimbursement Agreement") is executed by and between the CITY OF CELINA, TEXAS (the "City"), and NORTH PARKWAY MUNICIPAL MANAGEMENT DISTRICT NO. 1, a special district created under Sections 52 and 52-a, Article III, and Section 59, Article XVI, Texas Constitution and Chapter 3986, Texas Special District Local Laws Code (the "MMD Act"), formerly known as NORTH CELINA MUNICIPAL MANAGEMENT DISTRICT NO. 3 (the "MMD") (individually referred to as a "Party" and collectively as the "Parties") to be effective October 12, 2021 (the "Effective Date").

RECITALS

WHEREAS, capitalized terms used in this Reimbursement Agreement shall have the meanings given to them in this Reimbursement Agreement or in the *Legacy Hills Public Improvement District Service and Assessment Plan*, dated October 12, 2021, as the same may be amended, supplemented, and updated from time to time (the "SAP") approved by Ordinance No. ______ passed and approved by the City Council on October 12, 2021; and

WHEREAS, on September 14, 2021 the City Council passed and approved Resolution No. 2021-84R authorizing the creation of the Legacy Hills Public Improvement District (the "<u>District</u>") covering approximately 331.531 acres of land described by metes and bounds in said Resolution (the "<u>District Property</u>"); and

WHEREAS, the purpose of the District is to finance public improvements (the "<u>Authorized Improvements</u>") as provided by Chapter 372, Texas Local Government Code, as amended (the "<u>PID Act</u>") that promote the interests of the City and confer a special benefit on the Assessed Property within the District; and

WHEREAS, the District Property is being developed in accordance with that certain Development, Settlement and Annexation Agreement, between the City and Dynavest Joint Venture, a joint venture formed under the laws of the State of Texas with its principal place of business in Dallas, Texas, effective as of September 8, 2020, as amended by the First Amendment to Development, Settlement and Annexation Agreement, between the City, MM Celina 3200, LLC, a Texas limited liability company ("MM Celina 3200"), and the MMD, effective on August 2, 2021, as amended by the Second Amendment to Development, Settlement and Annexation Agreement, between the City, MM Celina 3200, and the MMD, effective as of September 14, 2021, and as may be further amended (the "Development Agreement"); and

WHEREAS, the District Property is being developed in phases, and special assessments for each phase have been or will be levied against the Assessed Property within such phase to pay the costs of Authorized Improvements that confer a special benefit on the Assessed Property within such phase; and

- **WHEREAS**, Phase #1B Improvements (as defined in the SAP) are to be constructed within Phase #1B of the District Property ("Phase #1B"), as described and depicted in the SAP; and
- WHEREAS, following construction of the Phase #1B Improvements, MM Celina 40, LLC (the "<u>Developer</u>") will convey to the MMD the completed Phase #1B Improvements and the MMD will dedicate, convey or otherwise provide to the City the completed Phase #1B Improvements, in accordance with the PID and the terms of the Construction Funding Agreement; and
- WHEREAS, on September 28, 2021, the City Council passed and approved Resolution No. _____ determining, among other things, the estimated costs of the Phase #1B Improvements; and
- WHEREAS, on October 12, 2021, the City Council passed and approved Ordinance No.

 (the "Assessment Ordinance") which, among other things, approved the SAP (including the Phase #1B Assessment Roll), levied assessments, and established the dates upon which interest on assessments will begin to accrue and collection of assessments will begin; and
- **WHEREAS**, in addition to approving the SAP, the Assessment Ordinance levied assessments against property within Phase #1B of the District (the "<u>Phase #1B Assessed Property</u>") for the Phase #1B Improvements in accordance with the Phase #1B Assessment Roll attached as Appendix H to the SAP; and
- **WHEREAS**, the City, the MMD, and the Developer have entered into that certain "Legacy Hills Public Improvement District Phase #1B Construction, Funding, and Acquisition Agreement" dated as of October 12, 2021 (the "Construction Funding Agreement") for the construction of the Phase #1B Improvements; and
- **WHEREAS,** the SAP established \$3,581,788 as the portion of the cost of the Phase #1B Improvements to be assessed against the Phase #1B Assessed Property (the "Phase #1B Improvements Costs"); and
- WHEREAS, the SAP allocated the Phase #1B Improvements Costs to the Phase #1B Assessed Property, and the SAP contemplated the allocation of the Phase #1B Improvements Costs among the single family residential lots to be created from the subdivision of the Phase #1B Assessed Property; and
- WHEREAS, assessments against the Phase #1B Assessed Property ("Phase #1B Assessments") are reflected on the Phase #1B Assessment Roll as approved by the City Council; and
- WHEREAS, the SAP and the Assessment Ordinance provide, in part, that an assessment or assessments may be paid in full, and if an assessment is not paid in full, it shall be due and payable in Annual Installments plus interest for a period of 30 years or until the assessment is paid in full; and

WHEREAS, the Phase #1B Assessment Revenue (as defined in the Interlocal Agreement and Administrative Expenses shall be deposited as required by the PID Act and as directed by this Agreement and the Interlocal Agreement (as defined herein) into an assessment fund created pursuant to the terms of the Interlocal Agreement that is segregated from all other funds of the City (the "Phase #1B Assessment Fund"); and

WHEREAS, the MMD is authorized by Section 3986.0504 and Section 3986.0505 of the MMD Act to issue bonds secured by contract revenues; and

WHEREAS, the Phase #1B Assessment Revenue deposited into the Phase #1B Assessment Fund shall be used transferred to the MMD in accordance with the terms hereof and the terms of the Interlocal Agreement to secure contract revenue bonds by the MMD (the "Contract Revenue Bonds"), the proceeds of which will pay or reimburse the Developer and its assigns for the Phase #1B Improvements Costs advanced by the Developer, in an amount not to exceed \$3,581,788, plus interest; and

WHEREAS, the MMD and the City have entered into that "Interlocal Agreement Between the City of Celina, Texas and North Parkway Municipal Management District No. 1" dated as of October 12, 2021 (the "Interlocal Agreement") pertaining to certain matters related to the Contract Revenue Bonds and the Assessments; and

WHEREAS, the obligations of the City to use the Phase #1B Assessments hereunder is authorized by the PID Act;

NOW, THEREFORE, FOR AND IN CONSIDERATION OF THE MUTUAL COVENANTS OF THE PARTIES SET FORTH IN THIS REIMBURSEMENT AGREEMENT AND FOR VALUABLE CONSIDERATION THE RECEIPT AND ADEQUACY OF WHICH ARE ACKNOWLEDGED, THE PARTIES AGREE AS FOLLOWS:

- 1. The recitals in the "WHEREAS" clauses of this Reimbursement Agreement are true and correct, create obligations of the Parties, and are incorporated as part of this Reimbursement Agreement for all purposes.
- 2. Strictly subject to the terms, conditions, and requirements and solely from the Phase #1B Assessment Revenues as herein provided and in the Interlocal Agreement, the City agrees to pay the MMD, and the MMD shall be entitled to receive from the City, the amount equal to the actual costs of the Phase #1B Improvements paid by the Developer for the Phase #1B Improvements Costs that were within budgeted costs, or authorized overrun costs, that were paid by the Developer and for which a Certification of Payment form has been submitted and approved, pursuant to the Construction Funding Agreement, plus interest on the unpaid balance in accordance with the terms of this Reimbursement Agreement until September 1, 2051 or the last date on which any bonds issued by the MMD and secured by the Phase #1B Assessments are outstanding (the "Maturity Date"), and which shall be paid

to the MMD in a principal amount not to exceed \$3,581,788 (the "Reimbursement Amount"), plus interest accrued, as hereinafter provided. The City has created the Phase #1B Assessment Fund. The Reimbursement Amount is payable from monies to be deposited in the Phase #1B Assessment Fund, as described below:

- a. The Reimbursement Amount is payable solely from the Phase #1B Assessment Revenue received and collected by the City and deposited into the Phase #1B Assessment Fund. The Phase #1B Assessment Revenue shall be received, collected and deposited into the Phase #1B Assessment Fund as provided in the Interlocal Agreement.
- b. The unpaid Reimbursement Amount shall bear simple interest per annum at the rate of _____%. The interest rate has been approved by the City Council and is authorized by the PID Act and was determined based upon the *S&P High Yield Municipal Bond Index*, a daily publication that publishes this interest rate index, which the highest average index rate for tax-exempt bonds reported in the previous month was _____%. The interest rate of 4.50% contained herein complies with Subsections 372.023(e)(1) and (e)(2) of the PID Act.
- 3. The amount of the Reimbursement Amount that has not been paid, plus the interest accrued as described in Section 2(b) above, are collectively, the "Unpaid Balance." The Unpaid Balance is secured by and payable solely from the Phase #1B Assessment Revenue received and collected by the City and deposited into the Phase #1B Assessment Fund. No other City funds, revenue, taxes, or income of any kind shall be used to pay the Unpaid Balance, even if the Unpaid Balance is not paid in full by the Maturity Date. This Reimbursement Agreement shall not, under any circumstances, give rise to or create a charge against the general credit or taxing power of the City or a debt or other obligation of the City payable from any source other than Phase #1B Assessment Revenue received, collected and deposited into the Phase #1B Assessment Fund. The MMD further agrees to look solely to the Phase #1B Assessment Revenue, and not the City's general fund or any other revenues, taxes, income, property, or other funds of the City for reimbursement of the Unpaid Balance. The City covenants that it will comply with the provisions of this Reimbursement Agreement, the Interlocal Agreement, the Construction Funding Agreement, the Development Agreement, and the PID Act, including provisions relating to the administration of the District and the enforcement and collection of taxes and assessments, and all other covenants provided therein. Notwithstanding its collection efforts, if, solely as a result of nonpayment by any owner of any Phase #1B Assessed Parcel, the City fails to receive all or any part of the Phase #1B Assessment Revenue and, as a result, is unable to make transfers from the Phase #1B Assessment Revenue Fund for payments to the MMD as required under this Reimbursement Agreement, such failure and inability shall not constitute a Failure or Default by the City under this Reimbursement Agreement.

4. The City shall have the right to refund or repay the Unpaid Balance under this Reimbursement Agreement through the issuance of bonds by the City (the "City Bonds"); provided that such City Bonds may not be secured by any portion of the Phase #1B Assessment Revenues unless the City Bonds are issued in an amount sufficient, when combined with any available funds of the MMD to repay the portion of principal of and interest on the Contract Revenue Bonds applicable to the Unpaid Balance (including any accrued interest to the date of redemption thereof). If City Bonds are issued, the net proceeds of such City Bonds shall be used, in accordance with the terms of the indenture of trust relating to the City Bonds.

5. Assignment

- a. This Agreement may only be assigned by the MMD (i) to a trustee in connection with a trust indenture relating to the issuance of the Contract Revenue Bonds as contemplated herein; or (ii) to the Developer as provided in Section 5(b), provided that no such assignment to the Developer may be made while the Contract Revenue Bonds are outstanding. If assigned to the Developer, the Developer has the right to convey, transfer, assign, mortgage, pledge, or otherwise encumber, in whole or in part without the consent of (but with written notice to) the City and the MMD, the Developer's right, title, or interest under this Reimbursement Agreement including, but not limited to, any right, title, or interest of the Developer in and to payment of the Unpaid Balance (any of the foregoing, a "Transfer," and the person or entity to whom the Transfer is made, a "Transferee"). Notwithstanding the foregoing, however, no Transfer shall be effective until five days after notice of the Transfer is received by the City, including for each Transferee the information required by Section 9 below. The City may rely on any notice of a Transfer received from the Developer without obligation to investigate or confirm the validity or occurrence of such Transfer.
- b. The MMD and the City have entered into this Reimbursement Agreement for the sole purpose of the MMD's issuance of the Contract Revenue Bonds by February 15, 2022. This Agreement is a contract to which the MMD is a party and such assigned Phase #1B Assessment Revenue shall be provided as contract revenues, as outlined herein and the Interlocal Agreement, to secure the payment of debt service for the Contract Revenue Bonds issued by MMD pursuant to the MMD Act and in order to reimburse the Developer for costs of the Phase #1B Improvements paid for by the Developer. If the MMD does not issue the Contract Revenue Bonds by February 15, 2022, the City and the MMD agree to terminate the Interlocal Agreement, and the MMD shall (i) assign all rights, title, and interest to this Reimbursement Agreement to the Developer within three (3) business days of the Developer's request, and (ii) the MMD shall have no claim to amounts collected in the Phase #1B Assessment Fund and shall not be obligated to issue the Contract Revenue Bonds. Upon such Assignment, the MMD shall no longer be a party to

this Agreement, and the City and the Developer shall enter into any amendments or amendments and restatements to this Reimbursement Agreement necessary to effect payment of the Unpaid Balance to the Developer.

- 6. **Issuance of Contract Revenue Bonds by the MMD.** The Interlocal Agreement describes the issuance of the Contract Revenue Bonds by the MMD and provides:
 - (i) The obligation of the City to pledge the Phase #1B Assessment Revenue to the MMD and the MMD's obligation to issue contract revenue bonds secured by the pledge of the Phase #1B Assessment Revenue, and any conditions relating thereto;
 - (ii) City, Administrator, MMD, and bond trustee responsibilities with respect to the deposit, use, and investment of Phase #1B Assessment Revenue, including annual installments, prepayments of Phase #1B Assessment Revenue and foreclosure proceeds (net of delinquency costs);
 - (iii) The method and timing of payment of Administrative Expenses from that portion of the Phase #1B Assessment Revenue that is budgeted to pay Administrative Expenses;
 - (iv) City, Administrator, MMD, and bond trustee responsibilities with respect to the billing and collection procedures for the Assessments, enforcement of the Assessments, and the collection of delinquent Assessments or annual installments, and the timing thereof;
 - (v) The procedures for disbursement of bond proceeds for Costs of the Phase #1B Improvements;
 - (vi) The timing for termination of assignment of the Phase #1B Assessment Revenue and procedures related thereto;
 - (vii) The events of default under the Interlocal Agreement and remedies available to the parties; and
 - (viii) Any other provisions deemed necessary to fully evidence and secure the pledge of the assigned Phase #1B Assessment Revenue to payment of the Contract Revenue Bonds, to conform to procedures and terms in a related trust indenture, or to obtain Attorney General approval of such Contract Revenue Bonds.
- 7. The obligations of the City under this Reimbursement Agreement are non-recourse and payable only from the Phase #1B Assessment Fund and such obligations do not create a debt or other obligation payable from any other City revenues, taxes, income, or property. None of the City or any of its elected or appointed officials or any of its officers or employees shall incur any liability hereunder to the MMD or any other party in their individual capacities by reason of this Reimbursement Agreement or their acts or omissions under this Reimbursement Agreement.

- 8. Nothing in this Reimbursement Agreement is intended to constitute a waiver by the City of any remedy the City may otherwise have outside this Reimbursement Agreement against the MMD, any Transferee, or any other person or entity involved in the design, construction or installation of the Phase #1B Improvements. Nothing herein shall be constructed, nor is intended, to affect the City's or MMD's rights and duties to perform their respective obligations under other agreements, regulations and ordinances.
- 9. This Reimbursement Agreement is being executed and delivered, and is intended to be performed in the State of Texas. Except to the extent that the laws of the United States may apply to the terms hereof, the substantive laws of the State of Texas shall govern the validity, construction, enforcement, and interpretation of this Reimbursement Agreement. In the event of a dispute involving this Reimbursement Agreement, venue for such dispute shall lie in any court of competent jurisdiction in Collin County, Texas.
- 10. Any notice required or contemplated by this Reimbursement Agreement shall be signed by or on behalf of the Party giving the Notice, and shall be deemed effective as follows: (i) when delivered by a national company such as FedEx or UPS with evidence of delivery signed by any person at the delivery address regardless of whether such person was the named addressee; or (ii) 72 hours after the notice was deposited with the United States Postal Service, Certified Mail, Return Receipt Requested. Any Party may change its address by delivering written notice of such change in accordance with this section. All Notices given pursuant to this Section shall be addressed as follows:

To the City: Attn: City Manager

City of Celina, Texas

142 N. Ohio

Celina, Texas 75009

With a copy to: Attn: Julie Fort

Messer, Fort & McDonald 6371 Preston Road, Suite 200

Frisco, Texas 75034

And to: Attn: Robert Dransfield

Norton Rose Fulbright US LLP 2200 Ross Avenue, Suite 3600

Dallas, Texas 75201

To the MMD: Attn: Ross Martin

Winstead PC

2728 N. Harwood Street, Suite 500

Dallas, Texas 75201

Email: rmartin@winstead.com

11. Notwithstanding anything herein to the contrary, nothing herein shall otherwise authorize or permit the use by the City of the Phase #1B Assessments contrary to the provisions of the PID Act.

12. Remedies:

- a. If either Party fails to perform an obligation imposed on such Party by this Reimbursement Agreement (a "Failure") and such Failure is not cured after written notice and the expiration of the cure periods provided in this section, then such Failure shall constitute a "Default." Upon the occurrence of a Failure by a nonperforming Party, the other Party shall notify the non-performing Party and all Transferees of the non-performing Party in writing specifying in reasonable detail the nature of the Failure. The non-performing Party to whom notice of a Failure is given shall have at least 30 days from receipt of the notice within which to cure the Failure; however, if the Failure cannot reasonably be cured within 30 days and the non-performing Party has diligently pursued a cure within such 30-day period and has provided written notice to the other Party that additional time is needed, then the cure period shall be extended for an additional 30 day period so long as the nonperforming Party is diligently pursuing a cure. Any Transferee shall have the same rights as the Developer to enforce the obligations of the City under this Reimbursement Agreement and shall also have the right, but not the obligation, to cure any alleged Failure by the Developer within the same time periods that are provided to the Developer. The election by a Transferee to cure a Failure by the Developer shall constitute a cure by the Developer but shall not obligate the Transferee to be bound by this Reimbursement Agreement with respect to Developer obligations under this Reimbursement Agreement unless the Transferee agrees to be bound.
- b. If the MMD is in Default, the City shall have available all remedies at law or in equity, provided that no Default by the MMD shall: (1) affect the obligations of the City to use the amounts transferred to the Phase #1B Assessment Fund as provided in Sections 2 and 3 of this Reimbursement Agreement; or (2) entitle the City to terminate this Reimbursement Agreement.
- c. If the City is in Default, the MMD's sole and exclusive remedies shall be to: (1) seek a writ of mandamus to compel performance by the City; or (2) seek specific enforcement of this Reimbursement Agreement.
- 13. The failure by a Party to insist upon the strict performance of any provision of this Reimbursement Agreement by the other Party, or the failure by a Party to exercise its rights upon a Default by the other Party shall not constitute a waiver of such Party's right to insist

- and demand strict compliance by such other Party with the provisions of this Reimbursement Agreement.
- 14. The City does not waive or surrender any of its governmental powers, immunities, or rights except to the extent permitted by law and necessary to allow the MMD to enforce its remedies under this Reimbursement Agreement.
- 15. Nothing in this Reimbursement Agreement, express or implied, is intended to or shall be construed to confer upon or to give to any person or entity other than the City and the MMD any rights, remedies, or claims under or by reason of this Reimbursement Agreement, and all covenants, conditions, promises, and agreements in this Reimbursement Agreement shall be for the sole and exclusive benefit of the City and the MMD.
- 16. The Parties acknowledge that each has been actively involved in negotiating this Reimbursement Agreement. Accordingly, the rule of construction that any ambiguities are to be resolved against the drafting Party will not apply to interpreting this Reimbursement Agreement. In the event of any dispute over the meaning or application of any provision of this Reimbursement Agreement, the provision will be interpreted fairly and reasonably and neither more strongly for nor against any Party, regardless of which Party originally drafted the provision.
- 17. In this Reimbursement Agreement, time is of the essence and compliance with the times for performance herein is required.
- 18. The City represents and warrants that this Reimbursement Agreement has been approved by official action by the City Council of the City in accordance with all applicable public notice requirements (including, but not limited to, notices required by the Texas Open Meetings Act) and that the individual executing this Reimbursement Agreement on behalf of the City has been duly authorized to do so. The MMD represents and warrants that this Reimbursement Agreement has been approved by appropriate action of the MMD, and that the individual executing this Reimbursement Agreement on behalf of the MMD has been duly authorized to do so. Each Party respectively acknowledges and agrees that this Reimbursement Agreement is binding upon such Party and is enforceable against such Party, in accordance with its terms and conditions and to the extent provided by law.
- 19. This Reimbursement Agreement constitutes the entire agreement between the Parties and supersedes all prior agreements, whether oral or written, covering the subject matter of this Reimbursement Agreement. This Reimbursement Agreement shall not be modified or amended except in writing signed by the Parties. If any provision of this Reimbursement Agreement is determined by a court of competent jurisdiction to be unenforceable for any reason, then: (a) such unenforceable provision shall be deleted from this Reimbursement Agreement; (b) the unenforceable provision shall, to the extent possible and upon mutual agreement of the parties, be rewritten to be enforceable and to give effect to the intent of

- the Parties; and (c) the remainder of this Reimbursement Agreement shall remain in full force and effect and shall be interpreted to give effect to the intent of the Parties.
- 20. This Reimbursement Agreement may be executed in any number of counterparts, each of which shall be deemed an original.
- 21. The Parties agree that at any time after execution of this Reimbursement Agreement, they will, upon request of another Party, execute and deliver such further documents and do such further acts and things as the other Party may reasonably request in order to effectuate the terms of this Reimbursement Agreement. This provision shall not be construed as limiting or otherwise hindering the legislative discretion of the City Council seated at the time that this Reimbursement Agreement is executed or any future City Council.
- 22. The term of this Reimbursement Agreement is thirty (30) years, or until the Unpaid Balance is paid in full, whichever occurs first.
- 23. Each Party shall use good faith, due diligence and reasonable care in the performance of its respective obligations under this Reimbursement Agreement, and time shall be of the essence in such performance; however, in the event a Party is unable, due to force majeure, to perform its obligations under this Reimbursement Agreement, then the obligations affected by the force majeure shall be temporarily suspended. Within three (3) business days after the occurrence of a force majeure, the Party claiming the right to temporarily suspend its performance, shall give Notice to all the Parties, including a detailed explanation of the force majeure and a description of the action that will be taken to remedy the force majeure and resume full performance at the earliest possible time. The term "force majeure" shall include events or circumstances that are not within the reasonable control of Party whose performance is suspended and that could not have been avoided by such Party with the good faith exercise of good faith, due diligence and reasonable care.

[SIGNATURE PAGES TO FOLLOW]

Executed by MMD and City to be effective on the Effective Date.				
ATTEST: CITY OF CELINA				
Vicki Tarrant, City Secretary	Mindy Koehne, Mayor Pro-Tem			

[Signature Page for Legacy Hills PID Phase #1B Reimbursement Agreement]

MMD:	
	NORTH PARKWAY MUNICIPAL MANAGEMENT DISTRICT NO. 1
	By: Name: Greg Leveling Its: President
ATTEST:	
By:Robert Klarer, Secretary	

[Signature Page for Legacy Hills PID Phase #1B Reimbursement Agreement]

$\label{eq:appendix} \mbox{APPENDIX E}$ FORM OF SERVICE AND ASSESSMENT PLAN



LEGACY HILLS PUBLIC IMPROVEMENT DISTRICT

CITY OF CELINA, TEXAS

PRELIMINARY SERVICE AND ASSESSMENT PLAN

September 28, 2021

PREPARED BY:



LEGACY HILLS PUBLIC IMPROVEMENT DISTRICT

PRELIMINARY SERVICE AND ASSESSMENT PLAN

TABLE OF CONTENTS

I.	PLAN DESCRIPTION AND DEFINED TERMS	4
A.	Introduction	4
II.	PROPERTY INCLUDED IN THE PID	12
A. B.	PROPERTY INCLUDED IN THE PID AND PHASE #1A AND PHASE #1B	
III.	DESCRIPTION OF THE AUTHORIZED IMPROVEMENTS	13
A. B. C.		14
IV. Sı	ERVICE PLAN	17
A.	SOURCES AND USES OF FUNDS	17
V. As	SSESSMENT PLAN	19
A. B. C. D. E.	SPECIAL BENEFIT	20 22 23
VI. T	ERMS OF THE ASSESSMENTS	24
A.	AMOUNT OF ASSESSMENTS AND ANNUAL INSTALLMENTS FOR PARCELS LOCATED	
B. C. D. E. F.	PID REALLOCATION OF ASSESSMENTS MANDATORY PREPAYMENT OF ASSESSMENTS REDUCTION OF ASSESSMENTS PAYMENT OF ASSESSMENTS COLLECTION OF ANNUAL INSTALLMENTS	
VII. T	ΓHE ASSESSMENT ROLLS	29
A. B. C. D.	FUTURE PHASE ASSESSMENT ROLL	29
VIII.	MISCELLANEOUS PROVISIONS	32
B. C. D. E. F.	AMENDMENTS	32 32 33
	ENDIX A - PID MAP ENDIX B - ESTIMATED COSTS OF THE AUTHORIZED IMPRO'	VEMENTS
	ENDIX C - DIAGRAMS OF THE AUTHORIZED IMPROVEMENT	

APPENDIX D - LEGAL DESCRIPTION OF THE PID
APPENDIX E - HOMEBUYER DISCLOSURE
APPENDIX F - ASSESSMENT PER UNIT, PROJECTED LEVERAGE, AND
PROJECTED TAX RATE EQUIVALENTS
APPENDIX G - PROPOSED PHASE #1A ASSESSMENT ROLL
APPENDIX H - PROPOSED PHASE #1B ASSESSMENT ROLL

I. PLAN DESCRIPTION AND DEFINED TERMS

A. INTRODUCTION

On September 14, 2021 (the "Creation Date") the City Council (the "City Council") of the City of Celina, Texas (the "City") passed and approved Resolution No. _____ approving and authorizing the creation of the Legacy Hills Public Improvement District (the "PID") to finance the costs of certain public improvements for the benefit of property in such public improvement district (the "Authorized Improvements"), all of which was located within the corporate limits of the City at the time the PID was created.

The property in the PID is proposed to be developed in multiple phases. Assessments will be imposed on property within each phase of the PID for the public improvements to be constructed for the benefit of each phase. The assessments will be levied and paid to the District pursuant to an interlocal agreement between the City and the District and pledged by the District to secure the issuance of contract revenue bonds by the District to finance the Authorized Improvements, which Authorized Improvements will be conveyed to the District, and subsequently conveyed to, operated and maintained by the City.

Chapter 372 of the Texas Local Government Code, the "Public Improvement District Assessment Act" (as amended, the "PID Act"), governs the creation and operation of public improvement districts within the State of Texas. This Legacy Hills Public Improvement District Service and Assessment Plan (the "Service and Assessment Plan") has been prepared in accordance with the PID Act and specifically Sections 372.013, 372.014, 372.015 and 372.016, which address the requirements of a service and assessment plan and the assessment roll. According to Section 372.013 of the PID Act, a service plan "must (1) cover a period of at least five years; (2) define the annual indebtedness and the projected costs for improvements; and (3) include a copy of the notice form required by Section 5.014, Property Code." Additionally, the PID act requires that "the governing body of the municipality or county shall review and update the service plan annually for the purpose of determining the annual budget for improvements." The service plan is described in Section IV of this Service and Assessment Plan. The copy of the notice form required by Section 5.014 of the Texas Property Code, as amended, is attached hereto as Appendix E.

Section 372.014 of the PID Act requires that "an assessment plan must be included in the annual service plan." The assessment plan is described in Section V of this Service and Assessment Plan.

Section 372.015 of the PID Act requires that "the governing body of the municipality or county shall apportion the cost of an improvement to be assessed against property in an improvement district." The method of assessing the costs of the Authorized Improvements and apportionment of such costs to the property in the PID is included in Section V of this Service and Assessment Plan.

Section 372.016 of the PID Act requires that "after the total cost of an improvement is determined, the governing body of the municipality or county shall prepare a proposed assessment roll. The

roll must state the assessment against each parcel of land in the district, as determined by the method of assessment chosen by the municipality or county under this subchapter." The Assessment Roll for the Phase #1A is included as Appendix G of this Service and Assessment Plan and the Assessment Roll for the Phase #1B is included as Appendix H of this Service and Assessment Plan. The Assessments as shown on each Assessment Roll are based on the method of assessment and apportionment of costs described in Section V of this Service and Assessment Plan.

(remainder of this page is intentionally left blank)

B. Definitions

Capitalized terms used herein shall have the meanings ascribed to them as follows:

"Actual Cost(s)" means, with respect to an Authorized Improvement, the demonstrated, reasonable, allocable, and allowable costs of constructing such Authorized Improvement, as specified in a Certification for Payment that has been reviewed and approved by the City and the District. Actual Cost may include (a) the costs for the design, planning, financing, administration, management, acquisition, installation, construction and/or implementation of such Authorized Improvement, including general contractor construction management fees, if any, (b) the costs of preparing the construction plans for such Authorized Improvement, (c) the fees paid for obtaining permits, licenses or other governmental approvals for such Authorized Improvement, (d) the costs for external professional costs associated with such Authorized Improvement, such as engineering, geotechnical, surveying, land planning, architectural landscapers, advertising, marketing and research studies, appraisals, legal, accounting and similar professional services, taxes (e) the costs of all labor, bonds and materials, including equipment and fixtures, incurred by contractors, builders and material men in connection with the acquisition, construction or implementation of the Authorized Improvements, (f) all related permitting, zoning and public approval expenses, architectural, engineering, legal, and consulting fees, financing charges, taxes, governmental fees and charges (including inspection fees, City permit fees, development fees), insurance premiums, miscellaneous expenses, and all advances and payments for Administrative Expenses.

Actual Costs include general contractor's fees in an amount up to a percentage equal to the percentage of work completed and accepted by the City or construction management fees in an amount up to five percent of the eligible Actual Costs described in a Certification for Payment. The amounts expended on legal costs, taxes, governmental fees, insurance premiums, permits, financing costs, and appraisals shall be excluded from the base upon which the general contractor and construction management fees are calculated.

"Administrator" means the employee or designee of the City, identified in any indenture of trust relating to the Bonds or in any other agreement approved by the City Council, who shall have the responsibilities provided for herein.

"Administrative Expenses" mean the administrative, organization, maintenance and operation costs associated with, or incident to, the administration, organization, maintenance and operation of the PID or costs related to the administration of the assessments or issuance of bonds by the District, including, but not limited to, the costs of: (i) creating and organizing the PID, including conducting hearings, preparing notices and petitions, and all costs incident thereto, including engineering fees, legal fees and consultant fees, (ii) the annual administrative, organization, maintenance, and operation costs and expenses associated with, or incident and allocable to, the administration, organization, and operation of the PID, (iii) computing, levying, billing and collecting Assessments or the Annual Installments thereof, (iv) maintaining the record of installments of the Assessments and the system of registration and transfer of the Bonds, (v) paying and redeeming the Bonds, (vi) investing or depositing of monies, (vii) complying with the

- PID Act and other laws applicable to the Bonds, (viii) the Trustee fees and expenses relating to the Bonds, including reasonable fees, (ix) legal counsel, engineers, accountants, financial advisors, investment bankers or other consultants and advisors, and (x) administering the construction of the Authorized Improvements. Administrative Expenses do not include payment of the actual principal of, redemption premium, if any, and interest on the Bonds. Administrative Expenses collected and not expended for actual Administrative Expenses in one year shall be carried forward and applied to reduce Administrative Expenses in subsequent years to avoid the over-collection of amounts to pay Administrative Expenses.
- "Annual Installment" means, with respect to each Parcel, each annual payment of: (i) the Assessments including both principal and interest, as shown on the Assessment Roll, including the Phase #1A Assessment Roll attached hereto as Appendix G and the Phase #1B Assessment Roll attached hereto as Appendix H of this Service and Assessment Plan, or in an Annual Service Plan Update, and calculated as provided in Section VI of this Service and Assessment Plan and (ii) the Administrative Expenses.
- "Annual Service Plan Update" has the meaning set forth in the second paragraph of Section IV of this Service and Assessment Plan.
- "Assessed Property" means the property that benefits from the Authorized Improvements to be provided by the PID on which Assessments have been imposed as shown in each Assessment Roll, as each Assessment Roll is updated each year by the Annual Service Plan Update. Assessed Property includes Parcels within the PID other than Non-Benefited Property.
- "Assessment" means an assessment levied against a Parcel imposed pursuant to an Assessment Ordinance and the provisions herein, as shown on any Assessment Roll, subject to reallocation upon the subdivision of such Parcel or reduction according to the provisions herein and the PID Act. An Assessment for a Parcel consists of the Annual Installments to be collected in all years including the portion of those Annual Installments collected to pay Administrative Expenses and interest on all Assessments.
- "Assessment Ordinance" means an Assessment Ordinance adopted by the City Council approving the Service and Assessment Plan (including amendments or supplements to the Service and Assessment Plan) and levying the Assessments.
- "Assessment Revenues" mean the revenues actually received by or on behalf of the City from the collection of Assessments.
- "Assessment Roll" means the Phase #1A Assessment Roll, the Phase #1B Assessment Roll and any other Assessment Roll in an amendment or supplement to this Service and Assessment Plan or in an Annual Service Plan Update.
- "Authorized Improvements" mean those public improvements described in Appendix B of this Service and Assessment Plan and Section 372.003 of the PID Act, constructed and installed in accordance with this Service and Assessment Plan, and any future updates and/or amendments.

- "Bonds" mean any bonds issued by the City or the District in one or more series and secured in whole or in part by the Assessment Revenues.
- "Certification for Payment" means the certificate to be provided by the Developer, or his designee, to substantiate the Actual Cost of one or more Authorized Improvements.
- "City" means the City of Celina, Texas.
- "City Council" means the duly elected governing body of the City.
- "District" means the North Parkway Municipal Management District No. 1, formerly known as the North Celina Municipal Management District No. 3, created by the 86th Texas Legislature with the passage of House Bill 4706 approving and authorizing the creation of such District to finance the costs of certain public improvements for the benefit of property in the District, all of which is located within the corporate boundaries of the ("City").
- "Delinquent Collection Costs" mean interest, penalties and expenses incurred or imposed with respect to any delinquent installment of an Assessment in accordance with the PID Act and the costs related to pursuing collection of a delinquent Assessment and foreclosing the lien against the Assessed Property, including attorney's fees.
- "Development Agreement" means the Development, Settlement and Annexation Agreement with an effective date of September 8, 2020, between the City and Dynavest Joint Venture, (predecessor in interest to MM Celina 3200, LLC), as amended by a First Amendment to Development, Settlement and Annexation Agreement, between the City, MM Celina 3200, LLC, and the District, with an effective date of August 2, 2021, as amended by the Second Amendment to Development, Settlement and Annexation Agreement, between the City, MM Celina 3200, LLC, and the District, effective as of September 14, 2021, and as may be further amended from time to time in accordance with its terms.
- "Developer" means for Phase #1A, MM Celina 294, LLC, a Texas limited liability company and for Phase #1B, MM Celina 40, LLC as Texas limited liability company, and their successors and assigns.
- "Equivalent Units" mean, as to any Parcel the number of dwelling units by lot type expected to be built on the Parcel multiplied by the factors calculated and shown in Appendix F attached hereto.
- "Future Phases" means Phases that are developed after Phase #1A and Phase #1B, as such areas are generally depicted and described in Appendix A. The Future Phases are subject to adjustment and are shown for example only.
- "Homeowner Association" means a homeowner's association or property owners' association established for the benefit of property owners within the boundaries of the PID.

- "Homeowner Association Property" means property within the boundaries of the PID that is owned by or irrevocably offered for dedication to, whether in fee simple or through an exclusive use easement, a homeowner's association.
- "Interlocal Agreement" means that Interlocal Agreement between the City and the District dated as of October 12, 2021 relating to the Phase #1A Assessments and the Phase #1B Assessments.
- "Lot" means a tract of land described as a "lot" in a subdivision plat recorded in the official public records of Collin County, Texas.
- "Lot Type" means a classification of final building lots with similar characteristics (e.g. commercial, light industrial, multifamily residential, single family residential, etc.), as determined by the Administrator and confirmed by the City Council. In the case of single family residential lots, the Lot Type shall be further defined by classifying the residential lots by the estimated average home value for each home at the time of assessment levy, considering factors such as density, lot size, proximity to amenities, view premiums, location, and any other factors that may impact the average home value on the lot, as determined by the Administrator and confirmed by the City Council.
- "Non-Benefited Property" means Parcels that accrue no special benefit from the Authorized Improvements, including Homeowner Association Property, Public Property and easements that create an exclusive use for a public utility provider to the extent they accrue no special benefit. Property identified as Non-Benefited Property at the time the Assessments (i) are imposed or (ii) are reallocated pursuant to a subdivision of a Parcel, is not assessed. Assessed Property converted to Non-Benefited Property, if the Assessments may not be reallocated pursuant to the provisions herein, remains subject to the Assessments and requires the Assessments to be prepaid as provided for in Section VI.E.
- "Parcel" or "Parcels" means a parcel or parcels within the PID identified by either a tax map identification number assigned by the Collin Central Appraisal District for real property tax purposes or by lot and block number in a final subdivision plat recorded in the real property records of Collin County.
- "Phase" means one or more Parcels within the PID that will be developed in the same general time period. The Parcels within a Phase will be assessed in connection with the levy of Assessments for the applicable Authorized Improvements (or the portion thereof) designated in an update to this Service and Assessment Plan that specially benefit the Parcels within the Phase.
- "Phase #1A" means one of the initial Phases to be developed, identified as "Phase #1A" and generally shown in Appendix A, as specifically depicted and described as the sum of all Parcels shown in Appendix G.

- "Phase #1A Assessed Property" means all Parcels within Phase #1A other than Non-Benefited Property and shown in the Phase #1A Assessment Roll against which a Phase #1A Assessment relating to the Phase #1A Improvements is levied.
- "Phases #1A Assessment Revenues" mean the actual revenues received by or on behalf of the City from the collection of the Phase #1A Assessments levied against Phase #1A Assessed Property, or the Annual Installments thereof, for the Phase #1A Improvements.
- "Phase #1A Assessment Roll" means the document included in this Service and Assessment Plan as Appendix G, as updated, modified or amended from time to time in accordance with the procedures set forth herein and in the PID Act, including updates prepared in connection with the issuance of Bonds, if any, or in connection with any Annual Service Plan Update.
- "Phase #1A Assessments" means the Assessments levied against Phase #1A Assessed Property.
- "Phase #1A Improvements" mean the Authorized Improvements which only benefit the Phase #1A Assessed Property, which are described in Section III.C.
- "Phase #1A Maximum Assessment Per Unit" means for Phase #1A, an Assessment per unit for Phase #1A Improvements for each applicable Lot Type as follows:

```
Lot Type 1 (60 Ft) - $27,968.73
Lot Type 2 (50 Ft) - $23,297.96
Lot Type 3 (40 Ft) - $18,655.15
```

- "Phase #1B" means one of the initial Phases to be developed, identified as "Phase #1B" and generally shown in Appendix A, as specifically depicted and described as the sum of all Parcels shown in Appendix H.
- "Phase #1B Assessed Property" means all Parcels within Phase #1B other than Non-Benefited Property and shown in the Phase #1B Assessment Roll against which a Phase #1B Assessment relating to the Phase #1B Improvements is levied.
- "Phases #1B Assessment Revenues" mean the actual revenues received by or on behalf of the City from the collection of the Phase #1B Assessments levied against Phase #1B Assessed Property, or the Annual Installments thereof, for the Phase #1B Improvements.
- "Phase #1B Assessment Roll" means the document included in this Service and Assessment Plan as Appendix H, as updated, modified or amended from time to time in accordance with the procedures set forth herein and in the PID Act, including updates prepared in connection with the issuance of Bonds, if any, or in connection with any Annual Service Plan Update.
- "Phase #1B Assessments" means the Assessments levied against Phase #1B Assessed Property.
- "Phase #1B Improvements" mean the Authorized Improvements which only benefit the Phase #1B Assessed Property, which are described in Section III.C.

"Phase #1B Maximum Assessment Per Unit" means for Phase #1B, an Assessment per unit for Phase #1B Improvements for each applicable Lot Type as follows:

```
Lot Type 1 (60 Ft) - $27,968.73
Lot Type 2 (50 Ft) - $23,297.96
Lot Type 3 (40 Ft) - $18,655.15
```

"Phased PID Bonds" mean bonds issued to fund Authorized Improvements (or a portion thereof) in a Phase. In connection with the Phased PID Bonds, Assessments will be levied only on Parcels located within the Phase in question.

"PID" has the meaning set forth in Section I.A of this Service and Assessment Plan.

"PID Act" means Texas Local Government Code Chapter 372, Public Improvement District Assessment Act, Subchapter A, Public Improvement Districts, as amended.

"Phase #1A Reimbursement Agreement" means that certain Legacy Hills Public Improvement District Reimbursement Agreement dated as of October 12, 2021, by and between the City and the District.

"Phase #1B Reimbursement Agreement" means that certain Legacy Hills Public Improvement District Reimbursement Agreement dated as of October 12, 2021, by and between the City and the District.

"Prepayment Costs" mean interest and expenses to the date of prepayment, plus any additional expenses related to the prepayment, reasonably expected to be incurred by or imposed upon the City as a result of any prepayment of an Assessment.

"Public Property" means property within the boundaries of the PID that is owned by or irrevocably offered for dedication to the federal government, the State of Texas, Collin County, the City, a school district or any other public agency, whether in fee simple or through an exclusive use easement.

"Service and Assessment Plan" means this Service and Assessment Plan prepared for the PID pursuant to the PID Act, as the same may be amended from time to time.

"Zoning Ordinance" means Ordinance No. 2021-67 adopted by the City Council on August 10, 2021, which ordinance establishes the permitted uses of, and standards for the development of the property within the PID.

[&]quot;Phase 1A-1B" means, collectively, Phase #1A and Phase #1B.

II. PROPERTY INCLUDED IN THE PID

A. PROPERTY INCLUDED IN THE PID AND PHASE #1A AND PHASE #1B

The PID is presently located within the City and contains approximately 331.5 acres of land. Phase #1A consists of approximately 114 acres and Phase #1B consists of approximately 39.6 acres. A map of the property within the PID, including Phase #1A and Phase #1B is shown on Appendix A to this Service and Assessment Plan.

At completion, the PID is expected to consist of approximately 1,408 single family residential units, landscaping, and infrastructure necessary to provide roadways, drainage, and utilities to the PID. At completion, Phase #1A-1B is expected to consist of approximately 613 single family residential units, landscaping, and infrastructure necessary to provide roadways, drainage, and utilities to Phase #1A-1B.

The property within Phase #1A-1B is proposed to be developed as follows:

<u>Table II-A</u> Proposed Development – Phase# 1A-1B

Proposed Development	Phase #1A	Phase #1B	Measurement
Single-Family - 60 Ft	94	0	Units
Single-Family - 50 Ft	213	0	Units
Single-Family - 40 Ft	114	192	Units
Total	421	192	Units

B. Property Included in Future Phases

As Future Phases are developed, Bonds may be issued by the City or the District and/or assessments may be levied pursuant to a reimbursement agreement for each new phase. In connection with the issuance of each new Bond or execution of a reimbursement agreement, this Service and Assessment Plan will be updated to add additional details of each Future Phase as shown for Phase #1A and Phase #1B above. A map of the projected property within each Future Phase in the same manner as shown in Appendix A. The Future Phases are shown for illustrative purposes only and are subject to adjustment. The current Parcels in Phase #1A are shown on the Phase #1A Assessment Roll included as Appendix G. The current Parcels in Phase #1B are shown on the Phase #1B Assessment Roll included as Appendix H.

The estimated number of units at the build-out of the PID is based on the land use approvals for the property within the PID, the anticipated subdivision of property in the PID, and the Developer's estimate of the highest and best use of the property within the PID.

III. DESCRIPTION OF THE AUTHORIZED IMPROVEMENTS

A. AUTHORIZED IMPROVEMENT OVERVIEW

372.003. Authorized Improvements

- (a) If the governing body of a municipality or county finds that it promotes the interests of the municipality or county, the governing body may undertake an improvement project that confers a special benefit on a definable part of the municipality or county or the municipality's extraterritorial jurisdiction. A project may be undertaken in the municipality or county or the municipality's extraterritorial jurisdiction.
- (b) A public improvement may include:
 - (i) landscaping;
 - (ii) erection of fountains, distinctive lighting, and signs;
 - (iii) acquiring, constructing, improving, widening, narrowing, closing, or rerouting of sidewalks or of streets, any other roadways, or their rights-of way;
 - (iv) construction or improvement of pedestrian malls;
 - (v) acquisition and installation of pieces of art;
 - (vi) acquisition, construction, or improvement of libraries;
 - (vii) acquisition, construction, or improvement of off-street parking facilities;
 - (viii) acquisition, construction, improvement, or rerouting of mass transportation facilities;
 - (ix) acquisition, construction, or improvement of water, wastewater, or drainage facilities or improvements;
 - (x) the establishment or improvement of parks;
 - (xi) projects similar to those listed in Subdivisions (i)-(x);
 - (xii) acquisition, by purchase or otherwise, of real property in connection with an authorized improvement;
 - (xiii) special supplemental services for improvement and promotion of the PID, including services relating to advertising, promotion, health and sanitation, water and wastewater, public safety, security, business recruitment, development, recreation, and cultural enhancement:
 - (xiv) payment of expenses incurred in the establishment, administration and operation of the PID; and
 - (xv) the development, rehabilitation, or expansion of affordable housing

After analyzing the public improvement projects authorized by the PID Act, the City has determined at this time to undertake only Authorized Improvements listed in Section III.B, which may also be financed by the District, and shown in the opinion of probable costs and on the

diagrams included as Appendix B for the benefit of the Assessed Property. Any change to the list of Authorized Improvements will require the approval of the City and an update to this Service and Assessment Plan.

B. DESCRIPTIONS OF THE PHASE #1A AND PHASE #1B IMPROVEMENTS

The Phase #1A Improvement and the Phase #1B Improvement descriptions are presented below as provided by the project engineer. The estimated costs of the Phase #1A Improvements and the Phase #1B Improvements are shown in Table III-B. The costs shown in Table III-B are estimates and may be revised in Annual Service Plan Updates, including such other improvements as deemed necessary to further improve the properties within Phase #1A and Phase #1B.

A description of the Phase #1A Improvements are as follows:

Road Improvements

The road improvement portion of the Phase #1A Improvements consists of the construction of road and thoroughfare improvements, including related paving, drainage, curbs, gutters, sidewalks, retaining walls, signage, and traffic control devices, which benefit the Phase #1A Assessed Property. All roadway projects will be designed and constructed in accordance with City standards and specifications and will be owned and operated by the City.

Water Improvements

The water improvements portion of the Phase #1A Improvements consists of construction and installation of a looped water main network, waterlines, mains, pipes, valves and appurtenances, necessary for the portion of the water distribution system that will service the Phase #1A Assessed Property. The water improvements will be designed and constructed according to City standards and will be owned and operated by the City.

<u>Sanitary Sewer Improvements</u>

The sanitary sewer improvement portion of the Phase #1A Improvements consists of construction and installation of pipes, service lines, manholes, encasements, and appurtenances necessary to provide sanitary sewer service to Phase #1A Assessed Property. The sanitary sewer improvements will be designed and constructed according to City standards and specifications and will be owned and operated by the City.

Storm Drainage Improvements

The storm drainage improvement portion of the Phase #1A Improvements consist of reinforced concrete pipes, reinforced concrete boxes, and multi-reinforced box culverts, which benefit the Phase #1A Assessed Property. The storm drainage collection system improvements will be designed and constructed in accordance with City standards and specifications and will be owned and operated by the City.

Soft and Miscellaneous Costs

The soft and miscellaneous costs of the Phase #1A Improvements include engineering, testing, and contingency.

A description of the Phase #1B Improvements are as follows:

Road Improvements

The road improvement portion of the Phase #1B Improvements consists of the construction of road and thoroughfare improvements, including related paving, drainage, curbs, gutters, sidewalks, retaining walls, signage, and traffic control devices, which benefit the Phase #1B Assessed Property. All roadway projects will be designed and constructed in accordance with City standards and specifications and will be owned and operated by the City.

Water Improvements

The water improvements portion of the Phase #1B Improvements consists of construction and installation of a looped water main network, waterlines, mains, pipes, valves and appurtenances, necessary for the portion of the water distribution system that will service the Phase #1B Assessed Property. The water improvements will be designed and constructed according to City standards and will be owned and operated by the City.

Sanitary Sewer Improvements

The sanitary sewer improvement portion of the Phase #1B Improvements consists of construction and installation of pipes, service lines, manholes, encasements, and appurtenances necessary to provide sanitary sewer service to Phase #1B Assessed Property. The sanitary sewer improvements will be designed and constructed according to City standards and specifications and will be owned and operated by the City.

Storm Drainage Improvements

The storm drainage improvement portion of the Phase #1B Improvements consist of reinforced concrete pipes, reinforced concrete boxes, and multi-reinforced box culverts, which benefit the Phase #1B Assessed Property. The storm drainage collection system improvements will be designed and constructed in accordance with City standards and specifications and will be owned and operated by the City.

Soft and Miscellaneous Costs

The soft and miscellaneous costs of the Phase #1B Improvements include engineering, survey, geo test, project management, inspection, and performance bonds.

<u>Table III-A</u>
Estimated Phase #1A Improvement and Phase #1B Improvement Costs

Authorized Improvements	Phase #1A	Phase #1B	Total
Road Improvements	\$5,884,500	\$2,355,015	\$8,239,515
Water Improvements	\$1,040,720	\$614,210	\$1,654,930
Sanitary Sewer Improvements	\$1,550,000	\$644,000	\$2,194,000
Storm Drainage Improvements	\$1,991,000	\$645,506	\$2,636,506
Other Soft and Miscellaneous Costs	\$1,963,679	\$1,005,879	\$2,969,558
Total Authorized Improvements	\$12,429,899	\$5,264,610	\$17,694,509

Note: Costs provided by KFM and Halff Associates. The figures shown in Table III-A may be revised in Annual Service Plan Updates and may be reallocated between line items so long as the Total Authorized Improvements amount does not change.

C. FUTURE PHASES

As Future Phases are developed and Bonds are issued and/or reimbursement agreements executed, this Service and Assessment Plan will be amended to identify the specific Authorized Improvements benefitting the Future Phases that confer a special benefit to the property inside each Future Phase (e.g. a Table III-B will be added to show the costs for the specific Authorized Improvements financed within the specific Future Phase being developed.)

(remainder of this page is intentionally left blank)

IV. SERVICE PLAN

A. SOURCES AND USES OF FUNDS

The PID Act requires the service plan to cover a period of at least five years. The service plan is required to define the annual projected costs and indebtedness for the Authorized Improvements undertaken within the PID during the five year period. It is anticipated that it will take approximately 12-18 months for the Phase #1A Improvements and the Phase #1B Improvements to be constructed.

The estimated Actual Costs for Phase #1A Improvements and payment of expenses incurred in the establishment, administration and operation of the PID are \$12,429,899 and the estimated Actual Costs for Phase #1B Improvements and payment of expenses incurred in the establishment, administration and operation of the PID are \$5,264,610, as shown in Table IV-A. The service plan shall be reviewed and updated at least annually for the purpose of determining the annual budget for Administrative Expenses, updating the estimated Authorized Improvement costs, and updating the Assessment Roll(s). Any update to this Service and Assessment Plan is herein referred to as an "Annual Service Plan Update."

As Future Phases are developed in connection with the issuance of Bonds and/or execution of a reimbursement agreement, this Service and Assessment Plan will be amended (e.g. a table will be added for Phase #2, etc.).

The Phase #1A Improvements are being financed through the Interlocal Agreement and the Phase #1A Reimbursement Agreement and the Phase #1B Improvements are being financed through the Interlocal Agreement and the Phase #1B Reimbursement Agreement.

Table IV-A
Estimated Sources and Uses – Phase #1A and Phase #1B

Sources of Funds	Phase #1A	Phase #1B	Total
Assessments	\$9,718,212	\$3,581,788	\$13,300,000
Other funding sources	\$2,711,687	\$1,682,823	\$4,394,509
Total Sources	\$12,429,899	\$5,264,610	\$17,694,509
Uses of Funds			
Roadway Improvements	\$5,884,500	\$2,355,015	\$8,239,515
Water Improvements	\$1,040,720	\$614,210	\$1,654,930
Wastewater Improvements	\$1,550,000	\$644,000	\$2,194,000
Storm Drainage Improvements	\$1,991,000	\$645,506	\$2,636,506
Other Soft and Miscellaneous Costs	\$1,963,679	\$1,005,879	\$2,969,558
Total Uses	\$12,429,899	\$5,264,610	\$17,694,509

The annual projected costs and annual projected indebtedness is shown by Table IV-B. The annual projected costs and indebtedness is subject to revision, and each shall be updated in the Annual Service Plan Update to reflect any changes in the costs or indebtedness expected for each year. Savings from one line item may be applied to cost overruns in other line items.

<u>Table IV-B</u> Annual Projected Costs and Annual Projected Indebtedness

Year	Annual Projected Cost	Annual Projected Indebtedness	Sources other than Assessments	Projected Annual Installments – Phase #1A	Projected Annual Installments – Phase #1B
2021	\$8,847,255	\$13,300,000	\$0	\$449,559	\$165,691
2022	\$8,847,255	\$0	\$4,394,509	\$636,616	\$234,634
2023	\$0	\$0	\$0	\$636,019	\$234,414
2024	\$0	\$0	\$0	\$635,887	\$234,366
2025	\$0	\$0	\$0	\$636,192	\$234,478
2026	\$0	\$0	\$0	\$636,170	\$234,470
2027	\$0	\$0	\$0	\$635,822	\$234,341
Total	\$17,694,509	\$13,300,000	\$4,394,509	\$4,266,263	\$1,572,393

The annual projected costs shown in Table IV-B are the annual expenditures relating to the Phase #1A Improvements and the Phase #1B Improvements shown in Table III-A and the costs associated with setting up the PID shown in Table IV-A. The difference between the total projected cost and the total projected indebtedness, if any, is the amount contributed by the applicable Developer with respect to its applicable phase.

(remainder of this page is intentionally left blank)

V. ASSESSMENT PLAN

A. Introduction

The PID Act requires the City Council to apportion the costs of the Authorized Improvements on the basis of special benefits conferred upon the property because of the Authorized Improvements. The PID Act provides that the costs of the Authorized Improvements may be assessed: (i) equally per front foot or square foot; (ii) according to the value of the property as determined by the governing body, with or without regard to improvements on the property; or (iii) in any other manner that results in imposing equal shares of the cost on property similarly benefited. The PID Act further provides that the governing body may establish by ordinance or order reasonable classifications and formulas for the apportionment of the cost between the municipality and the area to be assessed and the methods of assessing the special benefits for various classes of improvements.

For purposes of this Service and Assessment Plan, the City Council has determined that the costs of the Authorized Improvements shall be allocated in such a manner that the costs of the Authorized Improvements that only benefit the PID shall be allocated on the basis of Equivalent Units calculated using the average home price of each Lot Type once such property is developed, and that such method of allocation will result in the imposition of equal shares of the costs of the Authorized Improvements to Parcels similarly benefited.

At this time, it is impossible to determine with absolute certainty the amount of special benefit each Parcel within Future Phases will receive from the direct Authorized Improvements that will benefit each individual phase and that are to be financed with Phased PID Bonds and/or applicable reimbursement agreements. Therefore, Parcels will only be assessed for the special benefits conferred upon the Parcel at this time because of the Phase #1A and Phase #1B Improvements.

In connection with the issuance of Bonds and/or execution of related reimbursement agreements, this Service and Assessment Plan will be updated to reflect the special benefit each Parcel of Assessed Property within a Future Phase receives from the specific Authorized Improvements funded with those Phased PID Bonds and/or reimbursement agreements for with respect to that Future Phase. Prior to assessing Parcels located within Future Phases in connection with issuance of Phased PID Bonds and/or reimbursement agreements, each owner of the Parcels to be assessed must acknowledge that the Authorized Improvements to be financed confer a special benefit on their Parcel and must consent to the imposition of the Assessments to pay for the Actual Costs of such Authorized Improvements.

This section of this Service and Assessment Plan currently (i) describes the special benefit received by each Parcel within the PID as a result of the Phase #1A Improvements or Phase #1B Improvements, as applicable, (ii) provides the basis and justification for the determination that this special benefit exceeds the amount of the Assessments to be levied on the Phase #1A Assessed Property and the Phase #1B Assessed Property for such improvements, and (iii) establishes the methodologies by which the City Council allocates and reallocates the special benefit of the Phase #1A and Phase #1B Improvements to Parcels in a manner that results in equal shares of the Actual

Costs of such improvements being apportioned to Parcels similarly benefited. The determination by the City Council of the assessment methodologies set forth below is the result of the discretionary exercise by the City Council of its legislative authority and governmental powers and is conclusive and binding on the Developer and all future owners and developers of the Assessed Property.

B. SPECIAL BENEFIT

Assessed Property must receive a direct and special benefit from the Authorized Improvements, and this benefit must be equal to or greater than the amount of the Assessments. The Authorized Improvements are provided specifically for the benefit of the Assessed Property. The Authorized Improvements (more particularly described in line-item format in Appendix B to this Service and Assessment Plan) and the payment of costs incurred in the establishment of the PID shown in Table IV-A are authorized by the PID Act. These Authorized Improvements are provided specifically for the benefit of the Assessed Property.

Each owner of the Assessed Property has acknowledged that the Authorized Improvements confer a special benefit on the Assessed Property and has consented to the imposition of the Assessments to pay for the Actual Costs associated therewith. Each of the owners is acting in its interest in consenting to this apportionment and levying of the Assessments because the special benefit conferred upon the Assessed Property by the Authorized Improvements exceeds the amount of the Assessments.

The Authorized Improvements provide a special benefit to the Assessed Property as a result of the close proximity of these improvements to the Assessed Property and the specific purpose of these improvements of providing infrastructure for the Assessed Property. In other words, the Assessed Property could not be used in the manner proposed without the construction of the Authorized Improvements. The Authorized Improvements are being provided specifically to meet the needs of the Assessed Property as required for the proposed use of the property.

The Assessments are being levied to provide the Authorized Improvements that are required for the highest and best use of the Assessed Property (i.e., the use of the property that is most valuable, including any costs associated with that use). Highest and best use can be defined as "the reasonably probable and legal use of property, which is physically possible, appropriately supported, financially feasible, and that results in the highest value." (*Dictionary of Real Estate Appraisal, Third Edition.*) The Authorized Improvements are expected to be required for the proposed use of the Assessed Property to be physically possible, appropriately supported, financially feasible, and maximally productive.

The Developer has evaluated the potential use of the property and has determined that the highest and best use of the property is the use intended and the legal use for the property as described in Section II of this Service and Assessment Plan. The use of the Assessed Property as described herein will require the construction of the Authorized Improvements.

The special assessments will repay financing that is on advantageous terms, as the Bonds issued to finance the Authorized Improvements will pay interest that is exempt from federal income tax. As a result, all other terms being equal (e.g., maturity, fixed vs. variable rate, credit quality), the tax- exempt bonds will have a lower interest rate than debt that is not tax-exempt. The Bonds also have a longer term than other available financings and may either be repaid or assumed by a buyer at the buyer's option. As a result of these advantageous terms, the financing provided by the PID is the most beneficial means of financing the Authorized Improvements.

Each owner of the Assessed Property will ratify, confirm, accept, agree to and approve: (i) the determinations and finding by the City Council as to the special benefits described in this Service and Assessment Plan and the Assessment Ordinance; (ii) the Service and Assessment Plan and the Assessment Ordinance, and (iii) the levying of Assessments on the Assessed Property. Use of the Assessed Property as described in this Service and Assessment Plan and as authorized by the PID Act requires that Authorized Improvements be acquired, constructed, installed, and/or improved. Funding the Actual Costs of the Authorized Improvements through the PID has been determined by the City Council to be the most beneficial means of doing so. As a result, the Authorized Improvements result in a special benefit to the Assessed Property, and this special benefit exceeds the amount of the Assessment. This conclusion is based on and supported by the evidence, information, and testimony provided to the City Council.

In summary, the Authorized Improvements result in a special benefit to the Assessed Property for the following reasons:

- 1. The Authorized Improvements are being provided specifically for the use of the Assessed Property, are necessary for the proposed best use of the property and provide a special benefit to the Assessed Property as a result;
- 2. The Developer has consented to the imposition of the Assessments for the purpose of providing the Authorized Improvements and the Developer is acting in its interest by consenting to this imposition;
- 3. The Authorized Improvements are required for the highest and best use of the property;
- 4. The highest and best use of the Assessed Property is the use of the Assessed Property that is most valuable (including any costs associated with the use of the Assessed Property);
- 5. Financing of the costs of the Authorized Improvement through the PID or pursuant to contract with the District is determined to be the most beneficial means of providing for the Authorized Improvements; and,
- 6. As a result, the special benefits to the Assessed Property from the Authorized Improvements will be equal to or greater than the Assessments.

C. ASSESSMENT METHODOLOGY

The costs of the Authorized Improvements may be assessed by the City Council against the Assessed Property so long as the special benefit conferred upon the Assessed Property by the Authorized Improvements equals or exceeds the Assessments. The costs of the Authorized Improvements may be assessed using any methodology that results in the imposition of equal shares of the Actual Costs on Assessed Property similarly benefited.

For purpose of this Service and Assessment Plan, the City Council has determined that the Actual Costs of the Phase #1A Improvements and the Phase #1B Improvements to be financed through the Interlocal Agreement, the Phase #1A Reimbursement Agreement and the Phase #1B Reimbursement Agreement, as applicable. The Costs of the Phase #1A Improvements shall be allocated to the Phase #1A Assessed Property by spreading the entire Phase #1A Assessment across the Parcels in Phase #1A based on the estimated number of Equivalent Units anticipated to be developed on each Parcel within Phase #1A. The Costs of the Phase #1B Improvements shall be allocated to the Phase #1B Assessed Property by spreading the entire Phase #1B Assessment across the Parcels in Phase #1B based on the estimated number of Equivalent Units anticipated to be developed on each Parcel within Phase #1B

2. Assessment Methodology for Phase #1A-1B

For purpose of this Service and Assessment Plan, the City Council has determined that the Actual Costs of the Authorized Improvements shall be allocated to the Assessed Property by spreading the entire Assessment across the Parcels based on the estimated number of units anticipated to be developed on each Parcel within Phase #1A and Phase #1B.

Based on the estimates of the costs of the Phase #1A Improvements, as set forth in Table III-A, the City Council has determined that the benefit to Phase #1A Assessed Property from the Phase #1A Improvements is at least equal to the Phase #1A Assessments levied on the Phase #1A Assessed Property.

Based on the estimates of the costs of the Phase #1B Improvements, as set forth in Table III-A, the City Council has determined that the benefit to Phase #1B Assessed Property from the Phase #1B Improvements is at least equal to the Phase #1B Assessments levied on the Phase #1B Assessed Property.

Upon subsequent divisions of any Parcel, the Assessment applicable to it will then be apportioned pro rata based on the estimated number of units of each newly created Parcel. For residential Lots, when final residential building sites are platted, Assessments will be apportioned proportionately among each Parcel based on the ratio of the estimated number of Equivalent Units at the time residential Lots are platted to the total estimated Equivalent Units of all Lots in the platted Parcel, as determined by the Administrator and confirmed by the City Council.

The Assessment and Annual Installments for each Parcel or Lot located within Phase #1A are shown on the Phase #1A Assessment Roll, attached as Appendix G and the Assessment and Annual Installments for each Parcel or Lot located within Phase #1B are shown on the Phase #1B

Assessment Roll, attached as Appendix H, and no Assessment shall be changed except as authorized by this Service and Assessment Plan or the PID Act.

3. Assessment Methodology for Future Phases

When any given Future Phase is developed, and Phased PID Bonds are to be issued and/ or assessments are to be levied under a reimbursement agreement for that Future Phase, this Service and Assessment Plan will be amended to determine the assessment methodology that results in the imposition of equal shares of the Actual Costs on Assessed Property similarly benefited within that Phase.

D. ASSESSMENTS

The Assessments for the Phase #1A Reimbursement Agreement will be levied on each Parcel or Lot according to the Phase #1A Assessment Roll. The Assessments for the Phase #1B Reimbursement Agreement will be levied on each Parcel or Lot according to the Phase #1B Assessment Roll. The Annual Installments for the Phase #1A Reimbursement Agreement and the Phase #1B Reimbursement Agreement will be collected on the dates and in the amounts shown on the Phase #1AAssessment Roll and the Phase #1B Assessment Roll, respectively, subject to revisions made during an Annual Service Plan Update. Non-Benefited Property will not be subject to any Assessments.

See Appendix F for Assessment per unit, leverage, and estimated tax rate equivalent calculation details.

E. ADMINISTRATIVE EXPENSES

The cost of administering the PID, including the costs of administration by the PID related to the Bonds and collecting the Annual Installments shall be paid for on a pro rata basis by each Parcel based on the amount of Assessment levied against the Parcel. The Administrative Expenses shall be collected as part of and in the same manner as Annual Installments in the amounts shown on each Assessment Roll, which may be revised based on actual costs incurred in Annual Service Plan Updates.

(remainder of this page is intentionally left blank)

VI. TERMS OF THE ASSESSMENTS

A. AMOUNT OF ASSESSMENTS AND ANNUAL INSTALLMENTS FOR PARCELS LOCATED WITHIN THE PID

The Assessment and Annual Installments for each Parcel or Lot located within Phase #1A are shown on the Phase #1A Assessment Roll, attached as Appendix G and the Assessment and Annual Installments for each Parcel or Lot located within Phase #1B are shown on the Phase #1B Assessment Roll, attached as Appendix H, and no Assessment shall be changed except as authorized by this Service and Assessment Plan or the PID Act..

The Annual Installments shall be collected from Phase #1A Assessed Property in an amount sufficient to pay (i) principal and interest on the Phase #1A Reimbursement Agreement and (ii) to pay Administrative Expenses related to the PID or the District.

The Annual Installments shall be collected from Phase #1B Assessed Property in an amount sufficient to pay (i) principal and interest on the Phase #1B Reimbursement Agreement and (ii) to pay Administrative Expenses related to the PID or the District.

B. REALLOCATION OF ASSESSMENTS

1. Subdivision

Upon the subdivision of any Parcel, the Assessment for the Parcel prior to the subdivision shall be reallocated among the new subdivided Parcels according to the following formula:

$$A = B \times (C \div D)$$

Where the terms have the following meanings:

- A = the Assessment for each new subdivided Parcel
- B = the Assessment for the Parcel prior to subdivision
- C = the estimated number of Equivalent Units to be built on each new subdivided Parcel
- D = the sum of the estimated number of Equivalent Units to be built on all of the new subdivided Parcels

The calculation of the estimated number of units to be built on a Parcel shall be performed by the Administrator and confirmed by the City Council based on the information available regarding the use of the Parcel. The estimate as confirmed shall be conclusive. The number of units to be built on a Parcel may be estimated by net land area and reasonable density ratios.

The sum of the Assessments for all newly subdivided Parcels shall equal the Assessment for the Parcel prior to subdivision. The calculation shall be made separately for each newly subdivided Parcel. The reallocation of an Assessment for a Parcel that is a homestead under Texas law may

not exceed the Assessment prior to the reallocation and to the extent the reallocation would exceed such amount, it shall be prepaid by such amount by the party requesting the subdivision of the Parcels. Any reallocation pursuant to this section shall be reflected in an Annual Service Plan Update approved by the City Council.

2. Consolidation

Upon the consolidation of two or more Parcels, the Assessment for the consolidated Parcel shall be the sum of the Assessments for the Parcels prior to consolidation. The reallocation of an Assessment for a Parcel that is a homestead under Texas law may not exceed the Assessment prior to the reallocation and to the extent the reallocation would exceed such amount, it shall be prepaid by such amount by the party requesting the consolidation of the Parcels. Any reallocation pursuant to this section shall be reflected in an Annual Service Plan Update approved by the City Council.

C. MANDATORY PREPAYMENT OF ASSESSMENTS

- 1. If a Parcel subject to Assessments is transferred to a party that is exempt from the payment of the Assessment under applicable law, or if an owner causes a Parcel subject to Assessments to become Non-Benefited Property, the owner of such Parcel shall pay to the City the full amount of the principal portion of the Assessment on such Parcel, plus all Prepayment Costs, prior to any such transfer or act.
- 2. If at any time the Assessment per unit on a Parcel in Phase #1Aor Phase #1B, as applicable, exceeds the applicable Phase #1A Maximum Assessment Per Unit or the Phase #1B Maximum Assessment Per Unit, as applicable, calculated in this Service and Assessment Plan solely as a result of any changes in land use, subdivision, consolidation or reallocation of the Assessment authorized by this Service and Assessment Plan and initiated by the owner of the Parcel, then such owner shall pay to the City prior to the recordation of the document subdividing the Parcel the amount calculated by the Administrator by which the Assessment per Unit for the Parcel exceeds the Phase #1A Maximum Assessment Per Unit or the Phase #1B Maximum Assessment Per Unit, as applicable, calculated in this Service and Assessment Plan.
- 3. The payments required above shall be treated the same as any Assessment that is due and owing under the PID Act, the Assessment Ordinance, and this Service and Assessment Plan, including the same lien priority, penalties, procedures, and foreclosure specified by the PID Act.

D. REDUCTION OF ASSESSMENTS

1. If after all Authorized Improvements to be funded with a series of Bonds have been completed and Actual Costs for such Authorized Improvements are less than the Actual Costs of the Authorized Improvements used to calculate the Assessments securing such series of Bonds, resulting in excess Assessment Revenues and/or Bond proceeds being available to redeem Bonds of such series, then the Assessment securing such series of Bonds for each Parcel of Assessed Property shall be reduced by the City Council pro rata such that the sum

of the resulting reduced Assessments for all Assessed Properties equals the actual reduced Actual Costs and the City Council shall direct such excess Bond proceeds to be applied by the District to redeem Bonds of such series. The Assessments shall not be reduced to an amount less than the related outstanding series of Bonds. If all of the Authorized Improvements are not completed, the City may reduce the Assessments solely as provided in the Interlocal Agreement. Any excess Bond proceeds shall be applied to redeem Bonds of such series as provided in the applicable Trust Indenture. Any excess Assessment Revenues that are in excess of the costs of the Authorized Improvements as set forth herein, shall be used to reduce the outstanding principal amount of the applicable reimbursement agreement or used to redeem Bonds, as applicable. The Assessments shall not be reduced to an amount less than the related outstanding amounts due pursuant to the applicable reimbursement agreement and/or series of Bonds.

2. If all the Authorized Improvements are not undertaken and the Developer has indicated that such Authorized Improvements will not be undertaken, resulting in excess Assessment Revenues and/or Bond proceeds, then the Assessments and Annual Installments for each Parcel shall be appropriately reduced by the City Council to reflect only the amounts required to repay amounts due pursuant to the applicable reimbursement agreement and/or repay the Bonds, including interest on the Bonds or due pursuant to the applicable reimbursement agreement and Administrative Expenses. The City Council shall direct the District that such excess Bond proceeds shall be applied to redeem Bonds as set forth in the applicable indenture. The City Council may reduce the Assessments and the Annual Installments for each Parcel (i) in an amount that represents the Authorized Improvements provided for each Parcel or (ii) by an equal percentage calculated based on the number of units, or (iii) in any other manner determined by the City Council to be the most fair and practical means of reducing the Assessments for Assessed Property such that the sum of the resulting reduced Assessments equals the amount required to repay amount due pursuant to the applicable reimbursement agreement and/or the Bonds, including interest and Administrative Expenses.

E. PAYMENT OF ASSESSMENTS

1. Payment in Full

- (a) The Assessment for any Parcel may be paid in full at any time. Such payment shall include all Prepayment Costs. If prepayment in full will result in redemption of Bonds, the payment amount shall be reduced by the amount, if any, of interest through the date of redemption of Bonds and reserve funds applied to the redemption under the Trust Indenture, net of any other costs applicable to the redemption of Bonds.
- (b) If an Annual Installment has been billed prior to payment in full of an Assessment, the Annual Installment shall be due and payable and shall be credited against the payment-in-full amount.
- (c) Upon payment in full of the Assessment and all Prepayment Costs, the City shall deposit the payment in accordance with the Trust Indenture; whereupon, the Assessment shall be reduced

- to zero, and the owner's obligation to pay the Assessment and Annual Installments thereof shall automatically terminate.
- (d) At the option of the owner, the Assessment on any Parcel plus Prepayment Costs may be paid in part in an amount sufficient to allow for a convenient redemption of Bonds as determined by the Administrator. Upon the payment of such amounts for a Parcel, the Assessment for the Parcel shall be reduced, the Assessment Roll shall be updated to reflect such partial payment, and the obligation to pay the Annual Installment for such Parcel shall be reduced to the extent the partial payment is made.

2. Payment in Annual Installments

The PID Act provides that an Assessment for a Parcel may be paid in full at any time. If not paid in full, the PID Act authorizes the Assessment to be paid in installments and additionally allows the City to collect interest, administrative expenses and other authorized charges in installments. An Assessment for a Parcel that is not paid in full will be collected in Annual Installments each year in the amounts shown on the Assessment Rolls, as updated as provided for herein, which include interest and Administrative Expenses. Payment of the Annual Installments for Phase #1A-1B shall commence with tax bills mailed in the first calendar year after the execution of the Phase #1A Reimbursement Agreement and the Phase #1B Reimbursement Agreement.

The Phase #1A Assessment shall be paid with interest of no more than the Phase #1A Reimbursement Agreement Phase #1B Reimbursement Agreement. The City has determined that the Phase #1A Assessments shall bear interest at the interest rate of 4.25% per annum for each Annual Installment in accordance with the Phase #1A Reimbursement Agreement. The City has determined that the Phase #1B Assessments shall bear interest at the interest rate of 4.25% per annum for each Annual Installment in accordance with the Phase #1B Reimbursement Agreement. Such rates do not to exceed two hundred basis points above the highest average index rate for taxexempt bond reported in a daily or weekly bond index approved by the City and reported in the month prior to the establishment of the Phase #1A Assessments and Phase #1B Assessments. The index approved by the City is the S&P High Yield Municipal Bond Index, for which the highest average rate during September 2021 was %. Furthermore, the Annual Installments may not exceed the amounts shown on the Phase #1A Assessment Roll and the Phase #1B Assessment Roll. The Phase #1A Assessment Roll sets forth for each year the Annual Installment for each Parcel in Phase #1A based on an estimated interest rate of 4.25%. The Phase #1B Assessment Roll sets forth for each year the Annual Installment for each Parcel in Phase #1B based on an estimated interest rate of 4.25%.

The Annual Installments shall be reduced to equal the actual costs of repaying the Bonds and actual Administrative Expenses (as provided for in the definition of such term), taking into consideration any other available funds for these costs, such as interest income on account balances.

The City and the District reserve and shall have the right and option to refund the Bonds in accordance with Section 372.027 of the PID Act. In the event of such refunding, the Administrator shall recalculate the Annual Installments, and if necessary, may adjust, or decrease, the amount of

the Annual Installments so that total Annual Installments of Assessments will be produced in annual amounts that are required to pay the refunding bonds when due and payable as required by and established in the ordinance and/or the indenture authorizing and securing the refunding bonds, and such refunding bonds shall constitute Bonds for purposes of this Service and Assessment Plan.

F. COLLECTION OF ANNUAL INSTALLMENTS

No less frequently than annually, the Administrator shall prepare, and the City Council shall consider, an Annual Service Plan Update to allow for the billing and collection of Annual Installments. Each Annual Service Plan Update shall include updated Assessment Rolls and a calculation of the Annual Installment for each Parcel. Administrative Expenses shall be allocated among Parcels in proportion to the amount of the Annual Installments for the Parcels. Annual Installments shall be collected by the City in the same manner and at the same time as ad valorem taxes and shall be subject to the same penalties, procedures, and foreclosure sale in case of delinquencies as are provided for ad valorem taxes of the City. The City Council may provide for other means of collecting the Annual Installments to the extent permitted under the PID Act and the Interlocal Agreement. The Assessments shall have lien priority as specified in the PID Act.

Any sale of property for nonpayment of the Annual Installments shall be subject to the lien established for the remaining unpaid Annual Installments against such property and such property may again be sold at a judicial foreclosure sale if the purchaser thereof fails to make timely payment of the non-delinquent Annual Installments against such property as they become due and payable.

Each Annual Installment, including the interest on the unpaid amount of an Assessment, shall be updated annually. Each Annual Installment together with interest thereon shall be delinquent if not paid prior to February 1 of the following year. Collection of the initial Annual Installments relating to the Authorized Improvements that benefit the Assessed Property will be due when billed and will be delinquent if not paid prior to the first February 1 following the earlier of (i) the recording of a final subdivision plat in the official public records of the County for the Assessed Property, (ii) upon issuance of Bonds issued by the City or the District that are secured by the Assessment Revenues from Parcels within Phase #1A and Phase #1B, or (iii) the second anniversary of the date of levy of the Assessment.

(remainder of this page is intentionally left blank)

VII. THE ASSESSMENT ROLLS

A. Phase #1A Assessment Roll

The City Council has evaluated each Parcel in the PID (based on numerous factors such as the applicable zoning for developable area, the use of proposed Homeowner Association Property, the Public Property, the types of public improvements, and other development factors deemed relevant by the City Council) to determine the amount of Assessed Property within the Phase #1A.

The Phase #1A Assessed Property has been assessed for the special benefits conferred upon the property resulting from the Phase #1A Improvements. Table VII-A summarizes the \$12,429,899 in special benefit received by the Phase #1A Assessed Property from the Phase #1A Improvements. The total Assessment to be applied to all the Phase #1A Assessed Property is \$9,718,212, which is less than the benefit received by the Phase #1A Assessed Property. The Assessment for each Phase #1A Assessed Property is calculated based on the allocation methodologies described in Section V.C. The Phase #1A Assessment Roll is attached hereto as Appendix G.

Table VII-A
Phase #1A
Special Benefit Summary

Special Benefit	Total Cost
Total Authorized Improvements (a)	\$12,429,899
·	
PID Formation/Bond Costs of Issuance:	
Cost of Issuance	\$0
Capitalized interest	\$0
Reserve Fund	\$0
Administrative Expense	\$0
Underwriters Discount	\$0
PID Formation/Bond Cost of Issuance	\$0
Total Special Benefit	\$12,429,899
Special Benefit:	
Total Special Benefit	\$12,429,899
Projected Special Assessment	\$9,718,212
Excess Benefit	\$2,711,687

⁽a) See Table III-A for details.

B. Phase #1B Assessment Roll

The City Council has evaluated each Parcel in the PID (based on numerous factors such as the applicable zoning for developable area, the use of proposed Homeowner Association Property, the

Public Property, the types of public improvements, and other development factors deemed relevant by the City Council) to determine the amount of Assessed Property within the Phase #1B.

The Phase #1B Assessed Property has been assessed for the special benefits conferred upon the property resulting from the Phase #1B Improvements. Table VII-B summarizes the \$5,264,610 in special benefit received by the Phase #1B Assessed Property from the Phase #1B Improvements. The total Assessment to be applied to all the Phase #1B Assessed Property is \$3,581,788 which is less than the benefit received by the Phase #1B Assessed Property. The Assessment for each Phase #1B Assessed Property is calculated based on the allocation methodologies described in Section V.C. The Phase #1B Assessment Roll is attached hereto as Appendix H.

Table VII-B
Phase #1B
Special Benefit Summary

Special Benefit	Total Cost
Total Authorized Improvements (a)	\$5,264,610
PID Formation/Bond Costs of Issuance:	
Cost of Issuance	\$0
Capitalized interest	\$0
Reserve Fund	\$0
Administrative Expense	\$0
Underwriters Discount	\$0
PID Formation/Bond Cost of Issuance	\$0
Total Special Benefit	\$5,264,610
Special Benefit:	
Total Special Benefit	\$5,264,610
Projected Special Assessment	\$3,581,788
Excess Benefit	\$1,682,823

⁽a) See Table III-A for details.

C. FUTURE PHASE ASSESSMENT ROLL

As Future Phases are developed, this Service and Assessment Plan will be amended to determine the Assessment for each Parcel or Lot located within such Future Phase (e.g. an appendix will be added as the Assessment Roll for Future Phase).

D. ANNUAL ASSESSMENT ROLL UPDATES

The Administrator shall prepare, and shall submit to the City Council for approval, annual updates to the Assessment Rolls in conjunction with the Annual Service Plan Update to reflect the following matters, together with any other changes helpful to the Administrator or the City and permitted by the PID Act: (i) the identification of each Parcel (ii) the Assessment for each Parcel

of Assessed Property, including any adjustments authorized by this Service and A or in the PID Act; (iii) the Annual Installment for the Assessed Property for t Assessment is payable in installments); and (iv) payments of the Assessment, if a by Section VI.E of this Service and Assessment Plan.	the year (if the
(remainder of this page is intentionally left blank)	
	MuniCan 31

VIII. MISCELLANEOUS PROVISIONS

A. ADMINISTRATIVE REVIEW

The City may elect to designate a third party to serve as Administrator. The City shall notify the Developer and the District in writing at least thirty (30) days in advance before appointing a third party Administrator.

To the extent consistent with the PID Act, an owner of an Assessed Parcel claiming that a calculation error has been made in the Assessment Roll(s), including the calculation of the Annual Installment, shall send a written notice describing the error to the City not later than thirty (30) days after the date any amount which is alleged to be incorrect is due prior to seeking any other remedy. The Administrator shall promptly review the notice, and if necessary, meet with the Assessed Parcel owner, consider written and oral evidence regarding the alleged error and decide whether, in fact, such a calculation error occurred.

If the Administrator determines that a calculation error has been made and the Assessment Roll should be modified or changed in favor of the Assessed Parcel owner, such change or modification shall be presented to the City Council for approval to the extent permitted by the PID Act. A cash refund may not be made for any amount previously paid by the Assessed Parcel owner (except for the final year during which the Annual Installment shall be collected or if it is determined there are sufficient funds to meet the expenses of the PID for the current year), but an adjustment may be made in the amount of the Annual Installment to be paid in the following year. The decision of the Administrator regarding a calculation error relating to the Assessment Roll may be appealed to the City Council. Any amendments made to the Assessment Roll(s) pursuant to calculation errors shall be made pursuant to the PID Act.

The decision of the Administrator, or if such decision is appealed to the City Council, the decision of the City Council shall be conclusive as long as there is a reasonable basis for such determination. This procedure shall be exclusive and its exhaustion by any property owner shall be a condition precedent to any other appeal or legal action by such owner.

B. TERMINATION OF ASSESSMENTS

Each Assessment shall be extinguished on the date the Assessment is paid in full, including unpaid Annual Installments and Delinquent Collection Costs, if any. After the extinguishment of an Assessment and the collection of any delinquent Annual Installments and Delinquent Collection Costs, the City shall provide the owner of the affected Parcel a recordable "Notice of the PID Assessment Termination".

C. AMENDMENTS

Amendments to the Service and Assessment Plan can be made as permitted or required by the PID Act and under Texas law.

The City Council reserves the right to the extent permitted by the PID Act to amend this Service and Assessment Plan without notice under the PID Act and without notice to property owners of Parcels:(i) to correct mistakes and clerical errors; (ii) to clarify ambiguities; and (iii) to provide procedures for the collection and enforcement of Assessments, Prepayment Costs, Collection Costs, and other charges imposed by the Service and Assessment Plan.

D. ADMINISTRATION AND INTERPRETATION OF PROVISIONS

The City Council shall administer the PID, this Service and Assessment Plan, and all Annual Service Plan Updates consistent with the PID Act and shall make all interpretations and determinations related to the application of this Service and Assessment Plan unless stated otherwise herein, such determination shall be conclusive.

E. SEVERABILITY

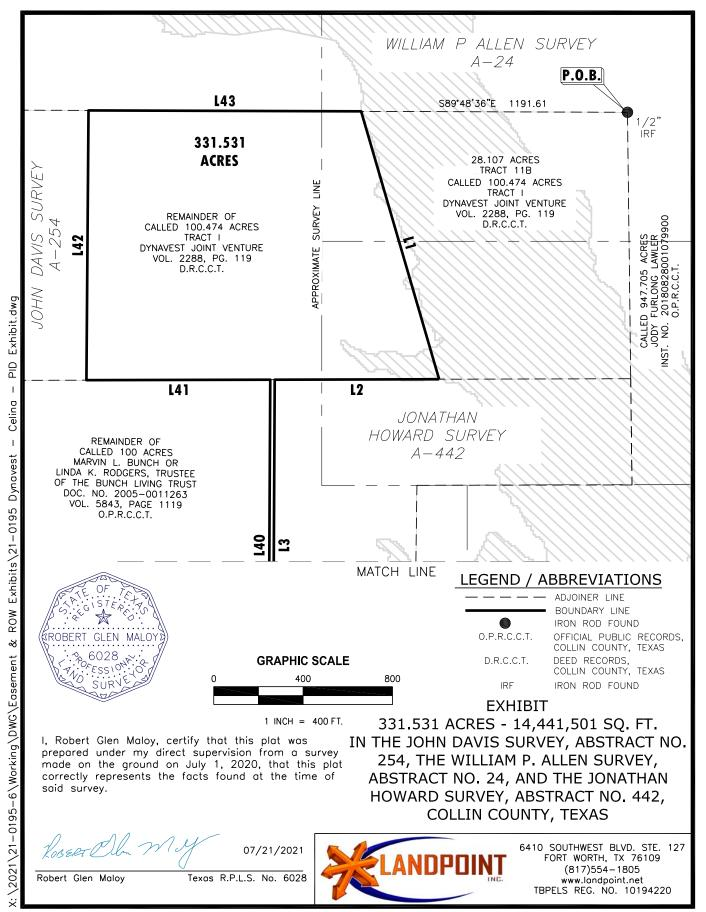
If any provision, section, subsection, sentence, clause or phrase of this Service and Assessment Plan or the application of same to an Assessed Parcel or any person or set of circumstances is for any reason held to be unconstitutional, void or invalid, the validity of the remaining portions of this Service and Assessment Plan or the application to other persons or sets of circumstances shall not be affected thereby, it being the intent of the City Council in adopting this Service and Assessment Plan that no part hereof or provision or regulation contained herein shall become inoperative or fail by reason of any unconstitutionality, voidness or invalidity of any other part hereof, and all provisions of this Service and Assessment Plan are declared to be severable for that purpose.

If any provision of this Service and Assessment Plan is determined by a court to be unenforceable, the unenforceable provision shall be deleted from this Service and Assessment Plan and the unenforceable provision shall, to the extent possible, be rewritten to be enforceable and to give effect to the intent of the City.

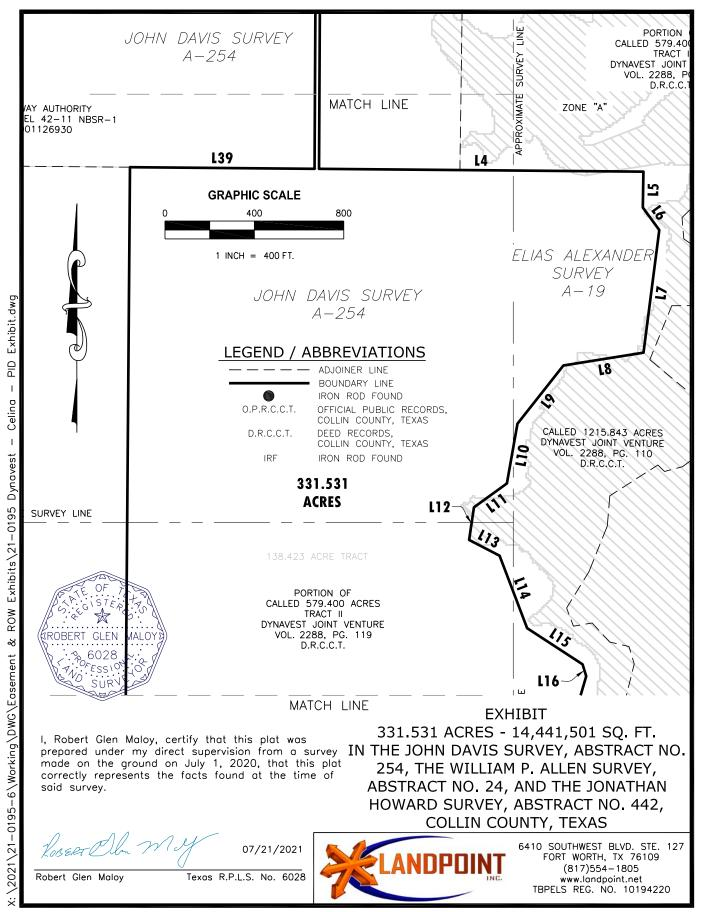
F. HOMEBUYER DISCLOSURE

The PID Act requires that this Service and Assessment Plan and each Annual Service Plan Update include a copy of the notice form required by Section 5.014 of the Texas Property Code. The homebuilder or any seller of property within the PID may include the required disclosure in its notice to purchaser as long as the notice complies with and provided the information from this Service and Assessment Plan as required by Section 5.014 of the Texas Property Code. The homebuyer disclosure is attached hereto as Appendix E and may be updated in an Annual Service Plan Update.

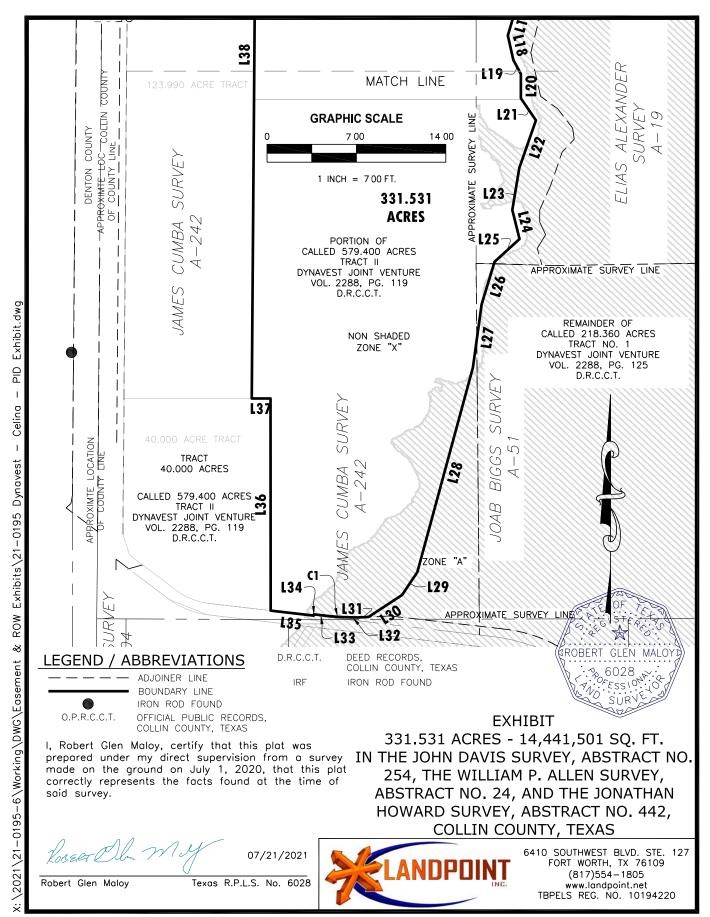
APPENDIX A PID MAP



PAGE 2 OF 7 DRAWN BY: JEG CHECKED BY: RGM JOB NO. 21-1095



PAGE 3 OF 7 DRAWN BY: JEG CHECKED BY: RGM JOB NO. 21-0195



PAGE 4 OF 7 DRAWN BY: JEG CHECKED BY: RGM JOB NO. 21-0195







APPENDIX B ESTIMATED COSTS OF AUTHORIZED IMPROVEMENTS

HALFF ASSOCIATES, Inc.

AVO: 043789.001

 CLIENT:
 Dynavest
 50s
 213

 PROJECT:
 Legacy Ridge
 60s
 94

 DATE:
 9/3/2021
 TOTAL LOTS
 421

 AREA (ACRES)
 91

CIVIL COST ESTIMATE

ENGINEERS EXPLORATORY OPINION OF PROBABLE CONSTRUCTION COST *: Preliminary Site Development - Phase 1

Item No.	Description	Unit	Total Quantity	Average Unit Price	Total Amount
	Erosion Control				
1	Inlet Protection - Curb	EA	95	\$118.00	\$11,210
2	Erosion Control Silt Fence	LF	20,000	\$1.55	\$31,000
3	Storm Water Pollution Prevention Plan (SW3P)	LS	1	\$11,000.00	\$11,000
4	Over Seeding Lots	Acre	91	\$295.00	\$26,845
	Subtotal Erosion Control				\$80,055
	Earthwork				
5	Clearing and Grubbing	Acre	91	\$1,650.00	\$150,150
6	Cut	CY	220,000	\$2.00	\$440,000
7	Fill	CY	220,000	\$2.00	\$440,000
8	Import (potential import from Ph 2 and 3)	CY	0	\$10.00	\$0
9	Export	CY	0	\$10.00	\$0
10	Lot Grading - Rough	LOT	421	\$150.00	\$63,150
11	Lot Grading - Final	LOT	421	\$125.00	\$52,625
12	40s Lot Moisture Conditoning - (7'-10' Depth)	LOT	114	\$2,560.00	\$291,840
13	50s Lot Moisture Conditoning - (7'-10' Depth)	LOT	213	\$3,000.00	\$639,000
14	60s Lot Moisture Conditoning - (7'-10' Depth)	LOT	94	\$3,600.00	\$338,400
	Subtotal Earthwork				\$2,415,16
	Retaining Walls				
15	Variable Height (4-Foot or Less) Retaining Wall (Not Included)	SF	10,000	\$15.00	\$150,000
16	Variable Height (Greater Than 4-Foot) Retaining Wall (Not Included)	SF	32,000	\$20.00	\$640,000
10	Subtotal Retaining Walls	- SF	32,000	φ20.00	\$790,000
	Devement and Bood Improvements				
17	Pavement and Road Improvements Paintered Concrete Pavement 20' R.R. /7 inch. 4000 RSI)	SY	68,000	£39.00	\$2,584,000
18	Reinforced Concrete Pavement - 29' B-B (7-inch, 4000 PSI) MOISTURE CONDITIONED SUBGRADE (48-INCH DEPTH)	SY	77,520	\$38.00 \$3.00	\$2,584,000
19		TON	12,907	\$140.00	\$1,806,980
20	Lime (Hydrated; Dry) 5" Thick Sidewalk	SY	22,500	\$38.00	\$855,000
21		EA	68	\$1,500.00	\$102,000
22	Curb Ramp 12-ft wide Reinforced Conc.Pavement -SUP Trail (6-inch thick, 3,600PSI)	SY	5,066	\$60.00	\$303,960
22	Subtotal Private Road Improvements	31	5,000	\$60.00	\$5,884,50
	Storm Drainage				
23	18-Inch Class III RCP	LF	6,000	\$50.00	\$300,00
24	24-Inch Class III RCP	LF	2,500	\$64.00	\$160,000
25	30-Inch Class III RCP	LF	800	\$80.00	\$64,00
26	36-Inch Class III RCP	LF	500	\$105.00	\$52,50
27	42-Inch Class III RCP	LF	1,300	\$140.00	\$182,000
28	48-Inch Class III RCP	LF	950	\$160.00	\$152,00
29	54-Inch Class III RCP	LF	400	\$180.00	\$72,00
30	60-Inch Class III RCP	LF	200	\$225.00	\$45,000
31	5x5 Class III RCB	LF	300	\$250.00	\$75,00
32	Junction Box - 4'x4'	EA	22	\$5,500.00	\$121,00
33	Junction Box - 5'x5'	EA	9	\$9,500.00	\$85,50
34	Junction Box - 6'x6'	EA	2	\$10,000.00	\$20,00
35	Standard Curb Inlet	EA	95	\$3,500.00	\$332,500
36	Type "B' Headwall	EA	11	\$30,000.00	\$330,000
	Subtotal Storm Drainage System				\$1,991,500

114

40s

Item No.	Description	Unit	Total Quantity	Average Unit Price	Total Amount
	Water				
37	8-inch PVC Water Line (including bends)	LF	13,000	\$25.50	\$331,500
38	12-inch PVC Water Line (including bends)	LF	8,000	\$30.00	\$240,000
39	Trench Safety	LF	21,000	\$1.00	\$21,000
40	Testing (Excluding Geopack)	LF	21,000	\$1.00	\$21,000
41	12"x8" Tee	EA	8	\$1,300.00	\$10,400
42	8"x8" Tee	EA	11	\$1,250.00	\$13,750
43	8"X8" Cross	EA	3	\$1,300.00	\$3,900
44	8"X12" Cross	EA	3	\$1,250.00	\$3,750
45	8-inch Gate Valve	EA	59	\$1,280.00	\$75,520
46	12-inch Gate Valve	EA	23	\$2,200.00	\$50,600
47	1 Inch Water Service	EA	420	\$540.00	\$226,800
48	Fire Hydrant Assembly (TEE, VALVE, 6" DI)	EA	10	\$4,250.00	\$42,500
	Subtotal Water System				\$1,040,720
	Sanitary Sewer				
49	8-inch PVC SDR-35 Sanitary Sewer Line	LF	16,200	\$33.00	\$534,600
50	12-inch PVC SDR-35 Sanitary Sewer Line	LF	4,000	\$38.00	\$152,000
51	Trench Safety	LF	20,200	\$1.00	\$20,200
52	Testing (Excluding Geopack)	LF	20,200	\$1.00	\$20,200
53	4-foot Diameter Standard Sanitary Sewer Manhole	EA	94	\$5,500.00	\$517,000
54	6" Service Lines	LOT	421	\$690.00	\$290,490
	Subtotal Sanitary Sewer System				\$1,534,490
	Soft Costs				
55	Entry Monumentation	LS	2	\$50,000.00	\$100,000
56	Landscape & Irrigation	LS	1	\$570,000.00	\$570,000
57	Hardscape	LF	3,770	\$95.00	\$358,150
58	3% Inspection Fees	%	1	\$313,536.30	\$313,536
59	2% PP&M Bonds	%	1	\$209,024.20	\$209,024
	Subtotal Soft Costs				\$1,550,711
			Subtotal		\$15,287,141
	Contracted Engi				\$1,581,500
		2.5% (Contingency		\$382,179
			TOTAL	\$40,975.82	\$17,250,819

This statement was prepared utilizing standard cost estimate practices. This statement excludes "soft" costs including, but not limited to, administrative costs, financing costs, construction management, surveying, geotechnical investigations, and construction materials testing. It is understood and agreed that this is an estimate only, and that Engineer shall not be liable to Owner or to a third party for any failure to accurately estimate the cost of the project, or any part thereof.

^{*}Franchise utilities such as gas, telecommunication and electrical are excluded from this estimate.

^{**}Electric service, wiring and light poles with light fixtures to be provided by electric utility company; therefore, they are excluded from this estimate.



Project Name: Legacy Hills Client Name: Centurion American City: Celina, TX County: Collin Date: August 20, 2021 Project Number: 01.0028.006 Concept Lot Count: 192 Gross Acreage: 40

SINGLE FAMILY POD 10

Water System Cost				
ITEM	UNIT	QUANTITY	UNIT PRICE	TOTAL
8" P.V.C. WATER LINE	LF	10972	\$25.50	\$279,786.00
8" GATE VALVE & BOX	EA	56	\$1,375.00	\$77,000.00
2" FLUSHING VALVE	EA	3	\$2,200.00	\$6,600.00
1" SINGLE WATER SERVICE	EA	192	\$540.00	\$103,680.00
CONNECT TO EXISTING WATER LINE	EA	2	\$3,000.00	\$6,000.00
FIRE HYDRANT ASSEMBLY	EA	24	\$4,250.00	\$102,000.00
IRRIGATION SERVICES	EA	4	\$1,800.00	\$7,200.00
2 - 4" P.V.C. IRRIGATION CROSSINGS	LF	500	\$17.00	\$8,500.00
REMOVE EXISTING FLUSHING VALVE	EA	2	\$750.00	\$1,500.00
TESTING (EXCLUDING GEOTECH.)	LF	10972	\$1.00	\$10,972.00
TRENCH SAFETY	LF	10972	\$1.00	\$10,972.00
		SI	UB-TOTAL	\$614,210.00

Note: Water lines include all fittings

Wastewater System Cost

ITEM	UNIT	QUANTITY	UNIT PRICE	TOTAL
8" P.V.C. PIPE (0'-10' DEEP)	LF	7840	\$33.00	\$258,720.00
4' DIA. WW MH W/ INT EPOXY COATING	EA	17	\$5,500.00	\$93,500.00
5' DIA. WW MH W/ INT EPOXY COATING (ALL MHs OVER 12')	EA	17	\$9,600.00	\$163,200.00
4" SERVICE LINES	EA	192	\$575.00	\$110,400.00
CONNECT TO EX. WW MH	EA	1	\$2,500.00	\$2,500.00
TESTING (EXCLUDING GEOTECH.)	LF	7840	\$1.00	\$7,840.00
TRENCH SAFETY	LF	7840	\$1.00	\$7,840.00
		SI	UB-TOTAL	\$644,000.00

Storm Drain System Cost

ITEM	UNIT	QUANTITY	UNIT PRICE	TOTAL
24" R.C.P.	LF	2194	\$64.00	\$140,416.00
36" R.C.P.	LF	2743	\$105.00	\$288,015.00
42" R.C.P.	LF	549	\$140.00	\$76,860.00
10' CURB INLET	EA	32	\$3,500.00	\$112,000.00
42" SLOPED HEADWALL	EA	2	\$3,000.00	\$6,000.00
ROCK RIP-RAP	SY	100	\$85.00	\$8,500.00
TESTING & TV INSPECTION	LF	5486	\$1.50	\$8,229.00
TRENCH SAFETY	LF	5486	\$1.00	\$5,486.00
		S	UB-TOTAL	\$645,506.00

Dry Utility Cost

			SUB-TOTAL	\$277,000.00
STREET LIGHT	EA	34	\$2,500.00	\$85,000.00
DRY UTILITIES	LOT	192	\$1,000.00	\$192,000.00
ITEM	UNIT	QUANTITY	UNIT PRICE	TOTAL

Roadway and Paving Cost

ITEM	UNIT	QUANTITY	UNIT PRICE	TOTAL
7" REINFORCED CONCRETE STREET PVMT. W/ CURB	SY	32606	\$38.00	\$1,239,028.00
7" REINFORCED CONCRETE ALLEY/MEWS PVMT.	SY	13854	\$39.50	\$547,233.00
6" LIME-STABILIZED SUBGRADE (INCL. LIME)	SY	53959	\$6.00	\$323,754.00
BARRIER FREE RAMPS	EA	125	\$1,500.00	\$187,500.00
STREET SIGN	EA	40	\$1,400.00	\$56,000.00
TRAFFIC HANDLING	LS	1	\$1,500.00	\$1,500.00
			SUB-TOTAL	\$2.355.015.00



Earthwork and E&S Cost

ITEM	UNIT	QUANTITY	UNIT PRICE	TOTAL
CLEARING AND GRUBBING	ACRE	40	\$1,650.00	\$66,000.00
MASS GRADING - EXCAVATION	CY	194000	\$1.95	\$378,300.00
ROUGH LOT GRADING	LOT	192	\$100.00	\$19,200.00
FINAL LOT GRADING	LOT	192	\$185.00	\$35,520.00
RETAINING WALL	LOT	192	\$2,000.00	\$384,000.00
EROSION CONTROL	LOT	192	\$350.00	\$67,200.00
CONSTRUCTION ENTRANCE	EA	1	\$2,000.00	\$2,000.00
INLET PROTECTION	EA	32	\$150.00	\$4,800.00
SILT FENCE	LF	2870	\$1.35	\$3,874.50
5.5' DEPTH MOISTURE CONDITIONING - 40' LOT	LOT	192	\$1,540.00	\$295,680.00
TEMPORARY SEDIMENT BASIN	EA	1	\$5,000.00	\$5,000.00
			SUB-TOTAL	\$1 261 574 50

Landscape Cost

ITEM	UNIT	QUANTITY	UNIT PRICE	TOTAL
ENTRY MONUMENTATION	EA	1	\$50,000.00	\$50,000.00
LANDSCAPE AND IRRIGATION	LS	1	\$600,000.00	\$600,000.00
HARDSCAPE	LF	1000	\$95.00	\$95,000.00
			SUB-TOTAL	\$745,000.00

СI	IA	A	A A	٨	R١

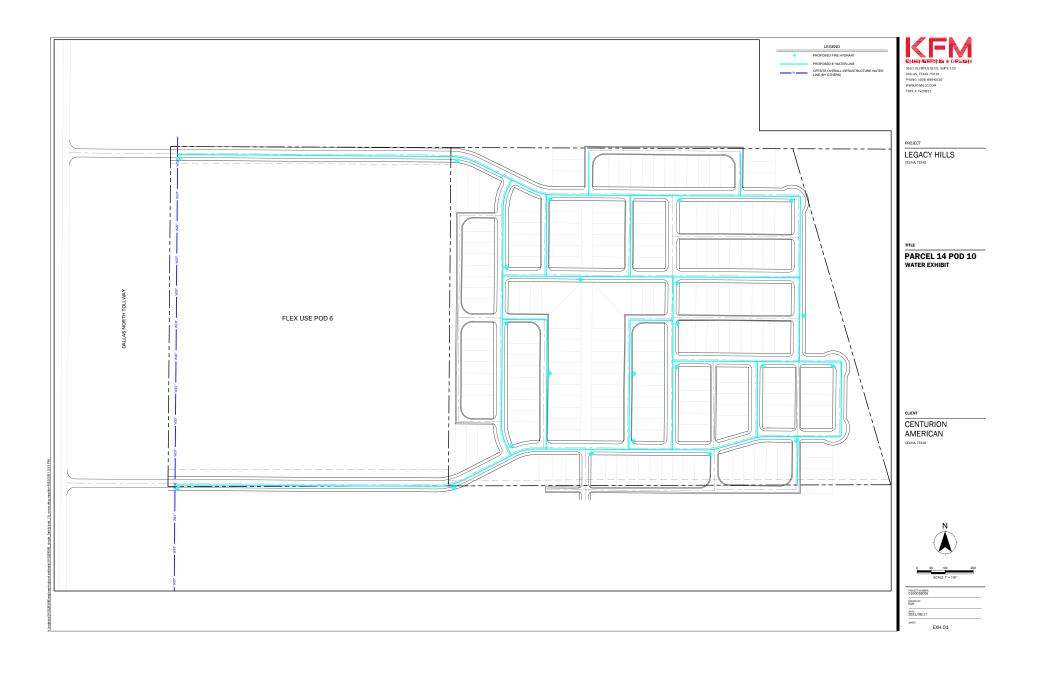
SUMMART		
SUM OF CONSTRUCTION COSTS		\$6,542,305.50
CONTINGENCY	2.5%	\$163,557.64
SUB-TOTAL		\$6,705,863.14
ENGINEER, SURVEY, CM/PM, & GEOTECH FEES	10%	\$670,586.31
INSPECTION FEE	3%	\$201,175.89
PAYMENT AND PERFORMANCE BOND	2%	\$134,117.26
TOTAL CONSTRUCTION COST		\$7,711,742.61

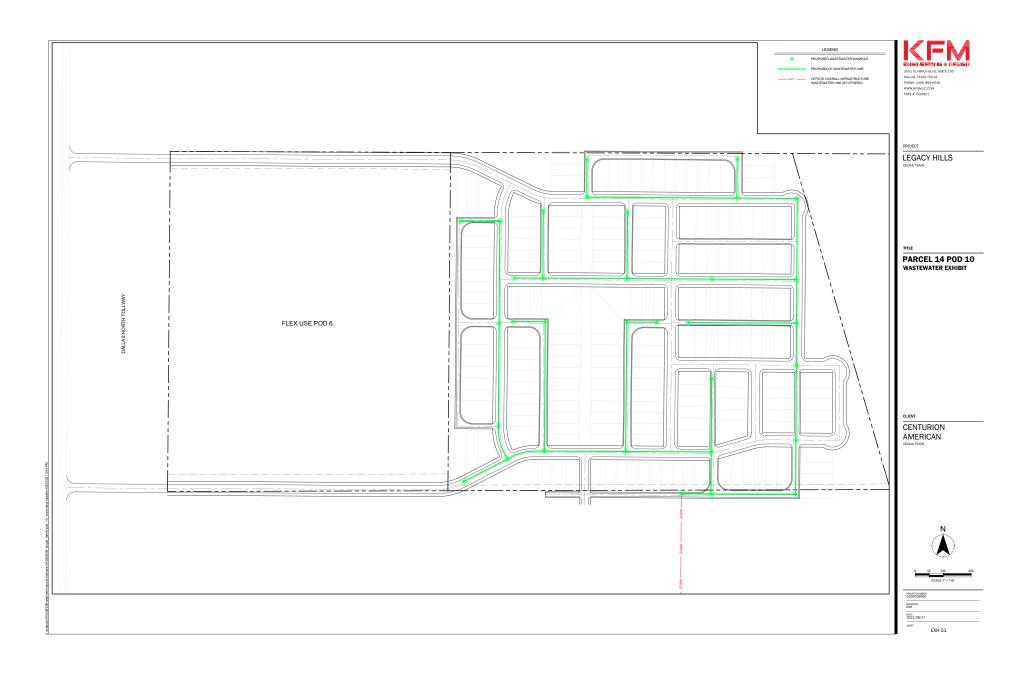
Assumptions:

- At the time of this OPC, geotechnical recommendations for pavement subgrade and soil moisture conditioning were not available.
- The OPC was prepared without the benefit of overall grading, utility, and drainage plans for a 'high level' analysis of the site. The OPC should be updated as additional information and designs are available.
- The OPC does not include any miscellaneous costs for permits, platting, fees (impact, planning, etc.), or any other process or procedure required by the City of Celina or additional governing authorities.
- This OPC does not include costs of offsite water or wastewater utilities necessary to provide service to the site.

This Engineer's opinion of probable cost is made on the basis of the Engineer's experience and best judgment as a design professional. This opinion of probable cost does not include city fees; such as easement acquisition, permits, and application fees among others. It must be recognized that any evaluation of work to be performed to construct this project must be by necessity and is speculative in nature until completion of its actual detailed design. In addition the Engineer has no control over the cost of labor, materials or services to be furnished by others or over market conditions. Accordingly, Knight, Fowler & Millsap, LLC. cannot guarantee that actual costs will not vary from the opinions expressed herein.

APPENDIX C DIAGRAMS OF THE AUTHORIZED IMPROVEMENTS





APPENDIX D LEGAL DESCRIPTION

LEGAL DESCRIPTION

Being a 331.531 acre tract of land situated in the James Cumba Survey Abstract—242, the Joab Biggs Survey Abstract—51, the John Davis Survey Abstract—254, and the Elias Alexander Survey Abstract—19, Collin County, Texas and being a portion of that certain called 579.400 acre tract of land, described as Tract II, as conveyed to Dynavest Joint Venture by deed of record in Volume 2288, Page 119, Deed Records of Collin County, Texas and being a portion of that certain called 100.474 acre tract of land, described as Tract I, as conveyed to Dynavest Joint Venture by deed of record in Volume 2288, Page 119, Deed Records of Collin County, Texas and being more particularly described by metes and bounds and follows:

BEGINNING at a 5/8-inch iron rod found for the Northeast corner of the tract herein described in the North line of said 100.474 acre tract of land, as conveyed to Dynavest Joint Venture by said Volume 2288 Page 119, recorded in Volume 5843, Page 119, Official Public Records of Collin County, Texas;

THENCE S89'48'36"E, with the North line of said 100.474 acre tract of land, and being in the West line of that certain called 947.705 acre tract of land as conveyed to Jody Furlong Lawyer by deed of record in Instrument No. 20180828001079900, Deed Records of Collin County, Texas,

THENCE with the north line of said 100.474 acre tract of land, the following calls:

THENCE South 16'14'08" East, 1,248.38 feet to a point;

THENCE South 89°50'48" West, 735.77 feet to a point;

THENCE South 0'18'38" West, 1,480.55 feet to a point;

THENCE South 89'30'00" East, 1,451.50 feet to a point;

THENCE South 0.54'05" West, 160.44 feet to a point;

THENCE South 36°05'31" East, 124.81 feet to a point;

THENCE South 7°19'29" West, 553.21 feet to a point;

THENCE South 80°56'00" West, 362.90 feet to a point;

THENCE South 38°15'13" West, 332.04 feet to a point;

THENCE South 10°04'32" West, 271.51 feet to a point;

THENCE South 54.06'16" West, 181.55 feet to a points

THENCE South 62'40'31" East, 153.52 feet to a point;

THENCE South 20'47'48" East, 346.98 feet to a point;

EXHIBIT

331.531 ACRES - 14,441,501 SQ. FT.
IN THE JOHN DAVIS SURVEY, ABSTRACT NO.
254, THE WILLIAM P. ALLEN SURVEY,
ABSTRACT NO. 24, AND THE JONATHAN
HOWARD SURVEY, ABSTRACT NO. 442,
COLLIN COUNTY, TEXAS

I, Robert Glen Maloy, certify that this plat was I prepared under my direct supervision from a survey made on the ground on July 1, 2020, that this plat correctly represents the facts found at the time of said survey.

lossed Olm My

Robert Glen Maloy

07/21/2021

Texas R.P.L.S. No. 6028



6410 SOUTHWEST BLVD. STE. 127 FORT WORTH, TX 76109 (817)554-1805 www.landpoint.net TBPELS REG. NO. 10194220 THENCE South 56'54'41" East, 296.19 feet to a point; THENCE North 83°24'10" West, 111.05 feet to a point; THENCE South 16'45'56" East, 55.79 feet to a point; THENCE South 6'40'13" West, 10.03 feet to a point; THENCE South 16'19'39" West, 277.69 feet to a point; THENCE North 83'19'47" West, 339.20 feet to a point; THENCE South 12'42'42" East, 196.66 feet to a point; THENCE North 0'03'01" West, 1,661.21 feet to a point; THENCE South 28'28'44" East, 123.07 feet to a point; THENCE South 89'57'41" West, 147.08 feet to a point; THENCE South 0'00'00" East, 190.89 feet to a point; THENCE North 0°26'51" East, 5,386.54 feet to a point; THENCE South 34'19'04" East, 209.63 feet to a point; THENCE South 89°30'00" East, 826.10 feet to a point; THENCE South 19'17'22" West, 395.03 feet to a point; THENCE North 0'18'32" East, 1,480.32 feet to a point; THENCE South 9'24'41" West, 333.41 feet to a point; THENCE South 89'50'48" West, 822.57 feet to a point; THENCE South 13'59'33" East, 234.35 feet to a point; THENCE North 0°26'50" East, 1,207.15 feet to a point; THENCE South 89°47'54" East, 1,219.89 feet to the POINT OF THENCE South 47'40'23" West, 264.27 feet to a point; BEGINNING Containing 14,441,466 square feet, 331.531 acres of land, more or less. THENCE South 16.59'14" West, 348.90 feet to a point; THENCE South 7'47'51" West, 499.92 feet to a point; THENCE South 15°12'20" West, 1,659.85 feet to a point;

THENCE North 89°00'54" West, 83.16 feet to the beginning of a curve; Along a curve to the right, having a radius of 1545.00 feet, an arc length of 150.44 feet, a delta angle of 05°34'44", and a chord which bears N86°11'32"W, a distance of 150.38 feet for a point of tangency;



EXHIBIT

331.531 ACRES - 14,441,501 SQ. FT.
IN THE JOHN DAVIS SURVEY, ABSTRACT NO.
254, THE WILLIAM P. ALLEN SURVEY,
ABSTRACT NO. 24, AND THE JONATHAN
HOWARD SURVEY, ABSTRACT NO. 442,
COLLIN COUNTY, TEXAS

I, Robert Glen Maloy, certify that this plat was prepared under my direct supervision from a survey made on the ground on July 1, 2020, that this plat correctly represents the facts found at the time of said survey.

THENCE South 33'44'35" West, 215.20 feet to a point;

THENCE South 56'45'49" West, 314.03 feet to a point;

THENCE South 87°25'43" West, 84.55 feet to a point;

losser Obn My

Robert Glen Maloy

07/21/2021

Texas R.P.L.S. No. 6028



6410 SOUTHWEST BLVD. STE. 127 FORT WORTH, TX 76109 (817)554-1805 www.landpoint.net TBPELS REG. NO. 10194220

LINE TABLE				
LINE	DIRECTION	LENGTH		
LI	S16°14'08"E	1248.38'		
L2	S89°50'48"W	735.77'		
L3	S00°18'38"W	1480.55'		
L4	S89°30'00"E	1451.50'		
L5	S00°54'05"W	160.44'		
L6	\$36°05'31"E	124.81'		
L7	S07°19'29"W	553.21'		
L8	\$80°56'00"W	362.90'		
L9	\$38°15'13"W	332.04'		
L10	S10°04'32"W	271.51'		
Ш	S54°06'16"W	181.55'		
L12	S08°28'11"W	147.80'		
L13	S62°40'31"E	153.52'		
L14	S20°47'48"E	346.98'		
L15	S56°54'41"E	296.19'		
L16	\$16°45'56"E	55.79'		
L17	\$16°19'39"W	277.69'		
L18	S12°42'42"E	196.66'		
L19	S28°28'44"E	123.07'		
L20	S00°00'00"E	190.89'		

LINE TABLE				
LINE	DIRECTION	LENGTH		
L21	S34°19'04"E	209.63'		
L22	\$19°17'22"W	395.03'		
L23	S09°24'41"W	333.41'		
L24	S13°59'33"E	234.35'		
L25	S47°40'23"W	264.27'		
L26	\$16°59'14"W	348.90'		
L27	S07°47'51"W	499.92'		
L28	\$15°12'20"W	1659.85'		
L29	\$33°44'35"W	215.20'		
L30	\$56°45'49"W	314.03'		
L31	S87°25'43"W	84.55'		
L32	N89°00'54"W	83.16'		
L33	N83°24'10"W	111.05'		
L34	S06°40'13"W	10.03'		
L35	N83°19'47"W	339.20'		
L36	N00°03'01"W	1661.21'		
L37	S89°57'41"W	147.08'		
L38	N00°26'51"E	5386.54'		
L39	S89°30'00"E	826.10'		
L40	N00°18'32"E	1480.32'		

LINE TABLE				
LINE	DIRECTION	LENGTH		
L41	\$89°50'48"W	822.57'		
L42	N00°26'50"E	1207.15'		
L43	S89°47'54"E	1219.89'		

CURVE TABLE					
CURVE	LENGTH	RADIUS	DELTA	CHORD BEARING	CHORD LENGTH
C1	150.44'	1545.00'	5°34'44"	N86°11'32''W	150.38'



I, Robert Glen Maloy, certify that this plat was prepared under my direct supervision from a survey made on the ground on July 1, 2020, that this plat correctly represents the facts found at the time of said survey.

EXHIBIT
331.531 ACRES - 14,441,501 SQ. FT.
IN THE JOHN DAVIS SURVEY, ABSTRACT NO.
254, THE WILLIAM P. ALLEN SURVEY,
ABSTRACT NO. 24, AND THE JONATHAN
HOWARD SURVEY, ABSTRACT NO. 442,
COLLIN COUNTY, TEXAS

Robert Glen Maloy Texas

07/21/2021

Texas R.P.L.S. No. 6028



6410 SOUTHWEST BLVD. STE. 127 FORT WORTH, TX 76109 (817)554-1805 www.landpoint.net TBPELS REG. NO. 10194220

PAGE 6 OF 7 DRAWN BY: JEG CHECKED BY: RGM JOB NO. 21-0195

APPENDIX E HOMEBUYER DISCLOSURE

AFTER RECORDING	RETURN T	°O:	
	_		
	_		
]¹		
NOTICE OF OBL	(O PAY IMPROVEMENT DISTRICT A CITY OF CELINA, TEXAS ING THE FOLLOWING PROPERTY	
-		STREET ADDRESS	_
LOT	TYPE	PRINCIPAL ASSESSMENT: \$_	
to the City of Celina, Te project (the "Authorized	exas (the "Cit d Improveme	property described above, you are oblig y"), for the costs of a portion of a public ents") undertaken for the benefit of the (the "District") created under Subchapte	improvement or services property within <i>Legacy</i>

AN ASSESSMENT HAS BEEN LEVIED AGAINST YOUR PROPERTY FOR THE AUTHORIZED IMPROVEMENTS, WHICH MAY BE PAID IN FULL AT ANY TIME. IF THE ASSESSMENT IS NOT PAID IN FULL, IT WILL BE DUE AND PAYABLE IN ANNUAL INSTALLMENTS THAT WILL VARY FROM YEAR TO YEAR DEPENDING ON THE AMOUNT OF INTEREST PAID, COLLECTION COSTS, ADMINISTRATIVE COSTS, AND DELINQUENCY COSTS.

Government Code.

The exact amount of the assessment may be obtained from the City. The exact amount of each annual installment will be approved each year by the City Council in the annual service plan update for the district. More information about the assessments, including the amounts and due dates, may be obtained from the City.

Your failure to pay any assessment or any annual installment may result in penalties and interest being added to what you owe or in a lien on and the foreclosure of your property.

¹ To be included in separate copy of the notice required by Section 5.0143, Tex. Prop. Code, to be executed at the closing of the purchase and sale and to be recorded in the deed records of Collin County.

_	-	es receipt of this notice before the effective date of operty at the address described above.	ρf
DATE:		DATE:	
SIGNATURE PURCHASER	OF	SIGNATURE OF PURCHASER	
_	<u> </u>	viding this notice to the potential purchaser before chase of the real property at the address describe	
DATE:		DATE:	
SIGNATURE OF SI	ELLER	SIGNATURE OF SELLER] ²	

 $^{^2}$ To be included in copy of the notice required by Section 5.014, Tex. Prop. Code, to be executed by seller in accordance with Section 5.014(a-1), Tex. Prop. Code.

required by Section 5.0143, Texas Prop	erty Code, as ame	nded.	
DATE:		DATE:	
SIGNATURE OF PURCHASER		SIGNATURE PURCHASER	OF
STATE OF TEXAS	§ 8		
COUNTY OF COLLIN	\$ \$ \$		
The foregoing instrument was action of the foregoing instrument and acknowledged therein expressed.	e to be the person(s	s) whose name(s) is/are subscr	
Given under my hand and seal o	of office on this		
Notary Public, State of Texas] ³			

The undersigned purchaser acknowledges receipt of this notice before the effective date of

a binding contract for the purchase of the real property at the address described above. The undersigned purchaser acknowledged the receipt of this notice including the current information

³ To be included in separate copy of the notice required by Section 5.0143, Tex. Prop. Code, to be executed at the closing of the purchase and sale and to be recorded in the deed records of Collin County.

DATE:

DATE:

SIGNATURE OF SELLER

STATE OF TEXAS

\$
COUNTY OF COLLIN

The foregoing instrument was acknowledged before me by _____ and ____, known to me to be the person(s) whose name(s) is/are subscribed to the foregoing instrument and acknowledged to me that he or she executed the same for the purposes therein expressed.

Given under my hand and seal of office on this ______, 20__.

The undersigned seller acknowledges providing a separate copy of the notice required

by Section 5.014 of the Texas Property Code including the current information required by Section 5.0143, Texas Property Code, as amended, at the closing of the purchase of the real

⁴ To be included in separate copy of the notice required by Section 5.0143, Tex. Prop. Code, to be executed at the closing of the purchase and sale and to be recorded in the deed records of Collin County.

ASSESSMENT PER UNIT, PROJECTED LEVERAGE AND PROJECTED TAX RATE EQUIVALENTS

Appendix F

For purposes of calculating and allocating the Assessments, the Assessed Property has been classified in one of three Lot Types.

"Lot Type 1" means lots identified as such on the Assessment Roll, being lots typically with a Lot width of approximately 60 feet, as provided by Zoning Ordinance.

"Lot Type 2" means lots identified as such on the Assessment Roll, being lots typically with a Lot width of approximately 50 feet, as provided by Zoning Ordinance.

"Lot Type 3" means lots identified as such on the Assessment Roll, being lots typically with a Lot width of approximately 40 feet, as provided by Zoning Ordinance.

A) Proposed Development

The following table shows the proposed residential units to be developed within Phase #1A-1B.

<u>Table F-1</u> Proposed Development- Phase #1A-1B

Proposed Development	Phase #1A	Phase #1B	Measurement
Single-Family - 60 Ft	94	0	Units
Single-Family - 50 Ft	213	0	Units
Single-Family - 40 Ft	114	192	Units
Total	421	192	Units

B) Calculation of Equivalent Units

As explained under Section IV, for purpose of this Service and Assessment Plan, the City Council has determined that the Actual Costs of the Authorized Improvements to be financed with the Phase #1A Reimbursement Agreement and/or Phase #1B Reimbursement Agreement shall be allocated to the Phase #1A Assessed Property and the Phase #1B Assessed Property by spreading the entire Assessment across the Parcels in Phase #1A and Phase #1B, as applicable, based on the estimated Equivalent Units therein.

For purposes of this Plan, the City Council has determined that the Assessments shall be allocated to the Assessed Property on the basis of the average home value of each Lot Type, and that such method of allocation will result in the imposition of equal shares of the Assessments on Parcels similarly benefited. In determining the average home value of each Lot Type, the City Council has taken into consideration (i) the type of lots (i.e., 60 Ft lots, 50 Ft lots, 40 Ft lots, etc.); (ii) current and projected home prices; (iii) the costs of the Authorized Improvements, and (iv) the ability of different property types to utilize and benefit from the Authorized Improvements.

Having taken into consideration the matters described above, the City Council has determined that allocating the Assessments among Parcels based on average home value is best accomplished by creating classifications of benefited Parcels based on the Lot Types described above. These

classifications from Lot Type 1 (60 Ft Lot) representing the highest value to Lot Type 3 (40 Ft Lot) representing the lowest value for residential lots are set forth in Table F-2 below. Assessments are allocated to each Lot Type on the basis of the average home value for each class of lots. This is accomplished by giving each Lot Type an Equivalent Unit factor. Equivalent units are the ratio of the average value of lots within each assessment class, setting the Equivalent Unit factor for Lot Type 1 (60 Ft) to 1.0.

Table F-2
Equivalent Unit Factors

Lot Type	Estimated Average Unit Value	Equivalent Uni Factor	
Lot Type 1 (60 Ft)	\$412,500	1.000	per unit
Lot Type 2 (50 Ft)	\$343,750	0.833	per unit
Lot Type 3 (40 Ft)	\$275,000	0.667	per unit

The total Equivalent Units for the Phase #1A-1B are shown in Table F-3 below as calculated based on the Equivalent Unit factors shown above in Table F-2, and the estimated Lot Types and number of units estimated to be built within Phase #1A-1B.

Table F-3
Estimated Equivalent Units- Phase #1A-1B

			Total
Lot Type	No. of units	Equivalent Unit Factor	Equivalent Units
Lot Type 1 (60 Ft)	94	1.000	94.000
Lot Type 2 (50 Ft)	213	0.833	177.429
Lot Type 3 (40 Ft)	306	0.667	204.102
Total Equivalent Units	613		475.531

The total Equivalent Units for the Phase #1A are shown in Table F-4 below as calculated based on the Equivalent Unit factors shown above in Table F-2, and the estimated Lot Types and number of units estimated to be built within Phase #1A.

<u>Table F-4</u> Estimated Equivalent Units- Phase #1A

		Equivalent	Total Equivalent
Lot Type	No. of units	Unit Factor	Units
Lot Type 1 (60 Ft)	94	1.000	94.000
Lot Type 2 (50 Ft)	213	0.833	177.429
Lot Type 3 (40 Ft)	114	0.667	76.038
Total Equivalent Units	421	-	347.467

The total Equivalent Units for the Phase #1B are shown in Table F-5 below as calculated based on the Equivalent Unit factors shown above in Table F-2, and the estimated Lot Types and number of units estimated to be built within Phase #1B.

Table F-5
Estimated Equivalent Units- Phase #1B

Lot Type	No. of units	Equivalent Unit Factor	Total Equivalent Units
Lot Type 1 (60 Ft)	0	1.000	0.000
Lot Type 2 (50 Ft)	0	0.833	0.000
Lot Type 3 (40 Ft)	192	0.667	128.064
Total Equivalent Units	192		128.064

C) Allocation of Assessments to Lots within Phase #1A

The total amount of the Phase #1A Reimbursement Agreement which represents the total Assessment to be allocated on all Parcels within Phase #1A, is \$9,718,232. As shown in Table F-4, there are a total of 347.467 Equivalent Units in Phase #1A, resulting in an Assessment per Unit of \$27,968.79 (i.e., \$9,718,232 \div 347.467 = \$27,968.79).

Table F-6 below sets forth the Assessment per dwelling unit within Phase #1A.

Table F-6
Assessment Per Unit – Phase #1A

		Assessment				
	Planned	per Equivalent	Equivalent			Total
Type	No. of Units	Equivalent Unit	Unit Factor	Assessn	nent per Unit	Assessments
Lot Type 1 (60 Ft)	94	\$27,968.79	1.000	\$27,968.79	per dwelling unit	\$2,629,067
Lot Type 2 (50 Ft)	213	\$27,968.79	0.833	\$23,298.00	per dwelling unit	\$4,962,475
Lot Type 3 (40 Ft)	114	\$27,968.79	0.667	\$18,655.18	per dwelling unit	\$2,126,691
Total	421					\$9,718,232

The projected leverage calculated the projected leverage calculated based on the estimated land values, finished lot values and home values for each unit within Phase #1A is shown in Table F-7 on the following page.

<u>Table F-7</u> Projected Leverage – Phase #1A

	Planned No. of	Estimated Finished Lot Value	Projected Home Value per	Assessment	Leverage (Lot	Leverage (Home
Description	Units	per unit	unit	per Unit ¹	Value)	Value)
Lot Type 1 (60 Ft)	94	\$72,000	\$412,500	\$27,969	2.57	14.75
Lot Type 2 (50 Ft)	213	\$60,000	\$343,750	\$23,298	2.58	14.75
Lot Type 3 (40 Ft)	114	\$48,000	\$275,000	\$18,655	2.57	14.74

^{1 –} Amounts are rounded to the nearest dollar amount.

The projected tax rate equivalent per unit calculated based on the estimated finished lot values and home values for each unit within Phase #1A is shown in Table F-8 below.

<u>Table F-8</u> Estimated Tax Rate Equivalent per unit – Phase #1A

Description	Planned No. of Units	Estimated Finished Lot Value per unit	Projected Home Value per unit	Projected Average Annual Installment per unit	Tax Rate Equivalent (per \$100 Lot Value)	Tax Rate Equivalent (per \$100 Home Value)
Lot Type 1 (60 Ft)	94	\$72,000	\$412,500	\$1,832	\$2.52	\$0.444
Lot Type 2 (50 Ft)	213	\$60,000	\$343,750	\$1,526	\$2.54	\$0.444
Lot Type 3 (40 Ft)	114	\$48,000	\$275,000	\$1,222	\$2.55	\$0.444

The Assessment and Annual Installments for each Parcel or Lot located within Phase #1A is shown on the Phase #1A Assessment Roll, attached as Appendix G, and no Assessment shall be changed except as authorized by this Service and Assessment Plan and the PID Act.

D) Allocation of Assessments to Lots within Phase #1B

The total amount of the Phase #1B Reimbursement Agreement which represents the total Assessment to be allocated on all Parcels within Phase #1B, is \$3,581,795. As shown in Table F-5, there are a total of 128.064 Equivalent Units in Phase #1B, resulting in an Assessment per Unit of \$27,968.79 (i.e., \$3,581,795 \div 128.064 = \$27,968.79).

Table F-9 on the following page sets forth the Assessment per dwelling unit within Phase #1B.

Table F-9
Assessment Per Unit – Phase #1B

Туре	Planned No. of Units	Assessment per Equivalent Unit	Equivalent Unit Factor	Assessn	aent per Unit	Total Assessments
Lot Type 1 (60 Ft)	-	-	-	-	-	-
Lot Type 2 (50 Ft)	-	-	-	-	-	-
Lot Type 3 (40 Ft)	192	\$27,968.79	0.667	\$18,655.18	per dwelling unit	\$3,581,795
Total	192					\$3,581,795

The projected leverage calculated the projected leverage calculated based on the estimated land values, finished lot values and home values for each unit within Phase #1B is shown in Table F-10 below.

<u>Table F-10</u> Projected Leverage – Phase #1B

Description	Planned No. of Units	Estimated Finished Lot Value per unit	Projected Home Value per unit	Assessment per Unit ¹	Leverage (Lot Value)	Leverage (Home Value)
Lot Type 1 (60 Ft)	-	-	-	-	-	-
Lot Type 2 (50 Ft)	-	_	_	-	-	_
Lot Type 3 (40 Ft)	192	\$48,000	\$275,000	\$18,655	2.57	14.74

^{1 –} Amounts are rounded to the nearest dollar amount.

The projected tax rate equivalent per unit calculated based on the estimated finished lot values and home values for each unit within Phase #1B is shown in Table F-11 below.

<u>Table F-11</u> Estimated Tax Rate Equivalent per unit – Phase #1B

Description	Planned No. of Units	Estimated Finished Lot Value per unit	Projected Home Value per unit	Projected Average Annual Installment per unit	Tax Rate Equivalent (per \$100 Lot Value)	Tax Rate Equivalent (per \$100 Home Value)
Lot Type 1 (60 Ft)	-	-	-	-	-	-
Lot Type 2 (50 Ft)	-	-	-	-	-	-
Lot Type 3 (40 Ft)	192	\$48,000	\$275,000	\$1,222	\$2.55	\$0.444

The Assessment and Annual Installments for each Parcel or Lot located within Phase #1B is shown on the Phase #1B Assessment Roll, attached as Appendix H, and no Assessment shall be changed except as authorized by this Service and Assessment Plan and the PID Act.

APPENDIX G PROPOSED PHASE #1A ASSESSMENT ROLL

Appendix G-1 Proposed Phase #1A Assessment Roll

Parcel Equivalent Units Assessment All Parcels 347.467 \$9,718,212

			Administrative	Total Annual
Year ¹	Principal	Interest ²	Expenses ³	Installment
9/30/2022	\$0	\$413,024	\$36,535	\$449,559
9/30/2023	\$186,327	\$413,024	\$37,265	\$636,616
9/30/2024	\$192,903	\$405,105	\$38,011	\$636,019
9/30/2025	\$200,210	\$396,907	\$38,771	\$635,887
9/30/2026	\$208,247	\$388,398	\$39,546	\$636,192
9/30/2027	\$216,285	\$379,547	\$40,337	\$636,170
9/30/2028	\$224,323	\$370,355	\$41,144	\$635,822
9/30/2029	\$233,091	\$360,822	\$41,967	\$635,879
9/30/2030	\$241,859	\$350,915	\$42,806	\$635,581
9/30/2031	\$251,358	\$340,636	\$43,662	\$635,657
9/30/2032	\$260,857	\$329,953	\$44,536	\$635,346
9/30/2033	\$271,087	\$318,867	\$45,426	\$635,380
9/30/2034	\$282,047	\$307,346	\$46,335	\$635,728
9/30/2035	\$293,008	\$295,359	\$47,261	\$635,628
9/30/2036	\$304,699	\$282,906	\$48,207	\$635,811
9/30/2037	\$317,121	\$269,956	\$49,171	\$636,248
9/30/2038	\$329,542	\$256,479	\$50,154	\$636,175
9/30/2039	\$342,695	\$242,473	\$51,157	\$636,325
9/30/2040	\$355,847	\$227,909	\$52,180	\$635,936
9/30/2041	\$370,461	\$212,785	\$53,224	\$636,470
9/30/2042	\$385,075	\$197,040	\$54,289	\$636,404
9/30/2043	\$401,150	\$180,675	\$55,374	\$637,199
9/30/2044	\$417,225	\$163,626	\$56,482	\$637,333
9/30/2045	\$434,031	\$145,894	\$57,611	\$637,537
9/30/2046	\$451,568	\$127,447	\$58,764	\$637,779
9/30/2047	\$469,835	\$108,256	\$59,939	\$638,030
9/30/2048	\$488,833	\$88,288	\$61,138	\$638,259
9/30/2049	\$508,562	\$67,512	\$62,360	\$638,435
9/30/2050	\$529,752	\$45,898	\$63,608	\$639,258
9/30/2051	\$550,212	\$23,384	\$64,880	\$638,475
Total	\$9,718,212	\$7,710,786	\$1,482,140	\$18,911,138

^{1 -} The 9/30/XX dates represent the fiscal year end.

²⁻ Annual Installments are calculated assuming an estimated 4.25% interest rate on the Phase #1A Reimbursement Agreement and will be updated at the time of levy.

^{3 -} Administrative Expenses are estimated and will be updated each year in the Annual Service Plan Updates. Assumes a 2% increase per year.

Appendix G-2 Proposed Phase #1A Assessment Roll by Lot Type

Lot Type Assessment Equivalent Unit Lot Type 1 (60 Ft) \$27,968.73 1.000

			Administrative	Total Annual	
Year ¹	Principal	Interest ²	Expenses ³	Installment	
9/30/2022	\$0	\$1,189	\$105	\$1,294	
9/30/2023	\$536	\$1,189	\$107	\$1,832	
9/30/2024	\$555	\$1,166	\$109	\$1,830	
9/30/2025	\$576	\$1,142	\$112	\$1,830	
9/30/2026	\$599	\$1,118	\$114	\$1,831	
9/30/2027	\$622	\$1,092	\$116	\$1,831	
9/30/2028	\$646	\$1,066	\$118	\$1,830	
9/30/2029	\$671	\$1,038	\$121	\$1,830	
9/30/2030	\$696	\$1,010	\$123	\$1,829	
9/30/2031	\$723	\$980	\$126	\$1,829	
9/30/2032	\$751	\$950	\$128	\$1,829	
9/30/2033	\$780	\$918	\$131	\$1,829	
9/30/2034	\$812	\$885	\$133	\$1,830	
9/30/2035	\$843	\$850	\$136	\$1,829	
9/30/2036	\$877	\$814	\$139	\$1,830	
9/30/2037	\$913	\$777	\$142	\$1,831	
9/30/2038	\$948	\$738	\$144	\$1,831	
9/30/2039	\$986	\$698	\$147	\$1,831	
9/30/2040	\$1,024	\$656	\$150	\$1,830	
9/30/2041	\$1,066	\$612	\$153	\$1,832	
9/30/2042	\$1,108	\$567	\$156	\$1,832	
9/30/2043	\$1,154	\$520	\$159	\$1,834	
9/30/2044	\$1,201	\$471	\$163	\$1,834	
9/30/2045	\$1,249	\$420	\$166	\$1,835	
9/30/2046	\$1,300	\$367	\$169	\$1,836	
9/30/2047	\$1,352	\$312	\$173	\$1,836	
9/30/2048	\$1,407	\$254	\$176	\$1,837	
9/30/2049	\$1,464	\$194	\$179	\$1,837	
9/30/2050	\$1,525	\$132	\$183	\$1,840	
9/30/2051	\$1,583	\$67	\$187	\$1,838	
Total	\$27,969	\$22,191	\$4,266	\$54,426	

 $^{1 - \}text{The } 9/30/XX \text{ dates represent the fiscal year end.}$

^{2 -} Annual Installments are calculated assuming an estimated 4.25% interest rate on the Phase #1A Reimbursement Agreement and will be updated at the time of levy.

^{3 -} Administrative Expenses are estimated and will be updated each year in the Annual Service Plan Updates. Assumes a 2% increase per year.

Appendix G-3 Proposed Phase #1A Assessment Roll by Lot Type

Lot Type Assessment Equivalent Unit Lot Type 2 (50 Ft) \$23,297.96 0.833

			Administrative	Total Annual
Year ¹	Principal	Interest ²	Expenses ³	Installment
9/30/2022	\$0	\$990	\$88	\$1,078
9/30/2023	\$447	\$990	\$89	\$1,526
9/30/2024	\$462	\$971	\$91	\$1,525
9/30/2025	\$480	\$952	\$93	\$1,524
9/30/2026	\$499	\$931	\$95	\$1,525
9/30/2027	\$519	\$910	\$97	\$1,525
9/30/2028	\$538	\$888	\$99	\$1,524
9/30/2029	\$559	\$865	\$101	\$1,524
9/30/2030	\$580	\$841	\$103	\$1,524
9/30/2031	\$603	\$817	\$105	\$1,524
9/30/2032	\$625	\$791	\$107	\$1,523
9/30/2033	\$650	\$764	\$109	\$1,523
9/30/2034	\$676	\$737	\$111	\$1,524
9/30/2035	\$702	\$708	\$113	\$1,524
9/30/2036	\$730	\$678	\$116	\$1,524
9/30/2037	\$760	\$647	\$118	\$1,525
9/30/2038	\$790	\$615	\$120	\$1,525
9/30/2039	\$822	\$581	\$123	\$1,525
9/30/2040	\$853	\$546	\$125	\$1,525
9/30/2041	\$888	\$510	\$128	\$1,526
9/30/2042	\$923	\$472	\$130	\$1,526
9/30/2043	\$962	\$433	\$133	\$1,528
9/30/2044	\$1,000	\$392	\$135	\$1,528
9/30/2045	\$1,041	\$350	\$138	\$1,528
9/30/2046	\$1,083	\$306	\$141	\$1,529
9/30/2047	\$1,126	\$260	\$144	\$1,530
9/30/2048	\$1,172	\$212	\$147	\$1,530
9/30/2049	\$1,219	\$162	\$149	\$1,531
9/30/2050	\$1,270	\$110	\$152	\$1,533
9/30/2051	\$1,319	\$56	\$156	\$1,531
Total	\$23,298	\$18,485	\$3,553	\$45,337

 $^{1 - \}text{The } 9/30/XX \text{ dates represent the fiscal year end.}$

^{2 -} Annual Installments are calculated assuming an estimated 4.25% interest rate on the Phase #1A Reimbursement Agreement and will be updated at the time of levy.

^{3 -} Administrative Expenses are estimated and will be updated each year in the Annual Service Plan Updates. Assumes a 2% increase per year.

Appendix G-4 Proposed Phase #1A Assessment Roll by Lot Type

Lot Type Assessment Equivalent Unit Lot Type 3 (40 Ft) \$18,655.15 0.667

			Administrative	Total Annual
Year ¹	Principal	Interest ²	Expenses ³	Installment
9/30/2022	\$0	\$793	\$70	\$863
9/30/2023	\$358	\$793	\$72	\$1,222
9/30/2024	\$370	\$778	\$73	\$1,221
9/30/2025	\$384	\$762	\$74	\$1,221
9/30/2026	\$400	\$746	\$76	\$1,221
9/30/2027	\$415	\$729	\$77	\$1,221
9/30/2028	\$431	\$711	\$79	\$1,221
9/30/2029	\$447	\$693	\$81	\$1,221
9/30/2030	\$464	\$674	\$82	\$1,220
9/30/2031	\$483	\$654	\$84	\$1,220
9/30/2032	\$501	\$633	\$85	\$1,220
9/30/2033	\$520	\$612	\$87	\$1,220
9/30/2034	\$541	\$590	\$89	\$1,220
9/30/2035	\$562	\$567	\$91	\$1,220
9/30/2036	\$585	\$543	\$93	\$1,221
9/30/2037	\$609	\$518	\$94	\$1,221
9/30/2038	\$633	\$492	\$96	\$1,221
9/30/2039	\$658	\$465	\$98	\$1,221
9/30/2040	\$683	\$437	\$100	\$1,221
9/30/2041	\$711	\$408	\$102	\$1,222
9/30/2042	\$739	\$378	\$104	\$1,222
9/30/2043	\$770	\$347	\$106	\$1,223
9/30/2044	\$801	\$314	\$108	\$1,223
9/30/2045	\$833	\$280	\$111	\$1,224
9/30/2046	\$867	\$245	\$113	\$1,224
9/30/2047	\$902	\$208	\$115	\$1,225
9/30/2048	\$938	\$169	\$117	\$1,225
9/30/2049	\$976	\$130	\$120	\$1,226
9/30/2050	\$1,017	\$88	\$122	\$1,227
9/30/2051	\$1,056	\$45	\$125	\$1,226
Total	\$18,655	\$14,802	\$2,845	\$36,302

^{1 -} The 9/30/XX dates represent the fiscal year end.

²⁻ Annual Installments are calculated assuming an estimated 4.25% interest rate on the Phase #1A Reimbursement Agreement and will be updated at the time of levy.

^{3 -} Administrative Expenses are estimated and will be updated each year in the Annual Service Plan Updates. Assumes a 2% increase per year.

APPENDIX H PROPOSED PHASE #1B ASSESSMENT ROLL

Appendix H-1 Proposed Phase #1B Assessment Roll

Parcel Equivalent Units Assessment All Parcels 128.064 \$3,581,788

			Administrative	Total Annual
Year ¹	Principal	Interest ²	Expenses ³	Installment
9/30/22	\$0	\$152,226	\$13,465	\$165,691
9/30/23	\$68,673	\$152,226	\$13,735	\$234,634
9/30/24	\$71,097	\$149,307	\$14,009	\$234,414
9/30/25	\$73,790	\$146,286	\$14,290	\$234,366
9/30/26	\$76,753	\$143,150	\$14,575	\$234,478
9/30/27	\$79,715	\$139,888	\$14,867	\$234,470
9/30/28	\$82,677	\$136,500	\$15,164	\$234,341
9/30/29	\$85,909	\$132,986	\$15,467	\$234,363
9/30/30	\$89,141	\$129,335	\$15,777	\$234,252
9/30/31	\$92,642	\$125,546	\$16,092	\$234,280
9/30/32	\$96,143	\$121,609	\$16,414	\$234,166
9/30/33	\$99,913	\$117,523	\$16,742	\$234,179
9/30/34	\$103,953	\$113,277	\$17,077	\$234,307
9/30/35	\$107,992	\$108,859	\$17,419	\$234,270
9/30/36	\$112,301	\$104,269	\$17,767	\$234,338
9/30/37	\$116,879	\$99,496	\$18,123	\$234,498
9/30/38	\$121,458	\$94,529	\$18,485	\$234,472
9/30/39	\$126,305	\$89,367	\$18,855	\$234,527
9/30/40	\$131,153	\$83,999	\$19,232	\$234,384
9/30/41	\$136,539	\$78,425	\$19,616	\$234,580
9/30/42	\$141,925	\$72,622	\$20,009	\$234,556
9/30/43	\$147,850	\$66,590	\$20,409	\$234,849
9/30/44	\$153,775	\$60,307	\$20,817	\$234,898
9/30/45	\$159,969	\$53,771	\$21,234	\$234,973
9/30/46	\$166,432	\$46,973	\$21,658	\$235,063
9/30/47	\$173,165	\$39,899	\$22,091	\$235,155
9/30/48	\$180,167	\$32,540	\$22,533	\$235,240
9/30/49	\$187,438	\$24,883	\$22,984	\$235,304
9/30/50	\$195,248	\$16,917	\$23,444	\$235,608
9/30/51	\$202,788	\$8,619	\$23,912	\$235,319
Total	\$3,581,788	\$2,841,922	\$546,264	\$6,969,974

^{1 -} The 9/30/XX dates represent the fiscal year end.

²⁻ Annual Installments are calculated assuming an estimated 4.25% interest rate on the Phase #1B Reimbursement Agreement and will be updated at the time of levy.

^{3 -} Administrative Expenses are estimated and will be updated each year in the Annual Service Plan Updates. Assumes a 2% increase per year.

Appendix H-2 Proposed Phase #1B Assessment Roll by Lot Type

Lot Type Assessment Equivalent Unit Lot Type 1 (60 Ft) \$27,968.73 1.000

			Administrative	Total Annual
Year 1	Principal	Interest ²	Expenses ³	Installment
9/30/2022	\$0	\$1,189	\$105	\$1,294
9/30/2023	\$536	\$1,189	\$107	\$1,832
9/30/2024	\$555	\$1,166	\$109	\$1,830
9/30/2025	\$576	\$1,142	\$112	\$1,830
9/30/2026	\$599	\$1,118	\$114	\$1,831
9/30/2027	\$622	\$1,092	\$116	\$1,831
9/30/2028	\$646	\$1,066	\$118	\$1,830
9/30/2029	\$671	\$1,038	\$121	\$1,830
9/30/2030	\$696	\$1,010	\$123	\$1,829
9/30/2031	\$723	\$980	\$126	\$1,829
9/30/2032	\$751	\$950	\$128	\$1,829
9/30/2033	\$780	\$918	\$131	\$1,829
9/30/2034	\$812	\$885	\$133	\$1,830
9/30/2035	\$843	\$850	\$136	\$1,829
9/30/2036	\$877	\$814	\$139	\$1,830
9/30/2037	\$913	\$777	\$142	\$1,831
9/30/2038	\$948	\$738	\$144	\$1,831
9/30/2039	\$986	\$698	\$147	\$1,831
9/30/2040	\$1,024	\$656	\$150	\$1,830
9/30/2041	\$1,066	\$612	\$153	\$1,832
9/30/2042	\$1,108	\$567	\$156	\$1,832
9/30/2043	\$1,154	\$520	\$159	\$1,834
9/30/2044	\$1,201	\$471	\$163	\$1,834
9/30/2045	\$1,249	\$420	\$166	\$1,835
9/30/2046	\$1,300	\$367	\$169	\$1,836
9/30/2047	\$1,352	\$312	\$173	\$1,836
9/30/2048	\$1,407	\$254	\$176	\$1,837
9/30/2049	\$1,464	\$194	\$179	\$1,837
9/30/2050	\$1,525	\$132	\$183	\$1,840
9/30/2051	\$1,583	\$67	\$187	\$1,838
Total	\$27,969	\$22,191	\$4,266	\$54,426

 $^{1 - \}text{The } 9/30/XX \text{ dates represent the fiscal year end.}$

²⁻ Annual Installments are calculated assuming an estimated 4.25% interest rate on the Phase #1B Reimbursement Agreement and will be updated at the time of levy.

^{3 -} Administrative Expenses are estimated and will be updated each year in the Annual Service Plan Updates. Assumes a 2% increase per year.

Appendix H-3 Proposed Phase #1B Assessment Roll by Lot Type

Lot Type Assessment Equivalent Unit Lot Type 2 (50 Ft) \$23,297.96 0.833

x7 1	D : 1	T	Administrative	Total Annual
Year 1	Principal	Interest ²	Expenses ³	Installment
9/30/2022	\$0	\$990	\$88	\$1,078
9/30/2023	\$447	\$990	\$89	\$1,526
9/30/2024	\$462	\$971	\$91	\$1,525
9/30/2025	\$480	\$952	\$93	\$1,524
9/30/2026	\$499	\$931	\$95	\$1,525
9/30/2027	\$519	\$910	\$97	\$1,525
9/30/2028	\$538	\$888	\$99	\$1,524
9/30/2029	\$559	\$865	\$101	\$1,524
9/30/2030	\$580	\$841	\$103	\$1,524
9/30/2031	\$603	\$817	\$105	\$1,524
9/30/2032	\$625	\$791	\$107	\$1,523
9/30/2033	\$650	\$764	\$109	\$1,523
9/30/2034	\$676	\$737	\$111	\$1,524
9/30/2035	\$702	\$708	\$113	\$1,524
9/30/2036	\$730	\$678	\$116	\$1,524
9/30/2037	\$760	\$647	\$118	\$1,525
9/30/2038	\$790	\$615	\$120	\$1,525
9/30/2039	\$822	\$581	\$123	\$1,525
9/30/2040	\$853	\$546	\$125	\$1,525
9/30/2041	\$888	\$510	\$128	\$1,526
9/30/2042	\$923	\$472	\$130	\$1,526
9/30/2043	\$962	\$433	\$133	\$1,528
9/30/2044	\$1,000	\$392	\$135	\$1,528
9/30/2045	\$1,041	\$350	\$138	\$1,528
9/30/2046	\$1,083	\$306	\$141	\$1,529
9/30/2047	\$1,126	\$260	\$144	\$1,530
9/30/2048	\$1,172	\$212	\$147	\$1,530
9/30/2049	\$1,219	\$162	\$149	\$1,531
9/30/2050	\$1,270	\$110	\$152	\$1,533
9/30/2051	\$1,319	\$56	\$156	\$1,531
Total	\$23,298	\$18,485	\$3,553	\$45,337

^{1 -} The 9/30/XX dates represent the fiscal year end.

²⁻ Annual Installments are calculated assuming an estimated 4.25% interest rate on the Phase #1B Reimbursement Agreement and will be updated at the time of levy.

^{3 -} Administrative Expenses are estimated and will be updated each year in the Annual Service Plan Updates. Assumes a 2% increase per year.

Appendix H-4 Proposed Phase #1B Assessment Roll by Lot Type

Lot Type Assessment Equivalent Unit Lot Type 3 (40 Ft) \$18,655.15 0.667

			Administrative	Total Annual
Year ¹	Principal	Interest ²	Expenses ³	Installment
9/30/2022	\$0	\$793	\$70	\$863
9/30/2023	\$358	\$793	\$72	\$1,222
9/30/2024	\$370	\$778	\$73	\$1,221
9/30/2025	\$384	\$762	\$74	\$1,221
9/30/2026	\$400	\$746	\$76	\$1,221
9/30/2027	\$415	\$729	\$77	\$1,221
9/30/2028	\$431	\$711	\$79	\$1,221
9/30/2029	\$447	\$693	\$81	\$1,221
9/30/2030	\$464	\$674	\$82	\$1,220
9/30/2031	\$483	\$654	\$84	\$1,220
9/30/2032	\$501	\$633	\$85	\$1,220
9/30/2033	\$520	\$612	\$87	\$1,220
9/30/2034	\$541	\$590	\$89	\$1,220
9/30/2035	\$562	\$567	\$91	\$1,220
9/30/2036	\$585	\$543	\$93	\$1,221
9/30/2037	\$609	\$518	\$94	\$1,221
9/30/2038	\$633	\$492	\$96	\$1,221
9/30/2039	\$658	\$465	\$98	\$1,221
9/30/2040	\$683	\$437	\$100	\$1,221
9/30/2041	\$711	\$408	\$102	\$1,222
9/30/2042	\$739	\$378	\$104	\$1,222
9/30/2043	\$770	\$347	\$106	\$1,223
9/30/2044	\$801	\$314	\$108	\$1,223
9/30/2045	\$833	\$280	\$111	\$1,224
9/30/2046	\$867	\$245	\$113	\$1,224
9/30/2047	\$902	\$208	\$115	\$1,225
9/30/2048	\$938	\$169	\$117	\$1,225
9/30/2049	\$976	\$130	\$120	\$1,226
9/30/2050	\$1,017	\$88	\$122	\$1,227
9/30/2051	\$1,056	\$45	\$125	\$1,226
Total	\$18,655	\$14,802	\$2,845	\$36,302

^{1 -} The 9/30/XX dates represent the fiscal year end.

²⁻ Annual Installments are calculated assuming an estimated 4.25% interest rate on the Phase #1B Reimbursement Agreement and will be updated at the time of levy.

³⁻ Administrative Expenses are estimated and will be updated each year in the Annual Service Plan Updates. Assumes a 2% increase per year.



APPENDIX F FORM OF OPINION OF BOND COUNSEL



October 28, 2021

NORTH PARKWAY MUNICIPAL MANAGEMENT DISTRICT NO. 1 CONTRACT REVENUE BONDS, SERIES 2021 (LEGACY HILLS PUBLIC IMPROVEMENT DISTRICT PHASE #1A-1B IMPROVEMENTS) IN THE ORIGINAL PRINCIPAL AMOUNT OF \$13,300,000

We have acted as "Bond Counsel" to North Parkway Municipal Management District No. 1 (the "District") in connection with the issuance of the bonds described above (the "Bonds") for the sole purpose of providing legal advice and traditional legal services to the District including rendering an opinion with respect to the legality and validity of the Bonds under the Constitution and laws of the State of Texas and with respect to the exclusion of interest on the Bonds from gross income for federal income tax purposes. We have not investigated or verified original proceedings, records, data, or other material, but we have relied solely upon the transcript of certified proceedings, certifications, and other documents described in the following paragraph. We have not assumed any responsibility with respect to the financial condition or capabilities of the District or the disclosure thereof in connection with the sale of the Bonds. We have relied solely on information and certifications furnished to us by the District with respect to the current outstanding indebtedness of the District and the adequacy of the "Trust Estate", described in the Indenture defined below, for payment of the Bonds.

In our capacity as Bond Counsel, we have participated in the preparation of and have examined a transcript of certified proceedings pertaining to the Bonds that contains certified copies of certain proceedings of the Board of Directors of the District (the "Board of Directors"); an order of the Board of Directors authorizing the Bonds adopted on October 6, 2021 (the "Order"); the Indenture of Trust dated as of October 1, 2021 between the District and Wilmington Trust, National Association (the "Indenture"); the Bond Purchase Agreement dated October 6, 2021 between the underwriter named therein and the District; the approving opinion of the Attorney General of the State of Texas; customary certificates of officers, agents, and representatives of the District (including a "Federal Tax Certificate"), and other public officials; and other documents relating to the issuance of the Bonds. In such examination, we have assumed the authenticity of all documents submitted to us as originals, the conformity to original copies of all documents submitted to us as certified copies, and the truth and accuracy of the statements contained in such certificates. We have also examined applicable provisions of the Internal Revenue Code of 1986, as amended (the "Code"), court decisions, Treasury Regulations, and published rulings of the Internal Revenue Service (the "Service") as we have deemed relevant. We have examined executed Bond No. T-1.

Based on said examination and in accordance with customary legal practice, it is our opinion that:

- 1. The District is a validly existing municipal management district of the State of Texas with power to adopt the Order, perform its agreements therein, and issue the Bonds.
 - 2. The Bonds have been authorized, sold, and delivered in accordance with law.
- 3. The Bonds constitute valid and legally binding obligations of the District enforceable in accordance with their terms except as the enforceability thereof may be limited by principles of sovereign

immunity and bankruptcy, insolvency, reorganization, moratorium, liquidation, and other similar laws now or hereafter enacted relating to creditors' rights generally.

- 4. The Trust Estate (as described in the Indenture) consisting primarily of Contract Revenues of the District in accordance with an Interlocal Agreement between the District and the City of Celina, Texas (the "City") necessary to pay the interest on and principal of the Bonds have been pledged irrevocably for such purpose.
- 5. Interest on the Bonds is excludable from gross income for federal income tax purposes under section 103 of the Code and is not an item of tax preference for purposes of the federal alternative minimum tax.

We call your attention to the fact that the ownership of obligations such as the Bonds may result in collateral federal tax consequences to, among others, financial institutions, property and casualty insurance companies, life insurance companies, certain foreign corporations doing business in the United States, individual recipients of Social Security or Railroad Retirement benefits, individuals otherwise qualifying for the earned income tax credit, owners of an interest in a financial asset securitization investment trust, certain S corporations with Subchapter C earnings and profits, taxpayers qualifying for the health insurance premium assistance credit, and taxpayers who may be deemed to have incurred or continued indebtedness to purchase or carry, or who have paid or incurred expenses allocable to, tax-exempt obligations.

The Service has an ongoing audit program to determine compliance with rules relating to whether interest on state or local obligations is excludable from gross income for federal income tax purposes. No assurance can be given regarding whether or not the Service will commence an audit of the Bonds. If such an audit is commenced, under current procedures, the Service would treat the District as the taxpayer, and owners of the Bonds would have no right to participate in the audit process. We observe that the District has covenanted not to take any action, or omit to take any action within its control, that, if taken or omitted, respectively, may result in the treatment of interest on the Bonds as includable in gross income for federal income tax purposes.

In rendering these opinions, we have relied upon representations and certifications of the District and the City, the District's financial advisor, and the initial purchaser of the Bonds with respect to matters solely within the knowledge of such parties, respectively, which we have not independently verified, and we assume continuing compliance by the District, and as applicable, by the City, with covenants pertaining to those sections of the Code which affect the exclusion from gross income of interest on the Bonds for federal income tax purposes. If such representations and certifications are determined to be inaccurate or incomplete, or the District or the City fail to comply with the foregoing covenants, interest on the Bonds could become includable in gross income retroactively to the date of issuance of the Bonds, regardless of the date on which the event causing such inclusion occurs.

Except as stated above, we express no opinion as to any other federal, state, or local tax consequences under present law, or proposed legislation, resulting from the receipt or accrual of interest on or the acquisition, ownership, or disposition of the Bonds.

The District reserves the right, subject to the restrictions set forth in the Indenture, and without obtaining the consent of the registered owners of the Bonds, to issue "Refunding Bonds" to refund the Bonds to the extent authorized by state law.

The registered owners of the Bonds shall never have the right to demand payment of the principal thereof or interest thereon out of any funds raised or to be raised by taxation or from any source whatsoever other than the source specified in the Indenture.

We express no opinion herein regarding the accuracy, adequacy, or completeness of the Limited Offering Memorandum relating to the Bonds.

The opinions set forth above are based on existing laws of the United States and the State of Texas, which are subject to change. Such opinions are further based on our knowledge of facts as of the date hereof. We assume no duty to update or supplement our opinions to reflect any facts or circumstances that may hereafter come to our attention or to reflect any changes in any law that may hereafter occur or become effective. Moreover, our opinions are not a guarantee of result and are not binding on the Service; rather, such opinions represent our legal judgment based on our review of existing law, and are made in reliance on the representations and covenants referenced above that we deem relevant to such opinions.

This legal opinion expresses the professional judgment of this firm as to the legal issues explicitly addressed therein. In rendering a legal opinion, we do not become an insurer or guarantor of that expression of professional judgment, of the transaction opined upon, or of the future performance of the parties to the transaction. Nor does the rendering of our opinion guarantee the outcome of any legal dispute that may arise out of the transaction.

Respectfully submitted,



APPENDIX G-1 FORM OF DISTRICT DISCLOSURE AGREEMENT



NORTH PARKWAY MANAGEMENT DISTRICT NO. 1 SPECIAL ASSESSMENT CONTRACT REVENUE BONDS, SERIES 2021 (PHASE #1A-1B IMPROVEMENTS)

CONTINUING DISCLOSURE AGREEMENT OF THE ISSUER

This Continuing Disclosure Agreement of the Issuer dated as of October 1, 2021 (this "Disclosure Agreement") is executed and delivered by and between the North Parkway Municipal Management District No. 1 (the "Issuer"), MuniCap, Inc. (the "Administrator"), and MuniCap, Inc., a dissemination agent (the "Dissemination Agent"), with respect to the Issuer's "Special Assessment Contract Revenue Bonds, Series 2021 (Phase #1A-1B Improvements)" (the "Bonds"). The Issuer, the Administrator, and the Dissemination Agent covenant and agree as follows:

- Section 1. <u>Purpose of the Disclosure Agreement</u>. This Disclosure Agreement is being executed and delivered by the Issuer, the Administrator and the Dissemination Agent for the benefit of the Owners (defined below) and beneficial owners of the Bonds. Unless and until a different filing location is designated by the MSRB (defined below) or the SEC (defined below), all filings made by the Dissemination Agent pursuant to this Agreement shall be filed with the MSRB through EMMA (defined below).
- Section 2. <u>Definitions</u>. In addition to the definitions set forth above and in the Indenture of Trust dated as of October 1, 2021, between the Issuer and the Trustee relating to the Bonds (the "Indenture"), which apply to any capitalized term used in this Disclosure Agreement unless otherwise defined in this Section, the following capitalized terms shall have the following meanings:
- "Administrator" shall mean MuniCap, Inc., or an officer or employee of the City PID, or third party designee of the City PID who is not an officer or employee thereof, identified in any indenture of trust relating to the Bonds, the City PID's Service and Assessment Plan, or any other agreement or document approved by the Issuer related to the duties and responsibilities of the administration of the City PID.
- "Affiliate" shall have the meaning assigned to such term in the Disclosure Agreement of the Developer.
 - "Annual Collection Costs" shall have the meaning assigned to such term in the Indenture.
- "Annual Financial Information" shall mean annual financial information as such term is used in paragraph (b)(5)(i) of the Rule and specified in Section 4(a) of this Disclosure Agreement.
 - "Annual Installment" shall have the meaning assigned to such term in the Indenture.
- "Annual Issuer Report" shall mean any Annual Issuer Report provided by the Issuer pursuant to, and as described in, Sections 3 and 4 of this Disclosure Agreement.
 - "Assessments" shall have the meaning given to it in the Indenture.
- "Business Day" shall mean any day other than a Saturday, Sunday, or legal holiday in the State of Texas observed as such by the Issuer or the Trustee.

"City" shall mean the City of Celina, Texas.

"City PID" shall mean the Legacy Hills Public Improvement District.

"Contract Revenues" shall have the meaning given to it in the Indenture.

"Developer" shall mean MM Celina 294, LLC, a Texas limited liability company, and MM Celina 40, LLC, a Texas limited liability company and their successors and assigns, including any Affiliate.

"Disclosure Agreement of the Developer" shall mean the Continuing Disclosure Agreement of the Developer, dated as of October 1, 2021, executed and delivered by the Developer, the Administrator, and the Dissemination Agent.

"Disclosure Representative" shall mean the President or Vice President of the Issuer or his or her designee, or such other officer or employee as the Issuer may designate in writing to the Dissemination Agent from time to time.

"Dissemination Agent" shall mean Municap, Inc., or any successor Dissemination Agent designated in writing by the Issuer and which has filed with the Trustee a written acceptance of such designation.

"EMMA" shall mean the Electronic Municipal Market Access System administered by the MSRB which, as of the date of this Disclosure Agreement, is available on the internet at http://emma.msrb.org.

"Fiscal Year" shall mean the calendar year from October 1 through September 30.

"Interlocal Agreement" shall have the meaning assigned to such term in the Indenture.

"Listed Events" shall mean any of the events listed in Section 5(a) of this Disclosure Agreement.

"MSRB" shall mean the Municipal Securities Rulemaking Board or any other entity designated or authorized by the SEC to receive reports pursuant to the Rule.

"Outstanding" shall have the meaning given to it in the Indenture.

"Owner(s)" shall mean the registered owner(s) of any Bonds, as shown on the register maintained by the Trustee.

"Participating Underwriter" means FMSbonds, Inc. and its successors and assigns.

"Phase #1A-1B" shall have the meaning assigned to such term in the Service and Assessment Plan.

"Prepayment" shall have the meaning assigned to such term in the Interlocal Agreement.

"Rule" shall mean Rule 15c2-12 adopted by the SEC under the Securities Exchange Act of 1934, as the same may be amended from time to time.

"SEC" shall mean the United States Securities and Exchange Commission.

"Service and Assessment Plan" shall have the meaning assigned to such term in the Indenture.

"Trust Estate" shall have the meaning assigned to such term in the Indenture.

"Trustee" shall mean Wilmington Trust, National Association., or any successor trustee pursuant to the Indenture.

Section 3. <u>Provision of Annual Issuer Reports.</u>

- (a) The Issuer shall cause and hereby directs the Administrator to compile and prepare the Annual Issuer Report. The Administrator shall provide such Annual Issuer Report to the Issuer and the Dissemination Agent no later than 10 Business Days before the expiration of six months after the end of each Fiscal Year.
- The Issuer shall cause and hereby directs the Dissemination Agent to provide or cause to (b) be provided to the MSRB, in the electronic or other format required by the MSRB, commencing with the Fiscal Year ended September 30, 2021, an Annual Issuer Report provided to the Dissemination Agent which is consistent with the requirements of and within the time periods specified in Section 4 of this Disclosure Agreement; provided that the audited financial statements of the Issuer, if prepared and available, may be submitted separately from the Annual Financial Information, and later than the date required in this paragraph for the filing of the Annual Issuer Report if audited financial statements are not available by such date; provided further, however, that the Annual Issuer Report must be submitted not later than six months after the end of the Issuer's Fiscal Year, commencing with the Fiscal Year ended September 30, 2021. The Issuer will provide the audited financial statements in connection with the requirements of the Rule; notwithstanding such requirements, the Bonds are special obligations of the Issuer payable solely from the Pledged Revenues and other funds comprising the Trust Estate, as and to the extent provided for and defined in the Indenture. The Bonds do not give rise to a charge against the general credit or taxing power of the Issuer and are payable solely from the sources identified in the Indenture.

The Annual Issuer Report may be submitted as a single document or as separate documents comprising a package and may include by reference other information as provided in Section 4 of this Disclosure Agreement. If the Issuer's Fiscal Year changes, it shall give notice of such change in the same manner as for a Listed Event under Section 5(a). All documents provided to the MSRB shall be accompanied by identifying information as prescribed by the MSRB.

- (c) The Issuer shall or shall cause the Dissemination Agent pursuant to written direction to:
- (1) determine the filing address or other filing location of the MSRB each year within ten (10) Business Days prior to filing the Annual Issuer Report on the date required in Section 4;
- (2) file the Annual Issuer Report (excluding the audited financial statements of the Issuer, if any, which shall be filed by the Issuer or the Dissemination Agent upon receipt from the Issuer) containing or incorporating by reference the information set forth in Section 4 hereof;
 - (3) file audited financial statements of the Issuer pursuant to Section 4(b) herein; and

- (4) if the Issuer has provided the Dissemination Agent with the completed Annual Issuer Report and the Dissemination Agent has filed such Annual Issuer Report with the MSRB, then the Dissemination Agent shall file a report with the Issuer certifying that the Annual Issuer Report has been provided pursuant to this Disclosure Agreement, stating the date it was provided and that it was filed with the MSRB.
- Section 4. <u>Content and Timing of Annual Issuer Reports</u>. The Annual Issuer Report for the Bonds shall contain or incorporate by reference, and the Issuer agrees to provide or cause to be provided to the Dissemination Agent to file, the following:
 - (a) Within six months after the end of each Fiscal Year the following Annual Financial Information (any or all of which may be unaudited):
 - (i) Tables setting forth the following information, as of the end of such Fiscal Year:
 - (A) For the Bonds, the maturity date or dates, the interest rate or rates, the original aggregate principal amount and principal amount remaining Outstanding;
 - (B) The amounts in the funds and accounts securing the Bonds; and
 - (ii) The principal and interest paid on the Bonds during the most recent Fiscal Year and the minimum scheduled principal and interest required to be paid on the Bonds in the next Fiscal Year.
 - (iii) The aggregate amount of Contract Revenues received pursuant to the Interlocal Agreement in the preceding Fiscal Year;
 - (iv) Updates to the information in the Service and Assessment Plan as most recently amended or supplemented (a "SAP Update").
 - (v) The aggregate taxable assessed valuation for parcels or lots within Phase #1A-1B of the City PID based on the most recent certified tax roll available to the Issuer.
 - (vi) With respect to single-family residential lots, until building permits have been issued for parcels or lots representing, in the aggregate, 95% of the total Assessments levied within Phase #1A-1B of the City PID:
 - (A) the number of new homes in Phase #1A-1B of the City PID for which a certificate of occupancy has been issued during such Fiscal Year; and
 - (B) the aggregate number of new homes within Phase #1A-1B of the City PID for which a certificate of occupancy has been issued since filing the initial Annual Issuer Report for Fiscal Year ended September 30, 2021.
 - (vii) Listing of any property or property owners in Phase #1A-1B of the City PID representing more than twenty percent (20%) of the levy of Assessments, the amount of the levy of Assessments against such landowners, and the percentage of such

Assessments relative to the entire levy of Assessments within Phase #1A-1B of the City PID, all as of the October 1 billing date for the Fiscal Year.

(viii) Collection and delinquency history of the Assessments within Phase #1A-1B of the City PID for the past five Fiscal Years, in the following format:

Collection and Delinquent History of Assessments in Phase #1A-1B of the City PID

	Collected in			Delinquent	Delinquent	Delinquent	Delinquent	Total
	Fiscal Year	Assessment	Parcels	Amount	Percentage	Amount	Percentage	Assessments
	Ending 9/30	<u>Billed</u>	Levied	as of 3/1	as of 3/1	<u>as of 9/1</u>	as of 9/1	Collected(1)
	20	\$			_	_		\$
(1)	Collected as of	20 I	includes \$	attributa	hle to Prenayments			

- (ix) Total amount of Prepayments collected, as of the April 1 of the calendar year immediately succeeding such Fiscal Year, in each case with respect to the most recent billing period (generally, October 1 of the preceding calendar year through January 31 of the current calendar year).
- (x) The amount of delinquent Assessments by Fiscal Year:
 - (A) which are subject to institution of foreclosure proceedings (but as to which such proceedings have not been instituted);
 - (B) which are currently subject to foreclosure proceedings which have not been concluded:
 - (C) which have been reduced to judgment but not collected;
 - (D) which have been reduced to judgment and collected; and
 - (E) the result of any foreclosure sales of assessed property within Phase #1A-1B of the City PID if the assessed property represents more than one percent (1%) of the total amount of Assessments.
- (xi) A description of any amendment to this Disclosure Agreement and a copy of any restatements to the Issuer's audited financial statements during such Fiscal Year.
- (b) If not provided with the financial information provided under subsection 4(a) above, if prepared and when available, the audited financial statements of the Issuer for the most recently ended Fiscal Year, prepared in accordance with generally accepted accounting principles applicable from time to time to the Issuer. If audited financial statements are not included with the financial information provided under subsection 4(a) above, unaudited financial statements shall be included with such financial information within twelve months of the end of the Issuer's fiscal year.

See <u>Exhibit B</u> hereto for a form for submitting the information set forth in the preceding paragraphs. The Issuer has designated MuniCap, Inc. as the initial Administrator. The Administrator, and if no Administrator is designated, Issuer's staff, shall prepare the Annual Financial Information.

Any or all of the items listed above may be included by specific reference to other documents, including disclosure documents of debt issues of the Issuer, which have been submitted to and are publicly accessible from the MSRB. If the document included by reference is a final offering document, it must be available from the MSRB. The Issuer shall clearly identify each such other document so included by reference.

Section 5. Reporting of Significant Events.

- (a) Pursuant to the provisions of this Section 5, each of the following is a Listed Event with respect to the Bonds:
 - 1. Principal and interest payment delinquencies.
 - 2. Non-payment related defaults, if material.
 - 3. Unscheduled draws on debt service reserves reflecting financial difficulties.
 - 4. Unscheduled draws on credit enhancements reflecting financial difficulties.
 - 5. Substitution of credit or liquidity providers, or their failure to perform.
- 6. Adverse tax opinions, the issuance by the IRS of proposed or final determinations of taxability, Notices of Proposed Issue (IRS Form 5701-TEB) or other material notices or determinations with respect to the tax status of the Bonds, or other material events affecting the tax status of the Bonds.
 - 7. Modifications to rights of Owners, if material.
 - 8. Bond calls, if material.
 - 9. Defeasances.
- 10. Release, substitution, or sale of property securing repayment of the Bonds, if material.
 - 11. Rating changes.
 - 12. Bankruptcy, insolvency, receivership, or similar event of the Issuer.
- 13. The consummation of a merger, consolidation, or acquisition of the Issuer, or the sale of all or substantially all of the assets of the Issuer, other than in the ordinary course of business, the entry into a definitive agreement to undertake such an action or the termination of a definitive agreement relating to any such actions, other than pursuant to its terms, if material.
- 14. Appointment of a successor or additional trustee under the Indenture or the change of name of a trustee, if material.

- 15. Incurrence of a financial obligation of the obligated person, if material, or agreements to covenants, events of default, remedies, priority rights, or other similar terms of a financial obligation of the obligated person, any of which affect security holders if material.
- 16. Default, event of acceleration, termination event, modification of terms, or other similar events under the terms of a financial obligation of the obligated person, any of which reflect financial difficulties.

The Issuer does not intend for any sale by the Developer of real property within Phase #1A-1B of the City PID to be considered a significant event for the purposes of number (10) above.

For these purposes, "financial obligation" means (i) a debt obligation; (ii) derivative instrument entered into in connection with, or pledged as security or a source of payment for, an existing or planned debt obligation; or (iii) guarantee of (i) or (ii). The term "financial obligation" shall not include municipal securities as to which a final official statement has been provided to the Municipal Securities Rulemaking Board consistent with the Rule. The Issuer intends the words used in numbers (15) and (16) and the definition of "financial obligation" to have the meanings ascribed to them in SEC Release No. 34-83885 (August 20, 2018).

For these purposes, any event described in the immediately preceding number (12) is considered to occur when any of the following occur: the appointment of a receiver, fiscal agent, or similar officer for the Issuer in a proceeding under the United States Bankruptcy Code or in any other proceeding under state or federal law in which a court or governmental authority has assumed jurisdiction over substantially all of the assets or business of the Issuer, or if such jurisdiction has been assumed by leaving the existing governing body and officials or officers in possession but subject to the supervision and orders of a court or governmental authority, or the entry of an order confirming a plan of reorganization, arrangement, or liquidation by a court or governmental authority having supervision or jurisdiction over substantially all of the assets or business of the Issuer.

Upon the occurrence of a Listed Event, the Issuer shall promptly notify the Dissemination Agent in writing and the Issuer shall direct the Dissemination Agent to file a notice of such occurrence with the MSRB; provided, however, the Issuer shall deliver such written notice to the Dissemination Agent within eight (8) business days of the occurrence of such Listed Event in order for the Dissemination Agent to timely file such notice in a timely manner with the MSRB through EMMA. The Dissemination Agent shall file such notice no later than the second Business Day immediately following the day on which it receives written notice of such occurrence from the Issuer. Any such notice is required to be filed within ten (10) Business Days of the occurrence of such Listed Event; provided that the Dissemination Agent shall not be liable for the filing of notice of any Listed Event more than ten (10) Business Days after the occurrence of such Listed Event is received from the Issuer more than ten (10) Business Days after the occurrence of such Listed Event; provided, however, the failure of the Issuer to provide timely written notice to the Dissemination Agent in accordance this paragraph shall not constitute a failure of the Dissemination Agent to comply with the MSRB's ten (10) business day filing requirement.

Additionally, the Dissemination Agent shall notify the MSRB, in a timely manner, of any failure by the Issuer to provide annual audited financial statements or Annual Financial Information as required under this Disclosure Agreement. The form for submitting such notice is attached hereto as Exhibit A.

Any notice under the preceding paragraphs shall be accompanied with the text of the disclosure that the Issuer desires to make, the written authorization of the Issuer for the Dissemination Agent to disseminate such information as provided herein, and the date the Issuer desires for the Dissemination Agent to disseminate the information (which written direction from the Issuer to the Dissemination Agent shall within eight (8) business days after the occurrence of the Listed Event or failure to file and date of such filing provided by the Issuer shall not be more than ten (10) Business Days after the occurrence of the Listed Event or failure to file).

In all cases, the Issuer shall have the sole responsibility for the content, design, and other elements comprising substantive contents of all disclosures. In addition, the Issuer shall have the sole responsibility to ensure that any notice required to be filed under this Section 5 is filed within ten (10) Business Days of the occurrence of the Listed Event.

- The Dissemination Agent shall, within two (2) Business Days of obtaining actual (b) knowledge of the occurrence of any Listed Event with respect to the Bonds, notify the Disclosure Representative of such Listed Event. The Dissemination Agent shall not be required to file a notice of the occurrence of such Listed Event with the MSRB unless and until it receives written instructions from the Disclosure Representative to do so. If the Dissemination Agent has been instructed in writing by the Disclosure Representative on behalf of the Issuer to report the occurrence of a Listed Event under this subsection (b), the Dissemination Agent shall file a notice of such occurrence with the MSRB no later than 2 Business Days following the day on which it receives such written instructions. It is agreed and understood that the duty to make or cause to be made the disclosures herein is that of the Issuer and not that of the Trustee or the Dissemination Agent. It is agreed and understood that the Dissemination Agent has agreed to give the foregoing notice to the Issuer as an accommodation to assist it in monitoring the occurrence of such event, but is under no obligation to investigate whether any such event has occurred. As used above, "actual knowledge" means the actual fact or statement of knowing, without a duty to make any investigation with respect thereto. In no event shall the Dissemination Agent be liable in damages or in tort to the Issuer or any Owner or beneficial owner of any interests in the Bonds as a result of its failure to give the foregoing notice or to give such notice in a timely fashion.
- (c) If in response to a notice from the Dissemination Agent under subsection (b), the Issuer determines that the Listed Event under number 2, 7, 8, 10, 13, 14 or 15 of subsection (a) above is not material under applicable federal securities laws, the Issuer shall promptly, but in no case more than five (5) Business Days after the occurrence of the event, notify the Dissemination Agent and the Trustee (if the Dissemination Agent is not the Trustee) in writing and instruct the Dissemination Agent not to report the occurrence pursuant to subsection (d).
- (d) If the Dissemination Agent has been instructed by the Issuer to report the occurrence of a Listed Event, the Dissemination Agent shall immediately file a notice of such occurrence with the MSRB (which date shall not be more than ten (10) Business Days after the occurrence of the Listed Event or failure to file).
- Section 6. <u>Termination of Reporting Obligations</u>. The obligations of the Issuer and the Dissemination Agent under this Disclosure Agreement shall terminate upon the legal defeasance, prior redemption, or payment in full of all of the Bonds, when the Issuer is no longer an obligated person with respect to the Bonds, or upon delivery by the Disclosure Representative to the Dissemination Agent of an opinion of nationally recognized bond counsel to the effect that continuing disclosure is no longer

required. So long as any of the Bonds remain Outstanding, the Dissemination Agent may assume that the Issuer is an obligated person with respect to the Bonds until it receives written notice from the Disclosure Representative stating that the Issuer is no longer an obligated person with respect to the Bonds, and the Dissemination Agent may conclusively rely upon such written notice with no duty to make investigation or inquiry into any statements contained or matters referred to in such written notice. If such termination occurs prior to the final maturity of the Bonds, the Issuer shall give notice of such termination in the same manner as for a Listed Event with respect to such series of Bonds under Section 5(a).

- Section 7. <u>Dissemination Agent</u>. The Dissemination Agent agrees to perform the duties set forth in this Agreement. The Issuer may, from time to time, appoint or engage a Dissemination Agent or successor Dissemination Agent to assist it in carrying out its obligations under this Disclosure Agreement, and may discharge such Dissemination Agent with or without appointing a successor Dissemination Agent. The Dissemination Agent may resign at any time with thirty (30) days' notice to the Issuer. If at any time there is not any other designated Dissemination Agent, the Issuer shall be the Dissemination Agent. The initial Dissemination Agent appointed hereunder is set forth in Section 2.
- Section 8. <u>Amendment; Waiver</u>. Notwithstanding any other provisions of this Disclosure Agreement, the Issuer and the Dissemination Agent may amend this Disclosure Agreement (and the Dissemination Agent shall not unreasonably withhold its consent to any amendment so requested by the Issuer), and any provision of this Disclosure Agreement may be waived, provided that the following conditions are satisfied:
- (a) If the amendment or waiver relates to the provisions of Sections 3(a), 4, or 5(a), it may only be made in connection with a change in circumstances that arises from a change in legal requirements, change in law, or change in the identity, nature, or status of an obligated person with respect to the Bonds, or the type of business conducted;
- (b) The undertaking, as amended or taking into account such waiver, would, in the opinion of nationally recognized bond counsel, have complied with the requirements of the Rule at the time of the delivery of the Bonds, after taking into account any amendments or interpretations of the Rule, as well as any change in circumstances; and
- (c) The amendment or waiver either (i) is approved by the Owners of the Bonds in the same manner as provided in the Indenture for amendments to the Indenture with the consent of Owners, or (ii) does not, in the opinion of nationally recognized bond counsel, materially impair the interests of the Owners or beneficial owners of the Bonds.

In the event of any amendment or waiver of a provision of this Disclosure Agreement, the Issuer shall describe such amendment in the next related Annual Issuer Report, and shall include, as applicable, a narrative explanation of the reason for the amendment or waiver and its impact on the type (or in the case of a change of accounting principles, on the presentation) of financial information or operating data being presented by the Issuer. In addition, if the amendment relates to the accounting principles to be followed in preparing financial statements, (i) notice of such change shall be given in the same manner as for a Listed Event under Section 5(a), and (ii) the Annual Issuer Report for the year in which the change is made should present a comparison (in narrative form and also, if feasible, in quantitative form) between the financial statements as prepared on the basis of the new accounting principles and those

prepared on the basis of the former accounting principles. No amendment which adversely affects the Dissemination Agent may be made without its prior written consent (which consent will not be unreasonably withheld or delayed).

Section 9. <u>Additional Information</u>. Nothing in this Disclosure Agreement shall be deemed to prevent the Issuer from disseminating any other information, using the means of dissemination set forth in this Disclosure Agreement or any other means of communication, or including any other information in any Annual Issuer Report or notice of occurrence of a Listed Event, in addition to that which is required by this Disclosure Agreement. If the Issuer chooses to include any information in any Annual Issuer Report or notice of occurrence of a Listed Event in addition to that which is specifically required by this Disclosure Agreement, the Issuer shall have no obligation under this Disclosure Agreement to update such information or include it in any future Annual Issuer Report or notice of occurrence of a Listed Event.

Section 10. <u>Default</u>. In the event of a failure of the Issuer to comply with any provision of this Disclosure Agreement, the Dissemination Agent may and the Trustee may(and, at the request of any Participating Underwriter or the Owners of more than fifty percent (50%) aggregate principal amount of Outstanding Bonds, shall, upon being indemnified to its satisfaction as provided in the Indenture), or any Owner or beneficial owner of the Bonds may, take such actions as may be necessary and appropriate to cause the Issuer, as the case may be, to comply with its obligations under this Disclosure Agreement. A default under this Disclosure Agreement shall not be deemed an Event of Default under the Indenture with respect to the Bonds, and the sole remedy under this Disclosure Agreement in the event of any failure of the Issuer to comply with this Disclosure Agreement shall be an action for mandamus or specific performance. A default under this Disclosure Agreement by the Issuer shall not be deemed a default under the Disclosure Agreement of the Developer by the Developer, and a default under the Disclosure Agreement of the Developer by the Developer, and a default under this Disclosure Agreement by the Issuer.

Duties, Immunities and Liabilities of Dissemination Agent. The Dissemination Section 11. Agent shall not have any duty with respect to the content of any disclosures made pursuant to the terms hereof. The Dissemination Agent shall have only such duties as are specifically set forth in this Disclosure Agreement, and no implied covenants shall be read into this Disclosure Agreement with respect to the Dissemination Agent. To the extent permitted by law, the Issuer agrees to hold harmless the Dissemination Agent, its officers, directors, employees, and agents, but only with funds to be provided by the Developer or from Assessments collected from the property owners in Phase #1A-1B of the City PID against any loss, expense and liabilities which it may incur arising out of or in the exercise or performance of its powers and duties hereunder, including the costs and expenses (including attorneys' fees) of defending against any claim of liability, but excluding liabilities due to the Dissemination Agent's gross negligence or willful misconduct; provided, however, that nothing herein shall be construed to require the Issuer to indemnify the Dissemination Agent for losses, expenses, or liabilities arising from information provided to the Dissemination Agent by the Developer or the failure of the Developer to provide information to the Dissemination Agent as and when required under the Disclosure Agreement of the Developer. The obligations of the Issuer under this Section shall survive resignation or removal of the Dissemination Agent and payment in full of the Bonds. Nothing in this Disclosure Agreement shall be construed to mean or to imply that the Dissemination Agent is an "obligated person" under the Rule. The Dissemination Agent is not acting in a fiduciary capacity in connection with the performance of its respective obligations hereunder. The fact that the Dissemination

Agent may have a banking or other business relationship with the Issuer or any person with whom the Issuer contracts in connection with the transaction described in the Indenture, apart from the relationship created by the Indenture or this Disclosure Agreement, shall not be construed to mean that the Dissemination Agent has actual knowledge of any event described in Section 5 above, except as may be provided by written notice to the Dissemination Agent pursuant to this Disclosure Agreement.

The Dissemination Agent may, from time to time, consult with legal counsel of its own choosing in the event of any disagreement or controversy, or question or doubt as to the construction of any of the provisions hereof or their respective duties hereunder, and the Dissemination Agent shall not incur any liability and shall be fully protected in acting in good faith upon the advice of such legal counsel.

The Administrator shall not have any responsibility for the (1) accuracy of any information provided by third parties or the Issuer for the disclosures made pursuant to the terms hereof, or (2) the untimeliness of any information provided by third parties or the Issuer for the disclosures made pursuant to the terms hereof, except where such untimeliness is attributable to the actions or inactions of the Administrator. The Administrator shall have only such duties as are specifically set forth in Sections 3 and 4 of this Disclosure Agreement, and no implied covenants shall be read into this Disclosure Agreement with respect to the Administrator. To the extent permitted by law, the Issuer agrees to hold harmless the Administrator, its officers, directors, employees and agents, but only with funds to be provided by the Developer or from Assessments collected from the property owners in Phase #1A-1B of the City PID against any loss, expense and liabilities which it may incur arising out of or in the exercise or performance of its powers and duties hereunder, including the costs and expenses (including attorneys' fees) of defending against any claim of liability resulting from information provided to the Administrator by the Issuer, but excluding liabilities due to the Administrator's negligence or willful misconduct; provided, however, that nothing herein shall be construed to require the Issuer to indemnify the Administrator for losses, expenses or liabilities arising from information provided to the Administrator by third parties or the Developer, or the failure of any third party or the Developer to provide information to the Administrator as and when required under this Agreement. The obligations of the Issuer under this Section shall survive resignation or removal of the Administrator and payment in full of the Bonds. Nothing in this Disclosure Agreement shall be construed to mean or to imply that the Administrator is an "obligated person" under the Rule. The Administrator is not acting in a fiduciary capacity in connection with the performance of its respective obligations hereunder. The Administrator shall not in any event incur any liability with respect to any action taken or omitted to be taken in reliance upon any document delivered to the Administrator and believed to be genuine and to have been signed or presented by the proper party or parties.

The Administrator may, from time to time, consult with legal counsel of its own choosing in the event of any disagreement or controversy, or question or doubt as to the construction of any of the provisions hereof or their respective duties hereunder, and the Administrator shall not incur any liability and shall be fully protected in acting in good faith upon the advice of such legal counsel.

UNDER NO CIRCUMSTANCES SHALL THE DISSEMINATION AGENT, THE ADMINISTRATOR OR THE ISSUER BE LIABLE TO THE OWNER OR BENEFICIAL OWNER OF ANY BOND OR ANY OTHER PERSON, IN CONTRACT OR TORT, FOR DAMAGES RESULTING IN WHOLE OR IN PART FROM ANY BREACH BY THE ISSUER, THE ADMINISTRATOR OR THE DISSEMINATION AGENT, RESPECTIVELY, WHETHER NEGLIGENT OR WITHOUT FAULT ON ITS PART, OF ANY COVENANT SPECIFIED IN THIS

DISCLOSURE AGREEMENT, BUT EVERY RIGHT AND REMEDY OF ANY SUCH PERSON, IN CONTRACT OR TORT, FOR OR ON ACCOUNT OF ANY SUCH BREACH SHALL BE LIMITED TO AN ACTION FOR MANDAMUS OR SPECIFIC PERFORMANCE. NEITHER THE DISSEMINATION AGENT NOR THE ADMINISTRATOR ARE UNDER ANY OBLIGATION NOR ARE THEY REQUIRED TO BRING SUCH AN ACTION.

- Section 12. <u>No Personal Liability</u>. No covenant, stipulation, obligation or agreement of the Issuer, the Administrator or the Dissemination Agent contained in this Disclosure Agreement shall be deemed to be a covenant, stipulation, obligation or agreement of any present or future council members, officer, agent or employee of the Issuer, the Administrator or the Dissemination Agent in other than that person's official capacity.
- Section 13. Severability. In case any section or provision of this Disclosure Agreement, or any covenant, stipulation, obligation, agreement, act or action, or part thereof made, assumed, entered into, or taken thereunder or any application thereof, is for any reasons held to be illegal or invalid, such illegality or invalidity shall not affect the remainder thereof or any other section or provision thereof or any other covenant, stipulation, obligation, agreement, act or action, or part thereof made, assumed, entered into, or taken thereunder (except to the extent that such remainder or section or provision or other covenant, stipulation, obligation, agreement, act or action, or part thereof is wholly dependent for its operation on the provision determined to be invalid), which shall be construed and enforced as if such illegal or invalid portion were not contained therein, nor shall such illegality or invalidity of any application thereof affect any legal and valid application thereof, and each such section, provision, covenant, stipulation, obligation, agreement, act or action, or part thereof shall be deemed to be effective, operative, made, entered into or taken in the manner and to the full extent permitted by law.
- Section 14. <u>Sovereign Immunity</u>. The Dissemination Agent agrees that nothing in this Disclosure Agreement shall constitute or be construed as a waiver of the Issuer's sovereign or governmental immunities regarding liability or suit.
- Section 15. <u>Beneficiaries</u>. This Disclosure Agreement shall inure solely to the benefit of the Issuer, the Administrator, the Dissemination Agent and the Owners and the beneficial owners from time to time of the Bonds, and shall create no rights in any other person or entity. Nothing in this Disclosure Agreement is intended or shall act to disclaim, waive or otherwise limit the duties of the Issuer under federal and state securities laws.
- Section 16. <u>Dissemination Agent and Administrator Compensation</u>. The fees and expenses incurred by the Dissemination Agent and the Administrator for their services rendered in accordance with this Disclosure Agreement constitute Annual Collection Costs and will be included in the Annual Installments as provided in the annual updates to the Service and Assessment Plan. The Issuer shall pay or reimburse the Dissemination Agent and the Administrator, but only with funds to be provided from Assessments collected from the property owners in Phase #1A-1B of the City PID, for its fees and expenses for their respective services rendered in accordance with this Disclosure Agreement.
- Section 17. <u>Governing Law</u>. This Disclosure Agreement shall be governed by the laws of the State of Texas.

Section 18. <u>Counterparts</u>. This Disclosure Agreement may be executed in several counterparts, each of which shall be an original and all of which shall constitute but one and the same instrument.

Section 19. <u>Disclosure Agreement of the Developer</u>. Concurrently with the execution and delivery of this Disclosure Agreement, the Dissemination Agent and Administrator have entered into the Disclosure Agreement of the Developer. Except as provided in Section 6 of the Disclosure Agreement of the Developer, the parties agree that the Issuer has no obligation to assume any of the duties of the Developer under the terms of the Disclosure Agreement of the Developer.

Section 20. Anti-Boycott Verification. The Dissemination Agent and the Administrator hereby verify that neither the Dissemination Agent, the Administrator nor any parent company, wholly-or majority-owned subsidiaries, and other affiliates of the Dissemination Agent or the Administrator, if any, do not boycott Israel and, to the extent this Disclosure Agreement is a contract for goods or services, will not boycott Israel during the term of this Disclosure Agreement. The foregoing verification is made solely to comply with Section 2271.002, Texas Government Code, and to the extent such Section does not contravene applicable Federal law. As used in the foregoing verification, "boycott Israel" means refusing to deal with, terminating business activities with, or otherwise taking any action that is intended to penalize, inflict economic harm on, or limit commercial relations specifically with Israel, or with a person or entity doing business in Israel or in an Israeli-controlled territory, but does not include an action made for ordinary business purposes. The Dissemination Agent and the Administrator understand "affiliate" to mean an entity that controls, is controlled by, or is under common control with the Dissemination Agent or the Administrator and exists to make a profit.

Section 21. Iran, Sudan and Foreign Terrorist Organizations. Pursuant to Subchapter F, Chapter 2252, Texas Government Code, the Dissemination Agent and the Administrator represent that neither the Dissemination Agent, the Administrator, nor any parent company, wholly- or majority-owned subsidiaries, and other affiliates of the Dissemination Agent or the Administrator is a company identified on a list prepared and maintained by the Texas Comptroller of Public Accounts under Section 2252.153 or Section 2270.0201, Texas Government Code, and posted on any of the following pages of such officer's internet website: https://comptroller.texas.gov/purchasing/docs/sudan-list.pdf, docs/iran-list.pdf. https://comptroller.texas.gov/purchasing/ https://comptroller.texas.gov/purchasing/docs/fto-list.pdf. The foregoing representation is made solely to comply with Section 2252.152, Texas Government Code, and to the extent such Section does not contravene applicable state or federal law and excludes the Dissemination Agent, the Administrator and each parent company, wholly- or majority-owned subsidiaries, and other affiliates of the Dissemination Agent or the Administrator, if any, that the United States government has affirmatively declared to be excluded from its federal sanctions regime relating to Sudan or Iran or any state or federal sanctions regime relating to a foreign terrorist organization. The Dissemination Agent and the Administrator understand "affiliate" to mean any entity that controls, is controlled by, or is under common control with the Dissemination Agent or the Administrator and exists to make a profit

Section 22. Forms 1295. Submitted by the Administrator herewith is a completed Form 1295 in connection with the execution of this Agreement generated by the Texas Ethics Commission's (the "TEC") electronic filing application in accordance with the provisions of Section 2252.908 of the Texas Government Code and the rules promulgated by the TEC (the "Form 1295"). The Issuer hereby confirms receipt of the Form 1295 from the Administrator, and the Issuer agrees to acknowledge such form with

the TEC through its electronic filing application not later than the 30th day after the receipt of such form. The Administrator and the Issuer understand and agree that, with the exception of information identifying the Issuer and the contract identification number, neither the Issuer nor its consultant is responsible for the information contained in the Form 1295; that the information contained in the Form 1295 has been provided solely by the Administrator; and, neither the Issuer nor its consultant has verified such information.

Section 23. <u>Verification Regarding Energy Company Boycotts</u>. To the extent this Agreement constitutes a contract for goods or services for which a written verification statement is required under Section 2274.002 (as added by Senate Bill 13 in the 87th Texas Legislative Session), Texas Government Code, as amended, the Dissemination Agent and the Administrator hereby verify that they and their parent companies, wholly- or majority- owned subsidiaries, and other affiliates, if any, do not boycott energy companies and, will not boycott energy companies during the term of this Agreement. The foregoing verification is made solely to comply with Section 2274.002, Texas Government Code, as amended, to the extent Section 2274.002, Texas Government Code does not contravene applicable Texas or federal law. As used in the foregoing verification, "boycott energy companies" shall have the meaning assigned to the term "boycott energy company" in Section 809.001, Texas Government Code. The Dissemination Agent and the Administrator understand "affiliate" to mean an entity that controls, is controlled by, or is under common control with the Dissemination Agent and the Administrator and exists to make a profit.

Section 24. <u>Verification Regarding Discrimination Against Firearm Entity or Trade Association</u>. To the extent this Agreement constitutes a contract for goods or services for which a written verification statement is required under Section 2274.002 (as added by Senate Bill 19 in the 87th Texas Legislative Session, "SB 19"), Texas Government Code, as amended, the Dissemination Agent and the Administrator hereby verify that they and their parent company, wholly- or majority- owned subsidiaries, and other affiliates, if any.

- (1) do not have a practice, policy, guidance or directive that discriminates against a firearm entity or firearm trade association; and
- (2) will not discriminate during the term of this Agreement against a firearm entity or firearm trade association.

The foregoing verification is made solely to comply with Section 2274.002, Texas Government Code, as amended, to the extent Section 2274.002, Texas Government Code does not contravene applicable Texas or federal law. As used in the foregoing verification, "discriminate against a firearm entity or firearm trade association" shall have the meaning assigned to such term in Section 2274.001(3) (as added by SB 19), Texas Government Code. The Dissemination Agent and the Administrator understands "affiliate" to mean an entity that controls, is controlled by, or is under common control with the Dissemination Agent and the Administrator and exists to make a profit.

NORTH PARKWAY MUNICIPAL MANAGEMENT DISTRICT NO. 1

By:	
•	President, Board of Directors
	SEMINATION AGENT: NICAP, INC.
By:	
•	Authorized Officer
ADI	MINISTRATOR:
MU	NICAP, INC.
By:	
Nam	ne:
Title	:

EXHIBIT A

NOTICE TO MSRB OF FAILURE TO FILE ANNUAL ISSUER REPORT

Name of Issuer:	North Parkway Municipal Management District No. 1
Name of Bond Issue:	Special Assessment Contract Revenue Bonds, Series 2021
Date of Delivery:	(Phase #1A-1B Improvements) ———
No. 1, has not provi respect to the above- October 1, 2021, bet Dissemination Agent	HEREBY GIVEN that the North Parkway Municipal Management District ded [an Annual Issuer Report][annual audited financial statements] with mamed bonds as required by the Continuing Disclosure Agreement dated tween the Issuer, MuniCap, Inc. as Administrator and MuniCap, Inc., as a. The Issuer anticipates that [the Annual Issuer Report][annual audited will be filed by
	MUNICAP, INC., on behalf of the North Parkway Municipal Management District No. 1 (as Dissemination Agent)
	By: Title:

cc: North Parkway Municipal Management District No. 1

EXHIBIT B

NORTH PARKWAY MUNICIPAL MANAGEMENT DISTRICT NO. 1 SPECIAL ASSESSMENT CONTRACT REVENUE BONDS, SERIES 2021 (PHASE #1A-1B IMPROVEMENTS)

	AN	NNUAL ISSU	JER REPOR	Γ*						
Delivery Date:		20								
CUSIP NOSs: [insert CUSIP NOs.]										
ITEMS REQUIRED	BY SECTIO	ONS 4(a)(i)								
BONDS OUTSTAN	DING									
CUSIP Number	Maturity Date	Interest Rate	Original Principal Amount	Outstanding Principal Amount	Outstanding Interest Amount					
INVESTMENTS Fund/ Account Name	Investme Descripti		alue Boo	k Value Ma	arket Value					
*Excluding Audited I				HE BONDS						
Bonds (Principal Balance) Funds and Accounts [list] TOTAL ASSETS										
Form of Accounting	Cash	A	ecrual	Modified Accru	ıal					
ITEMS REQUIRED			· (vi)							

SECTION 4(a)(vii) COLLECTION AND DELINQUENCY HISTORY OF THE ASSESSMENTS WITHIN PHASE #1A-1B OF THE CITY PID FOR THE PAST FIVE FISCAL YEARS, IN THE FOLLOWING FORMAT:

Collection and Delinquent History of Assessments in Phase #1A-1B of the City PID

Collected in			Delinquent	Delinquent	Delinquent	Delinquent	Total
Fiscal Year	Assessment	Parcels	Amount	Percentage	Amount	Percentage	Assessments
Ending 9/30	Billed	Levied	as of 3/1	as of 3/1	as of 9/1	as of 9/1	Collected(1)
20	\$			_	_		\$
(1) Collec	eted as of	, 20 . Inch	udes \$	attributable to Prep	ayments.		

ITEMS REQUIRED BY SECTIONS 4(a)(viii) – (xi)

[Insert a line item for each applicable listing]

APPENDIX G-2 FORM OF CITY PID DEVELOPER DISCLOSURE AGREEMENT



NORTH PARKWAY MUNICIPAL MANAGEMENT DISTRICT NO. 1, SPECIAL ASSESSMENT CONTRACT REVENUE BONDS, SERIES 2021 (LEGACY HILLS PUBLIC IMPROVEMENT DISTRICT PHASE #1A-1B IMPROVEMENTS)

CONTINUING DISCLOSURE AGREEMENT OF DEVELOPER

This Continuing Disclosure Agreement of Developer dated as of October 1, 2021 (this "Disclosure Agreement") is executed and delivered by and among MM Celina 294, LLC, a Texas limited liability company and MM Celina 40, LLC, a Texas limited liability company (collectively the "Developer"), MuniCap, Inc. (the "Administrator"), and MuniCap, Inc., acting solely in its capacity as dissemination agent (the "Dissemination Agent") with respect to the "North Parkway Municipal Management District No. 1, Texas, Special Assessment Contract Revenue Bonds, Series 2021 (Legacy Hills Public Improvement District Phase #1A-1B Improvements)" (the "Bonds"). The Developer, the Administrator and the Dissemination Agent covenant and agree as follows:

- Section 1. <u>Purpose of the Disclosure Agreement</u>. This Disclosure Agreement is being executed and delivered by the Developer, the Administrator and the Dissemination Agent for the benefit of the Owners (defined below) and beneficial owners of the Bonds. Unless and until a different filing location is designated by the MSRB (defined below) or the SEC (defined below), all filings made by the Dissemination Agent pursuant to this Disclosure Agreement shall be filed with the MSRB through EMMA (defined below).
- Section 2. <u>Definitions</u>. In addition to the definitions set forth above and in the Indenture of Trust dated as of October 1, 2021, relating to the Bonds (the "Indenture"), which apply to any capitalized term used in this Disclosure Agreement, including the Exhibits hereto, unless otherwise defined in this Section, the following capitalized terms shall have the following meanings:
 - "Administrator" shall mean the Issuer or the person or independent firm designated by the Issuer who shall have the responsibility provided in the Service and Assessment Plan, the Indenture, or any other agreement or document approved by the Issuer related to the duties and responsibilities of the administration of the City PID. The Issuer has selected MuniCap, Inc. as the initial Administrator.
 - "Affiliates" shall mean an entity that owns property within Phase #1A-1B of the City PID and is controlled by, controls, or is under common control of the Developer.
 - "Annual Collection Costs" shall have the meaning assigned to such term in the Indenture.
 - "Annual Installment" shall have the meaning assigned to such term in the Indenture.
 - "Assessments" shall mean Assessments as defined in the Indenture.
 - "Business Day" means any day other than a Saturday, Sunday, legal holiday, or day on which banking institutions in Phase #1A-1B of the City PID where the Designated Payment/Transfer Office of the Paying Agent/Registrar (as each term is defined in the Indenture) is located are required or authorized by law or executive order to close.

- "Certification Letter" shall mean a certification letter provided by a Reporting Party, pursuant to Section 3, in substantially the form attached as <u>Exhibit D</u>.
- "City" shall mean the City of Celina, Texas.
- "City PID" shall mean the Legacy Hills Public Improvement District.
- "Developer" shall mean MM Celina 294, LLC, a Texas limited liability company and MM Celina 40, LLC, a Texas limited liability company and each other Person, through assignment, who assumes the obligations, requirements or covenants to construct one or more of the Phase #1A-1B Improvements and their designated successors and assigns.
- "Developer Listed Events" shall mean any of the events listed in Section 4(a) of this Disclosure Agreement.
- "Development Agreement" means that certain Development, Settlement and Annexation Agreement effective of September 8, 2020 between the City and Dyanvest Joint Venture (as predecessor in interest to the Developer), as amended by the First Amendment to Development, Settlement and Annexation Agreement among the Developer, the City and the Issuer, effective as of August 2, 2021, as further amended by the Second Amendment to Development, Settlement and Annexation Agreement among the Developer, the City and the Issuer effective as of September 14, 2021, and as further amended.
- "Disclosure Agreement of Issuer" shall mean the Continuing Disclosure Agreement of Issuer dated as of October 1, 2021 executed and delivered by and among the Issuer, the Administrator and the Dissemination Agent.
- "Dissemination Agent" shall mean MuniCap, Inc., acting solely in its capacity as dissemination agent, or any successor Dissemination Agent designated in writing by the Issuer and which has filed with the Trustee a written acceptance of such designation.
- "EMMA" shall mean the Electronic Municipal Market Access System available on the internet at http://emma.msrb.org.
- "Homebuilder(s)" shall mean any merchant homebuilder who enters into a Lot Sale Agreement with MM Celina 294, LLC or MM Celina, 40 LLC, and the successors and assigns of such homebuilder under such Lot Sale Agreement.
- "Issuer" shall mean the North Parkway Municipal Management District No. 1.
- "Limited Offering Memorandum" shall mean the Limited Offering Memorandum for the Bonds dated October ___, 2021.
- "Listed Events" shall mean, collectively, Developer Listed Events and Significant Homebuilder Listed Events.

- "Lot Sale Agreement" shall mean, with respect to lots or land within Phase #1A-1B of the City PID, any Lot Sale Agreement between a Homebuilder and the Developer to purchase lots or to purchase land.
- "MSRB" shall mean the Municipal Securities Rulemaking Board or any other entity designated or authorized by the SEC to receive continuing disclosure reports pursuant to the Rule.
- "Outstanding" shall have the meaning assigned to such term in the Indenture.
- "Owner" shall have the meaning assigned to such term in the Indenture.
- "Person" shall mean any legal person, including any individual, corporation, partnership, limited liability company, joint venture, association, joint-stock company, trust, unincorporated organization or government, or any agency or political subdivision thereof.
- "Phase #1A Improvements" shall have the meaning assigned to such term in the Service and Assessment Plan.
- "Phase #1B Improvements" shall have the meaning assigned to such term in the Service and Assessment Plan.
- "Phase #1A-1B" shall have the meaning assigned to such term in the Service and Assessment Plan.
- "Phase #1A-1B Improvements" shall have the meaning assigned to such term in the Service and Assessment Plan.
- "Private Improvements" shall mean the five (5) amenity centers, the two (2) "Regional Amenity Centers", linear parks, and golf course described in the Limited Offering Memorandum and required to be constructed or caused to be constructed by MM Celina 3200, LLC or its designee pursuant to the Development Agreement.
- "Quarterly Ending Date" shall mean each March 31, June 30, September 30, and December 31, beginning March 31, 2022.
- "Quarterly Filing Date" shall mean for each Quarterly Ending Date, the fifteenth calendar day of the second month following such Quarterly Ending Date being May 15, August 15, November 15, and February 15.
- "Quarterly Information" shall have the meaning assigned to such term in Section 3 of this Disclosure Agreement.
- "Quarterly Report" shall mean any Quarterly Report described in Section 3 of this Disclosure Agreement and substantially similar to that attached as <u>Exhibit A</u> hereto.
- "Reporting Party" shall mean the Developer and/or Significant Homebuilder, as applicable.

"Rule" shall mean Rule 15c2-12 adopted by the SEC under the Securities Exchange Act of 1934, as the same may be amended from time to time.

"SEC" shall mean the United States Securities and Exchange Commission.

"Service and Assessment Plan" shall have the meaning assigned to such term in the Indenture.

"Significant Homebuilder" shall mean a Homebuilder that then owns five percent $(5\%)^1$ or more of the single-family residential lots within Phase #1A-1B of the City PID.

"Significant Homebuilder Listed Events" shall mean any of the events listed in Section 4(b) of this Disclosure Agreement.

"Trustee" shall mean Wilmington Trust, National Association, national banking association duly organized and existing under the laws of the United States, acting solely in its capacity as trustee, or any successor trustee pursuant to the Indenture.

"Underwriter" shall mean FMSbonds, Inc. and its successors and assigns.

Section 3. Quarterly Reports.

- (a) The Developer and any Significant Homebuilder, with respect to its acquired real property, shall, at its cost and expense, provide, or cause to be provided, to the Administrator, not more than ten (10) days after each Quarterly Ending Date, beginning with March 31, 2022, the information required for the preparation of the Quarterly Report (with respect to each Reporting Party, the "Quarterly Information"). The Reporting Party shall provide, or cause to be provided to the Administrator, such Quarterly Information until such party's obligations terminate pursuant to Section 7 of this Disclosure Agreement. For the avoidance of doubt, if the Developer elects, the Developer may, but shall not be obligated to provide any Quarterly Information on behalf of any Significant Homebuilder. The Developer shall remain obligated with respect to any real property acquired by a Significant Homebuilder until an acknowledgment of assignment with respect to such real property is delivered in accordance with Section 6 of this Disclosure Agreement, at which time Developer shall have no further obligation or liability for disclosures or other responsibilities under this Disclosure Agreement as to the property so transferred.
- (b) The Administrator shall (i) prepare each Quarterly Report with the Quarterly Information provided by the Reporting Party pursuant to subsection (a) above and (ii) provide to the Reporting Party, as applicable, each Quarterly Report for review no later than twenty (20) days after each Quarterly Ending Date. The Reporting Party, as applicable, shall review the Quarterly Report and, upon such review, shall promptly, but no later than thirty (30) days after each Quarterly Ending Date, provide to the Administrator the Certification Letter and authorize the Administrator to provide such Quarterly Report and Certification Letter to the Issuer and Dissemination Agent pursuant to subsection (c) below. In all cases, the Reporting Party, as applicable, shall have the sole responsibility for the content, design

G-2-4

¹ At closing of the Bonds, based on the Service and Assessment Plan, five percent (5%) of the total single family residential lots within Phase #1A-1B of the City PID is currently equal to approximately 31 lots.

and other elements comprising substantive contents of all of the Quarterly Information provided by such Reporting Party contained in the Quarterly Report.

- The Administrator shall provide to the Dissemination Agent, no later than thirty-five (35) days after each Quarterly Ending Date, the Quarterly Report containing the information described in this Section 3 and the Certification Letter(s) provided by the Reporting Party, as applicable. Dissemination Agent shall file the Quarterly Report and the Certification Letter(s) with the MSRB and provide a copy of such report to the Issuer and the Underwriter within ten (10) days of the Dissemination Agent's receipt thereof pursuant to this subsection 3(c); provided, however, that the Quarterly Report and the Certification Letter(s) must be submitted to the MSRB not later than each Quarterly Filing Date. In the event that the Developer, any Significant Homebuilder or the Administrator does not provide the information required by subsection (a) or (b) of this Section, as applicable, in a timely manner and, as a result, either an incomplete Quarterly Report is filed with the MSRB, or a Quarterly Report is not filed with the MSRB by each Quarterly Filing Date, the Dissemination Agent shall, and is hereby directed to, file a notice of failure to provide Quarterly Information or failure to file a Quarterly Report with the MSRB in substantially the form attached as Exhibit B, as soon as practicable. If incomplete Quarterly Information is provided by the Reporting Party to the Administrator, the Dissemination Agent shall not be responsible for any failure to submit a complete Quarterly Report to the MSRB in connection with such failure. If the Reporting Party timely provides the required Quarterly Information to the Administrator as described in this Section 3, the failure of the Administrator to provide the information to the Dissemination Agent, or the failure of the Dissemination Agent to provide such information to the parties required under this Section 3(c) in a timely manner, shall not be deemed a default by the Reporting Party, as applicable, under this Disclosure Agreement.
- (d) Such Quarterly Report shall be in a form similar to that as attached in <u>Exhibit A</u> hereof and shall include:
 - (i) In a form similar to Table 3(d)(i) in <u>Exhibit A</u> attached hereto, the composition of the property within Phase #1A-1B of the City PID subject to the Assessments, as of the Quarterly Ending Date:
 - A. The number of single-family residential parcels;
 - B. The number of acres of single-family residential parcels;
 - C. The number of platted single-family residential lots;
 - D. The number of single-family residential lots identified in the original Service and Assessment Plan; and
 - E. An explanation as to any change to the number of lots/parcels within Phase #1A-1B of the City PID from the original Service and Assessment Plan;
 - (ii) In a form similar to Table 3(d)(ii) in <u>Exhibit A</u> attached hereto, the landowner composition of Phase #1A-1B of the City PID:
 - A. The number of lots owned by each type of landowner (i.e., Developer, Homebuilders, end-user); and

- B. The percentage of single-family residential lots relative to the total single-family residential lots for the Developer, each Homebuilder, and end-users (end-users reported collectively), as of the Quarterly Ending Date;
- (iii) In a form similar to Table 3(d)(iii) in <u>Exhibit A</u> attached hereto, for each parcel designated as single-family residential, lot absorption statistics by lot type, on a quarter over quarter basis for Phase #1A-1B of the City PID:
 - A. The number of single-family lots in Phase #1A-1B of the City PID closed with a Homebuilder;
 - B. The number of single-family lots in Phase #1A-1B of the City PID owned by the Developer and under contract (but not closed) with a Homebuilder; and
 - C. The number of single-family lots in Phase #1A-1B of the City PID owned by the Developer and not closed or under contract with a Homebuilder;
- (iv) In a form similar to Table 3(d)(iv) in <u>Exhibit A</u> attached hereto, for each parcel designated as single-family residential, for each Homebuilder, broken down by lot type and phase, on a quarter over quarter basis:
- A. The number of homes under construction in Phase #1A-1B of the City PID;
 - B. The number of completed homes not under contract with end-users in Phase #1A-1B of the City PID;
 - C. The number of homes under contract with end-users in Phase #1A-1B of the City PID;
 - D. The number of homes closed with end-users in Phase #1A-1B of the City PID; and
 - E. The average sales price of homes closed with end-users.
 - (v) In a form similar to Table 3(d)(v) in <u>Exhibit A</u> attached hereto, materially adverse changes or determinations to permits/approvals for the development of Phase #1A-1B of the City PID that necessitate changes to the land use plans of the Developer or any land use changes within Phase #1A-1B of the City PID;
 - (vi) In a form similar to Table 3(d)(vi) in <u>Exhibit A</u> attached hereto, the occurrence of any new or modified mortgage debt on the land within the City PID owned by the Developer, including the amount, interest rate and terms of repayment; and
 - (vii) Until completion of the Phase #1A-1B Improvements, in a form similar to Table 3(d)(vii) in <u>Exhibit A</u> attached hereto, with respect to each category of the Phase #1A-1B Improvements, as set forth in the Service and Assessment Plan, the Developer shall provide or

cause to be provided the construction budget and timeline for the Phase #1A-1B Improvements to the Administrator for inclusion in each Quarterly Report:

- A. Total budgeted costs of all Phase #1A-1B Improvements;
- B. Total actual costs of the Phase #1A Improvements drawn from the Phase #1A Improvements Account and the Phase #1A Developer Improvement Account of the Project Fund and the total actual costs of the Phase #1B Improvements from the Phase #1B Improvements Account and the Phase #1B Developer Improvement Account of the Project Fund, as of the Quarterly Ending Date;
- C. Total actual costs of Phase #1A-1B Improvements financed with other sources of funds (non-bond financed), as of the Quarterly Ending Date;
 - D. Forecast completion date;
 - E. Actual Issuer acceptance date; and
- F. Narrative update on construction milestones for the Phase #1A-1B Improvements since the date of the prior Quarterly Report.
- (e) Each such Quarterly Report shall include, in a form similar to Table 3(e) in Exhibit A attached hereto, with respect to any Private Improvements not completed as of the date of issuance of the Bonds, the Developer shall provide or cause to be provided the following information to the Administrator for inclusion in each Quarterly Report:
 - (i) Total expected construction budget;
 - (ii) Total costs spent to date;
 - (iii) Status of construction; and
 - (iv) Expected or actual completion date.

Section 4. <u>Event Reporting Obligations.</u>

- (a) Pursuant to the provisions of this Section 4, each of the following is a Developer Listed Event with respect to the Bonds:
 - (i) Failure to pay any real property taxes or Assessments levied within Phase #1A-1B of the City PID, on a parcel owned by the Developer; provided, however, that the exercise of any right of the Developer as a landowner within Phase #1A-1B of the City PID to exercise legal and/or administrative procedures to dispute the amount or validity of all or any part of any real property taxes shall not be considered a Developer Listed Event under this Section 4(a) nor a breach or default of this Disclosure Agreement; provided that the Developer has complied with all legal requirements relating to the protest of such value, including the posting of a bond, if required;

- (ii) Material damage to or destruction of any development or improvements within Phase #1A-1B of the City PID, including the Phase #1A-1B Improvements;
- (iii) Material default by the Developer or any of the Developer's Affiliates on any loan with respect to the acquisition, development or permanent financing of the City PID undertaken by the Developer or any of the Developer's Affiliates;
- (iv) Material default by the Developer or any of Developer's Affiliates on any loan secured by property within Phase #1A-1B of the City PID owned by the Developer or any of the Developer's Affiliates;
- (v) The bankruptcy, insolvency or similar filing of the Developer or any of the Developer's Affiliates or any determination that the Developer or any of the Developer's Affiliates is unable to pay its debts as they become due;
- (vi) The consummation of a merger, consolidation, or acquisition of the Developer, or the sale of all or substantially all of the assets of the Developer or any of the Developer's Affiliates, other than in the ordinary course of business, the entry into a definitive agreement to undertake such an action or the termination of a definitive agreement relating to any such actions, other than pursuant to its terms, if material;
- (vii) The filing of any lawsuit with a claim for damages, in excess of \$1,000,000 against the Developer or any of the Developer's Affiliates that may adversely affect the completion of development of the City PID or litigation that may materially adversely affect the financial condition of the Developer or any of the Developer's Affiliates;
- (viii) Any change in the legal structure, chief executive officer or controlling ownership of the Developer; and
- (ix) Any assignment and assumption of disclosure obligations under this Disclosure Agreement pursuant to Sections 5 or 6 herein.
- (b) Pursuant to the provisions of this Section 4, each of the following occurrences related to any Significant Homebuilder is a Significant Homebuilder Listed Event with respect to the Bonds:
 - (i) Failure to pay any real property taxes or Assessments levied within Phase #1A-1B of the City PID, on a lot or parcel owned by such Significant Homebuilder; provided, however, that the exercise of any right of such Significant Homebuilder as a landowner within Phase #1A-1B of the City PID to exercise legal and/or administrative procedures to dispute the amount or validity of all or any part of any real property taxes shall not be considered a Significant Homebuilder Listed Event under this Section 4(b) nor a breach or default of this Disclosure Agreement;
 - (ii) The bankruptcy, insolvency or similar filing of such Significant Homebuilder or any determination that such Significant Homebuilder is unable to pay its debts as they become due;

- (iii) The consummation of a merger, consolidation, or acquisition involving such Significant Homebuilder or the sale of all or substantially all of the assets of the Significant Homebuilder, other than in the ordinary course of business, the entry into a definitive agreement to undertake such an action or the termination of a definitive agreement relating to any such actions, other than pursuant to its terms, if material;
- (iv) Any change in the type of legal entity, chief executive officer or controlling ownership of such Significant Homebuilder;
- (v) Early termination of or material default by such Significant Homebuilder under a Lot Sale Agreement; and
- (vi) Any assignment and assumption of disclosure obligations under this Disclosure Agreement pursuant to Section 6 herein.
- (c) Whenever the Developer obtains knowledge of the occurrence of a Developer Listed Event, the Developer shall promptly notify the Issuer, the Administrator and the Dissemination Agent in writing and the Developer shall direct the Dissemination Agent to file a notice of such occurrence with the MSRB, in the manner hereinafter described, and provide a copy of such notice to the Issuer and the Underwriter. Any such notice is required to be filed within ten (10) Business Days after the Developer becomes aware of the occurrence of such Developer Listed Event. If the Developer timely notifies the Dissemination Agent of the occurrence of a Developer Listed Event, as described in this Section 4, the failure of the Dissemination Agent to provide such notice to the Underwriter in a timely manner shall not be deemed a default by the Developer under this Disclosure Agreement.

Whenever a Significant Homebuilder obtains knowledge of the occurrence of a Significant Homebuilder Listed Event, the applicable Significant Homebuilder shall promptly notify the Issuer, the Administrator and the Dissemination Agent in writing and such Significant Homebuilder shall direct the Dissemination Agent in writing to file a notice of such occurrence with the MSRB, in the manner hereinafter described, and provide a copy of such notice to the Issuer, the Developer and the Underwriter. Any such notice is required to be filed within ten (10) Business Days after the Significant Homebuilder becomes aware of the occurrence of such Significant Homebuilder Listed Event. If the Significant Homebuilder timely notifies the Dissemination Agent of the occurrence of a Significant Homebuilder Listed Event, as described in this Section 4, the failure of the Dissemination Agent to provide such notice to the Underwriter in a timely manner shall not be deemed a default by the Significant Homebuilder under this Disclosure Agreement.

Any notice under the two (2) preceding paragraphs shall be accompanied with the text of the disclosure that the Developer or Significant Homebuilder, as applicable, desires to make, the written authorization of the Developer or the Significant Homebuilder, as applicable, for the Dissemination Agent to disseminate such information as provided herein, and the date the Developer or Significant Homebuilder, as applicable, desires for the Dissemination Agent to disseminate the information (which date shall not be more than ten (10) Business Days after the Developer or Significant Homebuilder, as applicable, becomes aware of the occurrence of the Developer Listed Event or Significant Homebuilder Listed Event, as applicable).

The Developer and each Significant Homebuilder, if any, shall only be responsible for reporting the occurrence of a Listed Event applicable to such Reporting Party and shall not be responsible for reporting the occurrence of a Listed Event applicable to any other Reporting Party, regardless if such Reporting Party is providing Quarterly Information on behalf of any other Reporting Party. In all cases, the Developer or the Significant Homebuilder, as applicable, shall have the sole responsibility for the content, design and other elements comprising substantive contents of all disclosures. In addition, the Developer or the Significant Homebuilder, as applicable, shall have the sole responsibility to ensure that any notice required to be filed with the MSRB under this Section 4 is actually filed within ten (10) Business Days after the Developer or Significant Homebuilder, as applicable, becomes aware of the occurrence of the applicable Listed Event.

- obtaining actual knowledge of the occurrence of any Listed Event, notify the Issuer, the Developer and the Significant Homebuilder, if applicable, of such Listed Event. The Dissemination Agent shall not be required to file a notice of the occurrence of such Listed Event with the MSRB unless and until it receives written instructions from the Developer or Significant Homebuilder, as applicable, to do so. It is agreed and understood that the duty to make or cause to be made the disclosures herein is that of the Developer or Significant Homebuilder, as applicable, and not that of the Trustee or the Dissemination Agent. It is agreed and understood that the Dissemination Agent has agreed to give the foregoing notice to the Developer and Significant Homebuilder, as applicable, as an accommodation to assist it in monitoring the occurrence of such event but is under no obligation to investigate whether any such event has occurred. As used above, "actual knowledge" means the actual fact or statement of knowing, without a duty to make any investigation with respect thereto. In no event shall the Dissemination Agent be liable in damages or in tort to the Underwriter, the Issuer, the Developer, Significant Homebuilder, or any Owner or beneficial owner of any interests in the Bonds as a result of its failure to give the foregoing notice or to give such notice in a timely fashion.
- If the Dissemination Agent has been notified in writing by the Developer or Significant (e) Homebuilder to report the occurrence of a Listed Event in accordance with subsections (c) or (d) of this Section 4, the Dissemination Agent shall file a notice of such occurrence with the MSRB within one (1) Business Day after its receipt of such written instructions from the Developer or Significant Homebuilder, as applicable; provided that all such notices must be filed no later than the date specified in subsection (c) of this Section 4 for such Listed Event. The Dissemination Agent shall, within three (3) Business Days of obtaining actual knowledge of the occurrence of any Listed Event, notify the Issuer and the Developer of such Listed Event. The Dissemination Agent shall not be required to file a notice of the occurrence of such Listed Event with the MSRB unless and until it receives written instructions from the Developer to do so. It is agreed and understood that the duty to make or cause to be made the disclosures herein is that of the Developer and not that of the Trustee or the Dissemination Agent. It is agreed and understood that the Dissemination Agent has agreed to give the foregoing notice to the Developer as an accommodation to assist it in monitoring the occurrence of such event but is under no obligation to investigate whether any such event has occurred. As used above, "actual knowledge" means the actual fact or statement of knowing, without a duty to make any investigation with respect thereto. In no event shall the Dissemination Agent be liable in damages or in tort to the Underwriter, the Issuer, the Developer or any Owner or beneficial owner of any interests in the Bonds as a result of its failure to give the foregoing notice or to give such notice in a timely fashion.

Section 5. Assumption of Reporting Obligations by Developers.

The Developer shall cause each Person, who, through assignment, assumes the obligations, requirements or covenants to construct one or more of the Phase #1A-1B Improvements to assume and comply with the disclosure obligations of the Developer under this Disclosure Agreement. The Developer shall deliver to the Dissemination Agent, Administrator and the Issuer, a written acknowledgement and assumption from each Person who assumes the obligations, requirements or covenants to construct one or more of the Phase #1A-1B Improvements, in substantially the form attached as Exhibit E (the "Developer Acknowledgment"), acknowledging and assuming its obligations under this Disclosure Agreement. Pursuant to Section 4(a)(ix) above, the Developer shall direct the Dissemination Agent to file a copy of each Developer Acknowledgment with the MSRB, in accordance with Sections 4(c) and 4(e) above. Upon any such transfer to a Person, and such Person's delivery of written acknowledgement of assumption of Developer's obligations under this Disclosure Agreement as to the property transferred, the Developer shall have no further obligation or liability for disclosures or other responsibilities under this Disclosure Agreement as to the property transferred or the obligations assigned. Notwithstanding anything to the contrary elsewhere herein, after such transfer of ownership, the Developer shall not be liable for the acts or omissions of such Person arising from or in connection with such disclosure obligations under this Disclosure Agreement. Additionally, for the avoidance of doubt, the Developer shall require that any Person comply with obligations of this Section 5 with respect to any subsequent transfers by such Person to any individual or entity meeting the definition of a "Developer" in the future.

Section 6. Assumption of Reporting Obligations by Significant Homebuilders.

If a Homebuilder acquires ownership of real property in Phase #1A-1B of the City PID resulting in such Homebuilder becoming a Significant Homebuilder, the Developer shall cause such Significant Homebuilder to comply with the Developer's disclosure obligations under Sections 3(d)(iv) and/or 3(e)(iv), as applicable, and 4(b) hereof, with respect to such acquired real property until such party's disclosure obligations terminate pursuant to Section 7 of this Disclosure Agreement; provided, however, a Significant Homebuilder who is also a Developer shall be required to provide the disclosure information required by Sections 3 and 4(a), as applicable, pursuant to Section 5 above. The Developer shall deliver to the Dissemination Agent, Administrator and the Issuer, a written acknowledgement from each Significant Homebuilder, in substantially the form attached as Exhibit F (the "Significant Homebuilder Acknowledgment"), acknowledging and assuming its obligations under this Disclosure Agreement. Pursuant to Sections 4(a)(ix) and 4(b)(vi) above, the Developer or Significant Homebuilder, as applicable, shall direct the Dissemination Agent to file a copy of the Significant Homebuilder Acknowledgment with the MSRB, in accordance with Sections 4(c) and 4(e) above. Upon any such transfer to a Significant Homebuilder, and such Significant Homebuilder's delivery of written acknowledgement of assumption of Developer's obligations under this Disclosure Agreement as to the property transferred, the Developer shall have no further obligation or liability for disclosures or other responsibilities under this Disclosure Agreement as to the property transferred or the obligations assigned. Notwithstanding anything to the contrary elsewhere herein, after such transfer of ownership, the Developer shall not be liable for the acts or omissions of such Significant Homebuilder arising from or in connection with such disclosure obligations under this Disclosure Agreement.

Section 7. <u>Termination of Reporting Obligations</u>.

- (a) The reporting obligations of the Developer under this Disclosure Agreement shall terminate upon the earlier of (i) the date when none of the Bonds remain Outstanding or (ii) the date when (A) all of the Phase #1A-1B Improvements are complete and (B) the Developer no longer owns at least five percent (5%)² of the single family residential lots (proposed or actual) within Phase #1A-1B of the City PID, as of the applicable Quarterly Ending Date.
- (b) The reporting obligations of a Significant Homebuilder, if any, under this Disclosure Agreement shall terminate upon the earlier of when (i) none of the Bonds remain Outstanding, or (ii) the Significant Homebuilder no longer owns at least five percent $(5\%)^2$ of the single family residential lots within Phase #1A-1B of the City PID, as of the applicable Quarterly Ending Date.
- (c) Upon receipt of written notice from a Reporting Party or the Dissemination Agent that the reporting obligations of a Reporting Party have terminated in accordance with subsection (a) or (b) of this Section 7, the Administrator shall provide written notice to the applicable Reporting Party, the Underwriter, the Issuer, and the Dissemination Agent in substantially the form attached as Exhibit C, thereby, terminating such Reporting Party's reporting obligations under this Disclosure Agreement (the "Termination Notice"). If such Termination Notice with respect to a Reporting Party occurs while any of the Bonds remain Outstanding, the Administrator shall immediately provide, or cause to be provided, the Termination Notice to the Dissemination Agent, and the Dissemination Agent shall provide such Termination Notice to the MSRB, the Issuer, the Trustee, the applicable Reporting Party and the Underwriter on or before the next succeeding Quarterly Filing Date.
- (d) The obligations of the Administrator and the Dissemination Agent under this Disclosure Agreement shall terminate upon, the earlier of (i) the date when none of the Bonds remain Outstanding, or (ii) termination of all Reporting Parties' reporting obligations in accordance with subsection (a) or (b) of this Section 7 and any Termination Notice required by subsection (c) of this Section 7 has been provided to the MSRB, the Issuer, the Trustee, the Dissemination Agent, the Reporting Parties, and the Underwriter, as applicable.
- Section 8. <u>Dissemination Agent</u>. The initial Dissemination Agent appointed hereunder shall be MuniCap, Inc. The Issuer may, from time to time, appoint or engage a successor Dissemination Agent to assist the Developer, any Person that has executed a Developer Acknowledgement pursuant to Section 5 hereof or any Significant Homebuilder that has executed a Significant Homebuilder Acknowledgment pursuant to Section 6 hereof in carrying out their obligations under this Disclosure Agreement, and may discharge such Dissemination Agent, with or without appointing a successor Dissemination Agent. The Dissemination Agent may resign at any time with sixty (60) days' notice to the Issuer, the Developer and the Administrator; provided, however, that if the Dissemination Agent is serving in the same capacity under the Disclosure Agreement of Issuer, the Dissemination Agent shall resign under the Disclosure Agreement of Issuer simultaneously with its resignation hereunder; provided, further, that if the Issuer is the Dissemination Agent, the Issuer may not resign without first appointing a successor Dissemination Agent. If at any time there is not any other designated

² At closing of the Bonds, based on the Service and Assessment Plan, five percent (5%) of the total single family residential lots (proposed or actual) within Phase #1A-1B of the City PID is currently equal to approximately 31 lots.

Dissemination Agent, the Issuer shall be the Dissemination Agent. Pursuant to the Disclosure Agreement of Issuer, the Issuer has agreed to provide written notice to each of the Developer, any Person that has executed a Developer Acknowledgement pursuant to Section 5 hereof or any Significant Homebuilder that has executed a Significant Homebuilder Acknowledgment pursuant to Section 6 hereof of any change in the identity of the Dissemination Agent.

- Section 9. <u>Amendment; Waiver</u>. Notwithstanding any other provisions of this Disclosure Agreement, the Developer, the Administrator and the Dissemination Agent may jointly amend this Disclosure Agreement (and the Dissemination Agent shall not unreasonably withhold its consent to any amendment so requested by the Developer or Administrator), and any provision of this Disclosure Agreement may be waived, provided that the following conditions are satisfied:
- (a) If the amendment or waiver relates to the provisions of Section 3 or 4, it may only be made in connection with a change in circumstances that arises from a change in legal requirements, change in law, or change in the identity, nature or status of the Developer or any Significant Homebuilder, or the type of business conducted; and
- (b) The amendment or waiver either (i) is approved by the Owners of the Bonds in the same manner as provided in the Indenture for amendments to the Indenture with the consent of Owners, or (ii) does not, in the opinion of nationally recognized bond counsel, materially impair the interests of the Owners or beneficial owners of the Bonds. No amendment which adversely affects the Dissemination Agent or the Issuer may be made without the respective party's prior written consent (which consent will not be unreasonably withheld or delayed).
- (c) In the event of any amendment or waiver of a provision of this Disclosure Agreement, the Administrator shall describe such amendment in the next related Quarterly Report, and shall include, as applicable, a narrative explanation of the reason for the amendment or waiver and its impact on the type of financial information or operating data being presented by the Developer. The Developer shall provide, or cause to be provided, at its cost and expense, an executed copy of any amendment or waiver entered into under this Section 9 to the Issuer, the Administrator, the Dissemination Agent, and the Underwriter.
- Section 10. <u>Additional Information</u>. Nothing in this Disclosure Agreement shall be deemed to prevent the Developer or any Significant Homebuilder from disseminating any other information, using the means of dissemination set forth in this Disclosure Agreement or any other means of communication, or including any other information in addition to that which is required by this Disclosure Agreement. If the Developer or Significant Homebuilder chooses to include any information in any Quarterly Report or notice of occurrence of a Developer Listed Event or Significant Homebuilder Listed Event, as applicable, in addition to that which is specifically required by this Disclosure Agreement, the Developer or the Significant Homebuilder, as applicable, shall have no obligation under this Disclosure Agreement to update such information or include it in any future Quarterly Report or notice of occurrence of a Developer Listed Event or Significant Homebuilder Listed Event.
- Section 11. <u>Content of Disclosures</u>. In all cases, Reporting Party, as applicable, shall have the sole responsibility for the content, design and other elements comprising substantive contents of all disclosures, whether provided under Section 3, 4 or 10 of this Disclosure Agreement.

Section 12. In the event of a failure of the Developer, any Significant Default. Homebuilder or the Administrator to comply with any provision of this Disclosure Agreement, the Dissemination Agent or any Owner or beneficial owner of the Bonds may, and the Trustee (at the request of any Underwriter or the Owners of at least twenty-five percent (25%) aggregate principal amount of Outstanding Bonds and upon being indemnified to its satisfaction) shall, take such actions as may be necessary and appropriate to cause the Developer, Significant Homebuilder and/or the Administrator to comply with its obligations under this Disclosure Agreement. A default under this Disclosure Agreement shall not be deemed an Event of Default under the Indenture with respect to the Bonds, and the sole remedy under this Disclosure Agreement in the event of any failure of the Developer, Significant Homebuilder or the Administrator to comply with this Disclosure Agreement shall be an action to mandamus or specific performance. A default under this Disclosure Agreement by the Reporting Party, as applicable, shall not be deemed a default under the Disclosure Agreement of Issuer by the Issuer, and a default under the Disclosure Agreement of Issuer by the Issuer shall not be deemed a default under this Disclosure Agreement by the Developer, any Significant Homebuilder or the Administrator. Additionally, a default by the Developer of its obligations under this Disclosure Agreement shall not be deemed a default by any Significant Homebuilder of such Significant Homebuilder's obligations under this Disclosure Agreement; and, likewise, a default by any Significant Homebuilder of such Significant Homebuilder's obligations under this Disclosure Agreement shall not be deemed a default of the Developer of the Developer's obligations under this Disclosure Agreement.

Section 13. Duties, Immunities and Liabilities of Dissemination Agent and Administrator.

- The Dissemination Agent shall not be responsible in any manner for the content of any notice or report (including without limitation the Quarterly Report) prepared by the Developer, Significant Homebuilder and/or the Administrator pursuant to this Disclosure Agreement. The Dissemination Agent shall have only such duties as are specifically set forth in this Disclosure Agreement, and no implied covenants shall be read into this Disclosure Agreement with respect to the Dissemination Agent. The Developer agrees to hold harmless the Dissemination Agent, its officers, directors, employees and agents against any loss, expense and liabilities which it may incur arising out of or in the exercise or performance of its powers and duties hereunder, including the costs and expenses (including reasonable attorneys' fees) of defending against any claim of liability, but excluding liabilities due to the Dissemination Agent's breach, negligence or willful misconduct. The obligations of the Developer under this Section shall survive resignation or removal of the Dissemination Agent and payment in full of the Bonds. Nothing in this Disclosure Agreement shall be construed to mean or to imply that the Dissemination Agent is an "obligated person" under the Rule. The Dissemination Agent is not acting in a fiduciary capacity in connection with the performance of its respective obligations hereunder. The Dissemination Agent shall not in any event incur any liability with respect to (i) any action taken or omitted to be taken in good faith upon advice of legal counsel given with respect to any question relating to duties and responsibilities of the Dissemination Agent hereunder, or (ii) any action taken or omitted to be taken in reliance upon any document delivered to the Dissemination Agent and believed to be genuine and to have been signed or presented by the proper party or parties.
- (b) The Administrator shall not have any duty with respect to the content of any disclosures made pursuant to the terms hereof. The Administrator shall have only such duties as are specifically set forth in this Disclosure Agreement, and no implied covenants shall be read into this Disclosure Agreement with respect to the Administrator. The Developer agrees to hold harmless the Administrator, its officers, directors, employees and agents against any loss, expense and liabilities which it may incur

arising out of or in the exercise or performance of its powers and duties hereunder, including the costs and expenses (including reasonable attorneys' fees) of defending against any claim of liability, but excluding liabilities due to the Administrator's breach, negligence or willful misconduct. The obligations of the Developer under this Section shall survive resignation or removal of the Administrator and payment in full of the Bonds. Nothing in this Disclosure Agreement shall be construed to mean or to imply that the Administrator is an "obligated person" under the Rule. The Administrator is not acting in a fiduciary capacity in connection with the performance of its respective obligations hereunder. The Administrator shall not in any event incur any liability with respect to (i) any action taken or omitted to be taken in good faith upon advice of legal counsel given with respect to any question relating to duties and responsibilities of the Administrator hereunder, or (ii) any action taken or omitted to be taken in reliance upon any document delivered to the Administrator and believed to be genuine and to have been signed or presented by the proper party or parties.

(c) The Dissemination Agent or the Administrator may, from time to time, consult with legal counsel of its own choosing in the event of any disagreement or controversy, or question or doubt as to the construction of any of the provisions hereof or their respective duties hereunder, and the Dissemination Agent and Administrator shall not incur any liability and shall be fully protected in acting in good faith upon the advice of such legal counsel.

UNDER NO CIRCUMSTANCES SHALL THE DISSEMINATION AGENT, THE ADMINISTRATOR, THE DEVELOPER, OR ANY SIGNIFICANT HOMEBUILDER BE LIABLE TO THE OWNER OR BENEFICIAL OWNER OF ANY BOND OR ANY OTHER PERSON, IN CONTRACT OR TORT, FOR DAMAGES RESULTING IN WHOLE OR IN PART FROM ANY BREACH BY ANY OTHER PARTY TO THIS DISCLOSURE AGREEMENT OR A SIGNIFICANT HOMEBUILDER, WHETHER NEGLIGENT OR WITHOUT FAULT ON ITS PART, OF ANY COVENANT SPECIFIED IN THIS DISCLOSURE AGREEMENT, BUT EVERY RIGHT AND REMEDY OF ANY SUCH PERSON, IN CONTRACT OR TORT, FOR OR ON ACCOUNT OF ANY SUCH BREACH SHALL BE LIMITED TO AN ACTION FOR MANDAMUS OR SPECIFIC PERFORMANCE. THE DISSEMINATION AGENT AND THE ADMINISTRATOR ARE UNDER NO OBLIGATION NOR ARE THEY REQUIRED TO BRING SUCH AN ACTION.

Section 14. <u>No Personal Liability</u>. No covenant, stipulation, obligation or agreement of the Developer, any Significant Homebuilder, the Administrator or the Dissemination Agent contained in this Disclosure Agreement shall be deemed to be a covenant, stipulation, obligation or agreement of any present or future officer, agent or employee of the Developer, any Significant Homebuilder, the Administrator or Dissemination Agent in other than that person's official capacity.

Section 15. Severability. In case any section or provision of this Disclosure Agreement, or any covenant, stipulation, obligation, agreement, act or action, or part thereof made, assumed, entered into, or taken thereunder or any application thereof, is for any reasons held to be illegal or invalid, such illegality or invalidity shall not affect the remainder thereof or any other section or provision thereof or any other covenant, stipulation, obligation, agreement, act or action, or part thereof made, assumed, entered into, or taken thereunder (except to the extent that such remainder or section or provision or other covenant, stipulation, obligation, agreement, act or action, or part thereof is wholly dependent for its operation on the provision determined to be invalid), which shall be construed and enforced as if such illegal or invalid portion were not contained therein, nor shall such illegality or invalidity of any application thereof affect any legal and valid application thereof, and each such section, provision,

covenant, stipulation, obligation, agreement, act or action, or part thereof shall be deemed to be effective, operative, made, entered into or taken in the manner and to the full extent permitted by law.

- Section 16. <u>Beneficiaries</u>. This Disclosure Agreement shall inure solely to the benefit of the Developer, the Administrator, the Dissemination Agent, the Issuer, the Underwriter, and the Owners and the beneficial owners from time to time of the Bonds, and shall create no rights in any other person or entity. Nothing in this Disclosure Agreement is intended or shall act to disclaim, waive or otherwise limit the duties of the Issuer under federal and state securities laws.
- Section 17. <u>Dissemination Agent Compensation</u>. The fees and expenses incurred by the Dissemination Agent for its services rendered in accordance with this Disclosure Agreement constitute Annual Collection Costs and will be included in the Annual Installments as provided in the annual updates to the Service and Assessment Plan. The Issuer shall pay or reimburse the Dissemination Agent, but only with funds to be provided from the Annual Collection Costs component of the Annual Installments collected from the property owners in Phase #1A-1B of the District, for the fees and expenses for its services rendered in accordance with this Disclosure Agreement.
- Section 18. <u>Administrator Compensation</u>. The fees and expenses incurred by the Administrator for its services rendered in accordance with this Disclosure Agreement constitute Annual Collection Costs and will be included in the Annual Installments as provided in the annual updates to the Service and Assessment Plan. The Administrator has entered into a separate agreement with the Issuer, which agreement governs the administration of Phase #1A-1B of the District, including the payment of the fees and expenses of the Administrator for its services rendered in accordance with this Disclosure Agreement.
- Section 19. <u>Governing Law.</u> This Disclosure Agreement shall be governed by the laws of the State of Texas.
- Section 20. <u>Counterparts</u>. This Disclosure Agreement may be executed in several counterparts, each of which shall be an original and all of which shall constitute but one and the same instrument.

[Signature pages follow.]

MUNICAP, INC.
(solely in its capacity as Dissemination Agent)
By:
Authorized Officer

MM Celina 294, LLC, a Texas limited liability company (as Developer)

> MM Celina 3200, LLC, a Texas limited liability company Its Manager

> > By: MMM Ventures, LLC, a Texas limited liability company Its Manager

> > > By: 2M Ventures, LLC a Delaware limited liability company Its Manager

> > > > By: ______ Name: Mehrdad Moayedi

Its: Manager

MM Celina 40, LLC, a Texas limited liability company (as Developer

> MMM Ventures, LLC, a Texas limited liability company Its Manager

> > By: 2M Ventures, LLC, a Delaware limited liability company Its Manager

> > > By: _____

Name: Mehrdad Moayedi

Its Manager

	AP, INC. inistrator)		
By:			
•	Name:		
	Title:		

EXHIBIT A

NORTH PARKWAY MUNICIPAL MANAGEMENT DISTRICT NO. 1, TEXAS SPECIAL ASSESSMENT REVENUE BONDS, SERIES 2021 (LEGACY HILLS PUBLIC IMPROVEMENT DISTRICT PHASE #1A-1B IMPROVEMENTS)

DEVELOPER QUARTERLY REPORT

	[INSERT QUARTERLY ENDING DATE]	
Delivery Date:	, 20	
CUSIP Numbers:	[Insert CUSIP Numbers]	
DISSEMINATION .	AGENT	
Name: Address: District:	MuniCap, Inc.	
Telephone: Contact Person:	() Attn:	

PHASE #1A-1B IMPROVEMENTS QUARTERLY INFORMATION

TABLE 3(d)(i)

PHASE #1A-1B IMPROVEMENTS OVERVIEW (as of [Insert Quarterly Ending Date])

NUMBER OF SINGLE-FAMILY PARCELS, ACREAGE OF SUCH PARCELS AND NUMBER OF PLATTED SINGLE-FAMILY LOTS IN PHASE #1A-1B OF THE CITY PID SUBJECT TO ASSESSMENTS:

	Phase #1A-1B of the City PID (1)	Original Service and Assessment Plan ⁽²⁾	Explanation as to any change in Lots/Parcels from Original Service and Assessment Plan
Single-Family			
Total SF Parcels/Acres			
Lot Type:	-	-	
Lot Type			
Lot Type			
Lot Type			
[Future SF]			
Total SF Lots:		: 1 C : 1 1 : N	

⁽¹⁾ Single-family lots represent the number of platted single-family lots in Phase #1A-1B of the City PID, as of [Insert Quarterly Ending Date].

⁽²⁾ Single-family lots represent the number of planned single-family lots included in Exhibit [__] of the original Service and Assessment Plan.

TABLE 3(d)(ii)

DEVELOPER COMPOSITION (as of [Insert Quarterly Ending Date]) OF THE CITY PID Number of Actual Single-Family Residential Percentage of Total Actual Single-Family Residential Lots Landowner Composition Lots Owned **Developer Owned** Lot Type ___ (__') Lot Type ___ (__') Lot Type ___ (__') [Future SF] Total Developer Owned SF Lots: [Homebuilder] Owned⁽¹⁾ Lot Type ___(__') Lot Type ___ Lot Type ___ [Future SF] Total Homebuilder Owned SF Lots: **End-User Owned** Lot Type ___ (__') Lot Type Lot Type ___ (__') [Future SF] Total End-User Owned SF Lots: Total Development:

⁽¹⁾ Add additional rows for each Homebuilder.

FOR EACH PARCEL DESIGNATED AS SINGLE-FAMILY RESIDENTIAL:

TABLE 3(d)(iii)

DEVELOPER ABSORPTION STATISTICS FOR SINGLE-FAMILY RESIDENTIAL IN PHASE #1A-1B OF THE CITY PID											
	Q 20	Q_ 20_	Q_ 20_	Q_ 20_	Q 20	Q 20	Q 20	Q 20	Q 20	Q_ 20_	Q 20
# of SF lots closed with Homebuilders: • [Homebuilder] ·, Subtotal • [Homebuilder] ·, Subtotal • [Homebuilder] ·, TOTAL											
# of SF lots under contract with Homebuilders: • [Homebuilder] ·, Subtotal • [Homebuilder] ·, Subtotal • [Homebuilder] ·, TOTAL											
# of SF lots not under contract with Homebuilders: - ', TOTAL											

TABLE 3(d)(iv)

TABLE 5(u)(iv)									
[Homebuilder] ABSORPTION STATISTICS FOR SINGLE-FAMILY RESIDENTIAL LOTS IN PHASE #1A-1B OF THE CITY PID (1)									
SINGLE-FAMILY RESID	DENTIA:	L LOTS	IN PHAS	SE #1A-1	IB OF T	HE CITY	PID (1)		
	Q	Q	Q	Q	Q	Q	Q	Q	
	20	20	20	20	20	20	20	20	
# of SF homes under construction:									
, or st homes under construction.									
<u> </u>									
TOTAL -									
# of completed SF homes NOT under									
contract with end-user:									
• ,									
TOTAL									
# of SF homes under contract with									
end-user:									
•									
• —,									
TOTAL —									
# of SF homes delivered to end-users:									
•									
• —,									
TOTAL —									
Average home prices of homes									
delivered to end-users:									
•'									
• Average									
(1) Additional tables to be added for e	ach Home	builder							

STATUS OF DEVELOPMENT IN PHASE #1A-1B OF THE CITY PID:

TABLE 3(d)(v)

	111222 ((1)(1)
PERMITS/APPROVA	ALS IN PHASE #1A-1B OF THE CITY PID
Change or Determination to Permit/Approval	
Description of the Change to the Land Use Plan	

TABLE 3(d)(vi)

OCCURRENCE OF ANY NEW OR MODIFIED MORTGAGE DEBT IN PHASE #1A-1B OF THE **CITY PID** Lender Interest Rate Terms of Repayment Borrower Amount

STATUS OF PHASE #1A-1B IMPROVEMENTS:

TABLES 3(d)(vii)(A)-(F)

		PHA Actual Costs Drawn	ASE #1A-1B IMPF Actual Costs Drawn from Phase #1A	ROVEMENTS BI	UDGET AND TIMI Actual Costs Drawn from	ELINE OVERVIEV Actual Costs Drawn from Phase #1B	Actual Costs financed with sources other		
	Phase #1A Improvements Budgeted Costs	from Phase #1A Improvements Account as of [Insert Quarterly Ending Date]	Developer Improvement Account as of [Insert Quarterly Ending Date]		Phase #1B Improvements Account as of [Insert Quarterly Ending Date]		than Bond proceeds as of [Insert Quarterly Ending Date]	Forecast Issuer Acceptanc e Date	Actual Issuer Acceptanc e Date
Roadway Water Sanitary Sewer Storm Drainage	\$	\$	\$\$ \$\$ \$	\$	\$	\$	\$ \$ \$ \$		
Total costs required t	o complete Phase #1A II	mprovements:		Total cos	ts required to complete I	Phase #1B Improvement	s:		

Narrative update on construction milestones for Phase #	#1A-1B Improvements since last Quarterly Report:
-	

STATUS OF PRIVATE IMPROVEMENTS:

TABLES 3(e)

PRIVATE IMPROVEMENTS BUDGET AND TIMELINE OVERVIEW				
Private Improvement	Total Expected Construction Budget	Total Costs spent as of [Insert Quarterly Ending Date]	Status of Construction	Expected or Actual Completion Date
[List each amenity center, Regional Amenity Center, Golf Course, and Trails (by phase if necessary)]	\$ \$	\$ \$		

EXHIBIT B

NOTICE TO MSRB OF FAILURE TO [PROVIDE QUARTERLY INFORMATION][FILE QUARTERLY REPORT]

[DATE]

Name of Issuer: Name of Bond Issue:	North Parkway Municipal Management District No. 1, Texas Special Assessment Revenue Bonds, Series 2021 (Legacy Hills Public Improvement District Phase #1A-1B Improvements) (the "Bonds")
CUSIP Numbers:	[insert CUSIP Numbers]
Date of Delivery:	
SECTION 1.	,
[Quarterly Information][Q with respect to the Bonds as as of October 1, 2021, by a MM Celina 40, LLC, a Te Inc., as the "Administrato	
	MuniCap, Inc.,
	on behalf of the Developer
	(acting solely in its capacity as
	Dissemination Agent)
	By:
	Title:

cc: North Parkway Municipal Management District No. 1, Texas

G-2-27

¹ If applicable, replace with applicable successor(s)/assign(s).

EXHIBIT C

TERMINATION NOTICE

[DATE]

Name of Issuer: Name of Bond Issue:	Special Assessment Revenue (Legacy Hills Public Improve	ement District Phase #1A-1B
CUSIP Numbers. Date of Delivery:	Improvements) (the "Bonds" [insert CUSIP Numbers], 20)
FMSbonds, Inc. 5 Cowboys Way, Suite 30 Frisco, Texas 75034	0-25	Wilmington Trust, National Association 15950 North Dallas Parkway, Suite 550 Dallas, Texas 75248
North Parkway Municipal 500 Winstead Building 2728 N. Harwood Street Dallas, Texas 75201	Management District No. 1	MM Celina 294, LLC MM Celina 40, LLC 1800 Valley View Lane, Suite 300 Farmers Branch, Texas
responsible for providing Bonds, thereby, terminatin Agreement of Developer of Texas limited liability cor	any Quarterly Information][tlg such party's reporting obligated as of October 1, 2021, Inpany and MM Celina 40, I	, a ficant Homebuilder"]) is no longer the Quarterly Report] with respect to the gations under the Continuing Disclosure by and among MM Celina 294, LLC, a LLC, a Texas limited liability company administrator" and MuniCap, Inc., as the
	MuniCap, Inc. on behalf of the I (solely in its capa	Developer city as Administrator)
	Ву:	
	Title:	

G-2-28

 $^{^{1}}$ If applicable, replace with applicable successor(s)/assign(s).

EXHIBIT D

CERTIFICATION LETTER

[DATE]

Name of Issuer:

Name of Bond Issue:

Name of Bond Issue:

Special Assessment Revenue Bonds, Series 2021
(Legacy Hills Public Improvement District Phase #1A-1B
Improvements) (the "Bonds")

CUSIP Numbers.

[insert CUSIP Numbers]

Date of Delivery:

Re: Quarterly Report for North Parkway Municipal Management District Phase #1A-1B
Improvements

To whom it may concern:

Pursuant to the Continuing Disclosure Agreement of Developer dated as of May 1, 2021 by and among MM Celina 294, LLC, a Texas limited liability company and MM Celina 40, LLC, a Texas limited liability company¹ (collectively the "Developer"), MuniCap, Inc., as the "Administrator", and MuniCap, Inc., as the "Dissemination Agent," this letter constitutes the certificate stating that the Quarterly Information, provided by [Developer][_______, as a "Significant Homebuilder"], contained in this Quarterly Report herein submitted by the Administrator, on behalf of the [Developer][Significant Homebuilder], constitutes the [portion of the] Quarterly Report required to be furnished by the [Developer][Significant Homebuilder]. Any and all Quarterly Information, provided by the [Developer][Significant Homebuilder], contained in this Quarterly Report for the three month period ending on [Insert Quarterly Ending Date], to the best of my knowledge, is true and correct, as of [insert date].

Please do not hesitate to contact our office if you have and questions or comments.

[Signature page to follow]

-

¹ If applicable, replace with applicable successor(s)/assign(s).

MM Celina 294, LLC, a Texas limited liability company (as Developer)

> MM Celina 3200, LLC, a Texas limited liability company Its Manager

> > By: MMM Ventures, LLC, a Texas limited liability company Its Manager

> > > By: 2M Ventures, LLC a Delaware limited liability company Its Manager

> > > > By: _____ Name: Mehrdad Moayedi

Its: Manager

MM Celina 40, LLC, a Texas limited liability company (as Developer

> MMM Ventures, LLC, a Texas limited liability company Its Manager

> > By: 2M Ventures, LLC, a Delaware limited liability company Its Manager

OR

[SIGNIFICANT HOMEBUILDER]

(as Significant Homebuilder)

By:______
Title:

EXHIBIT E

FORM OF ACKNOWLEDGEMENT OF ASSIGNMENT OF DEVELOPER REPORTING OBLIGATIONS

[DATE]

[INSERT ASSIGNEE CONTACT INFORMATION]

[INSERT ASSIGNEE CONTACT INFORMATION]
Re: North Parkway Municipal Management District No. 1 Phase #1A-1B Improvements Continuing Disclosure Obligation
Dear
Per [Insert name of applicable agreement], as of, 20, you have been assigned and have assumed the obligations, requirements or covenants to construct one or more of the Phase #1A-1B Improvements (as defined in the Developer Disclosure Agreement) within the Legacy Hills Public Improvement District (the "City PID").
Pursuant to Section 2 of the Continuing Disclosure Agreement of Developer dated as of October 1, 2021 (the "Developer Disclosure Agreement") by and among MM Celina 294, LLC, a Texas limited liability company and MM Celina 40, LLC, a Texas limited liability company (collectively the "Initial Developer"), MuniCap, Inc. (the "Administrator"), and MuniCap, Inc. (the "Dissemination Agent") with respect to the "North Parkway Municipal Management District No. 1, Texas, Special Assessment Contract Revenue Bonds, Series 2021 (Legacy Hills Public Improvement District Phase #1A-1B Improvements)," any person that, through assignment, assumes the obligations, requirements or covenants to construct one or more of the Phase #1A-1B Improvements within Phase #1A-1B of the City PID is defined as a Developer.
As a Developer, pursuant to Section 6 of the Developer Disclosure Agreement, you acknowledge and assume the reporting obligations of the Developer Disclosure Agreement for the property which is owned as detailed in the Developer Disclosure Agreement, which is included herewith.
Sincerely,
[Signature page to follow]

MM Celina 294, LLC, a Texas limited liability company (as Developer)

> MM Celina 3200, LLC, a Texas limited liability company Its Manager

> > By: MMM Ventures, LLC, a Texas limited liability company Its Manager

> > > By: 2M Ventures, LLC a Delaware limited liability company Its Manager

> > > > By: _____ Name: Mehrdad Moayedi

Its: Manager

MM Celina 40, LLC, a Texas limited liability company (as Developer

> MMM Ventures, LLC, a Texas limited liability company Its Manager

> > By: 2M Ventures, LLC, a Delaware limited liability company Its Manager

> > > By: ______Name: Mehrdad Moayedi

Its Manager

Acknowledged by:	
[INSERT ASSIGNI	EE NAME]
By:	
Title:	

EXHIBIT F

FORM OF ACKNOWLEDGEMENT OF ASSIGNMENT OF SIGNIFICANT HOMEBUILDER REPORTING OBLIGATIONS

[DATE]

[INSERT ASSIGNEE CONTACT INFORMATION]

Re: North Parkway Municipal Management District No. 1 Phase #1A-1B Improvements – Continuing Disclosure Obligation
Dear,
As of, 20, you own lots within the Legacy Hills Public Improvement District (the "City PID"), which is equal to approximately% of the single-family residential lots within Phase #1A-1B of the City PID.
Pursuant to Section 2 of the Continuing Disclosure Agreement of Developer dated as of October 1, 2021, (the "Developer Disclosure Agreement") by and among MM Celina 294, LLC, a Texas limited liability company and MM Celina 40, LLC, a Texas limited liability company (collectively the "Initial Developer"), MuniCap, Inc. (the "Administrator"), and MuniCap, Inc. (the "Dissemination Agent") with respect to the "North Parkway Municipal Management District No. 1, Texas, Special Assessment Contract Revenue Bonds, Series 2021 (Legacy Hills Public Improvement District Phase #1A-1B Improvements), "any person or entity that owns ten (10) or more of the single-family residential lots within Phase #1A-1B of the City PID is defined as a Significant Homebuilder.
As a Significant Homebuilder, pursuant to Section 6 of the Developer Disclosure Agreement, you acknowledge and assume the reporting obligations under Sections 3(d)(iv) and 4(b) of the Developer Disclosure Agreement for the property which is owned as detailed in the Developer Disclosure Agreement, which is included herewith.
Sincerely,
[SIGNIFICANT HOMEBUILDER] (as Significant Homebuilder) By: Title:
Acknowledged by: [INSERT ASSIGNEE NAME]
By: Title:



$\label{eq:APPENDIX} \textbf{APPRAISAL OF PROPERTY WITHIN PHASE \#1A-1B OF THE CITY PID}$



Integra Realty Resources Dallas

Appraisal of Real Property

Legacy Hills Public Improvement District (Tract 13 and Tract 14)

A Proposed Residential Subdivision

North side of FM-455 (proposed G. A. Moore Parkway), east of the Dallas North Tollway (Under Construction)

Celina, Collin County, Texas 75009

Prepared For:

North Parkway Municipal Management District No. 1 and FMSbonds, Inc.

Effective Date of the Appraisal

July 1, 2023

Report Format:

Appraisal Report – Comprehensive Format

IRR - Dallas

File Number: 191-2021-0785







Legacy Hills Public Improvement District (Tract 13 and Tract 14)

North side of FM-455 (proposed G. A. Moore Parkway), east of the Dallas North Tollway (Under Construction)

Celina, Collin County, Texas



September 27, 2021

North Parkway Municipal Management District No. 1 and FMSbonds, Inc. c/o Ross Martin, Winstead PC 2728 N. Harwood Street, Ste. 500 Dallas, TC 75201

SUBJECT: Market Value Appraisal

Legacy Hills Public Improvement District (Tract 13 and Tract 14)

North side of FM-455 (proposed G. A. Moore Parkway), east of the Dallas

North Tollway (Under Construction) Celina, Collin County, Texas 75009 IRR - Dallas File No. 191-2021-0785

Dear Sirs:

Integra Realty Resources — Dallas is pleased to submit the accompanying appraisal of the referenced property. The purpose of the appraisal is to develop the following opinions of value as of the effective date of July 1, 2023:

- Prospective Market Value at Completion Parcel 13 (Phase 1A 421 Developed Lots)
- Prospective Market Value at Completion Parcel 13 (Phase 2 399 Paper Lots)
- Prospective Market Value at Completion Parcel 13 (Phase 3 396 Paper Lots)
- Prospective Market Value at Completion Parcel 14, Pod 10 (Phase 1B 192 Developed Lots)

The clients for the assignment are the North Parkway Municipal Management District No. 1 and FMSbonds, Inc. The intended users of this report are FMSbonds, Inc. and North Parkway Municipal Management District No. 1. The intended use of the report is for the underwriting of a proposed Public Improvement bond transaction. No other party or parties may use or rely on the information, opinions, and conclusions contained in this report.

The subject is part of a larger 3,210-acre proposed master planned development currently known as Legacy Hills. The property is zoned Planned Development under a development agreement with the City of Celina and is restricted to residential development. A portion of the subject property lies within a public improvement district (the "PID") formed by the City of Celina (the "City"). The PID is an overlay formed by the City inside the MMD for the purpose of levying assessments to fund direct improvements for the applicable portion of the property located in the PID. The two parcels are to be developed in four separate phases. Phase 1A/Parcel 13 (421 lots) and Phase 1B/Parcel 14 (192 lots) will be developed immediately and are valued as fully developed lots within this report. Phase 2/Parcel 13 (399 lots) and Phase 3/Parcel 13 (396 lots) will be developed in the future and are valued as paper lots/vacant land.

The appraisal is intended to conform with the Uniform Standards of Professional Appraisal Practice (USPAP), the Code of Professional Ethics and Standards of Professional Appraisal Practice of the Appraisal Institute, and applicable state appraisal regulations.

To report the assignment results, we use the Appraisal Report option of Standards Rule 2-2(a) of USPAP. As USPAP gives appraisers the flexibility to vary the level of information in an Appraisal Report depending on the intended use and intended users of the appraisal, we adhere to the Integra Realty Resources internal standards for an Appraisal Report – Comprehensive Format. This format contains the greatest depth and detail of IRR's available report types.

Based upon the valuation analysis in the accompanying report, and subject to the definitions, assumptions, and limiting conditions expressed in the report, our opinions of values are as follows:

Parcel	Interest Appraised	Date of Value	Value Conclusion
Prospective Market Value at Completion - Parcel 13 (Phase 1A - 421 Developed Lots)	Fee Simple	July 1, 2023	\$28,650,000
Prospective Market Value at Completion - Parcel 13 (Phase 2 - 399 Paper Lots)	Fee Simple	July 1, 2023	\$9,780,000
Prospective Market Value at Completion - Parcel 13 (Phase 3 - 396 Paper Lots)	Fee Simple	July 1, 2023	\$9,700,000
Prospective Market Value at Completion - Phase 14, Pod 10 (Phase 1B - 192	Fee Simple	July 1, 2023	\$10,230,000
Developed Lots)			



North Parkway Municipal Management District No. 1 and FMSbonds, Inc. September 27, 2021 Page 3

Extraordinary Assumptions and Hypothetical Conditions

The value conclusions are subject to the following extraordinary assumptions that may affect the assignment results. An extraordinary assumption is uncertain information accepted as fact. If the assumption is found to be false as of the effective date of the appraisal, we reserve the right to modify our value conclusions.

- 1. As the subject represents a proposed construction project, this report contains prospective opinions of value. As such, we have assumed that the market conditions as discussed and considered within this report will be similar on the prospective valuation date. Further, we cannot be held responsible for unforeseeable events that alter market conditions prior to this prospective effective date. The prospective market value date is July 1, 2023.
- 2. All information relative to the subject property including land areas, lot totals, lot sizes, and other pertinent data that was provided by Centurion American Group (borrower/developer), the City of Celina, and the Collin Central Appraisal District is assumed to be correct.
- 3. It is noted that some of the acreage figures for the Pods are not specifically accurate to the sums found on the surveys/legal descriptions found herein. However, as our valuations for these pods are based upon the allowable units/paper lots and not the specific land values, this does not affect our value opinions. As such, if the number of allowable units changes, then a revision of our values may be necessary.

The value conclusions are based on the following hypothetical conditions that may affect the assignment results. A hypothetical condition is a condition contrary to known fact on the effective date of the appraisal but is supposed for the purpose of analysis.

1. None

The use of any extraordinary assumption or hypothetical condition may have affected the assignment results.

The value conclusion(s) in this report consider the impact of COVID-19 on the subject property.



North Parkway Municipal Management District No. 1 and FMSbonds, Inc. September 27, 2021 Page 4

If you have any questions or comments, please contact the undersigned. Thank you for the opportunity to be of service.

Respectfully submitted,

INTEGRA REALTY RESOURCES - DALLAS

Ernest Gatewood Senior Director

Certified General Real Estate Appraiser Texas Certificate # TX 1324355 G

Telephone: (972) 725-7755 Email: egatewood@irr.com Jimmy H. Jackson, MAI Senior Managing Director

Certified General Real Estate Appraiser

Texas Certificate # TX 1324004 G

Telephone: (972) 725-7724 Email: jhjackson@irr.com

Shelley Sivakumar

Director

Licensed Residential Real Estate Appraiser

Shelley M Swalen

Texas Certificate # TX 1333354-L Telephone: (972) 696-0687 Email: ssivakumar@irr.com

Table of Contents

Summary of Salient Facts and Conclusions	1	Cumulative Retail Lot Values	93
General Information Identification of Subject	3	Summary of Net/Gross Value Conclusion Subdivision Development Approach Complete)	94 (As 96
Sale History	4	Discount Rate	99
Pending Transactions	4	Reconciliation and Conclusion of Values	105
Purpose of the Appraisal	6	Conclusion	106
Definition of Market Value	6	Exposure Time	106
Definition of As Is Market Value	6	Marketing Time	106
Definition of Property Rights Appraised	7	-	
Intended Use and User	7	Certification	107
Applicable Requirements	7	Assumptions and Limiting Conditions	109
Report Format	7	•	103
Prior Services	7	Addenda	
Appraiser Competency	8	A. Appraiser Qualifications	
Scope of Work	9	B. IRR Quality Assurance SurveyC. Definitions	
Economic Analysis	11	D. Property Information	
Collin County Area Analysis	11	E. Comparable Sales	
Surrounding Area Analysis	20	Land Sales - Parcel 13, Phase 2 (Pap	er
Residential Analysis	29	Lots)	
COVID-19 Impact on Current Valuations	42	Land Sales - Parcel 13, Phase 3 (Pap	er
Land Description and Analysis	45	Lots)	
Allocation of Authorized Improvements –	Phase	Land Sales - 40 Foot Lots	
#1A and Phase 1B	53	Land Sales - 50 Foot Lots	
Real Estate Taxes	56	Land Sales - 60 Foot Lots	
Highest and Best Use	57		
Valuation	59		
Valuation Methodology	59		
Sales Comparison Approach	60		
Parcel 13, Phase 2 (Paper Lots)	61		
Parcel 13, Phase 3 (Paper Lots)	67		
40 Foot Lots (40' x 115'; 4,600 SF)	73		
50 Foot Lots 50' x 125'; 6,250 SF)	79		
60 Foot Lots (60' x 125'; 7,500 SF)	86		
Summary of Land Values	92		



Quality Assurance

IRR Quality Assurance Program

At IRR, delivering a quality report is a top priority. Integra has an internal Quality Assurance Program in which managers review material and pass an exam in order to attain IRR Certified Reviewer status. By policy, every Integra valuation assignment is assessed by an IRR Certified Reviewer who holds the MAI designation, or is, at a minimum, a named Director with at least ten years of valuation experience.

This quality assurance assessment consists of reading the report and providing feedback on its quality and consistency. All feedback from the IRR Certified Reviewer is then addressed internally prior to delivery. The intent of this internal assessment process is to maintain report quality.

Designated IRR Certified Reviewer

The IRR Certified Reviewer who provided the quality assurance assessment for this assignment is Jimmy H. Jackson, MAI.



Summary of Salient Facts and Conclusions

Property Name	Legacy Hills Public Improv	vement District (Tract 13 and Tract		
• •	14)			
Address North side of FM-455 (proposed G. A. Moore Park		oposed G. A. Moore Parkway), east		
	of the Dallas North Tollwa	ay (Under Construction)		
	Celina, Collin County, Tex	as 75009		
Property Type	Land - Residential			
Owner of Record	MM Celina 294 and MM	Celina 40		
Tax ID	2575347, 984956, 98493	8, 989372 and 995089		
Legal Description	Elias Alexander Abstract #	#19, Joab Biggs Abstract #51, J		
	Cumba Abstract #242, an	d the John Davis Abstract #254		
Land Area - Total	330.84 acres; 14,411,303	SF		
Parcel 13, Phase 1A	101.37 acres; 4,415,590 S			
Parcel 13, Phase 2 (Paper Lots)	97.67 acres; 4,254,505 SF	•		
Parcel 13, Phase 3 (Paper Lots)	93.17 acres; 4,058,485 SF			
Parcel 14, Pod 10/Phase 1B	38.63 acres; 1,682,723 SF	:		
40 Foot Lots		0.11 acres; 4,600 SF		
50 Foot Lots	0.14 acres; 6,250 SF			
60 Foot Lots	0.17 acres; 7,500 SF			
Zoning Designation	PD, Planned Development			
Highest and Best Use	Single-family use			
Exposure Time; Marketing Period	6-9 months; 6-9 months			
Date of the Report	September 27, 2021			
Value Conclusions				
Parcel 13, Phase 2 (Paper Lots) - 399 Paper Lots	\$9,780,000	(\$24,511/Paper Lot)		
Parcel 13, Phase 3 (Paper Lots) - 396 Paper Lots	\$9,700,000	(\$24,495/Paper Lot)		
40' Frontage Lots	\$62,000	(\$1,550/Front Footage)		
50' Frontage Lots	\$77,500 (\$1,550/Front Footage)			
60' Frontage Lots	\$93,000 (\$1,550/Front Footage)			
Value Conclusions*				
Appraisal Premise	Interest Appraised	Date of Value	Conclusion	
Prospective Market Value at Completion - Parcel 13 (Phase 1A - 421 Developed Lots)	Fee Simple	July 1, 2023	\$28,650,000	
Prospective Market Value at Completion - Parcel 13 (Phase 2 - 399 Paper Lots)	Fee Simple July 1, 2023 \$9,780,000		\$9,780,000	
Prospective Market Value at Completion - Parcel 13 (Phase 3 - 396 Paper Lots)	Fee Simple July 1, 2023 \$9,700,000		\$9,700,000	
Prospective Market Value at Completion - Parcel 14, Pod 10 (Phase 1B - 192 Developed Lots)	Fee Simple July 1, 2023 \$10,230,000			

^{*}It should be clearly understood that the summation of values do not represent our opinion of value, as if sold in a single transaction.

The values reported above are subject to the definitions, assumptions, and limiting conditions set forth in the accompanying report of which this summary is a part. No party other than North Parkway Municipal Management District No. 1 and FMSbonds may use or rely on the information, opinions, and conclusions contained in the report; however it is acknowledged and agreed that this appraisal will appear in a limited offering memorandum distributed to investors for the bonds. It is assumed that the users of the report have read the entire report, including all of the definitions, assumptions, and limiting conditions contained therein.



Extraordinary Assumptions and Hypothetical Conditions

The value conclusions are subject to the following extraordinary assumptions that may affect the assignment results. An extraordinary assumption is uncertain information accepted as fact. If the assumption is found to be false as of the effective date of the appraisal, we reserve the right to modify our value conclusions.

- 1. As the subject represents a proposed construction project, this report contains prospective opinions of value. As such, we have assumed that the market conditions as discussed and considered within this report will be similar on the prospective valuation date. Further, we cannot be held responsible for unforeseeable events that alter market conditions prior to this prospective effective date. The prospective market value date is July 1, 2023.
- 2. All information relative to the subject property including land areas, lot totals, lot sizes, and other pertinent data that was provided by Centurion American Group (borrower/developer), the City of Celina, and the Collin Central Appraisal District is assumed to be correct.
- 3. It is noted that some of the acreage figures for the Pods are not specifically accurate to the sums found on the surveys/legal descriptions found herein. However, as our valuations for these pods are based upon the allowable units/paper lots and not the specific land values, this does not affect our value opinions. As such, if the number of allowable units changes, then a revision of our values may be necessary.

The value conclusions are based on the following hypothetical conditions that may affect the assignment results. A hypothetical condition is a condition contrary to known fact on the effective date of the appraisal but is supposed for the purpose of analysis.

1. None

The use of any extraordinary assumption or hypothetical condition may have affected the assignment results.



General Information

Identification of Subject

The subject is part of a larger 3,210-acre proposed master planned development currently known as Legacy Hills. The property is zoned Planned Development under a development agreement with the City of Celina and is restricted to residential development. A portion of the subject property lies within a public improvement district (the "PID") formed by the City of Celina (the "City"). The PID is an overlay formed by the City inside the MMD for the purpose of levying assessments to fund direct improvements for the applicable portion of the property located in the PID. The two parcels are to be developed in four separate phases. Phase 1A/Parcel 13 (421 lots) and Phase 1B/Parcel 14 (192 lots) will be developed immediately and are valued as fully developed lots within this report. Phase 2/Parcel 13 (399 lots) and Phase 3/Parcel 13 (396 lots) will be developed in the future and are valued as paper lots/vacant land.

A legal description of the property is in the addendum.

Property Identification	on
Property Name	Legacy Hills Public Improvement District (Tract 13 and Tract 14)
Address	North side of FM-455 (proposed G. A. Moore Parkway), east of the Dallas North
Tax ID	2575347, 984956, 984938, 989372 and 995089
Owner of Record	MM Celina 294 and MM Celina 40
Legal Description	Elias Alexander Survey, Abstract No. 19, Joab Biggs Survey, Abstract No. 51, J. Cumba Survey, Abstract No. 242, and the John Davis Survey, Abstract No. 254

Following is a brief summary of Legacy Hills Public Improvement District (Tract 13 and Tract 14) as proposed for development:

Lot Dimens	sions				
	Typical Lot Dimensions				
Phase	40' x 115'	50' x 125'	60' x 125'	Total Lots	Completion Date
1A	114	213	94	421	July 1, 2023
2	180	174	45	399	TBD
3	179	173	44	396	TBD
1B	192	0	0	192	July 1, 2023



Sale History

The subject is part of a larger master planned community that was recently purchased and summarized below:

Sale Date August 2, 2021
Seller MM Celina 3200 LLC

Buyer MM Celina 294 LLC, Lennar Homes Texas Land & Construction LTD, Beazer Homes

Texas LP, First Texas Homes INC, GG TC L/P and Mattamy Texas LLC

Sale Price \$125,000,000

Recording Instrument Number 20210802001553660

It should be noted that MM Celina 3200 LLC bought the entire 3,150-acre tract as summarized above, and subsequently sold a portion of the residential land sites in eight separate transactions to MM Celina 294/MM Celina 40 on the same date (August 2, 2021). All eight sales were based on \$22,000 per paper lot which is well supported by current market data.

Pending Transactions

Based on discussions with the appropriate contacts, the property in its current state is not subject to an agreement of sale or an option to buy, nor is it listed for sale, as of the effective appraisal date. However, portions of the assembled site are under contract to be sold on a developed lot basis.

The lots are contracted to three homebuilders, D.R. Horton, M/I Homes, and Dream Finders Homes. It is noted that the Dream Finders Homes' contract is currently for 195 lots but is expected to be amended to reflect the 192 lots in Phase 1B. All of the lots are contracted with an annual escalator of 6.0%. The lot contracts also include a \$2,000/lot amenity fee and a \$500/lot marketing fee. The lot contracts are summarized as follows:



Homebuilder	<u>Total Lots</u>	Price Per Lot*	Takedown dates and Lots per
- ITOMICS GINGET			<u>Takedown</u>
D.R. Horton	Approximately half	Phase #1A	Minimum 25 Lots at initial closing
	of the lots in Phases	40' - \$54,000	
	#1A, #2, and 3	50' – \$67,500	Minimum 25 Lots at or before 120 days
		60' - \$81,000	after Initial Closing
		Phase #2	Minimum 25 Lots per quarter
		40' - \$58,000	
		50' – \$72,500	
		60' - \$87,000	
		Phase #3	
		40' - \$62,000	
		50′ – \$77,500	
		60' – \$93,000	
M/I Homes	Approximately half	Phase #1A	Minimum 25 Lots at initial closing
	of the lots in Phases	40' – \$54,000	
	#1A, #2, and #3	50′ – \$67,500	Minimum 25 Lots at or before 120 days
		60' - \$81,000	after Initial Closing
		Phase #2	Minimum 25 Lots per quarter
		40' - \$58,000	
		50' - \$72,500	
		60' – \$87,000	
		Phase #3	
		40' - \$62,000	
		50′ – \$77,500	
		60' – \$93,000	
Dream Finders	Phase #1B	Phase #1B	15 Lots within 15 days of initial closing
Homes**	192 40' lots	40' – \$54,000	
			Additional 12 Lots at or before 120 days
			after Initial Closing
			421-1
			12 Lots per quarter

The contracted lot prices for the Phase 1A and 1B lots are below that of current market lot sales data as both builders provided a large amount of earnest money to facilitate the closing of land, with consideration given to the subject's expected substantial completion date of July 1, 2023.



Purpose of the Appraisal

The purpose of the appraisal is to develop the following opinions of value as of the effective date of July 1, 2023:

- Prospective Market Value at Completion Parcel 13 (Phase 1A 421 Developed Lots)
- Prospective Market Value at Completion Parcel 13 (Phase 2 399 Paper Lots)
- Prospective Market Value at Completion Parcel 13 (Phase 3 396 Paper Lots)
- Prospective Market Value at Completion Parcel 14, Pod 10 (Phase 1B 192 Developed Lots)

The date of the report is September 27, 2021. The appraisal is valid only as of the stated effective date or dates.

Definition of Market Value

Market value is defined as:

"The most probable price which a property should bring in a competitive and open market under all conditions requisite to a fair sale, the buyer and seller each acting prudently and knowledgeably, and assuming the price is not affected by undue stimulus. Implicit in this definition is the consummation of a sale as of a specified date and the passing of title from seller to buyer under conditions whereby:

- Buyer and seller are typically motivated;
- Both parties are well informed or well advised, and acting in what they consider their own best interests;
- A reasonable time is allowed for exposure in the open market;
- Payment is made in terms of cash in U.S. dollars or in terms of financial arrangements comparable thereto; and
- The price represents the normal consideration for the property sold unaffected by special or creative financing or sales concessions granted by anyone associated with the sale."

(Source: Code of Federal Regulations, Title 12, Chapter I, Part 34.42[g]; also, Interagency Appraisal and Evaluation Guidelines, Federal Register, 75 FR 77449, December 10, 2010, page 77472)

Definition of As Is Market Value

As is market value is defined as, "The estimate of the market value of real property in its current physical condition, use, and zoning as of the appraisal date."

(Source: Appraisal Institute, The Dictionary of Real Estate Appraisal, 6th ed. (Chicago: Appraisal Institute, 2015); also, Interagency Appraisal and Evaluation Guidelines, Federal Register, 75 FR 77449, December 10, 2010, page 77471)



Definition of Property Rights Appraised

Fee simple estate is defined as, "Absolute ownership unencumbered by any other interest or estate, subject only to the limitations imposed by the governmental powers of taxation, eminent domain, police power, and escheat."

Source: Appraisal Institute, *The Dictionary of Real Estate Appraisal*, 6th ed. (Chicago: Appraisal Institute, 2015)

Intended Use and User

The intended use of the appraisal is to estimate underwriting of a proposed Public Improvement bond transaction. The client and intended users are North Parkway Municipal Management District No. 1 and FMSbonds, Inc. The appraisal is not intended for any other use or user. No party or parties other than North Parkway Municipal Management District No. 1 and FMSbonds, Inc. may use or rely on the information, opinions, and conclusions contained in this report.

Applicable Requirements

This appraisal is intended to conform to the requirements of the following:

- Uniform Standards of Professional Appraisal Practice (USPAP)
- Code of Professional Ethics and Standards of Professional Appraisal Practice of the Appraisal Institute
- Applicable state appraisal regulations

Report Format

This report is prepared under the Appraisal Report option of Standards Rule 2-2(a) of USPAP. As USPAP gives appraisers the flexibility to vary the level of information in an Appraisal Report depending on the intended use and intended users of the appraisal, we adhere to the Integra Realty Resources internal standards for an Appraisal Report – Comprehensive Format. This format contains the greatest depth and detail of IRR's available report types.

Prior Services

USPAP requires appraisers to disclose to the client any other services they have provided in connection with the subject property in the prior three years, including valuation, consulting, property management, brokerage, or any other services. We have prepared multiple appraisals of the subject property for the current client within the three-year period immediately preceding acceptance of this assignment.



Appraiser Competency

No steps were necessary to meet the competency provisions established under USPAP. The assignment participants have appraised several properties similar to the subject in physical, locational, and economic characteristics, and are familiar with market conditions and trends; therefore, appraiser competency provisions are satisfied for this assignment. Appraiser qualifications and state credentials are included in the addenda of this report.



Scope of Work 9

Scope of Work

The appraisal development and reporting processes require gathering and analyzing information about the assignment elements necessary to properly identify the appraisal problem. The scope of work decision includes the research and analyses necessary to develop credible assignment results, given the intended use of the appraisal. Sufficient information includes disclosure of research and analyses performed and might also include disclosure of research and analyses not performed.

Research and Analysis

The type and extent of the research and analysis conducted are detailed in individual sections of the report. The steps taken to verify comparable data are disclosed in the addenda of this report. Although effort has been made to confirm the arms-length nature of each sale with a party to the transaction, it is sometimes necessary to rely on secondary verification from sources deemed reliable.

Subject Property Data Sources

The legal and physical features of the subject property, including size of the site, flood plain data, seismic zone designation, property zoning, existing easements and encumbrances, access and exposure, and condition of the improvements (as applicable) were confirmed and analyzed.

The financial data of the subject, including statistics reports, historical absorption figures, and tax and assessment records was analyzed. This information, as well as trends established by confirmed market indicators, is used to forecast future performance of the subject property.

Inspection

Ernest Gatewood conducted an on-site inspection of the property on September 21, 2021. Jimmy Jackson, MAI,, Shelley Sivakumar and Garrett Cook did not conduct an inspection.



Scope of Work 10

Valuation Methodology

Three approaches to value are typically considered when developing a market value opinion for real property. These are the cost approach, the sales comparison approach, and the income capitalization approach. Use of the approaches in this assignment is summarized as follows:

Approaches to Value		
Approach	Applicability to Subject	Use in Assignment
Cost Approach	Applicable	Not Utilized
Sales Comparison Approach	Applicable	Utilized
Income Capitalization Approach	Not Applicable	Not Utilized
Subdivision Development Approach	Applicable	Utilized

The Sales Comparison Approach involves research, verification, and comparison of sales of other vacant lots. The sales are then adjusted for value-related differences. Because Texas is not a full disclosure state, sales prices must be obtained from grantors, grantees, brokers, lenders, other persons involved in the transaction, or other appraisers when the information is believed to be reliable. In many cases, the sources of the information wish to remain anonymous and are not included; however, the sale data is used only if the data is believed to be accurate, and the sources of the information are kept on file.

The Cost Approach involves research, verification, and comparison of sales of other vacant land with the subject land. The sales are then adjusted for value-related differences. Because Texas is not a full disclosure state, sales prices must be obtained from grantors, grantees, brokers, lenders, other persons involved in the transaction, or other appraisers when the information is believed to be reliable. In many cases, the sources of the information wish to remain anonymous and are not included; however, the sale data is used only if the data is believed to be accurate, and the sources of the information are kept on file. Cost figures were obtained from the developer and compared to cost figures on competing developments. The cost figures are based on actual costs provided by the developer. Developer's profit is based on profit expectations reported by developers as well as actual profit on similar developments.

In the Income Capitalization Approach, the retail value of the lots has been estimated. The individual lot values are based on lot sales in competing developments. The absorption rates, expenses, and discount rates are also based on competing developments. The indicated value by the Income Capitalization Approach is based on the sellout of the lots with deductions for holding costs and discounted to a net present value.

In the Subdivision Development Approach, the retail value of the lots has been estimated. The individual lot values are based on lot sales in competing developments. The absorption rates, expenses, and discount rates are also based on competing developments. The indicated value by the Income Capitalization Approach is based on the sellout of the lots with deductions for holding costs and discounted to a net present value.



Economic Analysis

Collin County Area Analysis

Collin County is located in Texas approximately 841 square miles in size and has a population density of 1,275 persons per square mile.

Population

Collin County has an estimated 2021 population of 1,072,295, which represents an average annual 2.9% increase over the 2010 census of 782,341. Collin County added an average of 26,359 residents per year over the 2010-2021 period, and its annual growth rate exceeded the Dallas MSA rate of 1.8%.

Looking forward, Collin County's population is projected to increase at a 1.7% annual rate from 2021-2026, equivalent to the addition of an average of 19,082 residents per year. Collin County's growth rate is expected to exceed that of the Dallas MSA, which is projected to be 1.5%.

	Population			Compound Ann. % Chng	
	2010 Census	2021 Estimate	2026 Projection	2010 - 2021	2021 - 2026
Collin County, TX	782,341	1,072,295	1,167,704	2.9%	1.7%
Dallas-Fort Worth-Arlington, TX Metro	6,366,542	7,735,087	8,313,926	1.8%	1.5%
Texas	25,145,561	29,570,729	31,576,003	1.5%	1.3%
USA	308,745,538	330,946,040	340,574,349	0.6%	0.6%

Employment

Total employment in Collin County was estimated at 422,961 jobs as of September 2020. Between year-end 2010 and 2020, employment rose by 129,525 jobs, equivalent to a 44.1% increase over the entire period. These figures reflect a net gain of 150,282 jobs through 2019, followed by losses in 2020 with the onset of the COVID-19 pandemic. Collin County's rate of employment growth over the last decade surpassed that of the Dallas MSA, which experienced an increase in employment of 20.8% or 598,747 jobs over this period.

A comparison of unemployment rates is another way of gauging an area's economic health. Over the past decade, the Collin County unemployment rate has been consistently lower than that of the Dallas MSA, with an average unemployment rate of 4.9% in comparison to a 5.3% rate for the Dallas MSA. A lower unemployment rate is a positive indicator.



Recent data shows that the Collin County unemployment rate is 4.6% in comparison to a 5.3% rate for the Dallas MSA, a positive sign that is consistent with the fact that Collin County has outperformed the Dallas MSA in the rate of job growth over the past two years.

Employment Trends						
	Total Employment (Year End)			Unemployment Rate (Ann. Avg.)		
		%		%		
Year	Collin County	Change	Dallas MSA	Change	Collin County	Dallas MSA
2010	293,436		2,876,418		7.2%	8.1%
2011	302,325	3.0%	2,943,465	2.3%	6.8%	7.6%
2012	320,125	5.9%	3,044,114	3.4%	5.9%	6.6%
2013	336,727	5.2%	3,127,712	2.7%	5.5%	6.1%
2014	355,381	5.5%	3,254,583	4.1%	4.5%	5.0%
2015	375,692	5.7%	3,360,668	3.3%	3.6%	4.1%
2016	389,832	3.8%	3,441,839	2.4%	3.5%	3.9%
2017	409,754	5.1%	3,526,930	2.5%	3.5%	3.7%
2018	425,738	3.9%	3,606,436	2.3%	3.3%	3.5%
2019	443,718	4.2%	3,719,023	3.1%	3.1%	3.3%
2020*	422,961	-4.7%	3,475,165	-6.6%	6.4%	7.1%
Overall Change 2010-2020	129,525	44.1%	598,747	20.8%		
Avg Unemp. Rate 2010-2020					4.9%	5.3%
Unemployment Rate - May 20	021				4.6%	5.3%

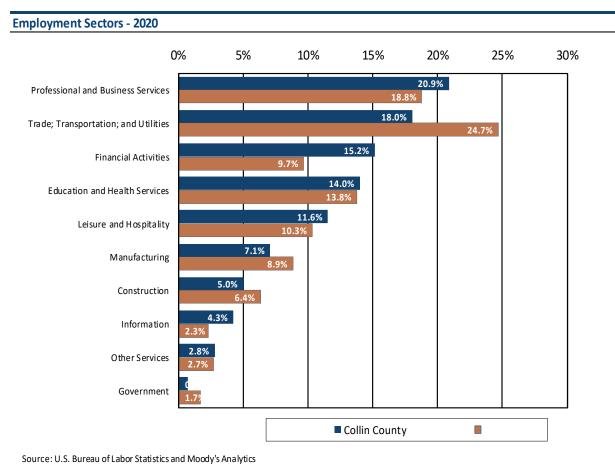
^{*}Total employment data is as of September 2020; unemployment rate data reflects the average of 12 months of 2020.

Source: U.S. Bureau of Labor Statistics and Moody's Analytics. Employment figures are from the Quarterly Census of Employment and Wages (QCEW). Unemployment rates are from the Current Population Survey (CPS). The figures are not seasonally adjusted.



Employment Sectors

The composition of the Collin County job market is depicted in the following chart, along with that of the Dallas MSA. Total employment for both areas is broken down by major employment sector, and the sectors are ranked from largest to smallest based on the percentage of Collin County jobs in each category.



. .



Collin County has greater concentrations than the Dallas MSA in the following employment sectors:

- 1. Professional and Business Services, representing 20.9% of Collin County payroll employment compared to 18.8% for the Dallas MSA as a whole. This sector includes legal, accounting, and engineering firms, as well as management of holding companies.
- 2. Financial Activities, representing 15.2% of Collin County payroll employment compared to 9.7% for the Dallas MSA as a whole. Banking, insurance, and investment firms are included in this sector, as are real estate owners, managers, and brokers.
- 3. Education and Health Services, representing 14.0% of Collin County payroll employment compared to 13.8% for the Dallas MSA as a whole. This sector includes employment in public and private schools, colleges, hospitals, and social service agencies.
- 4. Leisure and Hospitality, representing 11.6% of Collin County payroll employment compared to 10.3% for the Dallas MSA as a whole. This sector includes employment in hotels, restaurants, recreation facilities, and arts and cultural institutions.

Collin County is underrepresented in the following sectors:

- 1. Trade; Transportation; and Utilities, representing 18.0% of Collin County payroll employment compared to 24.7% for the Dallas MSA as a whole. This sector includes jobs in retail trade, wholesale trade, trucking, warehousing, and electric, gas, and water utilities.
- 2. Manufacturing, representing 7.1% of Collin County payroll employment compared to 8.9% for the Dallas MSA as a whole. This sector includes all establishments engaged in the manufacturing of durable and nondurable goods.
- 3. Construction, representing 5.0% of Collin County payroll employment compared to 6.4% for the Dallas MSA as a whole. This sector includes construction of buildings, roads, and utility systems.
- 4. Government, representing 0.7% of Collin County payroll employment compared to 1.7% for the Dallas MSA as a whole. This sector includes employment in local, state, and federal government agencies.



Major Employers

Major employers in Collin County are shown in the following table.

	Name Number of Employees		
1	Texas Instruments	9,100	
2	Bank of America Home Loans	8,000	
3	Plano Independent School District	6,500	
4	Frisco Independent School District	5,000	
5	Capital One Finance	4,500	
6	LifeCare	4,500	
7	HP Enterprise Services	4,500	
8	AT&T	4,300	
9	Nortel	4,300	
10	Toyota Motor Corp.	4,000	

Major Employers

Major employers in the DFW metro area are shown in the following table.

	Name	Number of Employees		
1	AMR Corporation	24,700		
2	Bank of America Corporation	20,000		
3	Texas Health Resources Inc.	19,230		
4	Dallas ISD	18,314		
5	Baylor Health Care System	17,097		
6	AT&T	15,800		
7	Lockheed Martin Aeronautics	14,126		
3	JP Morgan Chase & Co.	13,500		
9	UT-Southwestern Medical Center	13,122		
10	City of Dallas	12,836		



Gross Domestic Product

Gross Domestic Product (GDP) is a measure of economic activity based on the total value of goods and services produced in a defined geographic area, and annual changes in Gross Domestic Product (GDP) are a gauge of economic growth.

Economic growth, as measured by annual changes in GDP, has been considerably higher in Collin County than the Dallas MSA overall during the past eight years. Collin County has grown at a 6.3% average annual rate while the Dallas MSA has grown at a 3.4% rate.

Collin County has a per capita GDP of \$61,083, which is 2% less than the Dallas MSA's GDP of \$62,370. This means that Collin County industries and employers are adding relatively less value to the economy than their counterparts in the Dallas MSA.

Gross Domestic Product					
	(\$,000s)		(\$,000s)		
Year	Collin County	% Change	Dallas MSA	% Change	
2012	41,141,177		374,743,312		
2013	43,460,636	5.6%	385,095,956	2.8%	
2014	46,438,378	6.9%	400,172,423	3.9%	
2015	50,520,752	8.8%	419,840,896	4.9%	
2016	54,334,515	7.5%	432,613,158	3.0%	
2017	58,832,224	8.3%	448,957,236	3.8%	
2018	61,794,796	5.0%	464,389,967	3.4%	
2019	63,204,633	2.3%	472,334,266	1.7%	
Compound % Chg (2012-2019)		6.3%		3.4%	
GDP Per Capita 2019	\$61,083		\$62,370		

Source: U.S. Bureau of Economic Analysis and Moody's Analytics; data released December 2020. The release of state and local GDP data has a longer lag time than national data. The data represents inflation-adjusted ""real"" GDP stated in 2012 dollars.

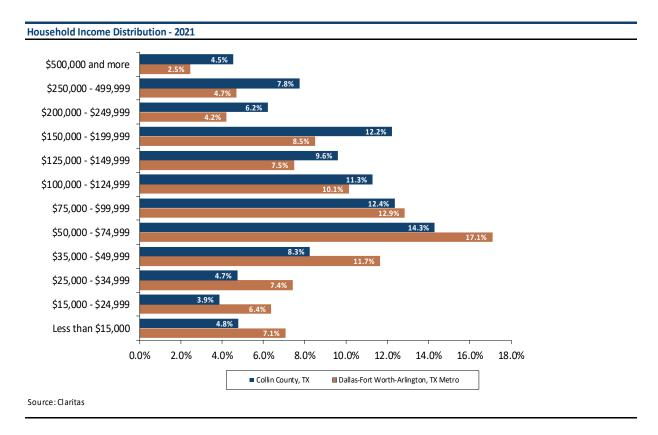
Household Income

Collin County is more affluent than the Dallas MSA. Median household income for Collin County is \$103,507, which is 36.9% greater than the corresponding figure for the Dallas MSA.

Median Household Income - 2021		
	Median	
Collin County, TX	\$103,507	
Dallas-Fort Worth-Arlington, TX Metro	\$75,635	
Comparison of Collin County, TX to Dallas-Fort Worth-Arlington,	+ 36.9%	
Source: Claritas		



The following chart shows the distribution of households across twelve income levels. Collin County has a greater concentration of households in the higher income levels than the Dallas MSA. Specifically, 64% of Collin County households are at the \$75,000 or greater levels in household income as compared to 50% of Dallas MSA households. A lesser concentration of households is apparent in the lower income levels, as 13% of Collin County households are below the \$35,000 level in household income versus 21% of Dallas MSA households.

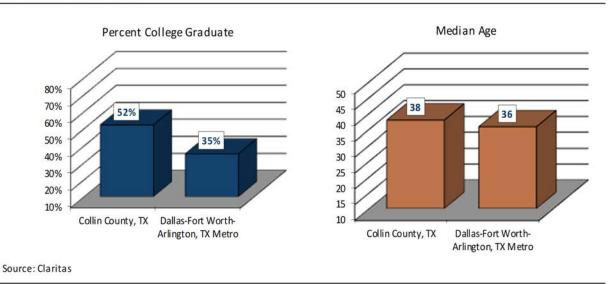




Education and Age

Residents of Collin County have a higher level of educational attainment than those of the Dallas MSA. An estimated 52% of Collin County residents are college graduates with four-year degrees, versus 35% of Dallas MSA residents. People in Collin County are older than their Dallas MSA counterparts. The median age for Collin County is 38 years, while the median age for the Dallas MSA is 36 years.

Education & Age - 2021

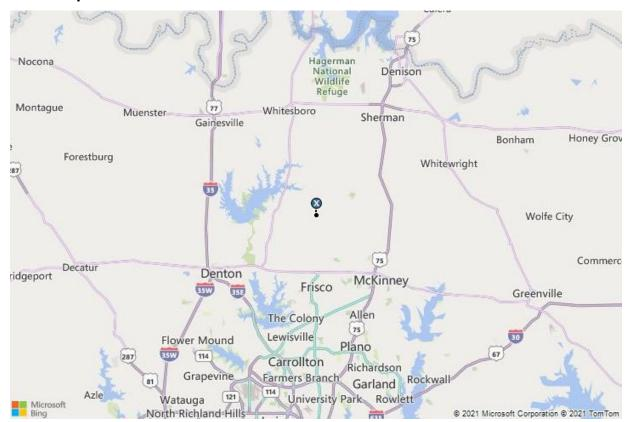


Conclusion

The Collin County economy will benefit from a growing population base and higher income and education levels. Collin County experienced growth in the number of jobs and has maintained a consistently lower unemployment rate than the Dallas MSA over the past decade. It is anticipated that the Collin County economy will improve, and employment will grow, strengthening the demand for real estate.



Area Map





Surrounding Area Analysis

Boundaries

The subject is located in the northwest area of Celina, Texas. This area is generally delineated as follows:

Boundaries & Delineation					
Boundaries					
Market Area	Dallas-Fort Worth, TX				
Submarket	Celina				
Area Type	Suburban				
Delineation					
North	Collin County Boundary Line				
South	IH-380				
East	SH-289				
West	US-377				

A map identifying the location of the property follows this section.

Access and Linkages

Access & Linkages	
Vehicular Access	
Major Highways	US-289 (Preston Road), FM-1385, and the Dallas North Tollway
Primary Corridors	FM-455
Vehicular Access Rating	Average
Airport(s)	DFW International Airport
Distance	38 miles
Driving Time	60 minutes
Primary Transportation Mode	Automobile



Demographics

A demographic profile of the surrounding area, including population, households, and income data, is presented in the following table.

Surrounding Area Demographics					
					Dallas-Fort
					Worth-Arlington,
2021 Estimates	3-Mile Radius	5-Mile Radius	10-Mile Radius	Collin County, TX	TX Metro
Population 2010	2,554	5,039	33,185	782,341	6,366,542
Population 2021	3,698	8,051	62,447	1,072,295	7,735,087
Population 2026	4,080	8,853	68,611	1,167,704	8,313,926
Compound % Change 2010-2021	3.4%	4.4%	5.9%	2.9%	1.8%
Compound % Change 2021-2026	2.0%	1.9%	1.9%	1.7%	1.5%
Households 2010	832	1,570	10,783	283,759	2,296,410
Households 2021	1,242	2,552	20,225	383,211	2,764,947
Households 2026	1,377	2,815	22,217	416,109	2,966,316
Compound % Change 2010-2021	3.7%	4.5%	5.9%	2.8%	1.7%
Compound % Change 2021-2026	2.1%	2.0%	1.9%	1.7%	1.4%
Median Household Income 2021	\$116,824	\$123,136	\$124,691	\$103,507	\$75,635
Average Household Size	3.0	3.1	3.0	2.8	2.8
College Graduate %	43%	43%	46%	52%	35%
Median Age	36	38	36	38	36
Owner Occupied %	70%	78%	81%	68%	62%
Renter Occupied %	30%	22%	19%	32%	38%
Median Owner Occupied Housing Value	\$462,608	\$465,502	\$442,421	\$377,141	\$260,197
Median Year Structure Built	2006	2006	2011	2000	1991
Average Travel Time to Work in Minutes	34	36	37	32	31
Source: Claritas					

As shown above, the current population within a 5-mile radius of the subject is 8,051, and the average household size is 3.1. Population in the area has grown since the 2010 census, and this trend is projected to continue over the next five years. Compared to Collin County overall, the population within a 5-mile radius is projected to grow at a faster rate.

Median household income is \$123,136, which is higher than the household income for Collin County. Residents within a 5-mile radius have a considerably lower level of educational attainment than those of Collin County, while median owner-occupied home values are considerably higher.



Land Use

In the immediate vicinity of the subject, predominant land uses are single-family residential. Other land use characteristics are summarized as follows:

Immediate Surroundings

North	Vacant Land
South	Vacant Land
East	Vacant Land
West	Vacant Land





Development Activity and Trends

During the last five years, development has been predominantly of single-family residential uses with supportive commercial uses. Following are developments/projects in the immediate and surrounding neighborhood areas including Prosper, Texas. The pace of development has generally accelerated over this time.

<u>Celina, Texas</u> – the Celina City Council recently approved the new "Downtown Master Plan" for the future improvements, amenities, and development of the downtown area. The plans encompass rezoning and expanding historic preservation efforts.

<u>Prosper Independent School District</u> is a public-school district encompassing 57.75 square miles with a student enrollment of approximately 12,000 students. The district is comprised of 12 elementary schools, four middle schools, and two high schools. The district is known for their academic excellence as well as several state championships.

Mustang Lakes — is a \$1.1 billion master-planned development which will eventually be built with 1,729 homes. A total of 898 lots have been developed to date. The development is located on FM-1461 at FM-2478. The 682-acre community sits within Celina's city limits (although in Prosper ISD) with homes ranging from \$300,000 to more than \$1.2 million. Homebuilders include K. Hovnanian Homes, Highland Homes, Shaddock Homes, Drees Homes, Britton Homes, Coventry Homes, Dave R. Williams Homes, and Sharif & Munir Custom Homes. Community amenities include waterfalls, fitness center, spa, lazy river, four tennis courts and ten miles of walking trails. Mustang Lakes also includes eight lakes. Mustang Lakes also has upwards of 35 acres zoned for a neighborhood services center, which could build about 200,000 square feet of retail space.

<u>Lilyana</u> – is a 400-acre master-planned subdivision being developed by Hillwood Communities located at the northeast corner of FM-1461 (Frontier Parkway) and Coit Road in Celina (Prosper ISD). A total of 1,307 lots are eventually planned with 574 lots developed to date. The total investment in the development will be about \$400 million. Home prices are ranging from \$330,000 to \$585,000. Homebuilders include Highland Homes, David Weekley Homes, American Legend Homes, M/I Homes, Perry Homes, and Village Builders. The master-planned community includes resort-style amenities, multiple community parks, 63 acres of greenspace, and miles of trails.

<u>Bluewood</u> – is a 244-acre master-planned subdivision being developed by Hillwood Communities located at the northwest corner of Ownsby Parkway and Coit Road in Celina, Texas. The development is located in the Celina ISD. A total of 833 lots are eventually planned with 723 lots developed to date. Home prices are ranging from \$313,000 to \$456,000. Homebuilders include D.R. Horton Homes, First Texas Homes, M/I Homes, and Meritage Homes. Amenities include community pools, pocket parks, hike/bike trails, and an on-site elementary school.

<u>Dynavest</u> is a 3,000+-acre proposed mixed-use development to be located on the extension of the Dallas North Tollway near FM-455 in Celina. The first phase is expected to be completed by 2023 with approximately 1,500 lots with seven homebuilders (D.R. Horton Homes, Ashton Woods Homes, M/I Homes, First Texas Homes, Beazer Homes, Mattamy Homes, and Lennar Homes.



<u>Collin College-Central Park</u> – A \$162 million, five-year growth plan that would build campuses in Wylie, Celina, and Farmersville. Collin College is planning a \$36 million, 120,000 square-foot facility near CR-88 and CR-86 in Celina to serve 1,500 students.

<u>The Homestead at Ownsby Farms</u> is a residential development located in Celina in Celina ISD. A total of 373 lots with two typical lot sizes (50' and 60') have been developed with home prices ranging from \$328,000 to \$512,000.

<u>Green Meadows</u> - Addison-based Tomlin Investments is developing a \$2-billion master-planned community on 1,408 acres with approximately 3,940 homes known as Green Meadows. A total of 397 lots have been developed to date. This development is located about 40 miles north of Dallas. The development offers a \$4.5 million amenity center, multiple resort-style pools, dog park, community garden, playgrounds, sand volleyball courts, grilling area, party center, and daycare center. Homes are ranging from \$273,000 to \$569,000 in the initial phases.

<u>Texas Health Recovery & Wellness Center</u> is a 65,000 square-foot health care campus in Prosper located on US-380, west of the Dallas North Tollway offering care for adolescents struggling with drug and alcohol addiction and other behavioral illnesses.

<u>Light Farms (aka Light Ranch)</u> is a 1,070-acre master-planned development in Celina and located in the Prosper ISD. The development has access from the future extension of the Dallas North Tollway. Amenities include a fitness center, four pools, tennis court complex, and a central lawn with gazebo for events. Homebuilders in the community include American Legend Homes, Britton Homes, MainVue Homes, Drees Homes, Highland Homes, Horizon Homes, Huntington Homes, K. Hovnanian Homes, and Shaddock Homes. Home prices are ranging from \$273,000 to \$575,000.

<u>Star Trail</u> – a 1,000-acre residential community being developed by Blue Star Land in Prosper. A total of 1,106 homes are eventually planned with 780 lots being completed to date. Home prices are ranging from \$400,000 to \$880,000. This development is located at the northwest corner of Prosper Trail and the Dallas North Tollway.

<u>Celina Family Healthcare</u> opened in 2012 and operated by Texas Health Physicians Group (a network of more than 650 primary and specialty care physicians) is a pediatric and adult primary care facility located at 1050 S. Preston Road in Celina Town Center.

<u>Collin County Area Regional Transit – CCART</u>: CCART is the rural and urban bus service for Collin County. CCART offers a curb-to-curb transit service within Collin County for the cities of Plano, Frisco, Allen, Wylie, Farmersville, Melissa, Prosper, Princeton, Celina, Anna, Blue Ridge, Josephine, Nevada, Fairview, Lucas, Murphy, and Lavon.

<u>The Gates of Prosper</u> - Blue Star Land, the development company owned by Dallas Cowboys owner Jerry Jones, partnered with Lincoln Property Company to build the first phase of the 800-acre Gates of Prosper at the northeast corner of Preston and US-380 for \$1 billion. About 300,000 square feet of retail space on 93 acres has been developed in the first phase and is anchored by Wal-Mart, Kohl's, Hobby Lobby, and Dick's Sporting Goods store. Other portions of the Gates of Prosper will contain office buildings, apartments, and more retail while restaurant tenants, and a home goods retailer have also signed up for the retail center.



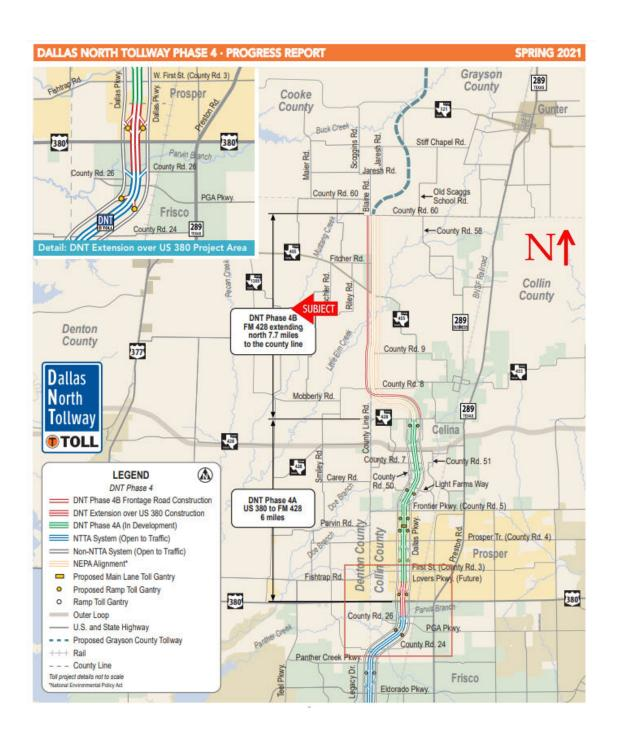
<u>Shops at Prosper Trail -</u> Located at the northeast corner of Prosper Trail and Preston Road, the center is anchored by the 123,000 square-foot Kroger Marketplace which was completed in 2016 on what was the former homesite of the Dallas Cowboy player, Deion Sanders. MQ Development Partners is building the 30-acre shopping center with the Kroger and 45,000 square feet of adjoining retail and restaurant space.

<u>Baylor Family Medicine at Prosper</u> is a 4,700-square-foot facility located within the 16,000-square-foot Eagle Crossing II mixed-use development located at 861 N. Coleman in Prosper. Dallas-based Lee Design Group, under a contract with Health Texas Providers Network, designed the medical space. Eagle Crossings II was constructed by Crossland Construction Company.

<u>Dallas North Tollway Northern Extension, Phase 4</u> when complete is expected to extend the "Tollway" northward from US-380 an additional 17.6 miles into Grayson County (to FM-121) providing a link from the Dallas Central Business District and cities located within Dallas, Collin, Denton, and Grayson counties. The NTTA Board approved the schematic design and environmental evaluation in June 2011 for the Phase 4A/4B/5A extension project.

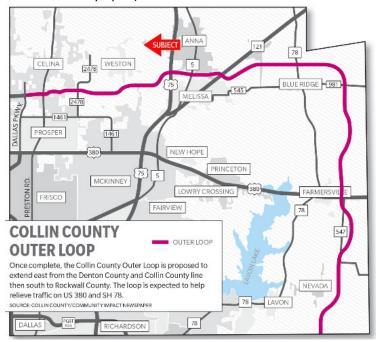
The extension will be a limited access toll road with six main lanes and four frontage road lanes. Collin County is currently working on the southbound service lanes on the Dallas North Tollway from US-380 to FM-428. This project will allow two lanes north and two lanes south on the service roads. Construction of the DNT extension over US-380 began in early 2020. Design of the frontage road between the Grayson County line and FM-428 continues as well as the environmental engineering work on the DNT 4A project. Following is the current progress "Spring 2021" map of the extension:







<u>Collin County Outer Loop</u> - In its current state, the Outer Loop runs 4.6 miles from US-75 in Anna to SH-121 just northeast of Melissa. This section was built at a cost of \$21 million. This section of road runs as a bi-directional two-lane road, which will eventually be the north frontage road. The Outer Loop is planned to run for approximately 50 miles from the future northern extension of the Dallas North Tollway in Celina to IH-30 near Royse City. The loop will be built in five segments (including Segment 1 which is already open).



Segment 1 is the section of road already opened, running from US-75 to SH-121. This section will eventually become the north frontage road as tolled main lanes are added.

<u>Segment 2</u> will run from FM-6, between Nevada and Josephine to the Rockwall County line near Royse City. This segment could possibly be extended further south past IH-30 through Rockwall, Kaufman, and Dallas counties as part of a much larger outer loop.

<u>Segment 3</u> will run past US-75 to the future north extension of the Dallas North Tollway in Celina. This section will run through extreme north McKinney, close to Weston and cross SH-289 (Preston Road) before ending at the Dallas North Tollway. This section could possibly be extended further west through Denton County as part of a larger outer loop.

Segment 4 will run from US-380 near Farmersville to FM-6 between Nevada and Josephine.

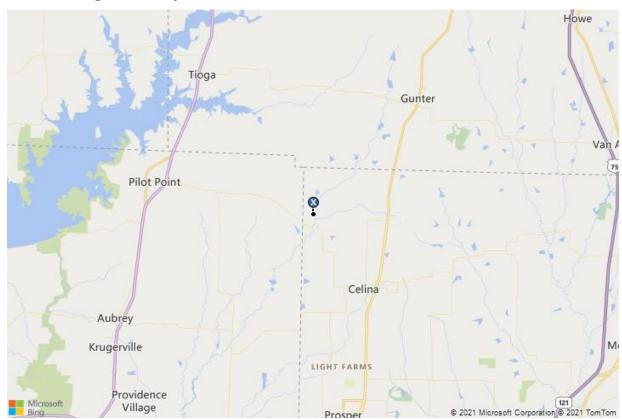
<u>Segment 5</u> will connect Segments 1 and 4, running through sparsely populated areas of the county.

Outlook and Conclusions

The area is in the growth stage of its life cycle. Given the history of the area and the growth trends, it is anticipated that property values will increase in the near future.



Surrounding Area Map





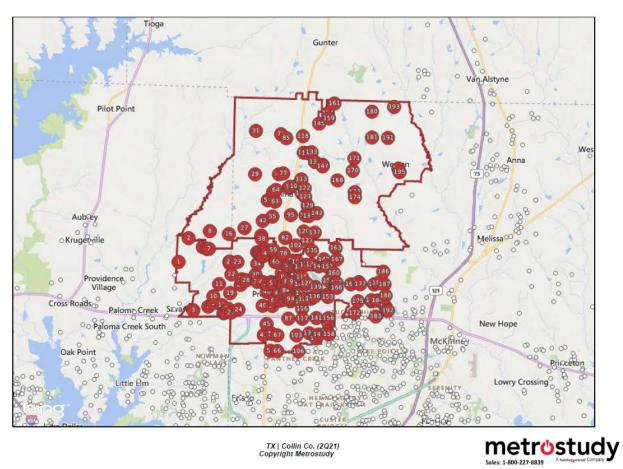
Residential Analysis

When analyzing the financially feasible and maximally productive use of the site, all of the uses that are both physically possible and legally permissible must be considered. For the subject, the primary potential use is considered to be single-family residential development. As mentioned, the subject is proposed with single-family lots. Thus, an important factor affecting development of the subject is the surrounding land usage. The neighborhood is predominantly vacant land that is being developed into single-family residential uses. The immediate area surrounding the subject is residential in nature.

During the past decade, the residential real estate market has seen many positive changes. With the steady increase in multifamily residential rental rates, coupled with the low interest rates and the large numbers pertaining to job growth, there has been a trend of individuals choosing to purchase homes rather than to rent apartments and multifamily housing. Furthermore, with the decline in the availability of vacant developable land, population growth has quickly expanded into the suburban areas of the Dallas/Fort Worth area. As such, the proposed absorption of single-family home lots in the subject's neighborhood will be analyzed using historical absorption data provided by Metrostudy, a locally recognized information provider, as well as information obtained from area market participants and developers. It is important to note that our absorption data is based on historical trends. Inasmuch as we are forecasting an economy for this area that is at least equal to recent trends, using these historical trends is felt to be quite justifiable. The subject development is physically located within the city of Celina in Collin County and is within the Celina Independent School District in close proximity to the Prosper ISD. Therefore, data obtained from Metrostudy as of Second Quarter 2021 for the combined area of "Celina ISD and Prosper ISD", as shown in the following map, will be analyzed with a summary of the details following.



Defined Submarket Map Area – Combined Celina ISD and Prosper ISD

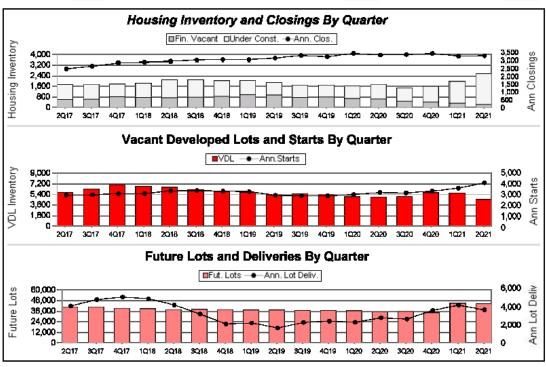


Following is a chart provided by Metrostudy summarizing the historical home/lot absorption from the past several years for the combined Celina ISD and Prosper ISD submarket area.



Historical Housing Chart – Combined Celina ISD and Prosper ISD

	Historical Housing Activity Summary Current Selections												
Qtr	Qtr Clos	Ann Clos	Model	FinVac	UC	Total Inv	Total Supply	Qtr Starts	Ann Starts	VDL	VDL Supply	Fut Lots	Ann Lot Deliv
2Q17	741	2,507	105	617	1,126	1,848	8.8	808	2,969	5,708	23.1	40,884	4,137
3Q17	748	2,675	119	629	1,129	1,877	8.4	777	2,994	6,330	25.4	40,819	4,836
4Q17	797	2,879	134	811	960	1,905	7.9	825	3,107	7,033	27.2	39,145	5,119
1Q18	627	2,913	140	751	1,089	1,980	8.2	702	3,112	6,778	26.1	38,773	4,941
2Q18	795	2,967	140	735	1,362	2,237	9.0	1,052	3,356	6,606	23.6	37,904	4,254
3Q18	823	3,042	142	773	1,313	2,228	8.8	814	3,393	6,168	21.8	38,204	3,231
4Q18	821	3,066	147	844	1,192	2,183	8.5	776	3,344	5,830	20.9	37,859	2,141
1Q19	629	3,068	152	970	1,084	2,206	8.6	652	3,294	5,734	20.9	37,222	2,250
2Q19	885	3,158	147	952	935	2,034	7.7	713	2,955	5,345	21.7	37,403	1,694
3Q19	987	3,322	143	751	940	1,834	6.6	787	2,928	5,541	22.7	36,712	2,301
4Q19	741	3,242	141	788	917	1,846	6.8	753	2,905	5,373	22.2	36,594	2,448
1Q20	843	3,456	140	692	947	1,779	6.2	776	3,029	5,018	19.9	36,424	2,313
2Q20	777	3,348	135	648	1,113	1,896	6.8	894	3,210	4,966	18.6	35,348	2,831
3Q20	1,023	3,384	130	474	1,013	1,617	5.7	744	3,167	5,059	19.2	35,820	2,685
4Q20	806	3,449	127	422	1,187	1,736	6.0	925	3,339	5,680	20.4	34,202	3,646
1Q21	681	3,287	118	324	1,661	2,103	7.7	1,048	3,611	5,640	18.7	44,890	4,233
2Q21	800	3,310	124	225	2,343	2,692	9.8	1,389	4,106	4,548	13.3	44,505	3,688



Dallas/Ft. Worth Residential Survey (2Q21) Copyright Metrostudy





Defined Submarket Area

As shown in the chart on the previous page, the absorption of homes/lots within the submarket area has been stable since 2017. According to Metrostudy, the submarket area absorbed the following total homes/lots from 2017 thru Second Quarter 2021:

- 2017 3,107 homes/lots absorbed
- 2018 3,344 homes/lots absorbed
- 2019 2,905 homes/lots absorbed
- 2020 3,339 homes/lots absorbed
- 2021 Q2 2,437 homes/lots absorbed

Thus, since 2017 (4.5 years), the annual average of homes/lots absorbed was 3,363 homes/lots. However, utilizing the more recent 12-month absorption of homes/lots, from July 2020 thru June 2021, the annual average of homes/lots absorbed significantly increases to 4,106 homes/lots in the combined submarket.

According to Metrostudy, the existing supply of available housing is currently substantially below ideal levels in the submarket. The number of vacant developed lots in the submarket has decreased from a high of 7,033 vacant lots in Fourth Quarter 2017 to 4,548 vacant lots in Second Quarter 2021 as developers try to meet demand.

Based upon the Metrostudy absorption figures of the past 4.5 years, there is currently only a $16\pm$ -month (4,548 lots \div 3,363 lots = $1.4\pm$ -years) total supply of <u>existing</u> lots available in the submarket. This total supply is considered to be well below the optimum lot supply levels of 2.0 to 2.5 years per Metrostudy. Also, when utilizing the more current 12-month absorption of 4,106 home/lots, the total supply of existing lots available in the subject's defined submarket decreases further to only $13\pm$ -months (4,548 lots \div 4,106 lots/year = $1.1\pm$ -years), which is substantially below the low end of optimum lot supply levels in the submarket.

Thus, the total lot supply within the subject's submarket is estimated to be between $1.1\pm$ to $1.4\pm$ years (13 \pm to 16 \pm months). Currently, this total lot supply is considered to be well below the optimum supply levels. Also, taking into consideration that new developments require a typical nine to 12-month construction period, with increasing demand and dwindling lot supply, it appears that additional lot product in the submarket is feasible at the current time.

We will now narrow our residential analysis to the absorption history of specific competing subdivisions in the subject's market area with similar lot features and amenities relative to the subject to determine the projected absorption and feasibility of the subject's proposed lots as follows.



Subject Neighborhood

The similarities considered to be most important are lot size, home price range, and amenity features. The tables that follow detail the <u>active</u> subdivisions that are considered to compete with the subject's lots.

Our analysis will be presented beginning with the 40' frontage lots followed by an individual analysis of the 50' frontage lots and 60' frontage lots. All data is per Metrostudy as of Second Quarter 2021 and information supplied by developers.

Competitive Supply – 40' Frontage Lots

Competitive Supply	40' Fronta	ge Lots					
	School	Home Prices	Available				
Subdivisions	District	(000's)	Lots	Typical Lot Dimensions	Typical Lot SF		
Greenway	Celina	\$335-\$382	42	40' x 110'	4,400		
Celina, Texas							
Light Farms/Brehnam	Prosper	\$303-\$412	13	40' x 110'	4,400		
Celina, Texas							
The Columns	Celina	\$324-\$392	19	40' x 105'	4,200		
Celina, Texas							
Light Farms/Sweetwater	Prosper	\$415-\$509	5	45' x 115'	5,175		
Celina, Texas							
Total			79				
Subject: Dynavest	Celina			40' x 115'	4,600		
Source: Metrostudy as of Second Qua	Source: Metrostudy as of Second Quarter 2021						

The competitive supply presented above recognizes residential developments which are located in the subject's immediate and surrounding vicinity. The lot sizes, home prices, and amenities in the subdivisions shown are generally similar relative to the subject's 40' frontage lots. Thus, the competing residential developments are considered to be the immediate competition for the subject's proposed lots and are believed to accurately reflect the potential absorption levels for the subject's lots at this time.

Having addressed the immediate competition, we will estimate the approximate absorption time frame for the subject by analyzing absorption trends of the previously shown developments.



Absorption Analysis – 40' Frontage Lots

The following table outlines the monthly absorption of the residential developments listed in the competitive supply. It should be noted that all data is as of Second Quarter 2021.

Monthly Absorption Performance	40' Frontag	ge Lots			
	Available	Building			
Subdivisions	Lots	Starts	No. Months	Units/Month	Months Supply
Greenway	42	30	12	2.5	16.8
Light Farms/Brehnam	13	79	18	4.4	3.0
The Columns	19	224	12	18.7	1.0
Light Farms/Sweetwater	5	46	12	3.8	1.3
Totals/Averages	79	379		29.4	2.7
Average Units/Month				7.3	

Subject: Dynavest

Source: Metrostudy as of Second Quarter 2021

Based upon the number of available lots and average absorption per month, the 79 lots remaining within these residential developments indicates only a 2.7±-month supply. This appears to be representative of a severe under-supply of lots within the subject's projected price/lot size range.

Overall, the competing residential developments indicate an absorption range of 2.5 units to 18.7 units per month, with an overall average of 7.3 units per month. To summarize, it is important to note the following facts:

- All four of the residential developments presented are projected to be sold out within 16.8± months. Thus, it is reasonable that the subject, upon completion, may capture a portion of the demand that these projects currently enjoy.
- The subject's competitive supply is significantly under-supplied with only a 2.7± month-supply of developed lots.
- At the effective date of this appraisal, all of the subject's lots are under contract to three homebuilders (D.R. Horton Homes, M/I Homes, and Dream Finders Homes). The lot contracts are summarized as follows:



Homebuilder	<u>Total Lots</u>	Price Per Lot*	<u>Takedown dates and Lots per</u> <u>Takedown</u>
D.R. Horton	Approximately half of the lots in Phases #1A, #2, and 3	Phase #1A 40' - \$54,000 50' - \$67,500 60' - \$81,000 Phase #2 40' - \$58,000 50' - \$77,500 Phase #3 40' - \$62,000 50' - \$77,500	Minimum 25 Lots at initial closing Minimum 25 Lots at or before 120 days after Initial Closing Minimum 25 Lots per quarter
M/I Homes	Approximately half of the lots in Phases #1A, #2, and #3	60' - \$93,000 Phase #1A 40' - \$54,000 50' - \$67,500 60' - \$81,000 Phase #2 40' - \$58,000 50' - \$72,500 60' - \$87,000 Phase #3 40' - \$62,000 50' - \$77,500 60' - \$93,000	Minimum 25 Lots at initial closing Minimum 25 Lots at or before 120 days after Initial Closing Minimum 25 Lots per quarter
Dream Finders Homes**	Phase #1B 192 40' lots	<u>Phase #1B</u> 40' – \$54,000	15 Lots within 15 days of initial closing Additional 12 Lots at or before 120 days after Initial Closing 12 Lots per quarter

• The overall total lot supply in the combined "Celina ISD and Prosper ISD" submarkets is estimated to be 1.5± to 1.7± years (18± months – 21± months) which is below equilibrium lot supply levels of 2.0 – 2.5 years.

Absorption Projection – 40' Frontage Lots

Thus, the preceding data supports a projected absorption on a quarterly basis for the subject's lots with 40' frontages at 7.0 units per month (21.0 units per quarterly period) which is supported by the overall average of the competitive supply (7.3 upm) and has considered the subject's lot contracts with volume homebuilders. As such, our absorption projection is considered reasonable based upon the lot supply and demand levels within the subject's submarket area for 40' frontage lots.



Competitive Supply – 50' Frontage Lots

Competitive Supply	50' Fronta	ge Lots				
	School	Home Prices	Available			
Subdivisions	District	(000's)	Lots	Typical Lot Dimensions	Typical Lot SF	
Bluewood	Celina	\$298-\$409	70	50' x 115'	5,750	
Celina, Texas						
Cambridge Crossing	Celina	\$406-\$655	102	50' x 124'	6,200	
Celina, Texas						
<u>Chalk Hill</u>	Celina	\$283-\$390	68	50' x 100'/110'/120'	5,000 - 5,500 - 6,000	
Celina, Texas						
Glen Crossing	Celina	\$363-\$469	113	50' x 120'	6,000	
Celina, Texas						
Homestead at Ownsby Farms	Celina	\$358-\$582	141	50' x 120'	6,000	
Celina, Texas						
Sutton Fields	Prosper	\$251-\$405	38	50' x 115'	5,750	
Celina, Texas						
Total			532			
Subject: Dynavest	Celina	•	•	50' x 125'	6,250	
Source: Metrostudy as of Second Quarter 2021						

The competitive supply presented above recognizes residential developments which are located in the subject's immediate and surrounding vicinity. The lot sizes, home prices, and amenities in the subdivisions shown are generally similar relative to the subject's 50' frontage lots. Thus, the competing residential developments are considered to be the immediate competition for the subject's proposed lots and are believed to accurately reflect the potential absorption levels for the subject's lots at this time.

Having addressed the immediate competition, we will estimate the approximate absorption time frame for the subject by analyzing absorption trends of the previously shown developments.

Absorption Analysis – 50' Frontage Lots

The following table outlines the monthly absorption of the residential developments listed in the competitive supply. It should be noted that all data is as of Second Quarter 2021.

Monthly Absorption Performance	50' Fronta	ge Lots			
	Available	Building			
Subdivisions	Lots	Starts	No. Months	Units/Month	Months Supply
Bluewood	70	189	15	12.6	5.6
Cambridge Crossing	102	66	12	5.5	18.5
Chalk Hill	68	89	6	14.8	4.6
Glen Crossing	113	73	12	6.1	18.6
Homestead at Ownsby Farms	141	94	15	6.3	22.5
Sutton Fields	38	369	18	20.5	1.9
Totals/Averages	532	880	•	65.8	8.1
Average Units/Month				11.0	

Subject: Dynavest

Source: Metrostudy as of Second Quarter 2021

Based upon the number of available lots and average absorption per month, the 532 lots remaining within these residential developments indicates only an 8.1±-month supply (0.7± years). This appears to be representative of a significant under-supply of lots within the subject's projected price/lot size range.



Overall, the competing residential developments indicate an absorption range of 5.5 units to 20.5 units per month, with an overall average of 11.0 units per month. To summarize, it is important to note the following facts:

- Five of the six residential developments presented (except for Homestead at Ownsby) are projected to be sold out within 18.6± months. Thus, it is reasonable that the subject, upon completion, may capture a portion of the demand that these projects currently enjoy.
- The subject's competitive supply is significantly under-supplied with only an 8.1± month-supply of developed lots.
- At the effective date of this appraisal, all of the subject's 50' lots are under contract to two volume homebuilders (M/I Homes and D.R. Horton Homes). The lot contracts are summarized as follows:

<u>Homebuilder</u>	<u>Total Lots</u>	Price Per Lot*	<u>Takedown dates and Lots per</u> <u>Takedown</u>
D.R. Horton	Approximately half of the lots in Phases #1A, #2, and 3	Phase #1A 40' - \$54,000 50' - \$67,500 60' - \$81,000 Phase #2 40' - \$58,000 50' - \$72,500 60' - \$87,000 Phase #3 40' - \$62,000 50' - \$77,500	Minimum 25 Lots at initial closing Minimum 25 Lots at or before 120 days after Initial Closing Minimum 25 Lots per quarter
M/I Homes	Approximately half of the lots in Phases #1A, #2, and #3	60' - \$93,000 Phase #1A 40' - \$54,000 50' - \$67,500 60' - \$81,000 Phase #2 40' - \$58,000 50' - \$72,500 60' - \$87,000 Phase #3 40' - \$62,000 50' - \$77,500 60' - \$93,000	Minimum 25 Lots at initial closing Minimum 25 Lots at or before 120 days after Initial Closing Minimum 25 Lots per quarter
Dream Finders Homes**	Phase #1B 192 40' lots	<u>Phase #1B</u> 40' – \$54,000	15 Lots within 15 days of initial closing Additional 12 Lots at or before 120 days after Initial Closing 12 Lots per quarter

• The overall total lot supply in the combined "Celina ISD and Prosper ISD" submarkets is estimated to be 1.5± to 1.7± years (18± months – 21± months) which is below equilibrium lot supply levels of 2.0 – 2.5 years.



Absorption Projection – 50' Frontage Lots

Thus, the preceding data supports a projected absorption on a quarterly basis for the subject's lots with 50' frontages at 10.0 units per month (30.0 units per quarterly period) which is slightly below the overall average of the competitive supply (11.0 upm) and has considered the subject's lot contracts with two volume homebuilders. As such, our absorption projection is considered reasonable based upon the lot supply and demand levels within the subject's submarket area for 50' frontage lots.

Competitive Supply – 60' Frontage Lots

Competitive Supply	60' Fronta	ige Lots			
	School	Home Prices	Available		
Subdivisions	District	(000's)	Lots	Typical Lot Dimensions	Typical Lot SF
Bluewood	Celina	\$390-\$536	60	60' x 115'	6,900
Celina, Texas					
Creeks of Legacy	Prosper	\$390-\$530	21	60' x 125'	7,500
Celina, Texas					
<u>Lilyana</u>	Prosper	\$355-\$541	44	60' x 120'	7,200
Celina, Texas					
Windsong Ranch	Prosper	\$397-\$725	149	61'/66' x 130'	7,930 - 8,580
Prosper, Texas					
Sutton Fields	Prosper	\$331-\$516	156	60' x 115'	6,900
Celina, Texas					
Wellspring Estates	Prosper	\$570-\$793	25	60' x 125'	7,500
Celina, Texas					
Mustang Lakes	Prosper	\$448-\$785	21	60' x 125'	7,500
Celina, Texas					
Total			476		·
Subject: Dynavest	Celina	•		60' x 125'	7,500
Source: Metrostudy as of Second Q	uarter 2021				

The competitive supply presented above recognizes residential developments which are located in the subject's immediate and surrounding vicinity. The lot sizes, home prices, and amenities in the subdivisions shown are generally similar relative to the subject's 60' frontage lots. Thus, the competing residential developments are considered to be the immediate competition for the subject's proposed lots and are believed to accurately reflect the potential absorption levels for the subject's lots at this time.

Having addressed the immediate competition, we will estimate the approximate absorption time frame for the subject by analyzing absorption trends of the previously shown developments.



Absorption Analysis – 60' Frontage Lots

The following table outlines the monthly absorption of the residential developments listed in the competitive supply. It should be noted that all data is as of Second Quarter 2021.

Monthly Absorption Performance	60' Frontag	ge Lots			
	Available	Building			
Subdivisions	Lots	Starts	No. Months	Units/Month	Months Supply
Bluewood	60	26	6	4.3	13.8
Creeks of Legacy	21	87	18	4.8	4.3
Lilyana	44	55	6	9.2	4.8
Windsong Ranch	149	190	18	10.6	14.1
Sutton Fields	156	163	12	13.6	11.5
Wellspring Estates	25	48	9	5.3	4.7
Mustang Lakes	21	59	12	4.9	4.3
Totals/Averages	476	628		52.7	9.0
Average Units/Month				7.5	

Subject: Dynavest

Source: Metrostudy as of Second Quarter 2021

Based upon the number of available lots and average absorption per month, the 476 lots remaining within these residential developments indicates only a $9.0\pm$ -month supply ($0.8\pm$ years). This appears to be representative of a significant under-supply of lots within the subject's projected price/lot size range.

Overall, the competing residential developments indicate an absorption range of 4.3 units to 13.6 units per month, with an overall average of 7.5 units per month. To summarize, it is important to note the following facts:

- All seven of the residential developments presented are projected to be sold out within 14.1± months. Thus, it is reasonable that the subject, upon completion, may capture a portion of the demand that these projects currently enjoy.
- The subject's competitive supply is significantly under-supplied with only a 9.0± month-supply of developed lots.
- At the effective date of this appraisal, all of the subject's 60' lots are under contract to two volume homebuilders (M/I Homes and D.R. Horton Homes). The lot contracts are summarized as follows:



Homebuilder	<u>Total Lots</u>	Price Per Lot*	<u>Takedown dates and Lots per</u> <u>Takedown</u>
D.R. Horton	Approximately half of the lots in Phases #1A, #2, and 3	Phase #1A 40' - \$54,000 50' - \$67,500 60' - \$81,000	Minimum 25 Lots at initial closing Minimum 25 Lots at or before 120 days after Initial Closing
		Phase #2 40' - \$58,000 50' - \$72,500 60' - \$87,000	Minimum 25 Lots per quarter
		<u>Phase #3</u> 40' – \$62,000 50' – \$77,500 60' – \$93,000	
M/I Homes	Approximately half of the lots in Phases #1A, #2, and #3	Phase #1A 40' - \$54,000 50' - \$67,500 60' - \$81,000	Minimum 25 Lots at initial closing Minimum 25 Lots at or before 120 days after Initial Closing
		<u>Phase #2</u> 40' – \$58,000 50' – \$72,500 60' – \$87,000	Minimum 25 Lots per quarter
		<u>Phase #3</u> 40' – \$62,000 50' – \$77,500 60' – \$93,000	
Dream Finders Homes**	<u>Phase #1B</u> 192 40' lots	<u>Phase #1B</u> 40' – \$54,000	15 Lots within 15 days of initial closing Additional 12 Lots at or before 120 days after Initial Closing
			12 Lots per quarter

• The overall total lot supply in the combined "Celina ISD and Prosper ISD" submarkets is estimated to be 1.5± to 1.7± years (18± months – 21± months) which is below equilibrium lot supply levels of 2.0 – 2.5 years.

Absorption Projection – 60' Frontage Lots

Thus, the preceding data supports a projected absorption on a quarterly basis for the subject's lots with 60' frontages at 7.0 units per month (21.0 units per quarterly period) which is supported by the overall average of the competitive supply (7.5 upm) and has considered the subject's lot contracts with two volume homebuilders. As such, our absorption projection is considered reasonable based upon the lot supply and demand levels within the subject's submarket area for 60' frontage lots.



Overall Absorption Summary Projection

Our quarterly absorption projections are summarized as follows for the subject:

Phase 1A

Projected Quarterly Absorption Summary - Phase 1A								Total Aborp. Period		
Lot Type	Jul-23	Oct-23	Jan-24	Apr-24	Jul-24	Oct-24	Jan-25	Apr-25	Lots	(Months±)
40' Lots	21	21	21	21	21	9	0	0	114	16.3
50' Lots	30	30	30	30	30	30	30	3	213	21.3
60' Lots	21	21	21	21	10	0	0	0	94	13.4
Totals	72	72	72	72	61	39	30	3	421	

As shown, the overall absorption for the subject's 421 lots in Phase 1A is estimated to be 16.3± months (40' lots), 21.3 months (50' lots), and 13.4± months (60' lots).

Phase 1B

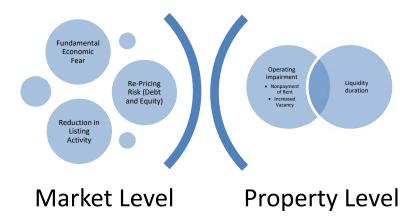
Projected Quarterly Absorption Summary - Phase 1B Total Aborp. Pe									Total Aborp. Period			
Lot Type	Jul-23	Oct-23	Jan-24	Apr-24	Jul-24	Oct-24	Jan-25	Apr-25	Oct-25	Jan-26	Lots	(Months±)
40' Lots	21	21	21	21	21	21	21	21	21	3	192	27.4

As shown, the overall absorption for the subject's 192 lots in Phase 1B is estimated to be 27.4± months (40' lots).



COVID-19 Impact on Current Valuations

Transaction indicators are the best measure of any impact on values due to COVID-19. At the beginning of the pandemic, many transactions were tabled, and market data was scarce. After an initial lull in activity, price discovery has occurred in many markets across different property types and transactions are getting done. Market instability remains a factor on various levels:



Based on discussions and interviews with a wide range of market participants including brokers, lenders, asset managers, owners, property managers and others, a variety of concerns, and opportunities, are apparent.

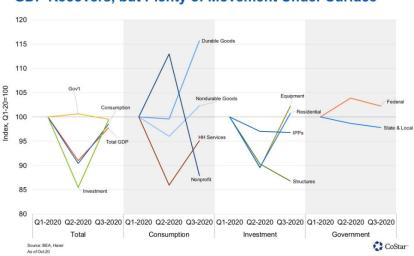
The Virus

The second wave began in 4Q20 across virtually the entire country. Infection rates are exploding with many states and local governments restricting movement and social gatherings. The stock market rose to new highs in 4Q20 on the news of multiple promising vaccine options expected to first become widely available to health care workers and then the general public by mid-2021. In the interim, volatility will remain with starts and stops in economic activity. A widely distributed vaccine is critical for employers to be able to safely bring workers back to the office, public schools to remain open with consistency and perceived safe use of public transportation in getting people to work.

Macro-Economic Impacts

Not surprisingly, 3Q20 GDP was up significantly but varies considerably by segment (Consumption, Investment, Government) as illustrated in the graph below. Consumption of goods are up while consumption of services remains off notably due in large part to households remaining in various levels of lockdown in many parts of the country. Warehouses and manufacturing are winners – hotels, retail, and restaurants remain weak.





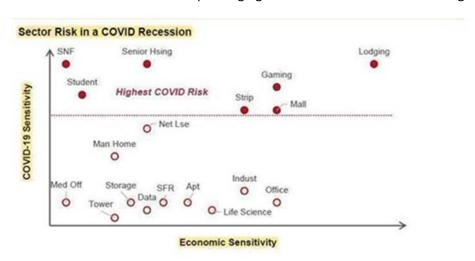
GDP Recovers, but Plenty of Movement Under Surface

The prospect for a significant stimulus package remains uncertain. State and local finances are troubling not to mention the outlook for employers and workers, particularly in the service sector, who remain on the downside of a K shaped recovery.

After initially ramping up cash reserves to cover bad loans, many larger lending institutions have begun reducing those set asides as the expectation of losses is on the decline. Many smaller to mid-size banks, which have typically been the primary capital source to local, service-oriented businesses, may not be so fortunate.

Impact by Property Type, Class & Location

Below is a graph prepared by Greenstreet Advisors plotting the sensitivity (and risk) associated with various property types with the negative impact on value being greater for those assets with greater sensitivity. Those assets relating to essential business operations (grocery, medical, distribution) have been less affected than for example lodging and malls where social distancing is more difficult.





Rates of Return and Valuation Methodology

Offsetting the increased risk due to uncertainty in the property markets is the Fed's monetary policy of holding rates down to enhance liquidity in the debt markets. While many financial institutions have lowered their loan to value ratios as a risk management tool, the cost of borrowing is at historic lows for assets with sustainable cash flow and solid sponsors. The result is downward pressure on rates of return where leverage is attainable but offset to some extent by a rise in equity return requirements. As transactions continue to occur, the overall impact on rates of return, and how they are responding differently by property type and location, is becoming apparent.

Some market participants believe the answer to market value lies in capitalization rates while others believe rates are not moving. Instead, the value impact is limited to cash flow loss plus profit until restabilization occurs. Once again, the answers vary by property type and location.

The following valuation tempers the various inputs given the wide range of data in the market. Care must be taken not to "double hit" the analysis by modeling lower net income via lower performance projections and at the same time raising the return requirements, particularly in light of a low interest rate environment.

Market Sentiment/Participant Interviews

In addition to transaction data, which is slowly materializing, we have interviewed market participants (developers, investors, lenders, brokers) as a leading indicator of where the market is currently, and where they believe the market is heading. These survey results have been analyzed and incorporated into our analysis and conclusions.

Conclusion

This heightened uncertainty forms the basis of defined risk. Considering the subject's relative sensitivity to the COVID-19 risks as of the effective date of the valuation, Integra rates the relative risks of the subject property as of the effective date as follows:

Risk Analysis	
Property Type Sensitivity to Risk	Single-family development is low risk
Property Location Sensitivity to Risk	Single-family development is low risk
Cost of Capital Impact/Risk	Single-family development cost of capital impact risk is low
Property Operations Risk	Single-family development operations risk is low



Property Analysis

Location

The property is located on the north side of FM-455, east of CR-10 in Celina, Texas. It is noted that the Dallas North Tollway is currently under construction and is replacing CR-10 and is scheduled to be complete in the next 12 months. In addition, major infrastructure and public utilities will be constructed with the master planned community of which the subject is a part within 24 months.

Land Description and Analysis

Land Description	
Parcel 13 (Phase 1A)	101.368 acres; 4,415,590 SF
Parcel 13 (Future Phase 2 - 399 Paper Lots)	93.67 acres; 4,254,505 SF
Parcel 13 (Future Phase 3 - 396 Paper Lots)	93.17 acres; 4,058,485 SF
Parcel 14/Pod 10 (Phase 1B)	38.63 acres; 1,682,723 SF
Phase 1A - Developed Lots	421 lots (114 - 40' lots; 213 - 50' lots; 94 - 60' lots)
Phase 1B - Developed Lots	192 lots (40' lots)
Source of Land Area	Engineering Report
Primary Street Frontage	East side of the Dallas North Tollway, north of proposed G. A. Moore Parkway - 628+/- feet
Shape	Irregular
Corner	No
Topography	Gently Sloping
Drainage	No problems reported or observed
Environmental Hazards	None reported or observed
Ground Stability	No problems reported or observed
Flood Area Panel Number	48085C0105J
Date	June 2, 2009
Zone	AE
Description	Small portion along eastern boundary
Insurance Required?	Yes
Zoning; Other Regulations	
Zoning Juris diction	City of Celina
Zoning Designation	PD
Description	Planned Development
Legally Conforming?	N/A
Zoning Change Likely?	No
Permitted Uses	Single-Family development
Maximum Density	4.09
Utilities	
Service	Provider
Water	Municipal Management District
Sewer	Municipal Management District



Proposed Site Improvements

Parcel 13 of the proposed Legacy Hills master-planned development is proposed to eventually be developed with 1,216 detached, single-family lots while Parcel 14 will be developed with 192 lots. The unit mix is as follows:

Lot Dimension	าร				
	Турі	cal Lot Dime	nsions		Projected
Phase	40' x 115'	50' x 125'	60' x 125'	Total Lots	Completion Date
1A	114	213	94	421	July 1, 2023
2	180	174	45	399	TBD
3	179	173	44	396	TBD
1B	192	0	0	192	July 1, 2023

Three typical lot dimensions within Parcel 13 (Phases 1A, 2, and 3) are platted with 473 lots (40' x 115' or 4,600 square feet), 560 lots (50' x 125' or 6,250 square feet) and 183 lots (60' x 125' or 7,500 square feet). While Parcel 14 (Phase 1B) has one typical lot dimension platted with 192 lots (40' x 115' or 4,600 square feet). All the lots are designed for front access. Access to Parcel 13, Phase 2 and Phase 3 will be provided from existing interior streets constructed within Phase 1A of the development as well as an access road westward to the Dallas North Tollway. An Amenity Center is planned in the development within the Phase 2 construction. Improvements include concrete streets, curbs and gutters, sidewalks, and streetlights.










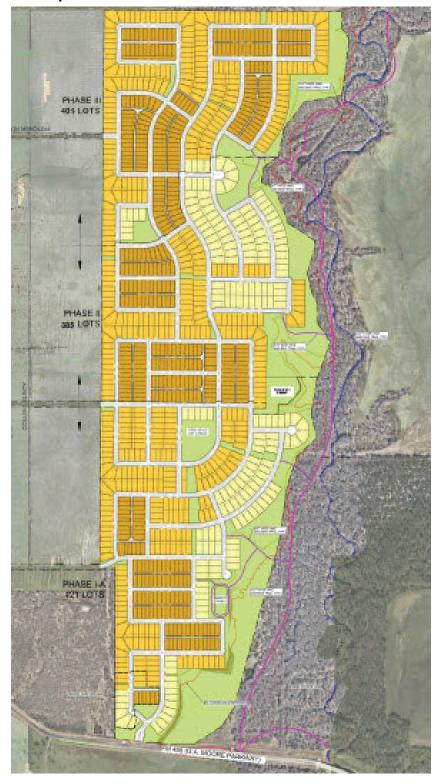






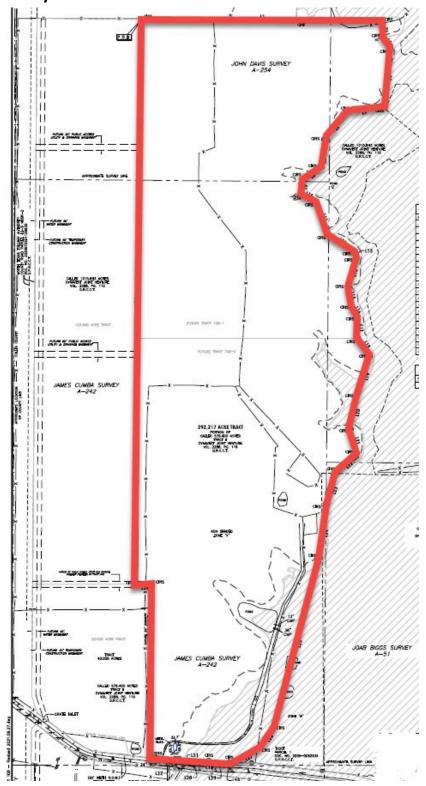


Concept Plan – Parcel 13



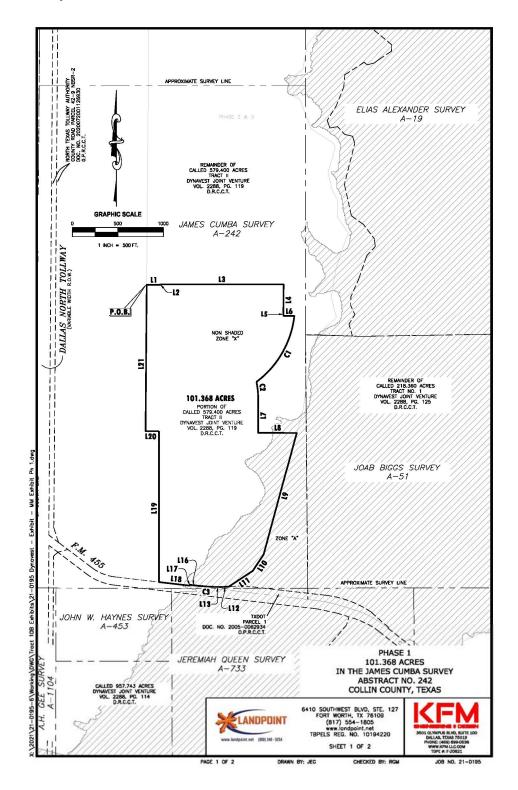


Survey – Whole Site – Parcel 13





Survey - Phase 1A

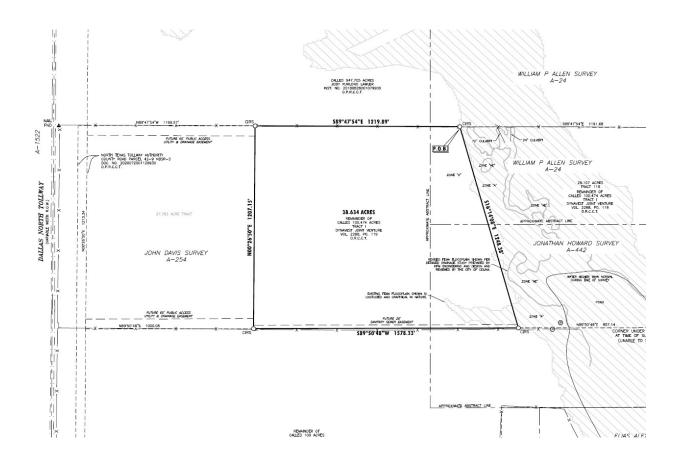




Concept Plan – Parcel 14



Survey - Parcel 14



Allocation of Authorized Improvements – Phase #1A and Phase 1B

The Phase #1A Improvement and the Phase #1B Improvement descriptions are presented below as provided by the project engineer. The estimated costs of the Phase #1A Improvements and the Phase #1B Improvements are shown in Table III-A. The costs shown in Table III-A are estimates and may be revised in Annual Service Plan Updates, including such other improvements as deemed necessary to further improve the properties within Phase #1A and Phase #1B.

Descriptions of the Phase #1A Improvements are as follows:

Road Improvements

The road improvement portion of the Phase #1A Improvements consists of the construction of road and thoroughfare improvements, including related paving, drainage, curbs, gutters, sidewalks, retaining walls, signage, and traffic control devices, which benefit the Phase #1A Assessed Property. All roadway projects will be designed and constructed in accordance with City standards and specifications and will be owned and operated by the City.

Water Improvements

The water improvements portion of the Phase #1A Improvements consists of construction and installation of a looped water main network, waterlines, mains, pipes, valves and appurtenances, necessary for the portion of the water distribution system that will service the Phase #1A Assessed Property. The water improvements will be designed and constructed according to City standards and will be owned and operated by the City.

Sanitary Sewer Improvements

The sanitary sewer improvement portion of the Phase #1A Improvements consists of construction and installation of pipes, service lines, manholes, encasements, and appurtenances necessary to provide sanitary sewer service to Phase #1A Assessed Property. The sanitary sewer improvements will be designed and constructed according to City standards and specifications and will be owned and operated by the City.

Storm Drainage Improvements

The storm drainage improvement portion of the Phase #1A Improvements consist of reinforced concrete pipes, reinforced concrete boxes, and multi-reinforced box culverts, which benefit the Phase #1A Assessed Property. The storm drainage collection system improvements will be designed and constructed in accordance with City standards and specifications and will be owned and operated by the City.

<u>Soft and Miscellaneous Costs</u>

The soft and miscellaneous costs of the Phase #1A Improvements include engineering, testing, and contingency.



Descriptions of the Phase #1B Improvements are as follows:

Road Improvements

The road improvement portion of the Phase #1B Improvements consists of the construction of road and thoroughfare improvements, including related paving, drainage, curbs, gutters, sidewalks, retaining walls, signage, and traffic control devices, which benefit the Phase #1B Assessed Property. All roadway projects will be designed and constructed in accordance with City standards and specifications and will be owned and operated by the City.

Water Improvements

The water improvements portion of the Phase #1B Improvements consists of construction and installation of a looped water main network, waterlines, mains, pipes, valves and appurtenances, necessary for the portion of the water distribution system that will service the Phase #1B Assessed Property. The water improvements will be designed and constructed according to City standards and will be owned and operated by the City.

Sanitary Sewer Improvements

The sanitary sewer improvement portion of the Phase #1B Improvements consists of construction and installation of pipes, service lines, manholes, encasements, and appurtenances necessary to provide sanitary sewer service to Phase #1B Assessed Property. The sanitary sewer improvements will be designed and constructed according to City standards and specifications and will be owned and operated by the City.

Storm Drainage Improvements

The storm drainage improvement portion of the Phase #1B Improvements consist of reinforced concrete pipes, reinforced concrete boxes, and multi-reinforced box culverts, which benefit the Phase #1B Assessed Property. The storm drainage collection system improvements will be designed and constructed in accordance with City standards and specifications and will be owned and operated by the City.

Soft and Miscellaneous Costs

The soft and miscellaneous costs of the Phase #1B Improvements include engineering, survey, geo test, project management, inspection, and performance bonds.



<u>Table III-A</u>
Estimated Phase #1A Improvement and Phase #1B Improvement Costs

Authorized Improvements	Phase #1A	Phase #1B	Total
Road Improvements	\$5,884,500	\$2,355,015	\$8,239,515
Water Improvements	\$1,040,720	\$614,210	\$1,654,930
Sanitary Sewer Improvements	\$1,550,000	\$644,000	\$2,194,000
Storm Drainage Improvements	\$1,991,000	\$645,506	\$2,636,506
Other Soft and Miscellaneous Costs	\$1,963,679	\$1,005,879	\$2,969,558
Total Authorized Improvements	\$12,429,899	\$5,264,610	\$17,694,509

Note: Costs provided by KFM and Halff Associates. The figures shown in Table III-A may be revised in Annual Service Plan Updates and may be reallocated between line items so long as the Total Authorized Improvements amount does not change.



Real Estate Taxes 56

Real Estate Taxes

Real estate tax assessments are administered by the Collin County Central Appraisal District and are estimated by jurisdiction on a county basis for the subject. Real estate taxes in this state and this jurisdiction represent ad valorem taxes, meaning a tax applied in proportion to value. The real estate taxes for an individual property may be determined by dividing the assessed value (certified in July) for a property by \$100, then multiplying the estimate by the composite rate. The composite rate is based on a consistent state tax rate throughout the state, in addition to one or more local taxing district rates. Real estate taxes and assessments for the current tax year are shown in the following table.

		ssessed Value			Taxes a	nd Assessments	
					Ad Valorem		
Tax ID	Land	Improvements	Total	Tax Rate	Taxes	Ag Assessments	Total
984956	\$1,665,391	\$0	\$1,665,391	2.381953%	\$39,669	\$9,693	\$231
2575347	\$5,575,140	\$0	\$5,575,140	2.381953%	\$132,797	\$33,432	\$796
989372	\$117,000	\$0	\$117,000	2.381953%	\$2,787	\$700	\$17
984938	\$909,043	\$0	\$909,043	2.381953%	\$21,653	\$5,239	\$125
995089	\$683,532	\$0	\$683,532	2.381953%	\$16,281	\$4,091	\$97
	\$8,950,106	\$0	\$8,950,106		\$213,187	\$53,155	\$1,266

The subject is currently assessed under five tax accounts totaling 497.2284 acres. The total assessed value equates to approximately \$18,000 per gross acre. Based on the concluded market value of the subject, the assessed value appears low. This is typical of competing properties.

It is noted that this account is taxed under an agricultural exemption which serves to limit the taxable value of the site. In total, the tax account is currently taxed on an assessment of only \$53,155 which equates to a total tax of \$1,266. This is considered typical of properties located in rural areas such as the subject. The impact of roll-back taxes due to the termination of the agricultural exemption is not reflected herein.

Texas is a non-disclosure State with a mandate to assess property at 100% of market value. Some Texas County Assessors are more successful at achieving the mandate than others. In Texas Counties with little or no transaction activity, values can lag the market. However, there is no limit on increases in the event of a re-assessment.

Property owners in Texas may protest ad valorem assessments using the one of two tests, 1) Market Value or 2) "Equal Appraisal". Market Value is self-explanatory. "Equal Appraisal" means there is a burden on the District's Assessor to ensure mass appraisal methods produce consistent results from property to property. To measure equality, the Appraisal Review Board will consider the assessed values of competing properties in the District. The process involves generation of "ratio study" in which, after appropriate adjustments, the "median value" is the conclusion of "Equal Appraisal".



Highest and Best Use 57

Highest and Best Use

Process

Before a property can be valued, an opinion of highest and best use must be developed for the subject site, both as vacant, and as improved. By definition, the highest and best use must be:

- Physically possible
- Legally permissible under the zoning regulations and other restrictions that apply to the site
- Financially feasible
- Maximally productive, i.e., capable of producing the highest value from among the permissible, possible, and financially feasible uses

Highest and Best Use As Vacant

Physically Possible

The physical characteristics of the site do not appear to impose any unusual restrictions on development. Overall, the physical characteristics of the site and the availability of utilities result in functional utility suitable for a variety of uses.

Legally Permissible

The site is not zoned and will be governed by a "development agreement" with the city of Celina, Texas allowing for detached, single-family residential use. To our knowledge, there are no legal restrictions such as easements or deed restrictions that would effectively limit the use of the property. Given prevailing land use patterns in the area, only single-family use is given further consideration in determining the highest and best use of the site as vacant.

Financially Feasible

Based on our analysis of the market, there is currently adequate demand for single-family use in the subject's area. It appears that a newly developed single-family use on the site would have a value commensurate with its cost. Therefore, single-family use is considered to be financially feasible.

Maximally Productive

There does not appear to be any reasonably probable use of the site that would generate a higher residual land value than single-family use. Accordingly, it is our opinion that single-family use, developed to the normal market density level permitted by zoning, is the maximally productive use of the property.



Highest and Best Use 58

Conclusion

Development of the site for single-family use is the only use that meets the four tests of highest and best use. Therefore, it is concluded to be the highest and best use of the property as vacant.

As Improved

Development of the site, as proposed, with single-family uses is the only use that meets the four tests of highest and best use. Therefore, it is concluded to be the highest and best use of the property, as proposed.

Most Probable Buyer

Taking into account the functional utility of the site and area development trends, the probable buyer is a developer.



Valuation

Valuation Methodology

Appraisers usually consider three approaches to estimating the market value of real property. These are the cost approach, sales comparison approach and the income capitalization approach.

The **cost approach** assumes that the informed purchaser would pay no more than the cost of producing a substitute property with the same utility. This approach is particularly applicable when the improvements being appraised are relatively new and represent the highest and best use of the land or when the property has unique or specialized improvements for which there is little or no sales data from comparable properties.

The **sales comparison approach** assumes that an informed purchaser would pay no more for a property than the cost of acquiring another existing property with the same utility. This approach is especially appropriate when an active market provides sufficient reliable data. The sales comparison approach is less reliable in an inactive market or when estimating the value of properties for which no directly comparable sales data is available. The sales comparison approach is often relied upon for owner-user properties.

The **income capitalization approach** reflects the market's perception of a relationship between a property's potential income and its market value. This approach converts the anticipated net income from ownership of a property into a value indication through capitalization. The primary methods are direct capitalization and discounted cash flow analysis, with one or both methods applied, as appropriate. This approach is widely used in appraising income-producing properties.

Reconciliation of the various indications into a conclusion of value is based on an evaluation of the quantity and quality of available data in each approach and the applicability of each approach to the property type.

The methodology employed in this assignment is summarized as follows:

Approaches to Value			
Approach	Applicability to Subject	Use in Assignment	
Cost Approach	Applicable	Not Utilized	
Sales Comparison Approach	Applicable	Utilized	
Income Capitalization Approach	Not Applicable	Not Utilized	
Subdivision Development Approach	Applicable	Utilized	



Sales Comparison Approach

To develop an opinion of the subject's lot values within Parcel 13 and 14, as if vacant and available to be developed to its highest and best use, we utilize the sales comparison approach. This approach develops an indication of value by researching, verifying, and analyzing sales of similar properties.

As discussed previously, Phase 1A and 1B are divided for valuation purposes relative to the three lot types being 40-feet, 50-feet, and 60-feet in lot width.

The Sales Comparison Approach will be utilized to determine the vacant land/paper lot values for the land within Parcel 13 (future Phases 2 and 3) and the lot values for the individual lot types within Phases 1A and 1B (Parcel 13 and 14).



Parcel 13, Phase 2 (Paper Lots)

To apply the sales comparison approach to Parcel 13, Phase 2 (Paper Lots), we searched for sale transactions within the following parameters:

Location: General Market Area

Size: 100 Acres and Greater

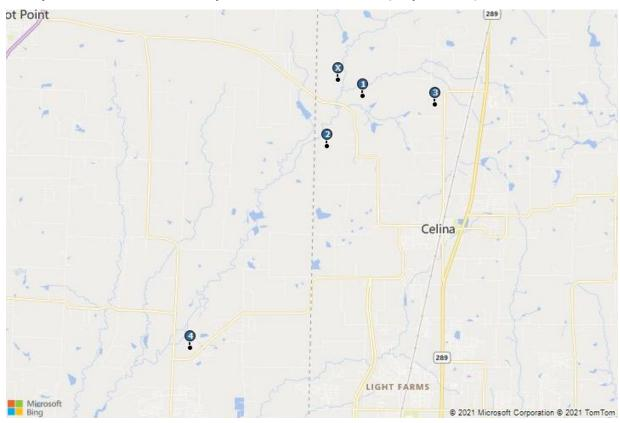
• Use: Residential Development

• Transaction Date: January 2020 to Present

For this analysis, we use price per paper lot as the appropriate unit of comparison. The most relevant sales are summarized in the following table.

		Sale						
		Date;	Effective Sale	SF;			\$/Paper	\$/SF
lo.	Name/Address	Status	Price	Acres	Paper Lot	Zoning	Lot	Land
	Ashton Woods Pod Sale - Dynavest	Aug-21	\$22,990,000	10,802,880	1,045	Planned	\$22,000	\$2.13
	Northwest corner of FM-455 (Future GA Moore	Closed		248.00		Development		
	Celina							
	Collin County							
	TX							
	Comments: This sale is Parcel 10 from a larger 3,200-	acre tract. The	e sale is subject to th	e extension of	utilities and ce	rtain roadways withi	n 24 months	s. This
	Mattamy Pod Sale	Aug-21	\$12,826,000	5,967,720	583	Planned	\$22,000	\$2.15
	North side of Fred Smith Parkway, west of FM 455	Closed		137.00	4.3	Development		
	Celina							
	a III. a							
	Collin County							
	TX							
	,	ct to be devel	oped as Legacy Hills	. The sale is sul	oject to the ext	ension of utilities and	l certain roa	dways
	TX		oped as Legacy Hills	. The sale is sul	oject to the ext	ension of utilities and	l certain roa	dways
	TX Comments: This sale is part of a larger 3,200-acre tra		oped as Legacy Hills \$12,727,473	. The sale is sul 9,726,469	oject to the ext	ension of utilities and	certain roa	
	TX Comments: This sale is part of a larger 3,200-acre tra within 24 months. This property is located in a MMD.	•				•	\$16,255	
	TX Comments: This sale is part of a larger 3,200-acre tra within 24 months. This property is located in a MMD. Land in Celina ETJ	Mar-21		9,726,469	783	None	\$16,255	
	TX Comments: This sale is part of a larger 3,200-acre tra within 24 months. This property is located in a MMD. Land in Celina ETJ Southwest corner of N. Louisiana Drive and CR-58	Mar-21		9,726,469	783	None	\$16,255	
	TX Comments: This sale is part of a larger 3,200-acre tra within 24 months. This property is located in a MMD. Land in Celina ETJ Southwest corner of N. Louisiana Drive and CR-58 Celina ETJ	Mar-21		9,726,469	783	None	\$16,255	
	TX Comments: This sale is part of a larger 3,200-acre tra within 24 months. This property is located in a MMD. Land in Celina ETJ Southwest corner of N. Louisiana Drive and CR-58 Celina ETJ Collin County	Mar-21 Closed	\$12,727,473	9,726,469 223.29	783 3.5	None (Unincorporated	\$16,255	•
	TX Comments: This sale is part of a larger 3,200-acre tra within 24 months. This property is located in a MMD. Land in Celina ETJ Southwest corner of N. Louisiana Drive and CR-58 Celina ETJ Collin County TX	Mar-21 Closed	\$12,727,473	9,726,469 223.29	783 3.5 in the Celina I:	None (Unincorporated	\$16,255	\$1.31
	TX Comments: This sale is part of a larger 3,200-acre tra within 24 months. This property is located in a MMD. Land in Celina ETJ Southwest corner of N. Louisiana Drive and CR-58 Celina ETJ Collin County TX Comments: Property is in the process or being brough	Mar-21 Closed ht into the city	\$12,727,473 and is planned for	9,726,469 223.29 783 lots and is	783 3.5 in the Celina I:	None (Unincorporated	\$16,255)	\$1.31
	TX Comments: This sale is part of a larger 3,200-acre tra within 24 months. This property is located in a MMD. Land in Celina ETJ Southwest corner of N. Louisiana Drive and CR-58 Celina ETJ Collin County TX Comments: Property is in the process or being brough Edgewood Creek	Mar-21 Closed ht into the city Oct-20	\$12,727,473 and is planned for	9,726,469 223.29 783 lots and is 10,737,801	783 3.5 in the Celina I:	None (Unincorporated SD.	\$16,255)	\$1.31
	TX Comments: This sale is part of a larger 3,200-acre tra within 24 months. This property is located in a MMD. Land in Celina ETJ Southwest corner of N. Louisiana Drive and CR-58 Celina ETJ Collin County TX Comments: Property is in the process or being brough Edgewood Creek North side of CR-428, east of CR-1358	Mar-21 Closed ht into the city Oct-20	\$12,727,473 and is planned for	9,726,469 223.29 783 lots and is 10,737,801	783 3.5 in the Celina I:	None (Unincorporated SD. Development Agreement/City	\$16,255)	\$1.31
	TX Comments: This sale is part of a larger 3,200-acre tra within 24 months. This property is located in a MMD. Land in Celina ETJ Southwest corner of N. Louisiana Drive and CR-58 Celina ETJ Collin County TX Comments: Property is in the process or being brough Edgewood Creek North side of CR-428, east of CR-1358 Celina	Mar-21 Closed ht into the city Oct-20	\$12,727,473 and is planned for	9,726,469 223.29 783 lots and is 10,737,801	783 3.5 in the Celina I:	None (Unincorporated SD. Development Agreement/City	\$16,255)	\$1.31
	TX Comments: This sale is part of a larger 3,200-acre tra within 24 months. This property is located in a MMD. Land in Celina ETJ Southwest corner of N. Louisiana Drive and CR-58 Celina ETJ Collin County TX Comments: Property is in the process or being brough Edgewood Creek North side of CR-428, east of CR-1358 Celina Denton County	Mar-21 Closed ht into the city Oct-20 Closed	\$12,727,473 and is planned for \$14,000,000	9,726,469 223.29 783 lots and is 10,737,801 246.51	783 3.5 in the Celina I: 847 3.4	None (Unincorporated SD. Development Agreement/City of Celina	\$16,255) \$16,529	\$1.31
	TX Comments: This sale is part of a larger 3,200-acre tra within 24 months. This property is located in a MMD. Land in Celina ETJ Southwest corner of N. Louisiana Drive and CR-58 Celina ETJ Collin County TX Comments: Property is in the process or being brough Edgewood Creek North side of CR-428, east of CR-1358 Celina Denton County TX	Mar-21 Closed ht into the city Oct-20 Closed	\$12,727,473 and is planned for \$14,000,000	9,726,469 223.29 783 lots and is 10,737,801 246.51	783 3.5 in the Celina I: 847 3.4	None (Unincorporated SD. Development Agreement/City of Celina	\$16,255) \$16,529	\$1.31
	TX Comments: This sale is part of a larger 3,200-acre tra within 24 months. This property is located in a MMD. Land in Celina ETJ Southwest corner of N. Louisiana Drive and CR-58 Celina ETJ Collin County TX Comments: Property is in the process or being brough Edgewood Creek North side of CR-428, east of CR-1358 Celina Denton County TX Comments: This property was placed within the Edge	Mar-21 Closed ht into the city Oct-20 Closed	\$12,727,473 and is planned for \$14,000,000	9,726,469 223.29 783 lots and is 10,737,801 246.51	783 3.5 in the Celina I: 847 3.4	None (Unincorporated SD. Development Agreement/City of Celina	\$16,255) \$16,529	\$1.31

Comparable Land Sales Map – Parcel 13, Phase 2 (Paper Lots)





Sale 1 Ashton Woods Pod Sale - Dynavest



Sale 3 Land in Celina ETJ



Sale 2 Mattamy Pod Sale



Sale 4 Edgewood Creek

Adjustment Factors

The sales are compared to the subject and adjusted to account for material differences that affect value. Adjustments are considered for the following factors, in the sequence shown below.

Adjustment Factor	Accounts For	Comments
Effective Sale Price	Atypical economics of a transaction, such as demolition cost or expenditures by buyer at time of purchase.	No adjustments warranted.
Real Property Rights	Fee simple, leased fee, leasehold, partial interest, etc.	No adjustments warranted.
Financing Terms	Seller financing, or assumption of existing financing, at non-market terms.	No adjustments warranted.
Conditions of Sale	Extraordinary motivation of buyer or seller, assemblage, forced sale.	No adjustments warranted.
Market Conditions	Changes in the economic environment over time that affect the appreciation and depreciation of real estate.	A 6% annual appreciation was applied to each sale for improving economic conditions.
Location	Market or submarket area influences on sale price; surrounding land use influences.	Sale 3 and 4 have upward adjustments of 20%.
Access/Exposure	Convenience to transportation facilities; ease of site access; visibility; traffic counts.	No adjustments warranted.
Size	Inverse relationship that often exists between parcel size and unit value.	No adjustments warranted.
Shape and Topography	Primary physical factors that affect the utility of a site for its highest and best use.	No adjustments warranted.
Zoning	Government regulations that affect the types and intensities of uses allowable on a site.	No adjustments warranted.
Entitlements	The specific level of governmental approvals attained pertaining to development of a site.	Sale 3 has an upward adjustment of 20%.

The following table summarizes the adjustments we make to each sale.

	Subject	Comparable 1	Comparable 2	Comparable 3	Comparable 4
Address	North side of FM-	Northwest corner	North side of Fred	Southwest corner	North side of CF
	455 (proposed G.	of FM-455 (Future	Smith Parkway,	of N. Louisiana	428, east of CR-
	A. Moore	GA Moore	west of FM 455	Drive and CR-58	1358
	Parkway), east of	Parkway) and			
	the Dallas North	Future Legacy			
	Tollway (Under	Drive			
	Construction)				
City	Celina	Celina	Celina	Celina ETJ	Celina
County	Collin	Collin	Collin	Collin	Denton
State	Texas	TX	TX	TX	TX
Sale Date		Aug-21	Aug-21	Mar-21	Oct-20
Sale Status		Closed	Closed	Closed	Closed
Sale Price		\$22,990,000	\$12,826,000	\$12,727,473	\$14,000,000
Price Adjustment		_	_	_	_
Description of Adjustment					
Effective Sale Price		\$22,990,000	\$12,826,000	\$12,727,473	\$14,000,000
Acres	97.67	248.00	137.00	223.29	246.51
Paper Lots	399	1,045	583	783	847
Units Per Acre	4	4	4	4	_
Price per Paper Lot	t·	\$22,000	\$22,000	\$16,255	\$16,529
Property Rights		Fee Simple	Fee Simple	Fee Simple	Fee Simple
% Adjustment		_	_	_	_
Financing Terms			Cash to seller	Cash to seller	Cash to seller
% Adjustment		_	_	_	_
Conditions of Sale					
% Adjustment		_	_	_	_
Market Conditions	7/1/2023	Aug-21	Aug-21	Mar-21	Oct-20
Annual % Adjustment	6%	11%	11%	14%	16%
Cumulative Adjusted Price		\$24,420	\$24,420	\$18,530	\$19,174
Location		_	-	20%	20%
Access/Exposure		_	_	_	_
Size		_	_	_	_
Shape and Topography		_	_	_	_
Zoning		_	_	_	_
Entitlements		_	_	20%	_
Net \$ Adjustment		\$0	\$0	\$7,412	\$3,835
Net % Adjustment		0%	0%	40%	20%
Final Adjusted Price		\$24,420	\$24,420	\$25,943	\$23,008
Overall Adjustment		11%	11%	60%	39%
- Talan Augustinent		1/-	1-2/3	100,0	10070
Range of Adjusted Prices		\$23,008 - \$25,943			_
Average		\$24,448			
Indicated Value		\$24,500			_

Land Value Conclusion – Parcel 13, Phase 2 (Paper Lots)

Prior to adjustments, the sales reflect a range of \$16,255 - \$22,000 per paper lot. After adjustment, the range is narrowed to \$23,008 - \$25,943 per paper lot, with an average of \$24,448 per paper lot. To arrive at an indication of value, we place equal emphasis on all of the sales.

Based upon the above, we reach a value conclusion as follows:

Value Conclusion	
Indicated Value per Paper Lot	\$24,500
Total Paper Lots	399
Indicated Value	\$9,775,500
Rounded	\$9,780,000

Parcel 13, Phase 3 (Paper Lots)

To apply the sales comparison approach to Parcel 13, Phase 3 (Paper Lots), we searched for sale transactions within the following parameters:

• Location: General Market Area

• Size: 100 Acres and Greater

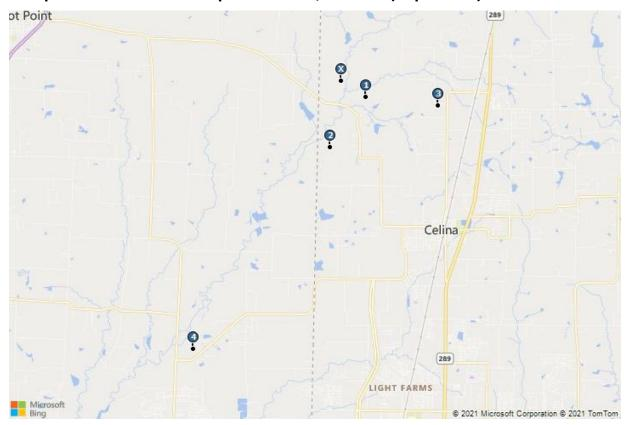
• Use: Residential Development

Transaction Date: January 2020 to Present

For this analysis, we use price per paper lot as the appropriate unit of comparison. The most relevant sales are summarized in the following table.

No.	Name/Address	Sale Date; Status	Effective Sale Price	SF; Acres	Paper Lots; Density (Paper Lots/Ac.)	Zoning	\$/Paper	\$/SF Land
	Ashton Woods Pod Sale - Dynavest Northwest corner of FM-455 (Future GA Moore Parkway) and Future Legacy Drive Celina Collin County TX Comments: This sale is Parcel 10 from a larger 3,200-acre tract. T.	Aug-21 Closed	\$22,990,000	10,802,880 248.00	1,045 4.2	Planned Development	\$22,000	\$2.13
	in a MMD. Mattamy Pod Sale North side of Fred Smith Parkway, west of FM 455 Celina	Aug-21 Closed	\$12,826,000	5,967,720 137.00	583 4.3	Planned Development	\$22,000	\$2.15
	Collin County TX							
	Comments: This sale is part of a larger 3,200-acre tract to be deveral to the comments of the	eloped as Leg	acy Hills. The sale	is subject to th	e extension of ι	utilities and certain road	dways withii	a 24 mont
_	Comments: This sale is part of a larger 3,200-acre tract to be deverable property is located in a MMD. Land in Celina ETJ Southwest corner of N. Louisiana Drive and CR-58 Celina ETJ Collin County TX	Mar-21 Closed	\$12,727,473	9,726,469 223.29	783 3.5	None (Unincorporated)	\$16,255	\$1.31
	Comments: This sale is part of a larger 3,200-acre tract to be deverable property is located in a MMD. Land in Celina ETJ Southwest corner of N. Louisiana Drive and CR-58 Celina ETJ Collin County	Mar-21 Closed ty and is plan Oct-20 Closed	\$12,727,473 sined for 783 lots of \$14,000,000	9,726,469 223.29 and is in the Ce 10,737,801 246.51	783 3.5 <i>lina ISD.</i> 847 3.4	None (Unincorporated) Development Agreement/City of Celina	\$16,255	\$1.31

Comparable Land Sales Map – Parcel 13, Phase 3 (Paper Lots)





Sale 1 Ashton Woods Pod Sale - Dynavest



Sale 3 Land in Celina ETJ



Sale 2 Mattamy Pod Sale



Sale 4 Edgewood Creek

Adjustment Factors

The sales are compared to the subject and adjusted to account for material differences that affect value. Adjustments are considered for the following factors, in the sequence shown below.

Adjustment Factor	Accounts For	Comments
Effective Sale Price	Atypical economics of a transaction, such as demolition cost or expenditures by buyer at time of purchase.	No adjustments warranted.
Real Property Rights	Fee simple, leased fee, leasehold, partial interest, etc.	No adjustments warranted.
Financing Terms	Seller financing, or assumption of existing financing, at non-market terms.	No adjustments warranted.
Conditions of Sale	Extraordinary motivation of buyer or seller, assemblage, forced sale.	No adjustments warranted.
Market Conditions	Changes in the economic environment over time that affect the appreciation and depreciation of real estate.	A 6% annual appreciation was applied to each sale for improving economic conditions.
Location	Market or submarket area influences on sale price; surrounding land use influences.	Sale 3 and 4 have upward adjustments of 20%.
Access/Exposure	Convenience to transportation facilities; ease of site access; visibility; traffic counts.	No adjustments warranted.
Size	Inverse relationship that often exists between parcel size and unit value.	No adjustments warranted.
Shape and Topography	Primary physical factors that affect the utility of a site for its highest and best use.	No adjustments warranted.
Zoning	Government regulations that affect the types and intensities of uses allowable on a site.	No adjustments warranted.
Entitlements	The specific level of governmental approvals attained pertaining to development of a site.	Sale 3 has an upward adjustment of 20%.

The following table summarizes the adjustments we make to each sale.

	Subject	Comparable 1	Comparable 2	Comparable 3	Comparable 4
Address	North side of FM-	Northwest corner	North side of Fred	Southwest corner	North side of CF
	455 (proposed G.	of FM-455 (Future	Smith Parkway,	of N. Louisiana	428, east of CR-
	A. Moore	GA Moore	west of FM 455	Drive and CR-58	1358
	Parkway), east of	Parkway) and			
	the Dallas North	Future Legacy			
	Tollway (Under	Drive			
	Construction)				
City	Celina	Celina	Celina	Celina ETJ	Celina
County	Collin	Collin	Collin	Collin	Denton
State	Texas	TX	TX	TX	TX
Sale Date		Aug-21	Aug-21	Mar-21	Oct-20
Sale Status		Closed	Closed	Closed	Closed
Sale Price		\$22,990,000	\$12,826,000	\$12,727,473	\$14,000,000
Price Adjustment		_	_	_	_
Description of Adjustment					
Effective Sale Price		\$22,990,000	\$12,826,000	\$12,727,473	\$14,000,000
Acres	93.17	248.00	137.00	223.29	246.51
Paper Lots	396	1,045	583	783	847
Units Per Acre	4	4	4	4	_
Price per Paper Lot		\$22,000	\$22,000	\$16,255	\$16,529
Property Rights		Fee Simple	Fee Simple	Fee Simple	Fee Simple
% Adjustment		_	_	_	_
Financing Terms			Cash to seller	Cash to seller	Cash to seller
% Adjustment		_	_	_	_
Conditions of Sale					
% Adjustment		_	_	_	_
Market Conditions	7/1/2023	Aug-21	Aug-21	Mar-21	Oct-20
Annual % Adjustment	6%	11%	11%	14%	16%
Cumulative Adjusted Price		\$24,420	\$24,420	\$18,530	\$19,174
Location		_	_	20%	20%
Access/Exposure		_	_	_	_
Size		_	_	_	_
Shape and Topography		_	_	_	_
Zoning		_	_	_	_
Entitlements		_	_	20%	_
Net \$ Adjustment		\$0	\$0	\$7,412	\$3,835
Net % Adjustment		0%	0%	40%	20%
Final Adjusted Price		\$24,420	\$24,420	\$25,943	\$23,008
Overall Adjustment		11%	11%	60%	39%
<u> </u>		1	<u> </u>	<u> </u>	1
Range of Adjusted Prices		\$23,008 - \$25,943			_
		,000 7-0,040			

Range of Adjusted Prices	\$23,008 - \$25,943
Average	\$24,448
Indicated Value	\$24,500

Land Value Conclusion – Parcel 13, Phase 3 (Paper Lots)

Prior to adjustments, the sales reflect a range of \$16,255 - \$22,000 per paper lot. After adjustment, the range is narrowed to \$23,008 - \$25,943 per paper lot, with an average of \$24,448 per paper lot. To arrive at an indication of value, we place equal emphasis on all of the sales.

Based upon the above, we reach a value conclusion as follows:

Value Conclusion	
Indicated Value per Paper Lot	\$24,500
Total Paper Lots	396
Indicated Value	\$9,702,000
Rounded	\$9,700,000

40 Foot Lots (40' x 115'; 4,600 SF)

To apply the sales comparison approach to the 40 Foot Lots, the research focused on transactions within the following parameters:

• Location: Surrounding submarket areas

• Size: 40' frontage lots

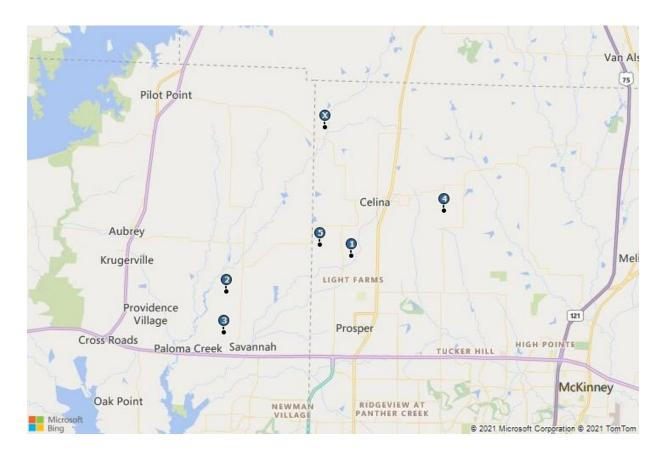
• Use: Single-family residential

• Transaction Date: December 2019 to present

For this analysis, price per front footage is used as the appropriate unit of comparison. The most relevant sales are summarized in the following table.

		Sale									
		Date;		SF;			\$/Front	\$/SF			
No.	Name/Address	Status	Sale Price	Acres	Front Footage	Zoning	Footage	Land			
L	Homeplace at The Columns - 40' Lots, Celina, TX	Jan-21	\$60,900	4,200	40	Planned	\$1,523	\$14.50			
	North side of Punk Carter Parkway, south of CR-51	Closed		0.10	414.9	Development					
	Celina										
	Collin County										
	TX										
	Comments: Lots in this development are located in the Celina ISD. Home prices are re	anging from	\$290,000 to \$3	58,000.							
2	Sandbrock Ranch, Phase 7 - 45' Lots	Apr-21	\$58,363	5,400	45	None - ETJ	\$1,297	\$10.81			
	West side of FM-1385 , north of Bonar Road	Closed		0.12	362.9						
	Aubrey ETJ										
	Denton County										
	TX										
	Comments: Lots in this multiphase development are located in the Denton ISD. Hom	e prices are r	anging from \$3.	36,000 to \$37	78,000.						
3	Union Park, Phase 4A - 40' Lots	Dec-19	\$50,000	4,400	40	Single-Family	\$1,250	\$11.36			
	South side off Union Park Boulevard, west of FM-1385	Closed		0.10	396.0						
	Little Elm										
	Denton County										
	TX										
	Comments: Lots in this development are located in the Denton ISD. Home prices are	ranging fron	n \$242,000 to \$.	312,000.							
4	Parks at Wilson Creek - 40' Lots	Dec-22	\$56,000	4,600	40	Development	\$1,400	\$12.17			
	East/West sides of Roseland Parkway, north of Future Collin County Outer Loop	In-Contrac	ct	0.11	378.8	Agreement					
	Celina										
	Collin County										
	TX										
	Comments: This is a proposed master-planned development which is being placed in				•	•		', 50', and			
	60' frontages. The 40' lots are contracted with 63 lots to Highland Homes and 63 lo										
5	Cambridge Crossing - 40' Lots	Mar-22	\$56,000	4,600	40	Planned	\$1,400	\$12.17			
	Northeast quadrant of Legacy Drive and Punk Carter Parkway	In-Contrac	ct	0.11	378.8	Development					
	Celina										
	Collin County										
	TX										
	Comments: This is a new phase currently under construction in this master-planned	residential d	evelopment. Lot								
	Subject			4,600	40	Planned					
	Dynavest Parcel 13 and Parcel 14			0.11	378.8	Development					
	Celina, TX										

Comparable Land Sales Map – 40 Foot Lots





Sale 1 Homeplace at The Columns - 40' Lots, Celina, TX



Sale 3 Union Park, Phase 4A - 40' Lots



Sale 5 Cambridge Crossing - 40' Lots



Sale 2 Sandbrock Ranch, Phase 7 - 45' Lots



Sale 4 Parks at Wilson Creek - 40' Lots

Adjustment Factors

The sales are compared to the subject and adjusted to account for material differences that affect value. Adjustments are considered for the following factors, in the sequence shown below.

Adjustment Factor	Accounts For	Comments
Effective Sale Price	Atypical economics of a transaction, such as demolition cost or expenditures by buyer at time of purchase.	No adjustments warranted.
Real Property Rights	Fee simple, leased fee, leasehold, partial interest, etc.	No adjustments warranted.
Financing Terms	Seller financing, or assumption of existing financing, at non-market terms.	No adjustments warranted.
Conditions of Sale	Extraordinary motivation of buyer or seller, assemblage, forced sale.	No adjustments warranted.
Market Conditions	Changes in the economic environment over time that affect the appreciation and depreciation of real estate.	An annual upward adjustment of 6.0% was applied to each sale for improving economic conditions.
Location	Market or submarket area influences on sale price; surrounding land use influences.	No adjustments warranted.
Access/Exposure	Convenience to transportation facilities; ease of site access; visibility; traffic counts.	No adjustments warranted.
Size	Inverse relationship that often exists between parcel size and unit value.	No adjustments warranted.
Shape and Topography	Primary physical factors that affect the utility of a site for its highest and best use.	No adjustments warranted.
Zoning	Government regulations that affect the types and intensities of uses allowable on a site.	No adjustments warranted.
Entitlements	The specific level of governmental approvals attained pertaining to development of a site.	No adjustments warranted.

Adjustments Summary

The sales are compared to the subject and adjusted to account for material differences that affect value. The following table summarizes the adjustments applied to each sale.

•	Subject	Comparable 1	Comparable 2	Comparable 3	Comparable 4	Comparable 5		
Name		Homeplace at The	Sandbrock Ranch,	Union Park, Phase		Cambridge		
Name	and Parcel 14	Columns - 40' Lots,	· · · · · · · · · · · · · · · · · · ·	4A - 40' Lots	Creek - 40' Lots	Crossing - 40' Lots		
	and Parcel 14	Celina, TX	Pliase 7 - 45 Lots	4A - 40 LOIS	Creek - 40 Lots	Crossing - 40 Lots		
Address	East side of the	North side of Punk	West side of FM-	South side off	East/West sides of	Northeast		
	Dallas North	Carter Parkway,	1385 , north of	Union Park	Roseland Parkway,	quadrant of Legac		
	Tollway, north of	south of CR-51	Bonar Road	Boulevard, west of	north of Future	Drive and Punk		
	proposed G. A.			FM-1385	Collin County	Carter Parkway		
	Moore Parkway				Outer Loop			
City	Celina	Celina	Aubrey ETJ	Little Elm	Celina	Celina		
County	Collin	Collin	Denton	Denton	Collin	Collin		
State	Texas	TX	TX	TX	TX	TX		
Sale Date		Jan-21	Apr-21	Dec-19	Dec-22	Mar-22		
Sale Status		Closed	Closed	Closed	In-Contract	In-Contract		
Sale Price		\$60,900	\$58,363	\$50,000	\$56,000	\$56,000		
Square Feet	4,600	4,200	5,400	4,400	4,600	4,600		
Acres	0.11	0.10	0.12	0.10	0.11	0.11		
Number of Front Footages	40	40	45	40	40	40		
Price per Front Footage		\$1,523	\$1,297	\$1,250	\$1,400	\$1,400		
Property Rights		Fee Simple	Fee Simple	Fee Simple	Fee Simple	Fee Simple		
% Adjustment		-	-	-	-	-		
Financing Terms		Cash to seller	Cash to seller	Cash to seller	Cash to seller	Cash to seller		
% Adjustment		-	-	-	-	-		
Conditions of Sale								
% Adjustment		-	-	-	-	-		
Market Conditions	7/1/2023	Jan-21	Apr-21	Dec-19	Dec-22	Mar-22		
Annual % Adjustment	6%	15%	13%	21%	3%	8%		
Cumulative Adjusted Price		\$1,751	\$1,466	\$1,513	\$1,442	\$1,512		
Location		-	-	-	-	_		
Access/Exposure		-	-	-	-	_		
Size		-	-	-	-	_		
Shape and Topography		-	-	-	-	_		
Zoning		-	=	-	=	_		
Net \$ Adjustment		\$0.00	\$0.00	\$0.00	\$0.00	\$0.00		
Net % Adjustment		0%	0%	0%	0%	0%		
Final Adjusted Price		\$1,751	\$1,466	\$1,513	\$1,442	\$1,512		
Overall Adjustment		15%	13%	21%	3%	8%		
Range of Adjusted Prices		\$1,442 - \$1,751			-			
Average		\$1,537						
Indicated Value	\$1,550							

Land Value Conclusion – 40 Foot Lots

Prior to adjustments, the sales ranged from \$1,250 - \$1,523 per front footage. After adjustments, the sales ranged from \$1,442 - \$1,751 per front footage with an overall average of \$1,537 per front footage. We give equal weight to all the sales and arrive at a value conclusion per 40' lot as of July 1, 2023 as follows:

Lot Value Conclusion	
Indicated Value per Front Footage	\$1,550
Subject Front Footages	40
Indicated Value	\$62,000

50 Foot Lots 50' x 125'; 6,250 SF)

To apply the sales comparison approach to the 50 Foot Lots, the research focused on transactions within the following parameters:

• Location: Surrounding submarket areas

• Size: 50' frontage lots

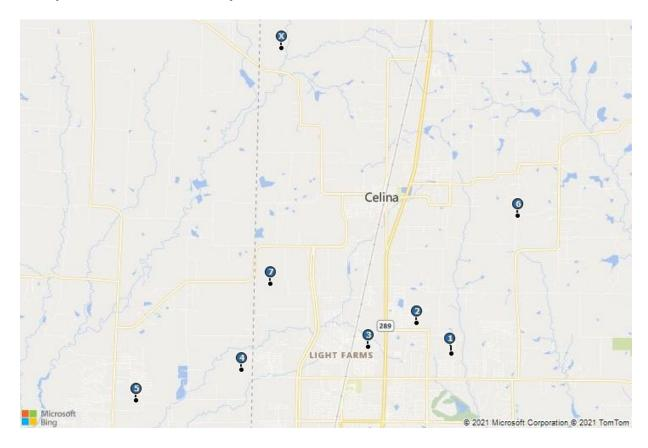
• Use: Single-family residential

• Transaction Date: January 2020 to present

For this analysis, price per front footage is used as the appropriate unit of comparison. The most relevant sales are summarized in the following table.

		Sale									
		Date;		SF;	Front		\$/Front	\$/SF			
lo.	Name/Address	Status	Sale Price	Acres	Footage	Zoning	Footage	Land			
	Lilyana, Phase 3 - 50' Lots	Jun-21	\$72,670	6,250	50	Development Agreement - Wells	\$1,453	\$11.63			
	North side of Ladys Mantle Way, north of Frontier Parkway	Closed		0.14		South PID					
	Celina										
	Collin County										
	TX Comments: Lots in this master-planned residential development are located in the city of Celina, and are within the Prosper ISD. Home prices are ranging from \$373,000 to \$495,000.										
			-		-						
!	Bluewood, Phase 4 - 50' Lots	Feb-21	\$63,750	5,750	50	Development Agreement - Wells	\$1,275	\$11.09			
	North side of Cobalt Drive, north of Ownsby Parkway	Closed		0.13		North PID					
	Celina										
	Collin County										
	TX					000 4505 000					
_	Comments: Lots in Phase 4 are located within the Celina ISD and are in						¢1 21¢	¢10.03			
	The Homestead at Ownsby Farms, Phase 1 - 50' Lots	Jan-20 Closed	\$65,819	6,000 0.14	50	Planned Development	\$1,316	\$10.97			
	West side of John Campbell Trail, west of SH-289 (Preston Road) Celina	Crosea		0.14							
	Collin County										
	TX										
	Comments: Lots in this development are located in the Celina ISD. Hom	e nrices are rar	aina from \$2	0 000 to \$32	0 000 The de	velonment is located in the Ownshy	Farms DID				
4	Creeks of Legacy West, Phase 2 - 50' Lots	Aug-20	\$70,000	6,000	50	Planned Development	\$1,400	\$11.67			
	Northwest of Frontier Parkway and Legacy Drive	Closed	770,000	0.14	30	Trainica Development	71,400	711.07			
	Celina	Ciosca		0.14							
	Denton County										
	TX										
	Comments: Phase 2 was completed in late July 2020. This sale represen	ts a "bulk" pui	rchase of 146	ots. Lots are lo	cated in the P	rosper ISD. Home prices are ranging	from \$300,0	000 to			
	Cutton Fields II December 200 C OD FOLLS	Oct-21	•								
	SUTTON FIELDS II. Proposed Phases 8A & 8B - 5U LO		\$60.000	5.750	50	Planned Development	\$1,200	\$10.43			
	Sutton Fields II, Proposed Phases 8A & 8B - 50' Lo North side of Crutchfield Drive, east of FM-1385		\$60,000	5,750 0.13	50	Planned Development	\$1,200	\$10.43			
	North side of Crutchfield Drive, east of FM-1385 Celina	In-Contract	\$60,000	5,750 0.13	50	Planned Development	\$1,200	\$10.43			
	North side of Crutchfield Drive, east of FM-1385 Celina		\$60,000		50	Planned Development	\$1,200	\$10.43			
	North side of Crutchfield Drive, east of FM-1385		\$60,000		50	Planned Development	\$1,200	\$10.43			
	North side of Crutchfield Drive, east of FM-1385 Celina Denton County	In-Contract	,	0.13							
	North side of Crutchfield Drive, east of FM-1385 Celina Denton County TX	In-Contract	,	0.13				\$10.43 40,000 to			
	North side of Crutchfield Drive, east of FM-1385 Celina Denton County TX Comments: Phases 8A and 8B are proposed to be developed with a tot	In-Contract	,	0.13				40,000 to			
	North side of Crutchfield Drive, east of FM-1385 Celina Denton County TX Comments: Phases 8A and 8B are proposed to be developed with a tot \$300,000 in these phases. Parks at Wilson Creek - 50' Lots East/West sides of Roseland Parkway, north of Future Collin County	In-Contract al of 116 lots. Dec-22	The developm \$70,000	0.13	in the Prosper	ISD. Home prices are projected to rai	nge from \$2				
	North side of Crutchfield Drive, east of FM-1385 Celina Denton County TX Comments: Phases 8A and 8B are proposed to be developed with a tot \$330,000 in these phases. Parks at Wilson Creek - 50' Lots East/West sides of Roseland Parkway, north of Future Collin County Outer Loop	In-Contract al of 116 lots. Dec-22	The developm \$70,000	0.13 ent is located 6,000	in the Prosper	ISD. Home prices are projected to rai	nge from \$2	40,000 to			
	North side of Crutchfield Drive, east of FM-1385 Celina Denton County TX Comments: Phases 8A and 8B are proposed to be developed with a tot \$300,000 in these phases. Parks at Wilson Creek - 50' Lots East/West sides of Roseland Parkway, north of Future Collin County	In-Contract al of 116 lots. Dec-22	The developm \$70,000	0.13 ent is located 6,000	in the Prosper	ISD. Home prices are projected to rai	nge from \$2	40,000 to			
	North side of Crutchfield Drive, east of FM-1385 Celina Denton County TX Comments: Phases 8A and 8B are proposed to be developed with a tot \$300,000 in these phases. Parks at Wilson Creek - 50' Lots East/West sides of Roseland Parkway, north of Future Collin County Outer Loop Celina Collin County	In-Contract al of 116 lots. Dec-22	The developm \$70,000	0.13 ent is located 6,000	in the Prosper	ISD. Home prices are projected to rai	nge from \$2	40,000 to			
	North side of Crutchfield Drive, east of FM-1385 Celina Denton County TX Comments: Phases 8A and 8B are proposed to be developed with a tot \$300,000 in these phases. Parks at Wilson Creek - 50' Lots East/West sides of Roseland Parkway, north of Future Collin County Outer Loop Celina Collin County TX	In-Contract al of 116 lots. Dec-22 In-Contract	The developm \$70,000	0.13 ent is located a 6,000 0.14	in the Prosper 50	ISD. Home prices are projected to ran Development Agreement	nge from \$2- \$1,400	\$11.67			
	North side of Crutchfield Drive, east of FM-1385 Celina Denton County TX Comments: Phases 8A and 8B are proposed to be developed with a tot \$3300,000 in these phases. Parks at Wilson Creek - 50' Lots East/West sides of Roseland Parkway, north of Future Collin County Outer Loop Celina Collin County TX Comments: This is a proposed master-planned development which is be	In-Contract al of 116 lots. Dec-22 In-Contract eing placed int	The developm \$70,000	0.13 ent is located of 6,000 0.14	in the Prosper 50 rict. Phase 1 is	ISD. Home prices are projected to ran Development Agreement planned to be developed with 357 i	\$1,400 st,400	\$11.67			
	North side of Crutchfield Drive, east of FM-1385 Celina Denton County TX Comments: Phases 8A and 8B are proposed to be developed with a tot \$300,000 in these phases. Parks at Wilson Creek - 50' Lots East/West sides of Roseland Parkway, north of Future Collin County Outer Loop Celina Collin County TX	In-Contract al of 116 lots. Dec-22 In-Contract eing placed int	The developm \$70,000	0.13 ent is located of 6,000 0.14	in the Prosper 50 rict. Phase 1 is	ISD. Home prices are projected to ran Development Agreement planned to be developed with 357 i	\$1,400 st,400	\$11.67			
	North side of Crutchfield Drive, east of FM-1385 Celina Denton County TX Comments: Phases 8A and 8B are proposed to be developed with a tot \$3300,000 in these phases. Parks at Wilson Creek - 50' Lots East/West sides of Roseland Parkway, north of Future Collin County Outer Loop Celina Collin County TX Comments: This is a proposed master-planned development which is be	In-Contract al of 116 lots. Dec-22 In-Contract eing placed int	The developm \$70,000	0.13 ent is located of 6,000 0.14	in the Prosper 50 rict. Phase 1 is	ISD. Home prices are projected to ran Development Agreement planned to be developed with 357 i	\$1,400 st,400	\$11.67 \$10,000 to			
	North side of Crutchfield Drive, east of FM-1385 Celina Denton County TX Comments: Phases 8A and 8B are proposed to be developed with a tot \$3300,000 in these phases. Parks at Wilson Creek - 50' Lots East/West sides of Roseland Parkway, north of Future Collin County Outer Loop Celina Collin County TX Comments: This is a proposed master-planned development which is be frontages. The 50' lots are contracted with 66 lots to Highland Homes of	In-Contract al of 116 lots. Dec-22 In-Contract eing placed intend 66 lots to let	\$70,000 \$ a Public Imp David Weekley \$ 70,000	0.13 ent is located of 6,000 0.14 rovement Dist. Homes at the	50 rict. Phase 1 is same contract	ISD. Home prices are projected to rai Development Agreement planned to be developed with 357 I t terms. Lots are located in the Celino	\$1,400 \$1,400 fots with 40', n ISD.	\$11.67 \$10,000 to			
	North side of Crutchfield Drive, east of FM-1385 Celina Denton County TX Comments: Phases 8A and 8B are proposed to be developed with a tot \$3300,000 in these phases. Parks at Wilson Creek - 50' Lots East/West sides of Roseland Parkway, north of Future Collin County Outer Loop Celina Collin County TX Comments: This is a proposed master-planned development which is be frontages. The 50' lots are contracted with 66 lots to Highland Homes of	In-Contract al of 116 lots. Dec-22 In-Contract leing placed intend 66 lots to 1 Mar-22	\$70,000 \$ a Public Imp David Weekley \$ 70,000	6,000 0.14 rovement Dist. Homes at the 6,000	50 rict. Phase 1 is same contract	ISD. Home prices are projected to rai Development Agreement planned to be developed with 357 I t terms. Lots are located in the Celino	\$1,400 \$1,400 fots with 40', n ISD.	\$11.67 \$10,000 to			
	North side of Crutchfield Drive, east of FM-1385 Celina Denton County TX Comments: Phases 8A and 8B are proposed to be developed with a tot \$300,000 in these phases. Parks at Wilson Creek - 50' Lots East/West sides of Roseland Parkway, north of Future Collin County Outer Loop Celina Collin County TX Comments: This is a proposed master-planned development which is be frontages. The 50' lots are contracted with 66 lots to Highland Homes of Cambridge Crossing - 50' Lots Northeast quadrant of Legacy Drive and Punk Carter Parkway	In-Contract al of 116 lots. Dec-22 In-Contract leing placed intend 66 lots to 1 Mar-22	\$70,000 \$ a Public Imp David Weekley \$ 70,000	6,000 0.14 rovement Dist. Homes at the 6,000	50 rict. Phase 1 is same contract	ISD. Home prices are projected to rai Development Agreement planned to be developed with 357 I t terms. Lots are located in the Celino	\$1,400 \$1,400 fots with 40', n ISD.	\$11.67 \$10,000 to			
	North side of Crutchfield Drive, east of FM-1385 Celina Denton County TX Comments: Phases 8A and 8B are proposed to be developed with a tot \$300,000 in these phases. Parks at Wilson Creek - 50' Lots East/West sides of Roseland Parkway, north of Future Collin County Outer Loop Celina Collin County TX Comments: This is a proposed master-planned development which is be frontages. The 50' lots are contracted with 66 lots to Highland Homes of Cambridge Crossing - 50' Lots Northeast quadrant of Legacy Drive and Punk Carter Parkway Celina	In-Contract al of 116 lots. Dec-22 In-Contract leing placed intend 66 lots to 1 Mar-22	\$70,000 \$ a Public Imp David Weekley \$ 70,000	6,000 0.14 rovement Dist. Homes at the 6,000	50 rict. Phase 1 is same contract	ISD. Home prices are projected to rai Development Agreement planned to be developed with 357 I t terms. Lots are located in the Celino	\$1,400 \$1,400 fots with 40', n ISD.	\$11.67 \$10,000 to			
	North side of Crutchfield Drive, east of FM-1385 Celina Denton County TX Comments: Phases 8A and 8B are proposed to be developed with a tot \$3300,000 in these phases. Parks at Wilson Creek - 50' Lots East/West sides of Roseland Parkway, north of Future Collin County Outer Loop Celina Collin County TX Comments: This is a proposed master-planned development which is be frontages. The 50' lots are contracted with 66 lots to Highland Homes of Cambridge Crossing - 50' Lots Northeast quadrant of Legacy Drive and Punk Carter Parkway Celina Collin County	In-Contract ol of 116 lots. Dec-22 In-Contract leing placed intend 66 lots to 1 Mar-22 In-Contract	\$70,000 \$ a Public Imp David Weekley \$ 70,000	6,000 0.14 rovement Dist Homes at the 6,000 0.14	50 frict. Phase 1 is a same contract	Development Agreement planned to be developed with 357 terms. Lots are located in the Celinal Planned Development	\$1,400 \$1,400 fots with 40', n ISD.	\$11.67 \$10,000 to			
	North side of Crutchfield Drive, east of FM-1385 Celina Denton County TX Comments: Phases 8A and 8B are proposed to be developed with a tot \$330,000 in these phases. Parks at Wilson Creek - 50' Lots East/West sides of Roseland Parkway, north of Future Collin County Outer Loop Celina Collin County TX Comments: This is a proposed master-planned development which is bi frontages. The 50' lots are contracted with 66 lots to Highland Homes of Cambridge Crossing - 50' Lots Northeast quadrant of Legacy Drive and Punk Carter Parkway Celina Collin County TX	In-Contract ol of 116 lots. Dec-22 In-Contract leing placed intend 66 lots to 1 Mar-22 In-Contract	\$70,000 \$ a Public Imp David Weekley \$ 70,000	6,000 0.14 rovement Dist Homes at the 6,000 0.14	50 frict. Phase 1 is a same contract	Development Agreement planned to be developed with 357 terms. Lots are located in the Celinal Planned Development	\$1,400 \$1,400 fots with 40', n ISD.	\$11.67 \$10,000 to			
	North side of Crutchfield Drive, east of FM-1385 Celina Denton County TX Comments: Phases 8A and 8B are proposed to be developed with a tot \$300,000 in these phases. Parks at Wilson Creek - 50' Lots East/West sides of Roseland Parkway, north of Future Collin County Outer Loop Celina Collin County TX Comments: This is a proposed master-planned development which is be frontages. The 50' lots are contracted with 66 lots to Highland Homes of Cambridge Crossing - 50' Lots Northeast quadrant of Legacy Drive and Punk Carter Parkway Celina Collin County TX Comments: This is a new phase currently under construction in this mass	In-Contract ol of 116 lots. Dec-22 In-Contract leing placed intend 66 lots to 1 Mar-22 In-Contract	\$70,000 \$ a Public Imp David Weekley \$ 70,000	ent is located of 6,000 0.14 covernent Dist Homes at the 6,000 0.14 covernent Dist Lots opment. Lots	50 sirict. Phase 1 is same contractory 50 are located in	ISD. Home prices are projected to raid Development Agreement planned to be developed with 357 is terms. Lots are located in the Celino Planned Development the Celina ISD.	\$1,400 \$1,400 fots with 40', n ISD.	\$11.67			

Comparable Land Sales Map – 50 Foot Lots





Sale 1 Lilyana, Phase 3 - 50' Lots



Sale 3
The Homestead at Ownsby Farms, Phase 1 - 50' Lots



Sale 5 Sutton Fields II, Proposed Phases 8A & 8B - 50' Lo



Sale 2 Bluewood, Phase 4 - 50' Lots



Sale 4 Creeks of Legacy West, Phase 2 - 50' Lots



Sale 6 Parks at Wilson Creek - 50' Lots



Sale 7 Cambridge Crossing - 50' Lots

Adjustment Factors

The sales are compared to the subject and adjusted to account for material differences that affect value. Adjustments are considered for the following factors, in the sequence shown below.

Adjustment Factor	Accounts For	Comments
Effective Sale Price	Atypical economics of a transaction, such as demolition cost or expenditures by buyer at time of purchase.	No adjustments warranted.
Real Property Rights	Fee simple, leased fee, leasehold, partial interest, etc.	No adjustments warranted.
Financing Terms	Seller financing, or assumption of existing financing, at non-market terms.	No adjustments warranted.
Conditions of Sale	Extraordinary motivation of buyer or seller, assemblage, forced sale.	No adjustments warranted.
Market Conditions	Changes in the economic environment over time that affect the appreciation and depreciation of real estate.	An annual upward adjustment of 6.0% was applied to each sale for improving economic conditions.
Location	Market or submarket area influences on sale price; surrounding land use influences.	No adjustments warranted.
Access/Exposure	Convenience to transportation facilities; ease of site access; visibility; traffic counts.	No adjustments warranted.
Size	Inverse relationship that often exists between parcel size and unit value.	No adjustments warranted.
Shape and Topography	Primary physical factors that affect the utility of a site for its highest and best use.	No adjustments warranted.
Zoning	Government regulations that affect the types and intensities of uses allowable on a site.	No adjustments warranted.
Entitlements	The specific level of governmental approvals attained pertaining to development of a site.	No adjustments warranted.

Adjustments Summary

The sales are compared to the subject and adjusted to account for material differences that affect value. The following table summarizes the adjustments applied to each sale.

	Subject	Comparable 1	Comparable 2	Comparable 3	Comparable 4	Comparable 5	Comparable 6	Comparable 7
Name	Dynavest Parcel 13	Lilyana, Phase 3 -	Bluewood, Phase 4	The Homestead at	Creeks of Legacy	Sutton Fields II,	Parks at Wilson	Cambridge
	and Parcel 14	50' Lots	- 50' Lots	Ownsby Farms,	West, Phase 2 - 50'	Proposed Phases	Creek - 50' Lots	Crossing - 50' Lots
				Phase 1 - 50' Lots	Lots	8A & 8B - 50' Lo		
Address	East side of the	North side of Ladys	North side of	West side of John	Northwest of	North side of	East/West sides of	Northeast
	Dallas North	Mantle Way, north	Cobalt Drive, north	Campbell Trail,	Frontier Parkway	Crutchfield Drive,	Roseland Parkway,	quadrant of Legac
	Tollway, north of	of Frontier	of Ownsby	west of SH-289	and Legacy Drive	east of FM-1385	north of Future	Drive and Punk
	proposed G. A.	Parkway	Parkway	(Preston Road)			Collin County	Carter Parkway
	Moore Parkway						Outer Loop	
City	Celina	Celina	Celina	Celina	Celina	Celina	Celina	Celina
County	Collin	Collin	Collin	Collin	Denton	Denton	Collin	Collin
State	Texas	TX	TX	TX	TΧ	TX	ΤX	TX
Sale Date		Jun-21	Feb-21	Jan-20	Aug-20	Oct-21	Dec-22	Mar-22
Sale Status		Closed	Closed	Closed	Closed	In-Contract	In-Contract	In-Contract
Sale Price		\$72,670	\$63,750	\$65,819	\$70,000	\$60,000	\$70,000	\$70,000
Square Feet	6,250	6,250	5,750	6,000	6,000	5,750	6,000	6,000
Number of Front Footages	50	50	50	50	50	50	50	50
Price per Front Footage		\$1,453	\$1,275	\$1,316	\$1,400	\$1,200	\$1,400	\$1,400
Property Rights		Fee Simple	Fee Simple	Fee Simple	Fee Simple	Fee Simple	Fee Simple	Fee Simple
% Adjustment		-	-	-	-	-	_	-
Financing Terms		Cash to seller	Cash to seller	Cash to seller	Cash to seller	Cash to seller	Cash to seller	Cash to seller
% Adjustment		-	-	-	-	-	_	-
Conditions of Sale								
% Adjustment		-	-	-	-	-	_	-
Market Conditions	7/1/2023	Jun-21	Feb-21	Jan-20	Aug-20	Oct-21	Dec-22	Mar-22
Annual % Adjustment	6%	12%	14%	21%	17%	10%	3%	8%
Cumulative Adjusted Price		\$1,628	\$1,454	\$1,593	\$1,638	\$1,320	\$1,442	\$1,512
Location		-	-	-	-	-	-	-
Access/Exposure		-	-	-	-	-	-	-
Size		-	-	<u> </u> -	-	-	_	-
Shape and Topography		-	-	-	-	-	-	-
Zoning		-	-	_	-	-	_	-
Net \$ Adjustment		\$0.00	\$0.00	\$0.00	\$0.00	\$0.00	\$0.00	\$0.00
Net % Adjustment		0%	0%	0%	0%	0%	0%	0%
Final Adjusted Price		\$1,628	\$1,454	\$1,593	\$1,638	\$1,320	\$1,442	\$1,512
Overall Adjustment		12%	14%	21%	17%	10%	3%	8%

Range of Adjusted Prices	\$1,320 - \$1,638
Average	\$1,512
Indicated Value	\$1,550

Land Value Conclusion – 50 Foot Lots

Prior to adjustments, the sales ranged from \$1,200 - \$1,453 per front footage. After adjustments, the sales range is \$1,332 - \$1,638 per front footage with an overall average of \$1,514 per front footage. We give equal weight to all the sales and arrive at a value conclusion per 50' lot as of July 1, 2023 as follows:

Lot Value Conclusion	
Indicated Value per Front Footage	\$1,550
Subject Front Footages	50_
Indicated Value	\$77,500

60 Foot Lots (60' x 125'; 7,500 SF)

To apply the sales comparison approach to the 60 Foot Lots, the research focused on transactions within the following parameters:

• Location: Surrounding submarket areas

• Size: 60' frontage lots

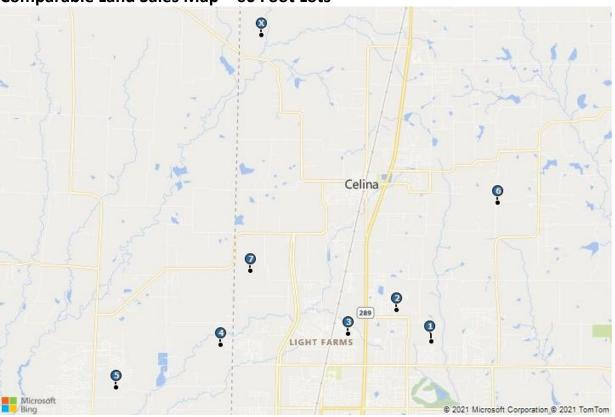
• Use: Single-family residential

• Transaction Date: June 2020 to present

For this analysis, price per front footage is used as the appropriate unit of comparison. The most relevant sales are summarized in the following table.

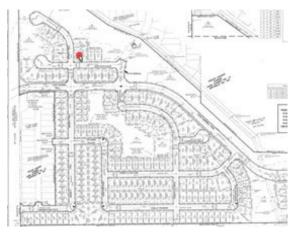
		Sale								
lo. I	Name/Address	Date;	Cala Daias	SF;	Front	7	\$/Front	\$/SF Land		
	Lilyana, Phase 2A-2 - 60' Lots	Status Jul-21	\$87,065	7,200	Footage 60	Zoning Development Agreement -	\$1,451	\$12.09		
	North side of Daisy Corner Drive, west of Wells Road (CR-84)	Closed	\$67,005	0.17	00	Wells South PID	71,431	J12.0.		
	Celina	Closed		0.17		Wells South FID				
	Collin County									
	TX									
	Comments: Lots in this master-planned residential development are loca	ated in the city	of Celina, an	d are within th	e Prosper ISD.	Home prices are ranging from	m \$439,000	to \$533		
	Bluewood, Phase 4 - 60' Lots	Feb-21	\$75,000	6,900	60	Wells North Public	\$1,250	\$10.8		
-	North side of Cobalt Drive, north of Ownsby Parkway	Closed		0.16		Improvement District				
(Celina					·				
(Collin County									
	TX									
-	Comments: Lots in Phase 4 are located in the Wells North PID and are w	ithin the Celir	a ISD. Home p	rices are rang	ing from \$349	9,000 - \$505,000.				
-	The Homestead at Ownsby Farms, Phase 1 - 60' Lots	Jun-20	\$80,948	7,200	60	Planned Development	\$1,349	\$11.24		
١	West side of John Campbell Trail, west of SH-289 (Preston Road)	Closed		0.17						
(Celina									
(Collin County									
	TX									
	Comments: Lots in this development are located in the Celina ISD. Home	prices are rai	nging from \$3	00,000 to \$40	0,000. The de	velopment is located in the O	wnsby Farm	s PID.		
(Creeks of Legacy West, Phase 2 - 60' Lots	Aug-20	\$78,000	7,200	60	Planned Development	\$1,300	\$10.8		
	Northwest of Frontier Parkway and Legacy Drive	Closed		0.17						
	Celina									
	Denton County									
	TX									
	Comments: Phase 2 was recently completed in July 2020. Lots are locate									
		· · · · · · · · ·								
	Sutton Fields II, Proposed Phases 8A & 8B (60' Lot	Oct-21	\$72,000	6,900	ging from \$31 60	Planned Development	\$1,200	\$10.4		
;	Sutton Fields II, Proposed Phases 8A & 8B (60' Lot North side of Crutchfield Drive, east of FM-1385	· · · · · · · · ·					\$1,200	\$10.4		
:	Sutton Fields II, Proposed Phases 8A & 8B (60' Lot North side of Crutchfield Drive, east of FM-1385 Celina	Oct-21		6,900			\$1,200	\$10.4		
:	Sutton Fields II, Proposed Phases 8A & 8B (60' Lot North side of Crutchfield Drive, east of FM-1385 Celina Denton County	Oct-21		6,900			\$1,200	\$10.4		
	Sutton Fields II, Proposed Phases 8A & 8B (60' Lot North side of Crutchfield Drive, east of FM-1385 Celina Denton County TX	Oct-21 In-Contract	\$72,000	6,900 0.16	60	Planned Development	\$1,200	\$10.4		
1	Sutton Fields II, Proposed Phases 8A & 8B (60' Lot North side of Crutchfield Drive, east of FM-1385 Celina Denton County TX Comments: Lots in these proposed phases are located in the Prosper ISD	Oct-21 In-Contract	\$72,000 are projected	6,900 0.16 to range from	60 \$288,000 to	Planned Development \$360,000.				
1	Sutton Fields II, Proposed Phases 8A & 8B (60' Lot North side of Crutchfield Drive, east of FM-1385 Celina Denton County TX Comments: Lots in these proposed phases are located in the Prosper ISD Parks at Wilson Creek - 60' Lots	Oct-21 In-Contract O. Home prices Dec-22	\$72,000	6,900 0.16 to range from 7,800	60	Planned Development	\$1,200			
1	Sutton Fields II, Proposed Phases 8A & 8B (60' Lot North side of Crutchfield Drive, east of FM-1385 Celina Denton County TX Comments: Lots in these proposed phases are located in the Prosper ISE Parks at Wilson Creek - 60' Lots East/West sides of Roseland Parkway, north of Future Collin County	Oct-21 In-Contract O. Home prices Dec-22	\$72,000 are projected	6,900 0.16 to range from	60 \$288,000 to	Planned Development \$360,000.				
	Sutton Fields II, Proposed Phases 8A & 8B (60' Lot North side of Crutchfield Drive, east of FM-1385 Celina Denton County TX Comments: Lots in these proposed phases are located in the Prosper ISD Parks at Wilson Creek - 60' Lots East/West sides of Roseland Parkway, north of Future Collin County Outer Loop	Oct-21 In-Contract O. Home prices Dec-22	\$72,000 are projected	6,900 0.16 to range from 7,800	60 \$288,000 to	Planned Development \$360,000.				
	Sutton Fields II, Proposed Phases 8A & 8B (60' Lot North side of Crutchfield Drive, east of FM-1385 Celina Denton County TX Comments: Lots in these proposed phases are located in the Prosper ISC Parks at Wilson Creek - 60' Lots East/West sides of Roseland Parkway, north of Future Collin County Outer Loop Celina	Oct-21 In-Contract O. Home prices Dec-22	\$72,000 are projected	6,900 0.16 to range from 7,800	60 \$288,000 to	Planned Development \$360,000.				
	Sutton Fields II, Proposed Phases 8A & 8B (60' Lot North side of Crutchfield Drive, east of FM-1385 Celina Denton County TX Comments: Lots in these proposed phases are located in the Prosper ISC Parks at Wilson Creek - 60' Lots East/West sides of Roseland Parkway, north of Future Collin County Outer Loop Celina Collin County	Oct-21 In-Contract O. Home prices Dec-22	\$72,000 are projected	6,900 0.16 to range from 7,800	60 \$288,000 to	Planned Development \$360,000.		\$10.4		
	Sutton Fields II, Proposed Phases 8A & 8B (60' Lot North side of Crutchfield Drive, east of FM-1385 Celina Denton County TX Comments: Lots in these proposed phases are located in the Prosper ISC Parks at Wilson Creek - 60' Lots East/West sides of Roseland Parkway, north of Future Collin County Outer Loop Cellina Collin County TX	Oct-21 In-Contract D. Home prices Dec-22 In-Contract	\$72,000 are projected \$84,000	6,900 0.16 to range from 7,800 0.18	60 \$288,000 to .	Planned Development \$360,000. Development Agreement	\$1,400	\$10.7		
	Sutton Fields II, Proposed Phases 8A & 8B (60' Lot North side of Crutchfield Drive, east of FM-1385 Celina Denton County TX Comments: Lots in these proposed phases are located in the Prosper ISE Parks at Wilson Creek - 60' Lots East/West sides of Roseland Parkway, north of Future Collin County Outer Loop Celina Collin County TX Comments: This is a proposed master-planned development which is be	Oct-21 In-Contract D. Home prices Dec-22 In-Contract	\$72,000 are projected \$84,000	6,900 0.16 to range from 7,800 0.18	60 \$288,000 to 60	Planned Development \$360,000. Development Agreement s planned to be developed wi	\$1,400 th 357 lots v	\$10.7 vith 40',		
	Sutton Fields II, Proposed Phases 8A & 8B (60' Lot North side of Crutchfield Drive, east of FM-1385 Celina Denton County TX Comments: Lots in these proposed phases are located in the Prosper ISD Parks at Wilson Creek - 60' Lots East/West sides of Roseland Parkway, north of Future Collin County Outer Loop Celina Collin County TX Comments: This is a proposed master-planned development which is be and 60' frontages. The 60' lots are contracted with 49 lots to Perry Hom	Oct-21 In-Contract D. Home prices Dec-22 In-Contract In-Contract oring placed interest and 50 lot	\$72,000 are projected \$84,000 o a Public Imp	6,900 0.16 to range from 7,800 0.18	\$288,000 to 60	Planned Development \$360,000. Development Agreement s planned to be developed wi ct terms. Lots are located in th	\$1,400 th 357 lots were Celina ISD	\$10.7 vith 40',		
	Sutton Fields II, Proposed Phases 8A & 8B (60' Lot North side of Crutchfield Drive, east of FM-1385 Celina Denton County TX Comments: Lots in these proposed phases are located in the Prosper ISE Parks at Wilson Creek - 60' Lots East/West sides of Roseland Parkway, north of Future Collin County Outer Loop Celina Collin County TX Comments: This is a proposed master-planned development which is be and 60' frontages. The 60' lots are contracted with 49 lots to Perry Home Cambridge Crossing - 60' Lots	Oct-21 In-Contract D. Home prices Dec-22 In-Contract In-Contract Displaced into the sea and 50 lot. Mar-22	\$72,000 are projected \$84,000	6,900 0.16 to range from 7,800 0.18	60 \$288,000 to 60	Planned Development \$360,000. Development Agreement s planned to be developed wi	\$1,400 th 357 lots v	\$10.7 vith 40',		
	Sutton Fields II, Proposed Phases 8A & 8B (60' Lot North side of Crutchfield Drive, east of FM-1385 Celina Denton County TX Comments: Lots in these proposed phases are located in the Prosper ISD Parks at Wilson Creek - 60' Lots East/West sides of Roseland Parkway, north of Future Collin County Outer Loop Celina Collin County TX Comments: This is a proposed master-planned development which is be and 60' frontages. The 60' lots are contracted with 49 lots to Perry Hom Cambridge Crossing - 60' Lots Northeast quadrant of Legacy Drive and Punk Carter Parkway	Oct-21 In-Contract D. Home prices Dec-22 In-Contract In-Contract oring placed interest and 50 lot	\$72,000 are projected \$84,000 o a Public Imp	6,900 0.16 to range from 7,800 0.18	\$288,000 to 60	Planned Development \$360,000. Development Agreement s planned to be developed wi ct terms. Lots are located in th	\$1,400 th 357 lots were Celina ISD	\$10.7 vith 40',		
	Sutton Fields II, Proposed Phases 8A & 8B (60' Lot North side of Crutchfield Drive, east of FM-1385 Celina Denton County TX Comments: Lots in these proposed phases are located in the Prosper ISE Parks at Wilson Creek - 60' Lots East/West sides of Roseland Parkway, north of Future Collin County Outer Loop Celina Collin County TX Comments: This is a proposed master-planned development which is be and 60' frontages. The 60' lots are contracted with 49 lots to Perry Hom Cambridge Crossing - 60' Lots Northeast quadrant of Legacy Drive and Punk Carter Parkway Celina	Oct-21 In-Contract D. Home prices Dec-22 In-Contract In-Contract Displaced into the sea and 50 lot. Mar-22	\$72,000 are projected \$84,000 o a Public Imp	6,900 0.16 to range from 7,800 0.18	\$288,000 to 60	Planned Development \$360,000. Development Agreement s planned to be developed wi ct terms. Lots are located in th	\$1,400 th 357 lots were Celina ISD	\$10.7 vith 40',		
	Sutton Fields II, Proposed Phases 8A & 8B (60' Lot North side of Crutchfield Drive, east of FM-1385 Celina Denton County TX Comments: Lots in these proposed phases are located in the Prosper ISC Parks at Wilson Creek - 60' Lots East/West sides of Roseland Parkway, north of Future Collin County Outer Loop Celina Collin County TX Comments: This is a proposed master-planned development which is be and 60' frontages. The 60' lots are contracted with 49 lots to Perny Home Cambridge Crossing - 60' Lots Northeast quadrant of Legacy Drive and Punk Carter Parkway Celina Collin County	Oct-21 In-Contract D. Home prices Dec-22 In-Contract In-Contract Displaced into the sea and 50 lot. Mar-22	\$72,000 are projected \$84,000 o a Public Imp	6,900 0.16 to range from 7,800 0.18	\$288,000 to 60	Planned Development \$360,000. Development Agreement s planned to be developed wi ct terms. Lots are located in th	\$1,400 th 357 lots were Celina ISD	\$10.7 \$10.7 vith 40',		
	Sutton Fields II, Proposed Phases 8A & 8B (60' Lot North side of Crutchfield Drive, east of FM-1385 Celina Denton County TX Comments: Lots in these proposed phases are located in the Prosper ISC Parks at Wilson Creek - 60' Lots East/West sides of Roseland Parkway, north of Future Collin County Outer Loop Celina Collin County TX Comments: This is a proposed master-planned development which is be and 60' frontages. The 60' lots are contracted with 49 lots to Perry Hom Cambridge Crossing - 60' Lots Northeast quadrant of Legacy Drive and Punk Carter Parkway Celina Collin County TX	Oct-21 In-Contract D. Home prices Dec-22 In-Contract In g placed interest and 50 lot Mar-22 In-Contract	\$72,000 are projected \$84,000 o a Public Imps to Traditiona \$84,000	6,900 0.16 to range from 7,800 0.18 rovement Dist 1 Homes at the 7,800 0.18	\$288,000 to . 60 crict. Phase 1 is a same contract	Flanned Development \$3360,000. Development Agreement s planned to be developed wi ct terms. Lots are located in th Planned Development	\$1,400 th 357 lots were Celina ISD	\$10.7 vith 40',		
	Sutton Fields II, Proposed Phases 8A & 8B (60' Lot North side of Crutchfield Drive, east of FM-1385 Celina Denton County TX Comments: Lots in these proposed phases are located in the Prosper ISC Parks at Wilson Creek - 60' Lots East/West sides of Roseland Parkway, north of Future Collin County Outer Loop Celina Collin County TX Comments: This is a proposed master-planned development which is be and 60' frontages. The 60' lots are contracted with 49 lots to Perry Hom Cambridge Crossing - 60' Lots Northeast quadrant of Legacy Drive and Punk Carter Parkway Celina Collin County TX Comments: This is a new phase currently under construction in this mas	Oct-21 In-Contract D. Home prices Dec-22 In-Contract In g placed interest and 50 lot Mar-22 In-Contract	\$72,000 are projected \$84,000 o a Public Imps to Traditiona \$84,000	to range from 7,800 0.18 rovement Dist 1 Homes at the 7,800 0.18	\$288,000 to60 crict. Phase 1 is a same contract. 60	Planned Development \$360,000. Development Agreement s planned to be developed wi ct terms. Lots are located in th Planned Development	\$1,400 th 357 lots were Celina ISD	\$10.7 vith 40',		
	Sutton Fields II, Proposed Phases 8A & 8B (60' Lot North side of Crutchfield Drive, east of FM-1385 Celina Denton County TX Comments: Lots in these proposed phases are located in the Prosper ISC Parks at Wilson Creek - 60' Lots East/West sides of Roseland Parkway, north of Future Collin County Outer Loop Celina Collin County TX Comments: This is a proposed master-planned development which is be and 60' frontages. The 60' lots are contracted with 49 lots to Perry Hom Cambridge Crossing - 60' Lots Northeast quadrant of Legacy Drive and Punk Carter Parkway Celina Collin County TX	Oct-21 In-Contract D. Home prices Dec-22 In-Contract In g placed interest and 50 lot Mar-22 In-Contract	\$72,000 are projected \$84,000 o a Public Imps to Traditiona \$84,000	6,900 0.16 to range from 7,800 0.18 rovement Dist 1 Homes at the 7,800 0.18	\$288,000 to . 60 crict. Phase 1 is a same contract	Flanned Development \$3360,000. Development Agreement s planned to be developed wi ct terms. Lots are located in th Planned Development	\$1,400 th 357 lots were Celina ISD	\$10.7 vith 40',		







Sale 1 Lilyana, Phase 2A-2 - 60' Lots



Sale 3
The Homestead at Ownsby Farms, Phase 1 - 60' Lots



Sale 5 Sutton Fields II, Proposed Phases 8A & 8B (60' Lot



Sale 2 Bluewood, Phase 4 - 60' Lots



Sale 4 Creeks of Legacy West, Phase 2 - 60' Lots



Sale 6 Parks at Wilson Creek - 60' Lots



Sale 7 Cambridge Crossing - 60' Lots

Adjustment Factors

The sales are compared to the subject and adjusted to account for material differences that affect value. Adjustments are considered for the following factors, in the sequence shown below.

Adjustment Factor	Accounts For	Comments
Effective Sale Price	Atypical economics of a transaction, such as demolition cost or expenditures by buyer at time of purchase.	No adjustments warranted.
Real Property Rights	Fee simple, leased fee, leasehold, partial interest, etc.	No adjustments warranted.
Financing Terms	Seller financing, or assumption of existing financing, at non-market terms.	No adjustments warranted.
Conditions of Sale	Extraordinary motivation of buyer or seller, assemblage, forced sale.	No adjustments warranted.
Market Conditions	Changes in the economic environment over time that affect the appreciation and depreciation of real estate.	An annual upward adjustment of 6.0% was applied to each sale for improving economic conditions.
Location	Market or submarket area influences on sale price; surrounding land use influences.	No adjustments warranted.
Access/Exposure	Convenience to transportation facilities; ease of site access; visibility; traffic counts.	No adjustments warranted.
Size	Inverse relationship that often exists between parcel size and unit value.	No adjustments warranted.
Shape and Topography	Primary physical factors that affect the utility of a site for its highest and best use.	No adjustments warranted.
Zoning	Government regulations that affect the types and intensities of uses allowable on a site.	No adjustments warranted.
Entitlements	The specific level of governmental approvals attained pertaining to development of a site.	No adjustments warranted.

Adjustments Summary

The sales are compared to the subject and adjusted to account for material differences that affect value. The following table summarizes the adjustments applied to each sale.

	Subject	Comparable 1	Comparable 2	Comparable 3	Comparable 4	Comparable 5	Comparable 6	Comparable 7
Name	Dynavest Parcel 13	Lilyana, Phase 2A-	Bluewood, Phase 4	The Homestead at	Creeks of Legacy	Sutton Fields II,	Parks at Wilson	Cambridge
	and Parcel 14	2 - 60' Lots	- 60' Lots	Ownsby Farms,	West, Phase 2 - 60'	Proposed Phases	Creek - 60' Lots	Crossing - 60' Lot
				Phase 1 - 60' Lots	Lots	8A & 8B (60' Lot		
Address	East side of the	North side of Daisy	North side of	West side of John	Northwest of	North side of	East/West sides of	Northeast
	Dallas North	Corner Drive, west	Cobalt Drive, north	Campbell Trail,	Frontier Parkway	Crutchfield Drive,	Roseland Parkway,	quadrant of Legac
	Tollway, north of	of Wells Road (CR-	of Ownsby	west of SH-289	and Legacy Drive	east of FM-1385	north of Future	Drive and Punk
	proposed G. A.	84)	Parkway	(Preston Road)			Collin County	Carter Parkway
	Moore Parkway						Outer Loop	
City	Celina	Celina	Celina	Celina	Celina	Celina	Celina	Celina
County	Collin	Collin	Collin	Collin	Denton	Denton	Collin	Collin
State	Texas	TX	TX	TX	TX	TX	TX	TX
Sale Date		Jul-21	Feb-21	Jun-20	Aug-20	Oct-21	Dec-22	Mar-22
Sale Status		Closed	Closed	Closed	Closed	In-Contract	In-Contract	In-Contract
Sale Price		\$87,065	\$75,000	\$80,948	\$78,000	\$72,000	\$84,000	\$84,000
Square Feet	7,500	7,200	6,900	7,200	7,200	6,900	7,800	7,800
Number of Front Footages	60	60	60	60	60	60	60	60
Price per Front Footage		\$1,451	\$1,250	\$1,349	\$1,300	\$1,200	\$1,400	\$1,400
Property Rights		Fee Simple	Fee Simple	Fee Simple	Fee Simple	Fee Simple	Fee Simple	Fee Simple
% Adjustment		-	_	-	-	_	_	_
Financing Terms		Cash to seller	Cash to seller	Cash to seller	Cash to seller	Cash to seller	Cash to seller	Cash to seller
% Adjustment		-	_	-	-	_	_	_
Conditions of Sale								
% Adjustment		-	_	-	-	_	-	_
Market Conditions	7/1/2023	Jul-21	Feb-21	Jun-20	Aug-20	Oct-21	Dec-22	Mar-22
Annual % Adjustment	6%	12%	14%	18%	17%	10%	3%	8%
Cumulative Adjusted Price		\$1,625	\$1,425	\$1,592	\$1,521	\$1,320	\$1,442	\$1,512
Location		-	-	 -	-	-	-	-
Access/Exposure		-	-	-	-	_	-	_
Size		-	-	-	-	_	_	-
Shape and Topography		-	-	-	-	_	_	-
Zoning		_	_	_	_	_	_	_
Net \$ Adjustment		\$0.00	\$0.00	\$0.00	\$0.00	\$0.00	\$0.00	\$0.00
Net % Adjustment		0%	0%	0%	0%	0%	0%	0%
Final Adjusted Price		\$1,625	\$1,425	\$1,592	\$1,521	\$1,320	\$1,442	\$1,512
Overall Adjustment		12%	14%	18%	17%	10%	3%	8%
			•		_		•	•
Range of Adjusted Prices		\$1,320 - \$1,625			_			
Average	\$1,491							

Range of Adjusted Prices	\$1,320 - \$1,625
Average	\$1,491
Indicated Value	\$1,550

Land Value Conclusion - 60 Foot Lots

Prior to adjustments, the sales ranged from \$1,200 - \$1,451 per front footage. After adjustments, the sales ranged from \$1,320 - \$1,625 per front footage. We give equal weight to all the sales and arrive at a value conclusion per 60' lot as of July 1, 2023 as follows:

Lot Value Conclusion	
Indicated Value per Front Footage	\$1,550
Subject Front Footages	60
Indicated Value	\$93,000

Summary of Land Values

Based on the previous analyses, the individual values are summarized as follows:

Summary of Land Values											
	Unit of		Indicated	Indicated	_						
Parcel	Comparison	Units	Unit Value	Value	Rounded						
Parcel 13, Phase 2 (Paper Lots)	Paper Lots	399	\$24,500	\$9,775,500	\$9,780,000						
Parcel 13, Phase 3 (Paper Lots)	Paper Lots	396	\$24,500	\$9,702,000	\$9,700,000						
40 Foot Lots	Front Footages	40	\$1,550.00	\$62,000	\$62,000						
50 Foot Lots	Front Footages	50	\$1,550.00	\$77,500	\$77,500						
60 Foot Lots	Front Footages	60	\$1,550.00	\$93,000	\$93,000						

Cumulative Retail Lot Values

Following is the calculation for the total cumulative retail lot value for the subject's 421 proposed lots within Legacy Hills, Parcel 13, Phase 1A and the 192 proposed lots within Legacy Hills, Parcel 14, Phase 1B. It is noted that these values represent a summation of the individual retail lot value opinions and should not be construed as the value as if sold in a single transaction.

Phase 1A

As shown in the following exhibit, the total cumulative retail lot value equates to \$32,317,500 or an overall average of \$76,764/lot for lots in Phase 1A.

Cumulative Retail Lot Value Calculation - Phase 1A									
Total Lots	Typical Lot Dimension	Average Price/Lot	Price/FF	Total Cumulative Retail Value					
114	40' x 115'	\$62,000	\$1,550	\$7,068,000					
213	50' x 125'	\$77,500	\$1,550	\$16,507,500					
94	60' x 125'	\$93,000	\$1,550	\$8,742,000					
421		\$76,764		\$32,317,500					

Phase 1B

As shown in the following exhibit, the total cumulative retail lot value equates to \$11,904,000 or an average of \$62,000/lot for lots in Phase 1B.

Cumulative	Cumulative Retail Lot Value Calculation - Phase 1B									
Total Lots	Total Lots Typical Lot Dimension Average Price/Lot Price/FF Total Cumulative Retail Value									
192	40' x 115'	\$62,000	\$1,550	\$11,904,000						

Summary of Net/Gross Value Conclusion

The preceding value was based on a retail sale of small batches of lots (less than 20 lots at a time). However, frequently entire subdivisions are sold to builders, or other investors, at a discount. These builders will then warehouse the land themselves, or the investors will resell the lots to builders over a longer-term takedown schedule. Thus, to determine the appropriate discount for the subject, we have assembled a number of bulk sales of other developed subdivision lots located throughout North Texas. The comparables presented represent the bulk sale of developed lots to homebuilders and/or investors. As shown below, the discount for the sales presented ranged from 3.9% to 18.6% of the retail value from 2019 - 2021. Thus, the discounts for bulk lot sales appear to be decreasing in many submarket areas. As such, comparable bulk sales are limited in all submarkets in the Dallas /Fort Worth area indicating a strengthening economy and builders willing to pay retail lot prices.

Our bulk sale comparables from 2019 - 2021 are listed in the following summary table.

Bulk Lot Sale Summary							
Subdivision	Date of Sale	Total Lots	Lot Dimensions	Total SF	Bulk Price/Lot	Retail Price/Lot	N/G Ratio
Sutton Fields	Jul-19	100	50' x 115'	5,750	\$50,000	\$61,000	82.0%
Celina		85	60' x 115'	6,900	\$57,000	\$70,000	81.4%
LakePointe	Jul-19	114	50' x 120'	6,000	\$47,500	\$51,000	93.1%
Lavon		109	60' x 120'	7,200	\$54,900	\$58,000	94.7%
Massey Meadows, Ph. 1	19-May	186	70' x 120'	8,400	\$70,000	\$77,000	90.9%
Midlothian							
Ventana, Ph. 2	May-20	62	50' x 120'	6,000	\$60,000	\$66,250	90.6%
Fort Worth							
Inspiration, Ph. 9	Mar-20	125	50' x 120'	6,000	\$76,125	\$79,170	96.1%
St. Paul							
LakePointe, Phase 2	Pending/2021	118	50' x 120'	6,000	\$48,825	\$52,500	93.0%
Lavon, Texas		142	60' x 120'	7,200	\$56,265	\$60,500	93.0%

Source: Developers 2019-2021

Thus, when consideration is given to the subject's projected marketing periods which are summarized as follows, a net to gross sales price ratio (average bulk sale value per lot/average retail sales price per lot) of 88% is deemed appropriate for the subject's Phase 1A lots and 85% for the Phase 1B lots, as proposed:

Phase 1A

40' Lots: 16.3± months 50' Lots – 21.3± months 60' Lots – 13.4± months

Phase 1B

40' Lots - 27.4± months

Net/Gross Value Conclusion

Based upon the preceding, following are out opinions of the net/gross market value for the subject's Phase 1A and Phase 1B lots.

Net/Gross Ratio Market Value Summary							
	Phase 1A	Phase 1B					
Average Lot Value	\$76,764	\$62,000					
Total Lots	421	192					
N/G Ratio %	88%	85%					
Total Market Value (R) Average/Lot	\$28,440,000 \$67,553	\$10,120,000 \$52,708					

Subdivision Development Approach (As Complete)

Having completed the retail valuation section of the assignment, we will now provide an opinion of the market value of the property to a single purchaser, as of this date. Obviously, this value will include a provision for compensating the developer/sponsor, i.e., profit for risk and expenditure of time. This value contemplates that the developer/sponsor of the subject would sell the subject property to another developer who would in turn sell the developed lots on a retail basis. This value represents the concept of market value to a single purchaser as of this date, wherein a portion of the overall real property rights or physical asset would typically be sold to its ultimate users over some future time period. Valuations involving such properties must fully reflect all appropriate deductions and discounts as well as the anticipated cash flows to be derived from the disposition of the asset over time. Appropriate deductions and discounts are considered to be those which reflect all expenses associated with the disposition of the realty, as of the date of completion, as well as the cost of capital and entrepreneurial profit. Entrepreneurial profit is accounted for herein as part of the discount rate. Based on our experience, profit is not expensed as a line item as it is not realized until the project's expenses (including debt) are paid. The various assumptions necessary to complete our Discounted Cash Flow Analysis for the subdivision as complete by July 1, 2023 are discussed in detail in the following paragraphs.

The various assumptions necessary to complete our Discounted Cash Flow Analysis for the developed subject subdivision are discussed in detail in the following paragraphs.

Absorption

As discussed in detail in the "Single-Family Analysis" section of our analysis, we have projected the quarterly absorption for the subject's Phases 1A and 1B as follows:

Phase 1A

Projected Quarterly Absorption Summary - Phase 1A									T	otal Aborp. Period
Lot Type	Jul-23	Oct-23	Jan-24	Apr-24	Jul-24	Oct-24	Jan-25	Apr-25	Lots	(Months±)
40' Lots	21	21	21	21	21	9	0	0	114	16.3
50' Lots	30	30	30	30	30	30	30	3	213	21.3
60' Lots	21	21	21	21	10	0	0	0	94	13.4
Totals	72	72	72	72	61	39	30	3	421	

As shown, the overall absorption for the subject's 421 lots in Phase 1A is estimated to be 16.3± months (40' lots), 21.3 months (50' lots), and 13.4± months (60' lots).

Phase 1B

Projected Quarterly Absorption Summary - Phase 1B Total Aborp. Period												Total Aborp. Period
Lot Type	Jul-23	Oct-23	Jan-24	Apr-24	Jul-24	Oct-24	Jan-25	Apr-25	Oct-25	Jan-26	Lots	(Months±)
40' Lots	21	21	21	21	21	21	21	21	21	3	192	27.4

As shown, the overall absorption for the subject's 192 lots in Phase 1B is estimated to be 27.4± months (40' lots).

Price/Value Increases Over the Sellout Period

An ongoing spike in home sales has reduced home inventories in North Texas to record lows. At the same time, the strong residential price gains that metro Dallas witnessed during the latter half of 2020 has persisted into the 2021. The pandemic is encouraging potential buyers to move from urban apartments to suburban homes with demand driven by strong job creation over the past decade, demographic trends, and significant in-migration from out-of-state buyers. Inflation is expected to make a brief run at the Fed's 2% target in early 2021. A resurgent economy that will benefit industries hurt by the Covid pandemic will help fuel the run. The move may not be sustained; however, due to labor market slack and some prices that will retreat.

Trends in National Inflation and Interest Rates

	U.S. Prime	Increase i	n
Year	Rate	U.S. CPI	Real Rate of Return
2010	3.25%	1.50%	1.75%
2011	3.25%	3.00%	0.25%
2012	3.25%	1.70%	1.55%
2013	3.25%	1.50%	1.75%
2014	3.25%	1.30%	1.95%
2015	3.50%	0.70%	2.80%
2016	3.75%	1.40%	2.35%
2017	4.25%	2.11%	2.14%
2018	5.50%	1.95%	3.55%
2019	4.75%	2.29%	2.46%
2020	3.25%	0.13%	3.12%
06/21	3.25%	3.60%	-0.35%

Source: Federal Reserve Bank of St. Louis, U.S. Financial Data

All increases are compared to previous December figures

As shown in the preceding table, CPI increases ranged from 0.13% to 3.60% from 2010 through June 2021 with 3.25% to 5.50% prime rates resulting in real annual rates of returns ranging from a negative 0.35% to 3.55% (with the most current real rate of return at a negative 0.35%). Thus, the real rates of return are substantially affected with fluctuations in the prime rates and the increases/decreases in the consumer price index. (The increase is calculated relative to the previous year-to-year December index rates).

Historically, in the sales contracts of the volume lot sales in the marketplace, the lot prices are typically adjusted upward at rates ranging from the prime rate (3.25%) to the prime rate plus one percent (annually) up to 8.0%. Thus, for valuation purposes herein, we have estimated an annual appreciation on the sale of the subject units at 6% per year for the subject lots. This is considered reasonable given the supply of available housing product in the area and the historical collection of interest carry/appreciation by developers within the Dallas/Fort Worth and surrounding market areas.

Expenses

<u>Cost of Sales</u> has been estimated at 2.5% of gross sales proceeds for various closing costs and title policies.

<u>Taxes</u> are paid by the developer annually. The estimation of taxes paid per period is based upon the premise that taxes are prorated at closing and are paid in arrears. Therefore, we have deducted taxes based upon the estimated retail market value of the unsold lots. The taxes are prorated in each calendar year based upon the projected sales in each period. Based upon our experience and information gathered from numerous reputable builders/developers and taxing authorities, this methodology and percentage estimate (2.0%) is well founded. Rollback taxes are not deducted herein.

<u>Marketing expense</u> is not included in this analysis as the subject lots are contracted to volume homebuilders who traditionally provide for marketing.

HOA dues are not included as these fees belong to the Homeowner's Association and not to the developer.

Management Expense/Entrepreneurial Coordination/Remuneration: The last major deduction is that for Entrepreneurial (i.e., the developer/sponsor)/coordination talent expenditure. The Dictionary of Real Estate Appraisal defines entrepreneurial profit as a market-derived figure that represents the amount an entrepreneur receives for his or her contribution to a project and risk; the difference between the total cost of a property (cost of development) and its market value (property value after completion), which represents the entrepreneur's compensation for the risk and expertise associated with development. Inasmuch as the discount rate will include a provision for return on the equity investment, this deduction will be for actual time and expenses only.

Typically, the developer will allow a budgeted line item equal to 0.5% to 2.0%, of sales and/or costs, depending on the size of the project, expertise required, and management developmental time involved. Because the site requires planning and development, an expense of 1.0% is deemed appropriate and will be a direct line-item deduction from the gross sales proceeds.

Discount Rate

According to the Dictionary of Real Estate Appraisal, Sixth Addition, Discount Rate is defined as "an interest rate used to convert future payments or receipts into present value. The discount rate may or may not be the same as the internal rate of return (IRR), or yield rate, depending on how it is extracted from the market and/or used in the analysis." Furthermore, Internal Rate of Return (IRR) is defined as "the annualized yield rate or rate of return on capital that is generated or capable of being generated within an investment or portfolio over a period of ownership. The IRR is the rate of discount that makes the net present value of the investment equal to zero. The IRR discounts all returns from the investment, including returns from its reversion, to equal the original capital outlay. This rate is similar to the equity yield rate. As a measure of investment performance, the IRR is the rate of discount that produces a profitability index of one and a net present value of zero. It may be used to measure profitability after income taxes, i.e., the after-tax equity yield rate." In other words, it is a rate of profit (or loss) or a measure of performance. It is literally, an interest rate. The effective interest rate on a real estate investment is the equity investor's IRR. The yield to maturity on a bond is the bond holder's IRR, when the bond is held for its full term. The IRR is the rate of return on capital expressed as a ratio per unit of time; for example, 10% per annum. The discount rate utilized herein is essentially an anticipated IRR for the subject property, as estimated from investment performance realized by market participants. Although the investment vehicle being analyzed herein is real property, competition for investment dollars in other investment media is intense, and the prudent investment manager must carefully consider all options. Because of the element of risk involved in real estate investment versus alternative investment vehicles, the prudent investment manager must compare rates of return. The performance of real estate is dependent upon and could fluctuate with the degree of quality of management, unexpected competition, disasters, or economic cycles, particularly in the subject's market area. Therefore, it entails a greater degree of risk than instruments such as government-backed bonds or fixed-rate mortgages.

Following is a summary of yield comparisons as of April 1, 2021 provided by PwC Real Estate Investor, as published by PricewaterhouseCoopers in Second Quarter 2021.

YIELD.	COM	MPAI	RISON
	001	m (1)	110014

April 1, 2021

	2016 AVERAGE	2017 AVERAGE	2018 AVERAGE	2019 AVERAGE	2020 AVERAGE	2021 JANUARY	2021 APRIL
PwC Yield Indicator (PYI)*	7.70%	7,65%	7.58%	7.47%	7.56%	7,58%	7.52%
Long-Term Mortgages⁵	4.18%	4.59%	4.95%	4.7196	3.95%	4.39%	4.82%
10-Year Treasuries ^c	1.81%	2.37%	2.79%	2.2196	0.97%	0.93%	1.69%
Consumer Price Index Change⁴	1.63%	2.03%	2.50%	1.76%	1.19%	1.83%	8.37%
SPREAD TO PYI (Basis Points)							
Long-Term Mortgages	352	306	263	276	361	319	270
10-Year Treasuries	589	528	479	526	659	665	583
Consumer Price Index Change	607	562	508	571	755	575	(85)

- a. A composite IRR average of all markets surveyed (excluding hotels, development land, self storage, and student housing).
 b. Sounce: Survey, Select Commercial Funding; Commercial Load Direct; conventional funding, 60% to 80% LTV loans; fixed rates; 6- to 30-year terms.
 c. Sounce: Federar Reserve; the annual average change is the mean of the four corresponding quarters.
- d. Source: U.S. Department of Labor; quarterly changes are annualized based on the index change from the prior quarter; the annual average change is the mean of the four corresponding quarters.

One of the more comprehensive surveys of IRR's for real estate investments is performed within the PwC Real Estate Investor Survey, as published by PricewaterhouseCoopers. In its most recent Second Quarter 2021 National Land Yield Study, pretax IRRs for these higher risk properties currently range from 10% to 25%, with an average of 16.7% for mixed-use respondents regarding vacant land, which has a slightly inferior diminishing return asset as the subject - developed residential lots. This average is 110 basis points higher than six months ago (15.6%).



The subject's discount rate should be less than a typical land project, as the value to be determined is for a fully developed project that is available for immediate resale and which will ultimately possess less risk than that of the total development process. Therefore, a "risk-adjusted discount rate" is deemed appropriate herein.

RealtyRates.com in their most recent Second Quarter 2021 "Developer Survey" with First Quarter 2021 data summarizes discount rates for conventionally financed (interest-only interim or construction financing) subdivisions and Planned Development Districts (PUDs) in the State of Texas. Actual Rates are historical rates achieved by survey respondents, while Pro-Forma Rates reflect forward-looking revenue and development costs. Subdivision rates do include provisions for developer's profit, i.e., profit is not treated as a line-item expense.

RealtyRates.com To	m DEVELOP exas - Subo			Quarter 2	2021*	
100	Ac	tual Rate	s	Pro-l	Forma Ra	tes
<u></u>	Min	Max	Avg	Min	Max	Avg
Site-Built Residential	13.69%	32.04%	21.19%	13.14%	30.76%	20.345
-100 Units	13.69%	27.62%	20.24%	13.14%	26.52%	19.435
10 0-500 Units	14.03%	30.38%	21.32%	13.47%	29.17%	20.47%
500+ Units	14.37%	31.76%	21.69%	13.80%	30.49%	20.825
Mixed Use	14.72%	32.04%	21.51%	14.13%	30.76%	20.65%
Manufactured Housing	13.50%	34.06%	22.03%	12.96%	32.70%	21.15%
-100 Units	13.50%	29.62%	21.13%	12.96%	28.43%	20.285
10 0-500 Units	13.84%	32.58%	22.28%	13.29%	31.27%	21.395
500+ Units	14.18%	34.06%	22.67%	13.61%	32.70%	21.765
Business Parks	13.70%	31.56%	20.99%	13.15%	30.30%	20.15%
-100 Acres	13.70%	27.44%	20.16%	13.15%	26.35%	19.35%
10 0-500 Acres	14.04%	30.19%	21.23%	13.48%	28.98%	20.385
500+ Acres	14.38%	31.56%	21.59%	13.81%	30.30%	20.735
Industrial Parks	13.81%	27.03%	19.00%	13.26%	25.95%	18.245
-100 Acres	13.81%	23.50%	18.28%	13.26%	22.56%	17.55%
10 0-500 Acres	14.16%	25.86%	19.21%	13.59%	24.82%	18.44%
500+ Acres	14.50%	27.03%	19.52%	13.92%	25.95%	18.745

*1st Quarter 2021 Data

Copyright 2021 RealtyRates.comTH

As shown above, the minimum actual rates in Texas range from 13.69% for less than 100 units; 14.03% for 100 to 500+ units; and 14.37% for 500+ units with minimum pro-forma rates ranging from 13.14% to 13.80%.

The Sixth Edition of the Dictionary of Real Estate Appraisal defines this term as "a discount rate that is adjusted to offset one or more risk factors, i.e., when a future downswing in the business cycle is likely, the risk associated with a project may increase near the end of its term, necessitating a special adjustment to the discount rate. Such discount rates include all of the elements of risk associated with an income stream for a specified period adjusted to offset additional term risk".¹ Thus, it is our opinion that a potential purchaser would expect to receive a much lower return on his investment for a completed project similar to the subject, which has a purchaser of the end product relative to that of a vacant tract of land awaiting eventual development (higher risk of escalating costs to site development and of the eventual timing of completion).

Legacy Hills Public Improvement District (Tract 13 and Tract 14)

Based upon the preceding, an IRR that is below the lower end of the range as indicated in the National Land Yield Study as of Second Quarter 2021 (10% - 25%; 16.7% average) and slightly below the minimum rates provided by the RealtyRates "Developer Survey" for Texas of 13.69% for less than 100 units; 14.03% for 100 to 500+ units; and 14.37% for 500+ units with minimum pro-forma rates ranging from 13.14% to 13.80% is considered reasonable for the subject. Hence, taking into consideration the supply and demand levels within the subject's submarket area, we have selected a discount rate of 12% for the subject which takes into consideration the degree of risk, developer profit, and the liquidity inherent in a project such as the subject, as well as the current market conditions. It should be noted that our cash flow also deducts a straight 1.0% entrepreneurial coordination/remuneration (management cost) from all sales proceeds, which effectively increases the discount rate to approximately 13.0% for the subject. To be consistent with the timing of the cash flows, the annual income stream is discounted quarterly. With each of the required elements now identified, we are able to analyze the subject in the DCF analyses as shown on the following pages.

Subdivision Development Approach Conclusion

Phase 1A

Based upon the preceding, and the cash flow presented on the following page, our opinion of prospective value as complete for the subject's Phase 1A is \$28,650,000, or an overall average of \$68,052/lot.

Phase 1B

Based upon the preceding, and the cash flow presented on the following page, our opinion of prospective value as complete for the subject's Phase 1B is \$10,230,000, or an overall average of \$53,281/lot.

Subdivision Development DCF - Dynavest, Phase 1A

Dynavest, Phase 1A	hase 1A	Prepared By:	S. Sivakumar												
Celina, Texas		Number of Units:	421												
Scenario:	As Complete	Periods:	Quarterly		Period 3		Period 4	Period 5	Period 6	Period 7	1	Period 8			
	Cash Flows Beginning	101-2023	Oct-2023	3	Jan-2024	Н	Apr-2024	Jul-2024	Oct-2024	Jan-2025	25	Apr-2025		Project Totals	ls
	Inventory	Unit Sales No.	o. Unit Sales	No.	Unit Sales N	No.	Unit Sales No.	Unit Sales No.	Unit Sales No.	Unit Sales	es No.	Unit Sales	No.	Unit Sales	No.
	Average/40' Lot	2 000′79\$	21 \$62,930	21	\$63,874	21	\$64,832 21	\$65,805 21	\$66,792	\$67,793	3 0	\$68,810	.\$ 0	\$7,309,376	114
	Average/50' Lot	\$77,500	30 \$78,663	30		30	\$81,040 30	\$82,256 30	\$83,490 30	\$84,742	2 30	\$86,013	3 \$17	\$17,284,000	213
	Average/60' Lot	\$93,000 21	1 \$94,395	21	\$95,811	21	\$97,248 21	\$98,707 10	\$100,187 0	\$101,690	0	\$103,216	0 \$	\$8,976,602	94
			>		1.50%		1.50%	1.50%	1.50%	1.50%	%(1.50%			
	Revenues	\$5,580,000 72	2 \$5,663,700	72	\$5,748,656 72	.5	\$5,834,885 72	\$4,836,634 61	\$3,105,810 39	\$2,542,256	9 30	\$258,039	3 \$33	\$33,569,979	421
	Expenses	Period 1	Period 2		Period 3		Period 4	Period 5	Period 6	Period 7	_	Period 8			
	Taxes - 40' Lots	\$35,340	\$29,262		\$22,995		\$16,532	\$9,871	\$3,006	-	\$0	0\$		\$117,006	
	Taxes - 50' Lots	\$82,538	\$71,976		\$61,079		\$49,840	\$38,249	\$26,299	\$13,982	2	\$1,290		\$345,253	
	Taxes - 60' Lots	\$43,710	\$34,454		\$24,911		\$15,073	\$4,935	\$0	0,	\$0	\$0		\$123,083	
J	COST OF SALES 2.5%	\$139,500	\$141,593		\$143,716		\$145,872	\$120,916	\$77,645	\$63,556	9	\$6,451		\$839,249	
	MARKETING 0.0%	\$0	\$0		\$0		\$0	\$0	\$0	0,	\$0	\$0		\$	
뿐	REMUNERATION 1.0%	\$55,800	\$56,637		\$57,487		\$58,349	\$48,366	\$31,058	\$25,423	3	\$2,580		\$335,700	
	Total Expenses	\$326,888	\$333,922		\$310,188		\$285,666	\$222,337	\$138,008	\$102,961	1	\$10,321	\$	\$1,760,291	
	Net Income	Net Income \$5,223,112	\$5,329,779		\$5,438,468		\$5,549,219	\$4,614,297	\$2,967,801	\$2,439,295	2	\$247,718	\$3:	\$31,809,688	
Annual	Annual Discount Rate: 12.00%	28026.0	0.94260		0.91514		0.88849	0.86261	0.83748	0.81309	6	0.78941			
	Discounted Value \$5,070,983	\$5,070,983	\$5,023,827		\$4,976,968	Н	\$4,930,410	\$3,980,333	\$2,485,487	\$1,983,370	0	\$195,551	\$28	\$28,646,928	
	Net Present Value \$28,646,928	\$28,646,928													
	Rounded	Rounded \$28,650,000													
		4-0-1-1-0	and a supplied to the supplied												

Subdivision Development DCF - Dynavest, Phase 1B

1.5 1.5												
Cash Four-size Periods Periods	ase 1B	epared By:	S. Sivakumar									
hi-2023	xas As Complete	riods:	Ouarterly	Period 3	Period 4	Period 5	Period 6	Period 7	Period 8	Period 9	Period 10	
Lond States No. Unit States No. <	Cash Flows Beginning	Jul-2023	Oct-2023	Jan-2024	Apr-2024	Jul-2024	Oct-2024	Jan-2025	Apr-2025	Jul-2025	Oct-2025	Project Totals
SEG.DOL 21 SEG.BG 22 32	Inventory	Unit Sales No.	Unit Sales No.	Unit Sales No.	Unit Sales No.	Unit Sales No.	Unit Sales No.	Unit Sales No.	Unit Sales No.	Unit Sales No.	Unit Sales No.	Unit Sales No.
Appreciation> 1.50%	Average/40' Lot	\$62,000 21				ш			\$68,810 21	\$69,843 21	\$70,890 3	\$12,658,920 192
\$1.302,000 \$1.313,236 \$1.344,359 \$2.313,359 \$2.313,359 \$2.313,359 \$2.313,359 \$2.313,359 \$2.313,359 \$2.313,349 \$2.313,		Appreciation>		1.50%	1.50%	1.50%	1.50%	1.50%	1.50%	1.50%	1.50%	
Period 1 Period 2 Period 3 Period 4 Period 5	Revenues \$	\$1,302,000 21				ш	ш		\$1,445,018 21	\$1,466,693 21	\$212,671 3	\$12,658,920 192
\$15,50 \$15,805 \$47,905 \$41,817 \$15,534 \$15,906 \$12,237 \$12,327 \$12,50 \$30,30 \$13,00 \$13,00 \$10,0	Expenses	Period 1	Period 2	Period 3	Period 4	Period 5	Period 6	Period 7	Period 8	Period 9	Period 10	
\$32,550 \$33,038 \$33,334 \$34,437 \$34,547 \$35,666 \$35,532 \$35,532 \$10,000 \$15,000 \$13,414 \$13,615 \$13,990 \$14,020 \$14,420 \$13,424 \$105,000 \$100,005 \$13,414 \$13,615 \$13,319 \$14,020 \$14,220 \$14,220 \$115,950 \$12,214,11 \$1,220 \$1,227,995 \$1,234,48 \$1,230 \$1,220 \$1,140,200 \$1,227,995 \$1,237,995 \$1,234,48 \$1,231,48 \$1,231,48 \$1,140,200 \$1,140,725 \$1,130,460 \$1,110,662 \$1,100,229 \$1,098,863 \$1,110,962	Taxes - 40' Lots	\$59,520	\$53,805	\$47,905	\$41,817	\$35,534	\$29,054	\$22,372	\$15,482	\$8,381	\$1,063	\$314,933
\$0 \$0<	COST OF SALES 2.5%	\$32,550	\$33,038	\$33,534	\$34,037	\$34,547	\$35,066	\$35,592	\$36,125	\$36,667	\$5,317	\$316,473
\$130,00 \$13,02 \$13,42 \$13,86 \$13,86 \$13,89 \$13,80	MARKETING 0.0%	\$0	\$0	\$0	\$0	\$0	0\$	\$0	\$0	\$0	\$0	\$0
\$105,00 \$100,059 \$94,852 \$89,869 \$83,900 \$78,246 \$72,200 \$1,514,951 \$1,224,951 \$1,227,935 \$1,327,936 \$1,327,448 \$1,331,463 \$1,331,4	REMUNERATION 1.0%	\$13,020	\$13,215	\$13,414	\$13,615	\$13,819	\$14,026	\$14,237	\$14,450	\$14,667	\$2,127	\$126,589
\$1,156,910 \$1,221,471 \$1,246,501 \$1,272,005 \$1,289,985 \$1,324,78 \$1,351,485 \$1,156,910 \$0,945,71 \$0,945,71 \$1,327,205 \$1,329,985 \$1,351,485 \$1,351,485 \$1,156,049 \$1,150,140 \$1,135,475 \$1,109,229 \$1,109,229 \$1,098,885	Total Expenses	\$105,090	\$100,059	\$94,852	\$89,469	\$83,900	\$78,146	\$72,200	\$66,058	\$59,715	\$8,506	\$757,995
0.97087 0.94260 0.91514 0.88849 0.86261 0.83748 0.81309 \$1,162,049 \$1,153,354 \$1,140,725 \$1,130,160 \$1,119,662 \$1,109,229 \$1,098,863 \$1	Net Income \$	\$1,196,910	\$1,221,471	\$1,246,501	\$1,272,005	\$1,297,995	\$1,324,478	\$1,351,463	\$1,378,960	\$1,406,978	\$204,164	\$11,900,925
\$1.151,354 \$1.140,725 \$1,130,160 \$1,119,662 \$1,109,229 \$1,098,863	Annual Discount Rate: 12.00%	0.97087	0.94260	0.91514	0.88849	0.86261	0.83748	0.81309	0.78941	0.76642	0.74409	
	Discounted Value \$	\$1,162,049	\$1,151,354	\$1,140,725	\$1,130,160	\$1,119,662	\$1,109,229	\$1,098,863	\$1,088,564	\$1,078,332	\$151,917	\$10,230,854
Net Present Value \$10,230,884 Net Present Value \$10,230,884	Net Present Value \$1	0,230,854										
required by the Selfumewwwarvalancom Province of the Selfumewwwarvalancom	000	wared by@Value Software										

Reconciliation and Conclusion of Values

Prospective Reconciliation

In the previous sections, we have provided an opinion of the market value of the fee simple interest in the subject property using the following approaches to value. Following is a summary of the values indicated by these approaches.

The first approach used was the Sales Comparison Approach to value the subject property by developed lot as well as by paper lot. This approach is based on the theory of substitution and implies that a purchaser would pay no more for an individual property/lot than it would cost to buy, or build, a substitute property. This approach is the most common technique for valuing individual lots, and it is the preferred method when comparable sales are available and is considered to provide a very good indication of value.

The second approach used for the subject's Phases 1A and 1B lots was the Net/Gross Ratio Approach to value. This is also sometimes known as a Sales Ratio study. This is a ratio study that uses sales prices as proxies for market values. In this instance we utilized market data to estimate value as a percentage of gross (or retail) sales price.

The final approach used for the subject's Phases 1A and 1B lots was the Subdivision Development Approach (Discounted Cash Flow method) utilizing a projection of the future individual lot sales, historical absorption data upon the development, and deducting taxes on the developed lots, costs of sales, marketing, and management expenses. In conclusion, the Subdivision Development Approach is considered to provide a generally good indication of value for the subject.

Summary of Prospective Opinion of Values – Phases 1A and 1B

Summary of Prospective Market \	/alue at Completi	on Indications	
	Phase 1A	Phase 1B	
Net/Gross Ratio Market Value	\$28,440,000	\$10,120,000	
Subdivision Development Approach	\$28,650,000	\$10,230,000	
Final Opinion of Prospective Value	\$28,650,000	\$10,230,000	



Conclusion 106

Conclusion

Following are our conclusions of the opinion of values for Legacy Hills Public Improvement District (Tract 13 and Tract 14):

Parcel	Interest Appraised	Date of Value	Value Conclusion
Prospective Market Value at Completion - Parcel 13 (Phase 1A - 421 Developed Lots)	Fee Simple	July 1, 2023	\$28,650,000
Prospective Market Value at Completion - Parcel 13 (Phase 2 - 399 Paper Lots)	Fee Simple	July 1, 2023	\$9,780,000
Prospective Market Value at Completion - Parcel 13 (Phase 3 - 396 Paper Lots)	Fee Simple	July 1, 2023	\$9,700,000
Prospective Market Value at Completion - Phase 14, Pod 10 (Phase 1B - 192 Developed Lots)	Fee Simple	July 1, 2023	\$10,230,000

The value conclusion(s) in this report consider the impact of COVID-19 on the subject property.

The opinions of value expressed in this report are based on estimates and forecasts that are prospective in nature and subject to considerable risk and uncertainty. Events may occur that could cause the performance of the property to differ materially from our estimates, such as changes in the economy, interest rates, capitalization rates, and behavior of investors, lenders, and consumers. Additionally, our opinions and forecasts are based partly on data obtained from interviews and third-party sources, which are not always completely reliable. Although we are of the opinion that our findings are reasonable based on available evidence, we are not responsible for the effects of future occurrences that cannot reasonably be foreseen at this time.

Exposure Time

Exposure time is the length of time the subject property would have been exposed for sale in the market had it sold on the effective valuation date at the concluded market value. Exposure time is always presumed to precede the effective date of the appraisal. Based on our review of recent sales transactions for similar properties and our analysis of supply and demand in the local market, it is our opinion that the probable exposure time for the subject at the concluded market values stated previously is 6-9 months.

Marketing Time

Marketing time is an estimate of the amount of time it might take to sell a property at the concluded market value immediately following the effective date of value. As we foresee no significant changes in market conditions in the near term, it is our opinion that a reasonable marketing period for the subject is likely to be the same as the exposure time. Accordingly, we estimate the subject's marketing period at 6-9 months.



Certification 107

Certification

We certify that, to the best of our knowledge and belief:

1. The statements of fact contained in this report are true and correct.

- 2. The reported analyses, opinions, and conclusions are limited only by the reported assumptions and limiting conditions, and are our personal, impartial, and unbiased professional analyses, opinions, and conclusions.
- 3. We have no present or prospective interest in the property that is the subject of this report and no personal interest with respect to the parties involved.
- 4. We have prepared multiple appraisals of the subject property for the current client within the three-year period immediately preceding acceptance of this assignment.
- 5. We have no bias with respect to the property that is the subject of this report or to the parties involved with this assignment.
- 6. Our engagement in this assignment was not contingent upon developing or reporting predetermined results.
- 7. Our compensation for completing this assignment is not contingent upon the development or reporting of a predetermined value or direction in value that favors the cause of the client, the amount of the value opinion, the attainment of a stipulated result, or the occurrence of a subsequent event directly related to the intended use of this appraisal.
- 8. Our analyses, opinions, and conclusions were developed, and this report has been prepared, in conformity with the Uniform Standards of Professional Appraisal Practice as well as applicable state appraisal regulations.
- 9. The reported analyses, opinions, and conclusions were developed, and this report has been prepared, in conformity with the Code of Professional Ethics and Standards of Professional Appraisal Practice of the Appraisal Institute.
- 10. The use of this report is subject to the requirements of the Appraisal Institute relating to review by its duly authorized representatives.
- 11. Ernest Gatewood made a personal inspection of the property that is the subject of this report. Jimmy Jackson, MAI,, Garrett Cook, and Shelley Sivakumar have not inspected the subject.
- 12. We have experience in appraising properties similar to the subject and are in compliance with the Competency Rule of USPAP.
- 13. As of the date of this report, Jimmy H. Jackson, MAI, has completed the continuing education program for Designated Members of the Appraisal Institute.



Certification 108

14. As of the date of this report, Ernest Gatewood has completed the Standards and Ethics Education Requirements for Candidates/Practicing Affiliates of the Appraisal Institute.

Ernest Gatewood Senior Director

Certified General Real Estate Appraiser Texas Certificate # TX 1324355 G

Telephone: (972) 725-7755 Email: egatewood@irr.com

Shelley Sivakumar

Director

Licensed Residential Real Estate Appraiser

Shelley M Swaler

Texas Certificate # TX 1333354-L Telephone: (972) 696-0687

Email: ssivakumar@irr.com

Jimmy Jackson, MAI Senior Managing Director

Email: jhjackson@irr.com

Certified General Real Estate Appraiser

Texas Certificate #TX 1324004 G Telephone: (972) 725-7724

Assumptions and Limiting Conditions

This appraisal and any other work product related to this engagement are limited by the following standard assumptions, except as otherwise noted in the report:

- The title is marketable and free and clear of all liens, encumbrances, encroachments, easements
 and restrictions. The property is under responsible ownership and competent management and
 is available for its highest and best use.
- 2. There are no existing judgments or pending or threatened litigation that could affect the value of the property.
- 3. There are no hidden or undisclosed conditions of the land or of the improvements that would render the property more or less valuable. Furthermore, there is no asbestos in the property.
- 4. The revenue stamps placed on any deed referenced herein to indicate the sale price are in correct relation to the actual dollar amount of the transaction.
- 5. The property is in compliance with all applicable building, environmental, zoning, and other federal, state and local laws, regulations and codes.
- 6. The information furnished by others is believed to be reliable, but no warranty is given for its accuracy.

This appraisal and any other work product related to this engagement are subject to the following limiting conditions, except as otherwise noted in the report:

- 1. An appraisal is inherently subjective and represents our opinion as to the value of the property appraised.
- 2. The conclusions stated in our appraisal apply only as of the effective date of the appraisal, and no representation is made as to the effect of subsequent events.
- 3. No changes in any federal, state or local laws, regulations or codes (including, without limitation, the Internal Revenue Code) are anticipated.
- 4. No environmental impact studies were either requested or made in conjunction with this appraisal, and we reserve the right to revise or rescind any of the value opinions based upon any subsequent environmental impact studies. If any environmental impact statement is required by law, the appraisal assumes that such statement will be favorable and will be approved by the appropriate regulatory bodies.
- 5. Unless otherwise agreed to in writing, we are not required to give testimony, respond to any subpoena or attend any court, governmental or other hearing with reference to the property without compensation relative to such additional employment.



- 6. We have made no survey of the property and assume no responsibility in connection with such matters. Any sketch or survey of the property included in this report is for illustrative purposes only and should not be considered to be scaled accurately for size. The appraisal covers the property as described in this report, and the areas and dimensions set forth are assumed to be correct.
- 7. No opinion is expressed as to the value of subsurface oil, gas or mineral rights, if any, and we have assumed that the property is not subject to surface entry for the exploration or removal of such materials, unless otherwise noted in our appraisal.
- 8. We accept no responsibility for considerations requiring expertise in other fields. Such considerations include, but are not limited to, legal descriptions and other legal matters such as legal title, geologic considerations such as soils and seismic stability; and civil, mechanical, electrical, structural and other engineering and environmental matters. Such considerations may also include determinations of compliance with zoning and other federal, state, and local laws, regulations and codes.
- 9. The distribution of the total valuation in the report between land and improvements applies only under the reported highest and best use of the property. The allocations of value for land and improvements must not be used in conjunction with any other appraisal and are invalid if so used. The appraisal report shall be considered only in its entirety. No part of the appraisal report shall be utilized separately or out of context.
- 10. Neither all nor any part of the contents of this report (especially any conclusions as to value, the identity of the appraisers, or any reference to the Appraisal Institute) shall be disseminated through advertising media, public relations media, news media or any other means of communication (including without limitation prospectuses, private offering memoranda and other offering material provided to prospective investors) without the prior written consent of the persons signing the report.
- 11. Information, estimates and opinions contained in the report and obtained from third-party sources are assumed to be reliable and have not been independently verified.
- 12. Any income and expense estimates contained in the appraisal report are used only for the purpose of estimating value and do not constitute predictions of future operating results.
- 13. If the property is subject to one or more leases, any estimate of residual value contained in the appraisal may be particularly affected by significant changes in the condition of the economy, of the real estate industry, or of the appraised property at the time these leases expire or otherwise terminate.
- 14. Unless otherwise stated in the report, no consideration has been given to personal property located on the premises or to the cost of moving or relocating such personal property; only the real property has been considered.
- 15. The current purchasing power of the dollar is the basis for the values stated in the appraisal; we have assumed that no extreme fluctuations in economic cycles will occur.
- 16. The values found herein are subject to these and to any other assumptions or conditions set forth in the body of this report, but which may have been omitted from this list of Assumptions and Limiting Conditions.



- 17. The analyses contained in the report necessarily incorporate numerous estimates and assumptions regarding property performance, general and local business and economic conditions, the absence of material changes in the competitive environment and other matters. Some estimates or assumptions, however, inevitably will not materialize, and unanticipated events and circumstances may occur; therefore, actual results achieved during the period covered by our analysis will vary from our estimates, and the variations may be material.
- 18. The Americans with Disabilities Act (ADA) became effective January 26, 1992. We have not made a specific survey or analysis of the property to determine whether the physical aspects of the improvements meet the ADA accessibility guidelines. We claim no expertise in ADA issues, and render no opinion regarding compliance of the subject with ADA regulations. Inasmuch as compliance matches each owner's financial ability with the cost to cure the non-conforming physical characteristics of a property, a specific study of both the owner's financial ability and the cost to cure any deficiencies would be needed for the Department of Justice to determine compliance.
- 19. The appraisal report is prepared for the exclusive benefit of you, your subsidiaries and/or affiliates. It may not be used or relied upon by any other party. All parties who use or rely upon any information in the report without our written consent do so at their own risk.
- 20. No studies have been provided to us indicating the presence or absence of hazardous materials on the subject property or in the improvements, and our valuation is predicated upon the assumption that the subject property is free and clear of any environment hazards including, without limitation, hazardous wastes, toxic substances and mold. No representations or warranties are made regarding the environmental condition of the subject property. Integra Realty Resources Dallas, Integra Realty Resources, Inc., Integra Strategic Ventures, Inc. and/or any of their respective officers, owners, managers, directors, agents, subcontractors or employees (the "Integra Parties"), shall not be responsible for any such environmental conditions that do exist or for any engineering or testing that might be required to discover whether such conditions exist. Because we are not experts in the field of environmental conditions, the appraisal report cannot be considered as an environmental assessment of the subject property.
- 21. The persons signing the report may have reviewed available flood maps and may have noted in the appraisal report whether the subject property is located in an identified Special Flood Hazard Area. We are not qualified to detect such areas and therefore do not guarantee such determinations. The presence of flood plain areas and/or wetlands may affect the value of the property, and the value conclusion is predicated on the assumption that wetlands are non-existent or minimal.
- 22. We are not a building or environmental inspector. The Integra Parties do not guarantee that the subject property is free of defects or environmental problems. Mold may be present in the subject property and a professional inspection is recommended.
- 23. The appraisal report and value conclusions for an appraisal assume the satisfactory completion of construction, repairs or alterations in a workmanlike manner.



- 24. It is expressly acknowledged that in any action which may be brought against any of the Integra Parties, arising out of, relating to, or in any way pertaining to this engagement, the appraisal reports, and/or any other related work product, the Integra Parties shall not be responsible or liable for any incidental or consequential damages or losses, unless the appraisal was fraudulent or prepared with intentional misconduct. It is further acknowledged that the collective liability of the Integra Parties in any such action shall not exceed the fees paid for the preparation of the appraisal report unless the appraisal was fraudulent or prepared with intentional misconduct. Finally, it is acknowledged that the fees charged herein are in reliance upon the foregoing limitations of liability.
- 25. Integra Realty Resources Dallas, an independently owned and operated company, has prepared the appraisal for the specific intended use stated elsewhere in the report. The use of the appraisal report by anyone other than the Client is prohibited except as otherwise provided. Accordingly, the appraisal report is addressed to and shall be solely for the Client's use and benefit unless we provide our prior written consent. We expressly reserve the unrestricted right to withhold our consent to your disclosure of the appraisal report or any other work product related to the engagement (or any part thereof including, without limitation, conclusions of value and our identity), to any third parties. Stated again for clarification, unless our prior written consent is obtained, no third party may rely on the appraisal report (even if their reliance was foreseeable).
- 26. The conclusions of this report are estimates based on known current trends and reasonably foreseeable future occurrences. These estimates are based partly on property information, data obtained in public records, interviews, existing trends, buyer-seller decision criteria in the current market, and research conducted by third parties, and such data are not always completely reliable. The Integra Parties are not responsible for these and other future occurrences that could not have reasonably been foreseen on the effective date of this assignment. Furthermore, it is inevitable that some assumptions will not materialize and that unanticipated events may occur that will likely affect actual performance. While we are of the opinion that our findings are reasonable based on current market conditions, we do not represent that these estimates will actually be achieved, as they are subject to considerable risk and uncertainty. Moreover, we assume competent and effective management and marketing for the duration of the projected holding period of this property.
- 27. All prospective value opinions presented in this report are estimates and forecasts which are prospective in nature and are subject to considerable risk and uncertainty. In addition to the contingencies noted in the preceding paragraph, several events may occur that could substantially alter the outcome of our estimates such as, but not limited to changes in the economy, interest rates, and capitalization rates, behavior of consumers, investors and lenders, fire and other physical destruction, changes in title or conveyances of easements and deed restrictions, etc. It is assumed that conditions reasonably foreseeable at the present time are consistent or similar with the future.



28. The appraisal is also subject to the following:

Extraordinary Assumptions and Hypothetical Conditions

The value conclusions are subject to the following extraordinary assumptions that may affect the assignment results. An extraordinary assumption is uncertain information accepted as fact. If the assumption is found to be false as of the effective date of the appraisal, we reserve the right to modify our value conclusions.

- 1. As the subject represents a proposed construction project, this report contains prospective opinions of value. As such, we have assumed that the market conditions as discussed and considered within this report will be similar on the prospective valuation date. Further, we cannot be held responsible for unforeseeable events that alter market conditions prior to this prospective effective date. The prospective market value date is July 1, 2023.
- 2. All information relative to the subject property including land areas, lot totals, lot sizes, and other pertinent data that was provided by Centurion American Group (borrower/developer), the City of Celina, and the Collin Central Appraisal District is assumed to be correct.

The value conclusions are based on the following hypothetical conditions that may affect the assignment results. A hypothetical condition is a condition contrary to known fact on the effective date of the appraisal but is supposed for the purpose of analysis.

1. None

The use of any extraordinary assumption or hypothetical condition may have affected the assignment results.



Addendum A

Appraiser Qualifications



Jimmy H. Jackson, MAI

Experience

Senior Managing Director with the Dallas, Lubbock/West Texas and Oklahoma City offices of Integra Realty Resources, a full-service real estate consulting and appraisal firm.

Jimmy H. Jackson, MAI has over 35 years of experience as a commercial appraiser as well as years of experience as a seasoned real estate investor. Prior to joining Integra Realty Resources, Jackson was one of the founding partners of JPP Capital Advisors as well as is one of the original two founding partners of Jackson Claborn, Inc. (JCI), a real estate consulting/valuation firm that was established in 1992. JCI grew to have one of the largest staffs of commercial and residential appraisers in the Southwest and has performed valuation and consulting on a vast number of commercial property types across Texas as well as the United States. Mr. Jackson holds the MAI designation and has been involved in the analysis of virtually all types of commercial and residential properties. Mr. Jackson's experience includes consultation and valuation of a wide array of property types including apartment developments, industrial facilities, retail developments, office buildings, single-family subdivisions, single-family residences, condominiums, hotels, golf courses, mixed-use developments, special-use projects and vacant land. In addition to typical real estate valuations and consultations, Mr. Jackson has experience in state and federal courts as an expert witness. Testimony has involved such varied issues as bankruptcy, taxation and condemnation. Mr. Jackson has also been involved in numerous real estate developments and personal real estate investments which includes land acquisition & development, ground-up office build-to-suit development, garden apartment development, student housing development, and single-family lot development.

A major philanthropic achievement for Mr. Jackson was consulting with and influencing family members to provide the start-up expertise as well as the seed funding in 1994 for the formation of The Parent Project for Muscular Dystrophy/PPMD (www.parentprojectmd.org). The PPMD organization has developed into a worldwide non-profit centered to provide research funds for children suffering from Duchenne Muscular Dystrophy. Since inception, the PPMD organization has directly funded more than \$50 million in direct research and assisted and helped leverage more than \$500 million of other research related to other genetic diseases through government grants and other private funding sources. In 2008, Mr. Jackson received a Humanitarian Award from Texas Gov. Rick Perry for charitable work with National Jewish Hospital in Denver. Mr. Jackson currently serves as a national trustee for the hospital which is the #1 respiratory care hospital in the world.

Mr. Jackson graduated from Texas Tech University in 1984 with a B.B.A. in Finance with a Real Estate Emphasis. Mr. Jackson has served on numerous professional boards, including serving on the Ethics and Counseling Panel of the North Texas Chapter of the Appraisal Institute as well as serving on the Board of Directors as well as being Chair and Co-Chair of the Public Relations Committee.

As a college student, Mr. Jackson was a member of Phi Delta Theta social fraternity and the Texas Tech Finance Association. Mr. Jackson currently serves on the Advisory Board for the Jerry Rawls College of Business Administration (COBA) at Texas Tech University. Mr. Jackson has also served as a guest lecturer on real estate entrepreneurship to upper-level COBA students at Texas Tech over the years. Mr. Jackson and his wife Cherylon Harman Jackson (1984/Finance COBA/Texas Tech University) reside in Plano, Texas and are active members of Parkway Hills Baptist Church in Plano, Texas.

Integra Realty Resources

Dallas

1100 Mira Vista Boulevard Suite 300 Plano, TX 75093

T (972) 881-7191 F (972) 733-1403

Integra Realty Resources Lubbock/West Texas

6309 Indiana Avenue, Suite D Lubbock, TX 79413

T (806) 656-3058

Integra Realty Resources Oklahoma City

14 NE 13th Street Oklahoma City, Oklahoma, 73104

T (405) 422-0718



Jimmy H. Jackson, MAI

Experience (Cont'd)

Basic Core Real Estate Appraisal Services:

Feasibility Studies, Absorption Studies & Demographic Studies
Highest & Best Use Studies for All Property Types
3rd Party Appraisal Reviews
Detrimental Conditions Valuation & Consulting
Encroachment Analysis
Land Use Studies & Planning/Zoning Studies
Litigation/Litigation Support
In-Depth Market Analysis for All Property Types
Tax Assessment & Mass Appraisal Analysis
Fair & Equitable Appraisal Analysis
Right of Way Analysis Appraisals
Mediation, Arbitration, & Dispute Resolution
Portfolio Valuation & Analysis
Retrospective Valuation Opinions

Appraisal of All Property Types including The Following:

Residential

High-Rise Condominium and Garden-Style Multi-Family and Townhome Projects
High-End Residential Property
Historical Residential Property
All types of Single-Family Appraisals (Conventional, Relocation, Unique / Historical Property)

Land

Acreage (Commercial Mixed-Use)
Subdivided Land (Mixed-Use, Commercial and Industrial)
Standard Single-Family Subdivision Lot development appraisals
PID/MUD Single-Family Subdivision Lot development appraisals

Commercial, Office & Retail

Branch Banks / Financial Building

Convenience Stores / Service Stations
Convention Center / Hotel / Resort / Motel
Office Building (High Rise, over three stories)
Office Building (Low Rise, three stories or less)
Parking Facility (Lot or Garage)
Retail (Single Tenant or Free Standing)
Shopping Center (Local, Strip, Neighborhood, Community, Etc.)
Shopping Center (Power Center, Outlet Center, Lifestyle, Etc.)
Shopping Center (Super Regional, Regional Mall)

Integra Realty Resources

Dallas

1100 Mira Vista Boulevard Suite 300 Plano, TX 75093

T (972) 881-7191 F (972) 733-1403

Integra Realty Resources

Lubbock/West Texas

6309 Indiana Avenue, Suite D Lubbock, TX 79413

T (806) 656-3058

Integra Realty Resources

Oklahoma City

14 NE 13th Street Oklahoma City, Oklahoma, 73104

T (405) 422-0718



Jimmy H. Jackson, MAI

Experience (Cont'd)

Industrial

Industrial (Heavy (Manufacturing)
Industrial (Small Office Warehouse / Mfg.)
Industrial Light (Distribution, Storage)

Special Purpose

Automobile Dealerships Church Facilities Collegiate Student Housing Self-Serve and Full-Service Car Wash Facilities Self-Storage Facilities

Professional Activities & Affiliations

Appraisal Institute, Member (MAI) Appraisal Institute

Licenses

Texas, Certified General Real Estate Appraiser, TX 1324004 G, Expires November 2022 Oklahoma, Certified General Real Estate Appraiser, 13279CGA, Expires September 2023

Education

Mr. Jackson is a graduate of Texas Tech University where he received a Bachelor of Business Administration in Finance with a Real Estate Emphasis.

Miscellaneous

Member of Region 8 Ethics and Counseling Regional Panel (1992-1995) Chair - Public Relations North Texas Chapter (2003, 2004) Co-Chair - Public Relations North Texas Chapter (2005) Board Member - North Texas Chapter (2005-2007)

Integra Realty Resources

Dallas

1100 Mira Vista Boulevard Suite 300 Plano, TX 75093

T (972) 881-7191 F (972) 733-1403

Integra Realty Resources

Lubbock/West Texas

6309 Indiana Avenue, Suite D Lubbock, TX 79413

T (806) 656-3058

Integra Realty Resources

Oklahoma City

14 NE 13th Street Oklahoma City, Oklahoma, 73104

T (405) 422-0718





Certified General Real Estate Appraiser

Appraiser: Jimmy Huel Jackson

License #: TX 1324004 G

License Expires: 11/30/2022

Having provided satisfactory evidence of the qualifications required by the Texas Appraiser Licensing and Certification Act, Occupations Code, Chapter 1103, authorization is granted to use this title: Certified General Real Estate Appraiser

For additional information or to file a complaint please contact TALCB at www.talcb.texas.gov.

Chelsea Buchholtz Commissioner



Shelley M. Sivakumar

Experience

Shelley Sivakumar has over 23 years of experience as a commercial appraiser representing Jackson Claborn, Inc. and later Integra Realty Resources. This extensive experience has formed a knowledge of the Texas real estate market with an understanding of the dynamics of market forces in both increasing, as well as declining markets. After graduating from the University of Texas at Dallas with a Bachelor of Science degree with a double major of Accounting/Finance, Ms. Sivakumar began her career in tax accounting. For the next 20 years, she managed a private multimillion-dollar individual asset portfolio. Since 1998, she has specialized in appraising master-planned residential developments and subdivisions including Public Improvement Districts in the Dallas/Fort Worth metroplex as well as outlying areas in Dallas, Collin, Rockwall, Ellis, Tarrant, Grayson, and Denton Counties. Ms. Sivakumar's appraisal experience also includes single and multi-tenant office/medical buildings, retail developments, industrial facilities, educational centers, religious facilities, townhome developments, right-of-ways (road), as well as vacant land.

In her spare time, Ms. Sivakumar enjoys equestrian riding and working out. She has competed in the 100-mile "Hotter'N Hell Hundred" bike ride, one of the oldest and largest cycling events in the nation held in Wichita Falls, Texas every August.

Market Analysis/STDB

Market Analysis/STDB

Environmental Issues

Texas Real Estate Contracts

Modern Real Estate Practice in Texas Statistics, Modeling and Finance

General Appraiser Income Approach

Texas Real Estate Agency

& Cost Approach

Fair Housing

USPAP

Expert Witness for Commercial Appraisers

General Appraiser Site Valuation

Commercial Appraisal Review

USPAP

Licenses

Licensed Residential Real Estate Appraiser (Certificate No. TX 1333354-L)

Education

University of Texas at Dallas, Dallas, Texas: Bachelor of Science 1978 University of North Texas, Denton, Texas 1977

Marshall University, Huntington, West Virginia: A.S. Degree 1974

Appraisal Institute Courses

A Review of Disciplinary Cases Workfile Documentation for Appraisers

Basic Appraisal Procedures

General Appraiser Market Analysis Highest and

Best Use

General Appraiser Sales Comparison Approach

General Report Writing and Case Studies

A Review of Disciplinary Cases

Workfile Documentation for Appraisers

Appraising Residential Properties

Income Property Appraisal

Real Estate Appraisal

Basic Income Capitalization

Appraisal Math & Statistics

Owner-Occupied Commercial Properties

Residential Report Writing

Modern Green Building Concepts

Ad Valorem Tax Consultation

The Dirty Dozen

Essential Elements of Disclosure & Disclaimer

Land & Site Valuation

Commercial Clients Want Appraisers to Know

ssivakumar@irr.com - (972) 696-0687

Legacy Hills Public Improvement District (Tract 13 and Tract 14)

Integra Realty Resources

Dallas

1100 Mira Vista Boulevard Suite 300 Plano, TX 75093

T (972) 881-7191 F (972) 733-1403





Licensed Residential Real Estate Appraiser

Appraiser: Shelley Marie Sivakumar

License #: TX 1333354 L License Expires: 02/28/2022

Having provided satisfactory evidence of the qualifications required by the Texas Appraiser Licensing and Certification Act, Occupations Code, Chapter 1103, authorization is granted to use this title: Licensed Residential Real Estate Appraiser

For additional information or to file a complaint please contact TALCB at www.talcb.texas.gov.

Douglas E. Oldmixon Commissioner

Ernest Gatewood

Experience

Senior Director PID/MUD/SF Lot Development Valuation Specialist with the Dallas office of Integra Realty Resources - Dallas, a full-service real estate consulting and appraisal firm.

Mr. Gatewood has been in the appraisal field for almost 40 years. This extensive experience has formed knowledge of the Texas real estate market as well as select areas throughout the entire United States. This experience has formed an understanding of the dynamics of market forces in both increasing, as well as declining markets. Mr. Gatewood began his appraisal career in 1980 at Crosson Dannis, Inc. where he spent 10 years specializing in master-planned communities. Mr. Gatewood's appraisals were utilized in the funding of Legacy Business Park in Plano, Texas as well as Stonebridge Ranch in McKinney, Texas. In 1991, Mr. Gatewood joined Heartland (Seattle, Washington) as Acquisitions Director for Texas. In this role, Mr. Gatewood was key to the development of several single-family subdivisions, a property type which he still specializes into this day. From 1992 until 2017, Mr. Gatewood represented Jackson Claborn, Inc. as the Vice President of the Commercial Division where he has helped manage the production of the commercial appraisal practice which has enhanced JCI's strong commitment to client services.

Mr. Gatewood has experience in appraising commercial, industrial, multifamily, and investment-grade real property and related tangible assets to provide opinions of value for purposes of mortgage lending, sale or purchase, financial reporting, federal tax, capital lease testing, litigation support, allocation of purchase price, estate tax planning/settlement, ad valorem taxation, property exchange, internal planning, and partial taking/just compensation by eminent domain agencies.

Property types include vacant land, agricultural land, rights of way (road and pipeline), shopping centers, single-tenant retail buildings, CBD and suburban office projects, air rights, truck terminals, light industrial facilities, heavy manufacturing plants, corporate headquarters, hospitals, surgery centers, medical office buildings, self-storage facilities, religious facilities, hotels, mixed-use developments, apartment projects, convenience stores, and, single-family subdivision analyses.

Licenses

Texas, Certified General Real Estate Appraiser, TX 1324355 G, Expires December 2022 Texas, Licensed Real Estate Salesman, 277705-32, Expires December 2021

Education

Richland Junior College, Dallas, Texas The University of North Texas, Denton, Texas

Miscellaneous

An affiliate of the Appraisal Institute

Integra Realty Resources

Dallas

1100 Mira Vista Boulevard

Plano, TX 75093

T (972) 881-7191 F (972) 733-1403





Certified General Real Estate Appraiser

Appraiser: Ernest Elva Gatewood III

License #: TX 1324355 G License Expires: 12/31/2022

Having provided satisfactory evidence of the qualifications required by the Texas Appraiser Licensing and Certification Act, Occupations Code, Chapter 1103, authorization is granted to use this title: Certified General Real Estate Appraiser

For additional information or to file a complaint please contact TALCB at www.talcb.texas.gov.

Chelsea Buchholtz Commissioner

About IRR

Integra Realty Resources, Inc. (IRR) provides world-class commercial real estate valuation, counseling, and advisory services. Routinely ranked among leading property valuation and consulting firms, we are now the largest independent firm in our industry in the United States, with local offices coast to coast and in the Caribbean.

IRR offices are led by MAI-designated Senior Managing Directors, industry leaders who have over 25 years, on average, of commercial real estate experience in their local markets. This experience, coupled with our understanding of how national trends affect the local markets, empowers our clients with the unique knowledge, access, and historical perspective they need to make the most informed decisions.

Many of the nation's top financial institutions, developers, corporations, law firms, and government agencies rely on our professional real estate opinions to best understand the value, use, and feasibility of real estate in their market.

Local Expertise...Nationally!



Addendum B

IRR Quality Assurance Survey



IRR Quality Assurance Survey

We welcome your feedback!

At IRR, providing a quality work product and delivering on time is what we strive to accomplish. Our local offices are determined to meet your expectations. Please reach out to your local office contact so they can resolve any issues.

Integra Quality Control Team

Integra does have a Quality Control Team that responds to escalated concerns related to a specific assignment as well as general concerns that are unrelated to any specific assignment. We also enjoy hearing from you when we exceed expectations! The members of this team are listed below. You can communicate with this team by clicking on the link below. If you would like a follow up call, please provide your contact information and a member of this Quality Control Team will call contact you.

Link to the IRR Quality Assurance Survey: quality.irr.com

Integra Regional Qua	Integra Regional Quality Managers					
Region	Regional Quality Manager	Title				
Northeast Region	William Kimball, MAI	Senior Managing Director				
Southeast Region	Leslie North, MAI, AI-GRS	Managing Director				
Central Region	Gary Wright, MAI, SRA	Senior Managing Director				
Southwest Region	Rusty Rich, MAI, MRICS	Senior Managing Director				
West Region	Larry Close, MAI	Senior Managing Director				

Corporate	Rob McPherson,	Director of Product Development
	MAI, CCIM	and Quality



Addendum C

Definitions



Definitions

The source of the following definitions is the Appraisal Institute, *The Dictionary of Real Estate Appraisal*, 6th ed. (Chicago: Appraisal Institute, 2015), unless otherwise noted.

As Is Market Value

The estimate of the market value of real property in its current physical condition, use, and zoning as of the appraisal date.

Disposition Value

The most probable price that a specified interest in property should bring under the following conditions:

- 1. Consummation of a sale within a specified time, which is shorter than the typical exposure time for such a property in that market.
- 2. The property is subjected to market conditions prevailing as of the date of valuation.
- 3. Both the buyer and seller are acting prudently and knowledgeably.
- 4. The seller is under compulsion to sell.
- 5. The buyer is typically motivated.
- 6. Both parties are acting in what they consider to be their best interests.
- 7. An adequate marketing effort will be made during the exposure time.
- 8. Payment will be made in cash in U.S. dollars (or the local currency) or in terms of financial arrangements comparable thereto.
- 9. The price represents the normal consideration for the property sold, unaffected by special or creative financing or sales concessions granted by anyone associated with the sale.

This definition can also be modified to provide for valuation with specified financing terms.

Effective Date

- 1. The date on which the appraisal or review opinion applies.
- 2. In a lease document, the date upon which the lease goes into effect.

Entitlement

In the context of ownership, use, or development of real estate, governmental approval for annexation, zoning, utility extensions, number of lots, total floor area, construction permits, and occupancy or use permits.



Entrepreneurial Incentive

The amount an entrepreneur expects to receive for his or her contribution to a project. Entrepreneurial incentive may be distinguished from entrepreneurial profit (often called *developer's profit*) in that it is the expectation of future profit as opposed to the profit actually earned on a development or improvement. The amount of entrepreneurial incentive required for a project represents the economic reward sufficient to motivate an entrepreneur to accept the risk of the project and to invest the time and money necessary in seeing the project through to completion.

Entrepreneurial Profit

- 1. A market-derived figure that represents the amount an entrepreneur receives for his or her contribution to a project and risk; the difference between the total cost of a property (cost of development) and its market value (property value after completion), which represents the entrepreneur's compensation for the risk and expertise associated with development. An entrepreneur is motivated by the prospect of future value enhancement (i.e., the entrepreneurial incentive). An entrepreneur who successfully creates value through new development, expansion, renovation, or an innovative change of use is rewarded by entrepreneurial profit. Entrepreneurs may also fail and suffer losses.
- 2. In economics, the actual return on successful management practices, often identified with coordination, the fourth factor of production following land, labor, and capital; also called entrepreneurial return or entrepreneurial reward.

Exposure Time

- 1. The time a property remains on the market.
- 2. The estimated length of time that the property interest being appraised would have been offered on the market prior to the hypothetical consummation of a sale at market value on the effective date of the appraisal; a retrospective opinion based on an analysis of past events assuming a competitive and open market.

Fee Simple Estate

Absolute ownership unencumbered by any other interest or estate, subject only to the limitations imposed by the governmental powers of taxation, eminent domain, police power, and escheat.

Floor Area Ratio (FAR)

The relationship between the above-ground floor area of a building, as described by the zoning or building code, and the area of the plot on which it stands; in planning and zoning, often expressed as a decimal, e.g., a ratio of 2.0 indicates that the permissible floor area of a building is twice the total land area.



Highest and Best Use

- 1. The reasonably probable use of property that results in the highest value. The four criteria that the highest and best use must meet are legal permissibility, physical possibility, financial feasibility, and maximum productivity.
- 2. The use of an asset that maximizes its potential and that is possible, legally permissible, and financially feasible. The highest and best use may be for continuation of an asset's existing use or for some alternative use. This is determined by the use that a market participant would have in mind for the asset when formulating the price that it would be willing to bid. (ISV)
- 3. The highest and most profitable use for which the property is adaptable and needed or likely to be needed in the reasonably near future. (Uniform Appraisal Standards for Federal Land Acquisitions)

Investment Value

- 1. The value of a property to a particular investor or class of investors based on the investor's specific requirements. Investment value may be different from market value because it depends on a set of investment criteria that are not necessarily typical of the market.
- 2. The value of an asset to the owner or a prospective owner for individual investment or operational objectives.

Lease

A contract in which rights to use and occupy land, space, or structures are transferred by the owner to another for a specified period of time in return for a specified rent.

Leased Fee Interest

The ownership interest held by the lessor, which includes the right to receive the contract rent specified in the lease plus the reversionary right when the lease expires.

Leasehold Interest

The right held by the lessee to use and occupy real estate for a stated term and under the conditions specified in the lease.

Liquidation Value

The most probable price that a specified interest in real property should bring under the following conditions:

- 1. Consummation of a sale within a short time period.
- 2. The property is subjected to market conditions prevailing as of the date of valuation.
- 3. Both the buyer and seller are acting prudently and knowledgeably.
- 4. The seller is under extreme compulsion to sell.
- 5. The buyer is typically motivated.
- 6. Both parties are acting in what they consider to be their best interests.
- 7. A normal marketing effort is not possible due to the brief exposure time.



- 8. Payment will be made in cash in U.S. dollars (or the local currency) or in terms of financial arrangements comparable thereto.
- 9. The price represents the normal consideration for the property sold, unaffected by special or creative financing or sales concessions granted by anyone associated with the sale.

This definition can also be modified to provide for valuation with specified financing terms.

Marketing Time

An opinion of the amount of time it might take to sell a real or personal property interest at the concluded market value level during the period immediately after the effective date of an appraisal. Marketing time differs from exposure time, which is always presumed to precede the effective date of an appraisal.

Market Value

The most probable price which a property should bring in a competitive and open market under all conditions requisite to a fair sale, the buyer and seller each acting prudently and knowledgeably, and assuming the price is not affected by undue stimulus. Implicit in this definition is the consummation of a sale as of a specified date and the passing of title from seller to buyer under conditions whereby:

- buyer and seller are typically motivated;
- both parties are well informed or well advised, and acting in what they consider their own best interests;
- a reasonable time is allowed for exposure in the open market;
- payment is made in terms of cash in U.S. dollars or in terms of financial arrangements comparable thereto; and
- the price represents the normal consideration for the property sold unaffected by special or creative financing or sales concessions granted by anyone associated with the sale.

(Source: Code of Federal Regulations, Title 12, Chapter I, Part 34.42[h]; also, Interagency Appraisal and Evaluation Guidelines, Federal Register, 75 FR 77449, December 10, 2010, page 77472)

Prospective Opinion of Value

A value opinion effective as of a specified future date. The term does not define a type of value. Instead, it identifies a value opinion as being effective at some specific future date. An opinion of value as of a prospective date is frequently sought in connection with projects that are proposed, under construction, or under conversion to a new use, or those that have not yet achieved sellout or a stabilized level of long-term occupancy.



Definition of Aggregate of Retail Values

The sum of the separate and distinct market value opinions for each of the units in a condominium, subdivision development, or portfolio of properties, as of the date of valuation. The aggregate of retail values does not represent the value of all the units as though sold together in a single transaction; it is simply the total of the individual market value conclusions.

(Source: The Dictionary of Real Estate Appraisal, Sixth Edition, Appraisal Institute, Chicago, Illinois, 2015)

Bulk Sale

The sale of multiple parcels of real estate to one buyer in one transaction. A bulk sale may include dissimilar properties in different locations or a group of lots or units in the same project. Typically, the bulk sale price is less than the sum of the values of the individual parcels.

(Source: The Dictionary of Real Estate Appraisal, Sixth Edition, Appraisal Institute, Chicago, Illinois, 2015)

Bulk Value

The value of multiple units, subdivided plots, or properties in a portfolio as though sold together in a single transaction.

(Source: The Dictionary of Real Estate Appraisal, Sixth Edition, Appraisal Institute, Chicago, Illinois, 2015)

Development Procedure

In land valuation, a technique for valuing undeveloped acreage that involves discounting the cost of development and the probable proceeds from the sale of developed sites.

(Source: The Dictionary of Real Estate Appraisal, Sixth Edition, Appraisal Institute, Chicago, Illinois, 2015)

Subdivision Development Method

A method of estimating land value when subdivision and developing a parcel of land is the highest and best use of that land. When all direct and indirect costs and entrepreneurial incentive are deducted from an estimate of the anticipated gross sales price of the finished lots (or the completed improvements on those lots), the resultant net sales proceeds are then discounted to present value at a market-derived rate over the development and absorption period to indicate the value of the land.

(Source: The Dictionary of Real Estate Appraisal, Sixth Edition, Appraisal Institute, Chicago, Illinois, 2015)

Allocation Method

1) The process of separating the contributory value of a component or part of an asset from the total value of the asset. 2) A method of estimating land value in which sales of improved properties are analyzed to establish a typical ratio of land value to total property value and this ratio is applied to the property being appraised or the comparable sale being analyzed."

(Source: The Dictionary of Real Estate Appraisal, Sixth Edition, Appraisal Institute, Chicago, Illinois, 2015)

Extraction

1) A method of estimating land value in which the depreciated cost of the improvements on an improved property is calculated and deducted from the total sale price to arrive at an estimated sale price for the land. 2) A method of deriving capitalization rates from property sales when sale price and net operating income are known.

(Source: The Dictionary of Real Estate Appraisal, Sixth Edition, Appraisal Institute, Chicago, Illinois, 2015)



Residual

The quantity left over; in appraising, a term used to describe the results of an appraisal procedure in which known components of value are accounted for, thus solving for the quantity that is left over, such as land residual or building residual.

(Source: The Dictionary of Real Estate Appraisal, Sixth Edition, Appraisal Institute, Chicago, Illinois, 2015)



Addendum D



Property Information



LEGAL DESCRIPTION

Being a 292.217 acre tract of land situated in the James Cumba Survey Abstract—242, the Jodb Biggs Survey Abstract—51, the John Davis Survey Abstract—254, and the Elias Alexander Survey Abstract—19, Collin County, Texas and being a portion of that certain called 579.400 acre tract of land, described as Tract II, as conveyed to Dynavest Joint Venture by deed of record in Volume 2288, Page 119, Deed Records of Collin County, Texas and being more particularly described by metes and bounds and follows:

BEGINNING at a 5/8—inch iron rod with a plastic cap stamped "Landpoint" set (hereinafter referred to as capped iron rod set) for the Northwest corner of the tract herein described in the North line of said 579.400 acre tract of land, same being the south line of a remainder of that certain called 100 acre tract of land as conveyed to Marvin L. Bunch or Linda K. Rogers, Trustee of the Bunch Living Trust by Document Number 2005—0011263, recorded in Volume 5843, Page 1119, Official Public Records of Collin County, Texas;

THENCE S89'30'00'E, with the North line of said 579.400 acre tract of land, same being the South line of said remainder of the called 100 acre tract, a distance of 2297.55 feet to a point at the Northeast corner of the herein described tract, and being in the East line of that certain called 1215.843 acre tract of land as conveyed to Dynavest Joint Venture by deed of record in Volume 2288, Page 110, Deed Records of Collin County, Texas, and also being in the centerline of Elm Creek;

THENCE with the East line of said 579.400 acre tract of land and the West line of said 1215.843 acre tract of land, and the meanders of the centerline of said Elm Creek, the following twenty—three (23) calls:

- 1) S00'54'05"W, a distance of 160.44 feet to a capped iron rod set;
- 2) S36'05'31 E, a distance of 124.81 feet to a capped iron rod set;
- 3) S07'19'29" W, a distance of 553.21 feet to a capped iron rod set;
- 4) S80°56'00 W, a distance of 362.90 feet to a capped iron rod set;
- 5) S38'15'13'W, a distance of 332.04 feet to a capped iron rod set;
- 6) S10°04'32'W, a distance of 271.51 feet to a capped iron rod set;
- 7) S54'06'16'W, a distance of 181.55 feet to a capped iron rod set;
- SO8'28'11"W, a distance of 147.80 feet to a capped iron rod set;
- S62'40'31"E, a distance of 153.52 feet to a capped iron rod set;
- 10) S20°47'48"E, a distance of 346.98 feet to a capped iron rod set;
- 11) S56'54'41 E, a distance of 296.19 feet to a capped iron rod set;
- 12) S16'45'56 E, a distance of 55.79 feet to a capped iron rod set;
- 13) S16'19'39'W, a distance of 277.69 feet to a capped iron rod set;
- 14) S12'42'42 E, a distance of 196.66 feet to a capped iron rod set;
- 15) S28'28'44 E, a distance of 123.07 feet to a capped iron rod set;
- 16) S00°00'00 E, a distance of 190.89 feet to a capped iron rod set;
- 17) S34*19'04 E, a distance of 209.63 feet to a capped iron rod set;
- 18) S19'17'22'W, a distance of 395.03 feet to a capped iron rod set;
- 19) S09'24'41'W, a distance of 333.41 feet to a capped iron rod set;
- 20) S13*59'33 E, a distance of 234.35 feet to a capped iron rod set;



- 21) S47*40'23 W, crossing through that certain remainder of a called 218.360 acre tract of land described as Tract No. 1 as conveyed to Dynavest Joint Venture by deed of record in Volume 2288, Page 125, Deed Records of Collin County, Texas, a distance of 264.27 feet to a capped iron rod set;
- 22) S16*59'14 W, continuing through said remainder of called 218.360 acre tract of land, a distance of 348.90 feet to a capped iron rod set;
- 23) S07'47'51 W, a distance of 499.92 feet to a capped iron rod set;

THENCE S15*12'20 W, departing the centerline of said Elm Creek, continuing with the East line of said 579.400 acre tract of land and the West line of said 1215.843 acre tract of land, a distance of 1659.85 feet to a capped iron rod set;

THENCE S33"44"35"W, continuing with the East line of said 579.400 acre tract of land and the West line of said 1215.843 acre tract of land, a distance of 215.20 feet to a capped iron rod set;

THENCE S56'45'49"W, continuing with the East line of said 579.400 acre tract of land and the West line of said 1215.843 acre tract of land, a distance of 314.03 feet to a capped iron rod set in the North line of Farm—to—Market Road 455 (variable width right—of—way), described as Parcel 1, as conveyed to the State of Texas by Document Number 2005—0062934, recorded in Volume 5917, Page 591, Official Public Records of Collin County, Texas;

THENCE with the South line of said 579.400 acre tract of land and the North line of said Farm—to—Market Road 455, the following six (6) calls:

- 1) S87°25'43'W, a distance of 84.55 feet to a capped iron rod set;
- N89*00'54*W, a distance of 83.16 feet to a capped iron rod set at the beginning of a non-tangential curve to the right;
- An arc distance of 150.44 feet with said non-tangential curve to the right, with a radius of 1545.00 feet, a central angle of 05'34'44", and having a Chord Bearing of N86'11'32"W, a chord distance of 150.38 feet to a capped iron rod set;
- 4) N83'24'10 W, a distance of 111.05 feet to a capped iron rod set;
- S06'40'13"W, a distance of 10.03 feet to a capped iron rod set where Farm—to—Market Road 455 changes from a variable width right—of—way to a 90 foot wide right—of—way;
- 6) N83'19'47 W, a distance of 339.20 feet to a capped iron rod set;

THENCE departing the South line of said 579.400 acre tract of land and the North line of said Farm—to—Market Road 455, and crossing through said 579.400 acre tract of land the following three (3) calls:

- N00°03'01"W, a distance of 1661.21 feet to a capped iron rod set for an interior ell corner of the herein described tract;
- 2) S89°57'41 W, a distance of 147.08 feet to a capped iron rod set;
- N00°26'51 E, a distance of 5386.54 feet to the POINT OF BEGINNING and containing 292.217 acres of land, more or less.



LEGAL DESCRIPTION

Being that certain 38.634 tract of land situated in the Jonathan Howard Survey, Abstract—442, the John Davis Survey, Abstract—254, and the William P. Allen Survey, Abstract—24, all in Collin County, Texas, being a part of that certain called 100.474 acre tract of land described in the deed to Dynavest Joint Venture recorded in Volume 2288, Page 119, Deed Records, Collin County, Texas and being more particularly described by metes and bounds and follows:

BEGINNING at a 5/8-inch iron rod with plastic cap stamped "Landpoint" set (herein referred to as capped iron rod set) in the North line of said 100.474 acre tract, same being in the West line of a 947.705 acre tract of land described to Jody Furlong Lawler recorded in Instrument No. 20180828001079900 of the Official Public Records of Collin County, Texas, from which a 1/2-inch iron rod found at the Northeast corner of said 100.474 acre tract bears, S89°47'54"E a distance of 1191.68 feet:

THENCE S16*14'08"E, severing said 100.474 acre tract, a distance of 1248.38 feet to a capped iron rod set in the South line of said 100.474 acre tract, same being the north line of a remainder of 100 acre tract of described in the deed to Marvin L. Bunch, or Linda K. Rodgers, Trustee of the Bunch Living Trust recorded in Volume 5843, Page 1120 of the Deed Records of Collin County, Texas;

THENCE S80.50'48"W, with the South line of 100.474 acre tract, same being the North line of said remainder of 100 acre tract a distance of 1578.33 feet to a capped iron rod set for corner;

THENCE N00°26'50"E, severing said 100.474 acre tract, a distance of 1207.15 feet to a capped iron rod set, from which a found nail near the Northwest corner of the 100.474 acre tract bears, N89°47'54"W a distance of 1169.57 feet;

THENCE S89°47'54"E, with the North line of the 100.474 acre tract, same being the West line of the 947.705 acre tract a distance of 1219.89 feet to the POINT OF BEGINNING and containing 38.634 acres of land.



Property Search

Property ID: 984938 - Tax Year:

2021

General Information

Property ID	984938
Property Status	Active
Geographic ID	R-6254-000-0020-1
Property Type	Real
Property Address	County Road 10 Celina, TX 75009
Total Land Area	50.5024 acres
Total Improvement Main	Area n/a
Abstract/Subdivision	John Davis Survey
Primary State Code	D1 (Qualified Open-space Ag Land)
Legal Description ABS	A0254 JOHN DAVIS SURVEY, TRACT 2, 50.5024 ACRES

Owner Information

Owner ID	1048006
Owner Name(s)	Oynavest Joint Venture Attn Robert L Swisher
Exemptions	None
Percent Ownership	100.00%
Mailing Address	24 Devonstone PI Dallas, TX 75248-7910

2021 Value Information

Improvement Homesite Value	\$0
Improvement Non-Homesite Value	\$0
Total Improvement Market Value	\$0
Land Homesite Value	\$0
Land Non-Homesite Value	\$0
Land Agricultural Market Value	\$909,043
Total Land Market Value	\$909,043
Total Market Value	\$909,043
Agricultural Use Loss	(-) \$903,804
Total Appraised Value	\$5,239
Homestead Cap Loss	\$0
Total Assessed Value	\$5,239

Entities

Taxing Entity	Tax Rate	Collected By	
CCL (Celina City)	0.645000 (2021 Rate)	Collin County Tax Office	
GCN (Collin County)	0.168087 (2021 Rate)	Collin County Tax Office	
JCN (Collin College)	0.081222 (2021 Rate)	Collin County Tax Office	
SCL (Celina ISD)	1.440900 (2021 Rate)	Collin County Tax Office	

Improvements

Our records don't show any improvement data for Property ID $984938\,$ in the year 2021.

Land Segments

Land Segment #1	Cropland
State Code	D1 (Qualified Open-space Ag Land)
Homesite	No
Market Value	\$243,763
Ag Use Value	1D1

https://www.collincad.org/propertysearch?prop=984938&year=2021

1/2



Collin CAD - Property Search

Land Size	13.5424 acres 589,907 sq. ft.

Land Segment #2	Improved Pasture
State Code	D1 (Qualified Open-space Ag Land)
Homesite	No
Market Value	\$665,280
Ag Use Value	1D1
Land Size	36.9600 acres 1,609,978 sq. ft.

Value History

Year	Improvement	Land	Market	Ag Loss	Appraised	HS Cap Loss	Assessed
2021	\$0	\$909,043	\$909,043	\$903,804	\$5,239	\$0	\$5,239
2020	\$0	\$909,043	\$909,043	\$903,642	\$5,401	\$0	\$5,401
2019	\$0	\$1,008,000	\$1,008,000	\$1,001,710	\$6,290	\$0	\$6,290
2018	\$0	\$1,008,000	\$1,008,000	\$1,001,750	\$6,250	\$0	\$6,250
2017	\$0	\$896,000	\$896,000	\$889,789	\$6,211	\$0	\$6,211

Deed History

Deed Date	Seller	Buyer	Instr#	Volume/Page
01/01/1986	STRANGE STEVEN B TRST	DYNAVEST JOINT VENTURE		22880119
04/01/1984	MOORE SANDRA LOUISE POPE	STRANGE STEVEN B TRST		18710202
	** n/a **	MOORE SANDRA LOUISE POPE		

SB 541 - Amends Section 25.027 of the Property Tax Code, effective September 1, 2005

$\underline{\textit{RESTRICTION}} \ \textit{ON} \ \textit{POSTING} \ \textit{DETAILED} \ \textit{IMPROVEMENT} \ \textit{INFORMATION} \ \textit{ON} \ \textit{INTERNET} \ \textit{WEBSITE};$

Information in appraisal records may not be posted on the Internet if the information is a photograph, sketch, or floor plan of an improvement to real properly that is designed primarily for use as a human residence. This section does not apply to an aerial photograph that depicts five or more separately owned buildings.

HB 394 - Amends Section 25.027 of the Property Tax Code, effective September 1, 2015

RESTRICTION ON POSTING AGE RELATED INFORMATION ON INTERNET WEBSITE:

Information in appraisal records may not be posted on the Internet if the information indicates the age of a property owner, including information indicating that a property owner is 65 years of age or older.

https://www.collincad.org/propertysearch?prop=984938&year=2021



Property Search

Property ID: 989372 - Tax Year:

2021

General Information

989372
Active
R-6024-000-0020-1
Real
6.5000 acres
n/a
W P Allen Survey
ified Open-space Ag Land)
P ALLEN SURVEY, TRACT 2, 6.5 ACRES

Owner Information

Owner ID	1048006
Owner Name(s)	Oynavest Joint Venture Attn Robert L Swisher
Exemptions	None
Percent Ownership	100.00%
Mailing Address	24 Devonstone PI Dallas, TX 75248-7910

2021 Value Information

Improvement Homesite Value	\$0
Improvement Non-Homesite Value	\$0
Total Improvement Market Value	\$0
Land Homesite Value	\$0
Land Non-Homesite Value	\$0
Land Agricultural Market Value	\$117,000
Total Land Market Value	\$117,000
Total Market Value	\$117,000
Agricultural Use Loss	(-) \$116,300
Total Appraised Value	\$700
Homestead Cap Loss	\$0
Total Assessed Value	\$700

Entities

Taxing Entity	Tax Rate	Collected By	
CCL (Celina City)	0.645000 (2021 Rate)	Collin County Tax Office	
GCN (Collin County)	0.168087 (2021 Rate)	Collin County Tax Office	
JCN (Collin College)	0.081222 (2021 Rate)	Collin County Tax Office	
SCL (Celina ISD)	1.440900 (2021 Rate)	Collin County Tax Office	

Improvements

Our records don't show any improvement data for Property ID 989372 in the year 2021.

Land Segments

Land Segment #1	Cropland
State Code	D1 (Qualified Open-space Ag Land)
Homesite	No
Market Value	\$39,780
Ag Use Value	1D1

https://www.collincad.org/propertysearch?prop=989372&year=2021

1/2



Collin CAD - Property Search

Land Size	2.2100 acres
	96 268 sq. ft

Land Segment #2	Improved Pasture
State Code	D1 (Qualified Open-space Ag Land)
Homesite	No
Market Value	\$77,220
Ag Use Value	1D1
Land Size	4.2900 acres 186,872 sq. ft.

Value History

Year	Improvement	Land	Market	Ag Loss	Appraised	HS Cap Loss	Assessed
2021	\$0	\$117,000	\$117,000	\$116,300	\$700	\$0	\$700
2020	\$0	\$117,000	\$117,000	\$116,281	\$719	\$0	\$719
2019	\$0	\$117,000	\$117,000	\$116,270	\$730	\$0	\$730
2018	\$0	\$117,000	\$117,000	\$116,275	\$725	\$0	\$725
2017	\$0	\$104,000	\$104,000	\$103,279	\$721	\$0	\$721

Deed History

Deed Date	Seller	Buyer	Instr#	Volume/Page
01/01/1986	MOORE SANDRA LOUISE POPE	DYNAVEST JOINT VENTURE		22880119
	** n/a **	MOORE SANDRA LOUISE POPE		

SB 541 - Amends Section 25.027 of the Property Tax Code, effective September 1, 2005

RESTRICTION ON POSTING DETAILED IMPROVEMENT INFORMATION ON INTERNET WEBSITE:

Information in appraisal records may not be posted on the Internet if the information is a photograph, sketch, or floor plan of an improvement to real property that is designed primarily for use as a human residence. This section does not apply to an aerial photograph that depicts five or more separately owned buildings.

HB 394 - Amends Section 25.027 of the Property Tax Code, effective September 1, 2015

RESTRICTION ON POSTING AGE RELATED INFORMATION ON INTERNET WEBSITE:

Information in appraisal records may not be posted on the Internet if the information indicates the age of a property owner, including information indicating that a property owner is 65 years of age or older.

https://www.collincad.org/propertysearch?prop=989372&year=2021

irr.

Property Search

Property ID: 995089 - Tax Year:

2021

General Information

Property ID	995089
Property Status	Active
Geographic ID	R-6442-000-0020-1
Property Type	Real
Total Land Area	37.9740 acres
Total Improvement Main	Area n/a
Abstract/Subdivision	Jonathan Howard Survey
Primary State Code	D1 (Qualified Open-space Ag Land)
Legal Description	ABS A0442 JONATHAN HOWARD SURVEY, TRACT 2, 37.974 ACRES

Owner Information

Owner ID	1048006
Owner Name(s)	Oynavest Joint Venture Attn Robert L Swisher
Exemptions	None
Percent Ownership	100.00%
Mailing Address	24 Devonstone Pl Dallas, TX 75248-7910

2021 Value Information

Improvement Homesite Value	\$0
Improvement Non-Homesite Value	\$0
Total Improvement Market Value	\$0
Land Homesite Value	\$0
Land Non-Homesite Value	\$0
Land Agricultural Market Value	\$683,532
Total Land Market Value	\$683,532
Total Market Value	\$683,532
Agricultural Use Loss	(-) \$679,441
Total Appraised Value	\$4,091
Homestead Cap Loss	\$0
Total Assessed Value	\$4,091

Entities

Taxing Entity	Tax Rate	Collected By	
CCL (Celina City)	0.645000 (2021 Rate)	Collin County Tax Office	
GCN (Collin County)	0.168087 (2021 Rate)	Collin County Tax Office	
JCN (Collin College)	0.081222 (2021 Rate)	Collin County Tax Office	
SCL (Celina ISD)	1.440900 (2021 Rate)	Collin County Tax Office	

Improvements

Our records don't show any improvement data for Property ID 995089 in the year 2021.

Land Segments

Land Segment #1	Cropland
State Code	D1 (Qualified Open-space Ag Land)
Homesite	No
Market Value	\$232,920
Ag Use Value	1D1

https://www.collincad.org/propertysearch?prop=995089&year=2021

1/2



Collin CAD - Property Search

Land Size	12.9400 acres
	563,666 sq. ft.

Land Segment #2	Improved Pasture
State Code	D1 (Qualified Open-space Ag Land)
Homesite	No
Market Value	\$450,612
Ag Use Value	1D1
Land Size	25.0340 acres 1,090,481 sq. ft.

Value History

Year	Improvement	Land	Market	Ag Loss	Appraised	HS Cap Loss	Assessed
2021	\$0	\$683,532	\$683,532	\$679,441	\$4,091	\$0	\$4,091
2020	\$0	\$683,532	\$683,532	\$679,328	\$4,204	\$0	\$4,204
2019	\$0	\$683,532	\$683,532	\$679,266	\$4,266	\$0	\$4,266
2018	\$0	\$683,532	\$683,532	\$679,293	\$4,239	\$0	\$4,239
2017	\$0	\$607,584	\$607,584	\$603,371	\$4,213	\$0	\$4,213

Deed History

Deed Date	Seller	Buyer	Instr#	Volume/Page
01/01/1986	MOORE POPE SANDRA LOUISE	DYNAVEST JOINT VENTURE		22880119
	FARISH LOUISE MRS	MOORE POPE SANDRA LOUISE		
	** n/a **	FARISH LOUISE MRS		

SB 541 - Amends Section 25.027 of the Property Tax Code, effective September 1, 2005

RESTRICTION ON POSTING DETAILED IMPROVEMENT INFORMATION ON INTERNET WEBSITE:

Information in appraisal records may not be posted on the Internet if the information is a photograph, sketch, or floor plan of an improvement to real properly that is designed primarily for use as a human residence. This section does not apply to an aerial photograph that depicts five or more separately owned buildings.

HB 394 - Amends Section 25.027 of the Property Tax Code, effective September 1, 2015

RESTRICTION ON POSTING AGE RELATED INFORMATION ON INTERNET WEBSITE:

Information in appraisal records may not be posted on the Internet if the information indicates the age of a property owner, including information indicating that a property owner is 65 years of age or older.

https://www.collincad.org/propertysearch?prop=995089&year=2021



Property Search

Property ID: 984956 - Tax Year:

2021

General Information

Property ID	984956
Property Status	Active
Geographic ID	R-6254-000-0040-1
Property Type	Real
Property Address	County Road 10 Celina, TX 75009
Total Land Area	92.5217 acres
Total Improvement N	lain Area n/a
Abstract/Subdivision	John Davis Survey
Primary State Code	D1 (Qualified Open-space Ag Land)
Legal Description	ABS A0254 JOHN DAVIS SURVEY, TRACT 4, 92.5217 ACRES

Owner Information

182888
Dynavest Joint Venture Aften Robert L Swisher
None
100.00%
24 Devonstone PI Dallas, TX 75248-7910

2021 Value Information

Improvement Homesite Value	\$0
Improvement Non-Homesite Value	\$0
Total Improvement Market Value	\$0
Land Homesite Value	\$0
Land Non-Homesite Value	\$0
Land Agricultural Market Value	\$1,665,391
Total Land Market Value	\$1,665,391
Total Market Value	\$1,665,391
Agricultural Use Loss	(-) \$1,655,698
Total Appraised Value	\$9,693
Homestead Cap Loss	\$0
Total Assessed Value	\$9,693

Entities

Tax Rate	Collected By	
0.645000 (2020 Rate)	Collin County Tax Office	
0.172531 (2020 Rate)	Collin County Tax Office	
0.081222 (2020 Rate)	Collin County Tax Office	
1.483200 (2020 Rate)	Collin County Tax Office	
	0.645000 (2020 Rate) 0.172531 (2020 Rate) 0.081222 (2020 Rate)	0.645000 (2020 Rate) Collin County Tax Office 0.172531 (2020 Rate) Collin County Tax Office 0.081222 (2020 Rate) Collin County Tax Office

Improvements

Our records don't show any improvement data for Property ID 984956 in the year 2021.

Land Segments

Land Segment #1	Cropland
State Code	D1 (Qualified Open-space Ag Land)
Homesite	No
Market Value	\$477,391
Ag Use Value	1D1
Land Size	26.5217 acres 1,155,285 sq. ft.



Land Segment #2	Improved Pasture
State Code	D1 (Qualified Open-space Ag Land)
Homesite	No
Market Value	\$1,188,000
Ag Use Value	1D1
Land Size	66.0000 acres 2,874,960 sq. ft.

Value History

Year	Improvement	Land	Market	Ag Loss	Appraised	HS Cap Loss	Assessed
2020	\$0	\$1,665,391	\$1,665,391	\$1,655,407	\$9,984	\$0	\$9,984
2019	\$0	\$1,800,000	\$1,800,000	\$1,788,768	\$11,232	\$0	\$11,232
2018	\$0	\$1,800,000	\$1,800,000	\$1,788,840	\$11,160	\$0	\$11,160
2017	\$0	\$1,600,000	\$1,600,000	\$1,588,908	\$11,092	\$0	\$11,092
2016	\$0	\$1,400,000	\$1,400,000	\$1,388,936	\$11,064	\$0	\$11,064

Deed History

Deed Date	Seller	Buyer	Instr#	Volume/Page	
01/01/1986	STRANGE STEVEN B TRST	DYNAVEST JOINT VENTURE		22880119	
04/01/1984	MOORE SANDRA POPE	STRANGE STEVEN B TRST		18710202	
	** n/a **	MOORE SANDRA POPE			

SB 541 - Amends Section 25.027 of the Property Tax Code, effective September 1, 2005

RESTRICTION ON POSTING DETAILED IMPROVEMENT INFORMATION ON INTERNET WEBSITE:

Information in appraisal records may not be posted on the Internet if the information is a photograph, sketch, or floor plan of an improvement to real property that is designed primarily for use as a human residence. This section does not apply to an aerial photograph that depicts five or more separately owned buildings.

HB 394 - Amends Section 25.027 of the Property Tax Code, effective September 1, 2015

RESTRICTION ON POSTING AGE RELATED INFORMATION ON INTERNET WEBSITE.

Information in appraisal records may not be posted on the Internet if the information indicates the age of a property owner, including information indicating that a property owner is 65 years of age or older.



Property Search

Property ID: 2575347 - Tax Year:

2021

General Information

Property ID	2575347
Property Status	Active
Geographic ID	R-6242-000-0010-1
Property Type	Real
Property Address	County Road 10 Celina, TX 75009
Total Land Area	309.7300 acres
Total Improvement Ma	ain Area n/a
Abstract/Subdivision	James Cumba Survey
Primary State Code	D2 (Farm & Ranch Imprv On Qualified Ag Land)
Legal Description	ABS A0242 JAMES CUMBA SURVEY, TRACT 1, 309.73 ACRES

Owner Information

182888
Dynavest Joint Venture Aften Robert L Swisher
None
100.00%
24 Devonstone Pl Dallas, TX 75248-7910

2021 Value Information

Improvement Homesite Value	\$0
Improvement Non-Homesite Value	\$894
Total Improvement Market Value	\$894
Land Homesite Value	\$0
Land Non-Homesite Value	\$0
Land Agricultural Market Value	\$5,575,140
Total Land Market Value	\$5,575,140
Total Market Value	\$5,576,034
Agricultural Use Loss	(-) \$5,542,602
Total Appraised Value	\$33,432
Homestead Cap Loss	\$0
Total Assessed Value	\$33,432

Entities

Taxing Entity	Tax Rate	Collected By	
CCL (Celina City)	0.645000 (2020 Rate)	Collin County Tax Office	
GCN (Collin County)	0.172531 (2020 Rate)	Collin County Tax Office	
JCN (Collin College)	0.081222 (2020 Rate)	Collin County Tax Office	
SCL (Celina ISD)	1.483200 (2020 Rate)	Collin County Tax Office	

Improvements

Improvement #1 Residentia			Residential
State Code	D2 (Farm &	Ranch Imprv On Qualified	d Ag Land)
Homesite			No
Market Valu	ue		\$426
Total Main	Area		n/a
Detail #	Туре	Year Built	Sq. Ft.

Land Segments

Land Segment #1	Cropland
State Code	D1 (Qualified Open-space Ag Land)
Homesite	No
Market Value	\$1,627,200
Ag Use Value	1D1
Land Size	90.4000 acres 3,937,824 sq. ft.



Detail #	Type	Year Built	Sq. Ft.
1	BARN - Bam	2013	240

Improvem	ent #2	F	Residential
State Code	D2 (Farm & Ran	ch Imprv On Qualified	d Ag Land)
Homesite			No
Market Val	ue		\$468
Total Main	Area		n/a
Detail #	Туре	Year Built	Sq. Ft.
1	BARN - Bam	2014	240

Land Segment #2	Improved Pasture
State Code	D1 (Qualified Open-space Ag Land)
Homesite	No
Market Value	\$3,947,940
Ag Use Value	1D1
Land Size	219.3300 acres 9,554,015 sq. ft.

Value History

Year	Improvement	Land	Market	Ag Loss	Appraised	HS Cap Loss	Assessed
2020	\$978	\$5,575,140	\$5,576,118	\$5,541,634	\$34,484	\$0	\$34,484
2019	\$1,061	\$5,974,020	\$5,975,081	\$5,936,755	\$38,326	\$0	\$38,326
2018	\$1,144	\$5,974,020	\$5,975,164	\$5,936,993	\$38,171	\$0	\$38,171
2017	\$1,221	\$5,310,240	\$5,311,461	\$5,273,438	\$38,023	\$0	\$38,023
2016	\$0	\$4,646,460	\$4,646,460	\$4,609,753	\$36,707	\$0	\$36,707

Deed History

Deed Date	Seller	Buyer	Instr#	Volume/Page

SB 541 - Amends Section 25.027 of the Property Tax Code, effective September 1, 2005

RESTRICTION ON POSTING DETAILED IMPROVEMENT INFORMATION ON INTERNET WEBSITE:

Information in appraisal records may not be posted on the Internet if the information is a photograph, sketch, or floor plan of an improvement to real property that is designed primarily for use as a human residence. This section does not apply to an aerial photograph that depicts five or more separately owned buildings.

HB 394 - Amends Section 25.027 of the Property Tax Code, effective September 1, 2015

RESTRICTION ON POSTING AGE RELATED INFORMATION ON INTERNET WEBSITE:

Information in appraisal records may not be posted on the Internet if the information indicates the age of a property owner, including information indicating that a property owner is 65 years of age or older.



Addendum E



Land Sales - Parcel 13, Phase 2 (Paper Lots)



Location & Property Identification

Property Name: Ashton Woods Pod

Sale - Dynavest

Sub-Property Type: Residential

Northwest corner of FM-455 Address:

> (Future GA Moore Parkway) and Future Legacy Drive

City/State/Zip: Celina, TX 75009

County: Collin Submarket: Celina

Market Orientation: Suburban

IRR Event ID: 2677027



Sale Information

Sale Price: \$22,990,000 Effective Sale Price: \$22,990,000 Sale Date: 08/02/2021 Sale Status: Closed \$/Acre(Gross): \$92,702 \$/Land SF(Gross): \$2.13 \$/Acre(Usable): \$92,702 \$/Land SF(Usable): \$2.13

\$22,000 /Unit \$/Unit:

Grantor/Seller: Centurion American

Acquisitions LLC

Grantee/Buyer: AW (Ashton Woods Homes)

Property Rights: Fee Simple

Terms of Sale: This site involved the trade for vacant land located on Turtle

Creek Boulevard, Dallas, Tx

Document Type: **Closing Statement** Recording No.: Not yet filed Verified By: **Ernest Gatewood** Verification Date: 08/11/2021 Confirmation Source: **Rex Glendenning** (972-250-1263

Verification Type: Confirmed-Seller Broker

Improvement and Site Data

Legal/Tax/Parcel ID: JR Worrall Survey Abstract

A1036/Tax #1014315

Acres(Usable/Gross): 248.00/248.00

Land-SF(Usable/Gross): 10,802,880/10,802,880

Usable/Gross Ratio: 1.00 No. of Units (Potential): 1045 Shape: Irregular **Gently Sloping** Topography:

Corner Lot: Yes

Frontage Type: 2 way, 1 lane each way

Zoning Code:

Zoning Desc.: Planned Development

Flood Plain: No

Utilities: Water Public, Sewer Source of Land Info.: **Engineering Report**

Comments

This sale is Parcel 10 from a larger 3,200-acre tract. The sale is subject to the extension of utilities and certain roadways within 24 months. This property is located in a MMD.



Location & Property Identification

Property Name: Mattamy Pod Sale

Sub-Property Type: Residential

Address: North side of Fred Smith

Parkway, west of FM 455

City/State/Zip: Celina, TX 75009

County: Collin Submarket: Celina Market Orientation: Suburban

IRR Event ID: 2673999



Sale Information

Sale Price: \$12,826,000 Effective Sale Price: \$12,826,000 08/02/2021 Sale Date: Sale Status: Closed \$93,620 \$/Acre(Gross): \$/Land SF(Gross): \$2.15 \$/Acre(Usable): \$93,620 \$/Land SF(Usable): \$2.15

\$/Unit: \$22,000 /Unit Grantor/Seller: Centurion American **Acquisitions LLC**

Grantee/Buyer: Mattamy Texas, LLC **Property Rights:** Fee Simple

Cash to seller Financing:

Document Type: Deed

20210810001607050 Recording No.: Verified By: **Ernest Gatewood** Verification Date: 06/29/2021 Confirmation Source: Rex Glendenning

(972-250-1263

Verification Type: Confirmed-Seller Broker Acres(Usable/Gross): 137.00/137.00 Land-SF(Usable/Gross): 5,967,720/5,967,720

Usable/Gross Ratio: 1.00 No. of Units (Potential): 583

Shape: Rectangular Topography: **Gently Sloping**

Corner Lot: No

Frontage Type: 2 way, 1 lane each way

Zoning Code:

Zoning Desc.: Planned Development

Flood Plain:

Source of Land Info.: **Engineering Report**

Comments

This sale is part of a larger 3,200-acre tract to be developed as Legacy Hills. The sale is subject to the extension of utilities and certain roadways within 24 months. This property is located in a MMD.

Improvement and Site Data

Legal/Tax/Parcel ID: John Ragsdale Survey Abstract

A0735/Tax #1003835

Location & Property Identification

Property Name: Land in Celina ETJ

Sub-Property Type: Residential, Single Family Land

Southwest corner of N. Address:

Louisiana Drive and CR-58

City/State/Zip: Celina ETJ, TX 75009

Collin County: Submarket: Celina Market Orientation: Suburban

IRR Event ID: 2674055



Sale Information

Sale Price: \$12,727,473 Effective Sale Price: \$12,727,473 Sale Date: 03/24/2021 Sale Status: Closed \$/Acre(Gross): \$57,000 \$/Land SF(Gross): \$1.31 \$/Acre(Usable): \$57,000 \$/Land SF(Usable): \$1.31

\$/Unit: \$16,255 /Unit

Grantor/Seller: Willie Douglas Moore

> Revocable Trust and Chan Chi Chu & Tsun Huei Chan & Paul

Chan

Grantee/Buyer: Pilatus Investments LLC

Property Rights: Fee Simple Financing: Cash to seller

Document Type: Deed

Recording No.: 20210325000596600 Verified By: **Ernest Gatewood** Verification Date: 07/02/2021

Confirmation Source: Brian Cramer (214) 734-5924 Verification Type: Confirmed-Seller Broker

Improvement and Site Data

Legal/Tax/Parcel ID: GA Wilson Survey, Abstract

> A1072/ Tax #1014547, 1014538 and 2120983

223.29/223.29 Acres(Usable/Gross):

Land-SF(Usable/Gross): 9,726,468/9,726,468

Usable/Gross Ratio: 1.00 No. of Units (Potential): 783

Shape: Rectangular Topography: Level

Corner Lot: Yes

Frontage Type: 2 way, 1 lane each way

Zoning Code: N/A

None (Unincorporated) Zoning Desc.:

Flood Plain: No

Utilities: Water Public Source of Land Info.: **Engineering Report**

Comments

Property is in the process or being brought into the city and is planned for 783 lots and is in the Celina ISD.



Location & Property Identification

Property Name: **Edgewood Creek**

Sub-Property Type: Residential

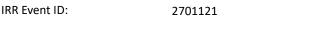
Address: North side of CR-428, east of

CR-1358

City/State/Zip: Celina, TX 75009

County: Denton Submarket: Celina Market Orientation: Suburban

Sale Information



Sale Price: \$14,000,000 Effective Sale Price: \$14,000,000 10/08/2020 Sale Date: Sale Status: Closed \$/Acre(Gross): \$56,794 \$/Land SF(Gross): \$1.30 \$/Acre(Usable): \$69,477 \$/Land SF(Usable): \$1.59

\$/Unit: \$16,529 /Unit

Grantor/Seller: Yousef Saadi, Bilal Nabahani,

Hikmat Mohammed

Grantee/Buyer: MM Edgewood Creek, LLC

Property Rights: Fee Simple Cash to seller Financing:

Document Type: Deed

Recording No.: 2020-163314

Rent Controlled:

Verified By: **Ernest Gatewood** Verification Date: 09/02/2021

Centurion American Group Confirmation Source:

Verification Type: Confirmed-Buyer

Improvement and Site Data

Legal/Tax/Parcel ID: 52621, 52672, 960071,

960118, 960159, 960214



Acres(Usable/Gross): 201.51/246.51

Land-SF(Usable/Gross): 8,777,601/10,737,801

Usable/Gross Ratio: 0.82 No. of Units (Potential): 847 Shape: Irregular Topography: Level Corner Lot: No Frontage Feet: 4069

Frontage Desc.: North side of CR-428, east of

CR-1358

Frontage Type: 2 way, 1 lane each way

Traffic Control at Entry: None Traffic Flow: Low Visibility Rating: Average

Development Agreement/City Zoning Code:

of Celina

Development Agreement/City Zoning Desc.:

of Celina

Flood Plain: Yes Flood Zone Designation: ΑE

Comm. Panel No.: 48121C0270G Date: 04/18/2011 Utilities: Water Public, Sewer

Source of Land Info.: **Engineering Report**

Comments

This property was placed within the Edgewood Creek PID before acquisition and is planned with 847 lots on 246.506 acres. The property is located within the Prosper ISD.



Comments (Cont'd)



Land Sales - Parcel 13, Phase 3 (Paper Lots)



Location & Property Identification

Property Name: Ashton Woods Pod

Sale - Dynavest

Sub-Property Type: Residential

Address: Northwest corner of FM-455

(Future GA Moore Parkway) and Future Legacy Drive

City/State/Zip: Celina, TX 75009

County: Collin Submarket: Celina

Market Orientation: Suburban

IRR Event ID: 2677027



Sale Information

Sale Price: \$22,990,000 Effective Sale Price: \$22,990,000 Sale Date: 08/02/2021 Sale Status: Closed \$/Acre(Gross): \$92,702 \$/Land SF(Gross): \$2.13 \$/Acre(Usable): \$92,702 \$/Land SF(Usable): \$2.13

\$/Unit: \$22,000 /Unit

Grantor/Seller: Centurion American

Acquisitions LLC

Grantee/Buyer: AW (Ashton Woods Homes)

Property Rights: Fee Simple

Terms of Sale: This site involved the trade for vacant land located on Turtle

Creek Boulevard, Dallas, Tx

Document Type: Closing Statement
Recording No.: Not yet filed
Verified By: Ernest Gatewood
Verification Date: 08/11/2021
Confirmation Source: Rex Glendenning
(972-250-1263

Verification Type: Confirmed-Seller Broker

Improvement and Site Data

Legal/Tax/Parcel ID: JR Worrall Survey Abstract

A1036/Tax #1014315

Acres(Usable/Gross): 248.00/248.00

Land-SF(Usable/Gross): 10,802,880/10,802,880

Usable/Gross Ratio: 1.00

No. of Units (Potential): 1045

Shape: Irregular

Topography: Gently Sloping

Corner Lot: Yes

Frontage Type: 2 way, 1 lane each way

Zoning Code: PD

Zoning Desc.: Planned Development

Flood Plain: No

Utilities: Water Public, Sewer Source of Land Info.: Engineering Report

Comments

This sale is Parcel 10 from a larger 3,200-acre tract. The sale is subject to the extension of utilities and certain roadways within 24 months. This property is located in a MMD.



Location & Property Identification

Property Name: Mattamy Pod Sale

Sub-Property Type: Residential

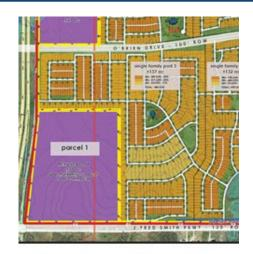
Address: North side of Fred Smith

Parkway, west of FM 455

City/State/Zip: Celina, TX 75009

Collin County: Submarket: Celina Market Orientation: Suburban

IRR Event ID: 2673999



Sale Information

Sale Price: \$12,826,000 Effective Sale Price: \$12,826,000 08/02/2021 Sale Date: Sale Status: Closed \$/Acre(Gross): \$93,620 \$/Land SF(Gross): \$2.15 \$/Acre(Usable): \$93,620 \$/Land SF(Usable): \$2.15

\$/Unit: \$22,000 /Unit Grantor/Seller: **Centurion American Acquisitions LLC**

Grantee/Buyer: Mattamy Texas, LLC **Property Rights:** Fee Simple

Cash to seller Financing:

Verified By: **Ernest Gatewood** Verification Date: 06/29/2021 Confirmation Source: **Rex Glendenning** (972-250-1263

Confirmed-Seller Broker

Document Type: Deed 20210810001607050 Recording No.:

Acres(Usable/Gross): 137.00/137.00 Land-SF(Usable/Gross): 5,967,720/5,967,720

Usable/Gross Ratio: 1.00 No. of Units (Potential): 583

Shape: Rectangular Topography: **Gently Sloping**

Corner Lot: No

Frontage Type: 2 way, 1 lane each way

Zoning Code:

Zoning Desc.: Planned Development

Flood Plain:

Source of Land Info.: **Engineering Report**

Comments

This sale is part of a larger 3,200-acre tract to be developed as Legacy Hills. The sale is subject to the extension of utilities and certain roadways within 24 months. This property is located in a MMD.

Improvement and Site Data

Legal/Tax/Parcel ID: John Ragsdale Survey Abstract

A0735/Tax #1003835

Verification Type:

Location & Property Identification

Property Name: Land in Celina ETJ

Sub-Property Type: Residential, Single Family Land

Address: Southwest corner of N.

Louisiana Drive and CR-58

City/State/Zip: Celina ETJ, TX 75009

County: Collin
Submarket: Celina
Market Orientation: Suburban

IRR Event ID: 2674055



Sale Information

\$12,727,473 Sale Price: **Effective Sale Price:** \$12,727,473 Sale Date: 03/24/2021 Sale Status: Closed \$/Acre(Gross): \$57,000 \$/Land SF(Gross): \$1.31 \$/Acre(Usable): \$57,000 \$/Land SF(Usable): \$1.31

\$/Unit: \$16,255 /Unit

Grantor/Seller: Willie Douglas Moore

Revocable Trust and Chan Chi Chu & Tsun Huei Chan & Paul

Chan

Grantee/Buyer: Pilatus Investments LLC

Property Rights: Fee Simple Financing: Cash to seller

Document Type: Deed

Recording No.: 20210325000596600

Verified By: Ernest Gatewood

Verification Date: 07/02/2021

Confirmation Source: Brian Cramer (214) 734-5924
Verification Type: Confirmed-Seller Broker

Improvement and Site Data

Legal/Tax/Parcel ID: GA Wilson Survey, Abstract

A1072/ Tax #1014547, 1014538 and 2120983

Acres(Usable/Gross): 223.29/223.29

Land-SF(Usable/Gross): 9,726,468/9,726,468

Usable/Gross Ratio: 1.00 No. of Units (Potential): 783

Shape: Rectangular

Topography: Level Corner Lot: Yes

Frontage Type: 2 way, 1 lane each way

Zoning Code: N/A

Zoning Desc.: None (Unincorporated)

Flood Plain: No

Utilities: Water Public

Source of Land Info.: Engineering Report

Comments

Property is in the process or being brought into the city and is planned for 783 lots and is in the Celina ISD.



Location & Property Identification

Property Name: Edgewood Creek

Sub-Property Type: Residential

Address: North side of CR-428, east of

CR-1358

City/State/Zip: Celina, TX 75009

County: Denton

Submarket: Celina

Market Orientation: Suburban

IRR Event ID: 2701121



Sale Price: \$14,000,000 Effective Sale Price: \$14,000,000 10/08/2020 Sale Date: Sale Status: Closed \$/Acre(Gross): \$56,794 \$/Land SF(Gross): \$1.30 \$/Acre(Usable): \$69,477 \$/Land SF(Usable): \$1.59

\$/Unit: \$16,529 /Unit

Grantor/Seller: Yousef Saadi, Bilal Nabahani,

Hikmat Mohammed

Grantee/Buyer: MM Edgewood Creek, LLC

Property Rights: Fee Simple Financing: Cash to seller

Document Type: Deed

Recording No.: 2020-163314

Rent Controlled: No

Verified By: Ernest Gatewood Verification Date: 09/02/2021

Confirmation Source: Centurion American Group

Verification Type: Confirmed-Buyer

Improvement and Site Data

Legal/Tax/Parcel ID: 52621, 52672, 960071,

960118, 960159, 960214



Acres(Usable/Gross): 201.51/246.51

Land-SF(Usable/Gross): 8,777,601/10,737,801

Usable/Gross Ratio: 0.82
No. of Units (Potential): 847
Shape: Irregular
Topography: Level
Corner Lot: No
Frontage Feet: 4069

Frontage Desc.: North side of CR-428, east of

CR-1358

Frontage Type: 2 way, 1 lane each way

Traffic Control at Entry: None
Traffic Flow: Low
Visibility Rating: Average

Zoning Code: Development Agreement/City

of Celina

Zoning Desc.: Development Agreement/City

of Celina

Flood Plain: Yes Flood Zone Designation: AE

Comm. Panel No.: 48121C0270G

Date: 04/18/2011

Utilities: Water Public, Sewer

Source of Land Info.: Engineering Report

Comments

This property was placed within the Edgewood Creek PID before acquisition and is planned with 847 lots on 246.506 acres. The property is located within the Prosper ISD.



Comments (Cont'd)



Land Sales - 40 Foot Lots



Location & Property Identification

Property Name: Homeplace at The

Columns - 40' Lots, Celina, TX

Sub-Property Type: Residential, Single Family Lot

Address: North side of Punk Carter

Parkway, south of CR-51

City/State/Zip: Celina, TX 75009

County: Collin
Submarket: Celina

Market Orientation: Suburban

Property Location: 2844 Hale Road

IRR Event ID: 2645426



Sale Information

 Sale Price:
 \$60,900

 Effective Sale Price:
 \$60,900

 Sale Date:
 01/14/2021

 Sale Status:
 Closed

 \$/Acre(Gross):
 \$631,743

 \$/Land SF(Gross):
 \$14.50

 \$/Unit:
 \$1,523 /Unit

Grantor/Seller: MM Columns Residential LLC

Grantee/Buyer: DR Horton-Texas LTD

Property Rights: Fee Simple Financing: Cash to seller

Terms of Sale: The base lot price was set at

\$60,000/lot (\$1,500/FF) at substantial completion in 3Q2020 with an annual 6.0%

escalation.

Document Type: Deed

Recording No.: 20210119000107050

Verified By: Shelley Sivakumar

Verification Date: 04/26/2021

Confirmation Source: Centurion American

Developers

Verification Type: Confirmed-Seller

Improvement and Site Data

Legal/Tax/Parcel ID: Homeplace at The Columns,

Block B, Lot 37/Tax ID

2812133

Acres(Gross): 0.10 Land-SF(Gross): 4,200 No. of Units (Potential): 40

Shape: Rectangular

Topography: Level Frontage Feet: 40

Frontage Desc.: 40' x 105'
Zoning Code: PD

Zoning Desc.: Planned Development

Flood Plain: No

Utilities: Water Public, Sewer Source of Land Info.: Engineering Report

Comments

Lots in this development are located in the Celina ISD. Home prices are ranging from \$290,000 to \$358,000.



Location & Property Identification

Property Name: Sandbrock Ranch, Phase

7 - 45' Lots

Sub-Property Type: Residential, Single Family Lot

Address: West side of FM-1385, north

of Bonar Road

City/State/Zip: Aubrey ETJ, TX 75009

County: Denton
Submarket: Celina

Market Orientation: Suburban

Property Location: 1929 Dappled Grey Avenue

IRR Event ID: 2656185



Sale Information

 Sale Price:
 \$58,363

 Effective Sale Price:
 \$58,363

 Sale Date:
 04/30/2021

 Sale Status:
 Closed

 \$/Acre(Gross):
 \$470,669

 \$/Land SF(Gross):
 \$10.81

 \$/Unit:
 \$1,297 /Unit

Grantor/Seller: Horizon/Deer Creek

Development Corporation

Grantee/Buyer: Highland Homes Dallas LLC

Property Rights: Fee Simple Financing: Cash to seller

Terms of Sale: The base lot price was set at

\$57,500/lot (\$1,278/FF) at substantial completion in 1Q21 with an annual 6.0%

escalation.

Document Type: Deed

Verified By:Shelley SivakumarVerification Date:05/21/2021Confirmation Source:Highland HomesVerification Type:Confirmed-Buyer

Improvement and Site Data

Legal/Tax/Parcel ID: Sandbrock Ranch, Phase 7,

Block C, Lot 7

Acres(Gross): 0.12 Land-SF(Gross): 5,400 No. of Units (Potential): 45

Shape: Rectangular Topography: Level Frontage Feet: 45 Frontage Desc.: 45' x 120' Zoning Code: None - ETJ Zoning Desc.: None - ETJ

Flood Plain: No

Utilities: Water Public, Sewer Source of Land Info.: Public Records

Comments

Lots in this multiphase development are located in the Denton ISD. Home prices are ranging from \$336,000 to \$378,000.



Location & Property Identification

Property Name: Union Park, Phase 4A - 40'

Lots

Sub-Property Type: Residential, Single Family Lot

Address: South side off Union Park

Boulevard, west of FM-1385

City/State/Zip: Little Elm, TX 76227

County: Denton

Submarket: Aubrey

Market Orientation: Suburban

IRR Event ID: 2451283



Sale Information

 Sale Price:
 \$50,000

 Effective Sale Price:
 \$50,000

 Sale Date:
 12/18/2019

 Sale Status:
 Closed

 \$/Acre(Gross):
 \$495,050

 \$/Land SF(Gross):
 \$1.36

 \$/Unit:
 \$1,250 /Unit

Grantor/Seller: Union Park Phase 4A LP Grantee/Buyer: D. R. Horton Texas LTD

Property Rights: Fee Simple Financing: Cash to seller

Terms of Sale: The base lot price of

\$50,000/lot (\$1,250/FF) was set in 01/19 with an annual

6.0% escalation.

Document Type: Deed

Verified By: Shelley Sivakumar Verification Date: 05/05/2020

Confirmation Source: David Booth (D. R. Horton

Homes)

Verification Type: Confirmed-Buyer

Legal/Tax/Parcel ID: Union Park, Phase 4A, Block E,

Lot 8/Tax ID 747392

Acres(Gross): 0.10 Land-SF(Gross): 4,400 No. of Units (Potential): 40

Shape: Rectangular
Topography: Level
Frontage Feet: 40
Frontage Desc.: 40' x 110'
Zoning Code: Single-Family
Zoning Desc.: Single-Family

Flood Plain: No

Utilities: Water Public, Sewer Source of Land Info.: Public Records

Comments

Lots in this development are located in the Denton ISD. Home prices are ranging from \$242,000 to \$312,000.

Improvement and Site Data



Location & Property Identification

Property Name: Parks at Wilson Creek - 40'

Lots

Sub-Property Type: Residential, Single Family Lot

Address: East/West sides of Roseland

Parkway, north of Future Collin County Outer Loop

City/State/Zip: Celina, TX 75009

County: Collin
Submarket: Celina
Market Orientation: Suburban

IRR Event ID: 2679811



Sale Information

 Sale Price:
 \$56,000

 Effective Sale Price:
 \$56,000

 Sale Date:
 12/31/2022

 Sale Status:
 In-Contract

 \$/Acre(Gross):
 \$530,303

 \$/Land SF(Gross):
 \$12.17

 \$/Unit:
 \$1,400 /Unit

Grantor/Seller: The Parks at Wilson Creek, L.P.

Grantee/Buyer: Highland Homes - Dallas, LLC

Property Rights: Fee Simple Financing: Cash to seller

Terms of Sale: The base lot price was set at

\$56,000/lot with substantial completion expected by December 31, 2022. Lots are contracted with an annual 6.5% escalation, a \$3,500/lot marketing and amenity fee, and a \$3,000/lot school fee.

Document Type: Contract of Sale
Verified By: Shelley Sivakumar

Verification Date: 07/15/2021

Confirmation Source: James Melino
Verification Type: Confirmed-Seller

Improvement and Site Data

Legal/Tax/Parcel ID: Charles P. Rice 320-acre

Survey, Abst. 771; J.B.

731, Collin County,TX

Wilmeth 78-acre Survey, Abst. 985; J.B. Wilmeth 320-acre Survey, Abst. 983; Levin Routh 640-acre Survey, Abst. 779; Samuel Queen Survey, Abst.

Acres(Gross): 0.11
Land-SF(Gross): 4,600
No. of Units (Potential): 40

Shape: Rectangular
Topography: Level
Corner Lot: No
Frontage Desc.: 40' x 115'

Zoning Code: Development Agreement Zoning Desc.: Development Agreement

Flood Plain: No

Utilities: Water Public, Sewer

Utilities Desc.: PID

Source of Land Info.: Engineering Report



Comments

This is a proposed master-planned development which is being placed into a Public Improvement District. Phase 1 is planned to be developed with 357 lots with 40', 50', and 60' frontages. The 40' lots are contracted with 63 lots to Highland Homes and 63 lots to Perry Homes at the same contract terms. Lots are located in the Celina ISD.



Location & Property Identification

Property Name: Cambridge Crossing - 40' Lots

Sub-Property Type: Residential, Single Family Lot

Address: Northeast quadrant of Legacy

Drive and Punk Carter

Parkway

City/State/Zip: Celina, TX 75009

County: Collin
Submarket: Celina
Market Orientation: Suburban

IRR Event ID: 2679831



Sale Information

 Sale Price:
 \$56,000

 Effective Sale Price:
 \$56,000

 Sale Date:
 03/31/2022

 Sale Status:
 In-Contract

 \$/Acre(Gross):
 \$530,303

 \$/Land SF(Gross):
 \$12.17

 \$/Unit:
 \$1,400 /Unit

Grantor/Seller: Tollway/Outer Loop LP
Grantee/Buyer: Highland Homes - Dallas, LLC

Property Rights: Fee Simple Financing: Cash to seller

Terms of Sale: The base lot price was set at

\$56,000/lot at expected substantial completion by March 2022. Lots are contracted with an annual

6.5% escalationl.

Document Type: Contract of Sale
Verified By: Shelley Sivakumar

Verification Date: 07/15/2021
Confirmation Source: James Melino
Verification Type: Confirmed-Seller

Improvement and Site Data

Legal/Tax/Parcel ID: Phase is under construction

Acres(Gross): 0.11 Land-SF(Gross): 4,600 No. of Units (Potential): 40

Shape: Rectangular Topography: Level Frontage Feet: 40 Frontage Desc.: 40' x 115'

Zoning Code: Planned Development Zoning Desc.: Planned Development

Flood Plain: No

Utilities:Water Public, SewerUtilities Desc.:Cambridge Crossing PIDSource of Land Info.:Engineering Report

Comments

This is a new phase currently under construction in this master-planned residential development. Lots are located in the Celina ISD.





Location & Property Identification

Property Name: Lilyana, Phase 3 - 50' Lots
Sub-Property Type: Residential, Single Family Lot

Address: North side of Ladys Mantle

Way, north of Frontier

Parkway

City/State/Zip: Celina, TX 75009

County: Collin Submarket: Celina

Market Orientation: Suburban

Property Location: 1440 Ladys Mantle Way

IRR Event ID: 2677541



Sale Information

Sale Price: \$72,670 Effective Sale Price: \$72,670 Sale Date: 06/25/2021 Sale Status: Closed \$/Acre(Gross): \$506,411 \$/Land SF(Gross): \$11.63 \$/Unit: \$1,453 /Unit Grantor/Seller: Lilyana Phase 3, LLC

Grantee/Buyer: Highland Homes - Dallas, LLC

Property Rights: Fee Simple Financing: Cash to seller

Terms of Sale: The base lot price was set at

\$70,000/lot in 1Q21 with an annual 6.0% escalation.

Dood

Document Type: Deed

Recording No.: 20210625001294120
Verified By: Shelley Sivakumar

Verification Date: 07/12/2021

Confirmation Source: Kim Comiskey (Hillwood

Communities)

Verification Type: Confirmed-Seller

Legal/Tax/Parcel ID: Lilyana, Phase 3, Block E, Lot

6/Tax ID 2826574

Acres(Gross): 0.14
Land-SF(Gross): 6,250
No. of Units (Potential): 50

Shape: Rectangular Topography: Level Frontage Feet: 50 Frontage Desc.: 50' x 125'

Zoning Code: Development Agreement - PID

Zoning Desc.: Development

Agreement - Wells South PID

Flood Plain: No

Utilities: Water Public, Sewer Source of Land Info.: Public Records

Comments

Lots in this master-planned residential development are located in the city of Celina and are within the Prosper ISD. Home prices are ranging from \$373,000 to \$495,000.

Improvement and Site Data

Lilyana, Phase 3 - 50' Lots



Location & Property Identification

Property Name: Bluewood, Phase 4 - 50' Lots
Sub-Property Type: Residential, Single Family Lot

Address: North side of Cobalt Drive,

north of Ownsby Parkway

City/State/Zip: Celina, TX 75009

County: Collin Submarket: Celina

Market Orientation: Suburban

Property Location: 1116 Cobalt Drive

IRR Event ID: 2474714



Sale Information

 Sale Price:
 \$63,750

 Effective Sale Price:
 \$63,750

 Sale Date:
 02/25/2021

 Sale Status:
 Closed

 \$/Acre(Gross):
 \$482,955

 \$/Land SF(Gross):
 \$11.09

 \$/Unit:
 \$1,275 /Unit

Grantor/Seller: Bluewood, Phase 4, LLC Grantee/Buyer: D.R. Horton - Texas, Ltd.

Property Rights: Fee Simple Financing: Cash to seller

Terms of Sale: This represents the purchase

of 47 - 50' lots in bulk at substantial completion.

Document Type: Deed

Recording No.: 20210224000359320

Verified By: Shelley Sivakumar

Verification Date: 07/12/2021

Confirmation Source: Kim Comiskey

(Hillwood - 972-571-6687)

Verification Type: Confirmed-Seller

Legal/Tax/Parcel ID: Bluewood, Phase 4, BlockH, Lot 23/Tax ID 2830081

Acres(Gross): 0.13 Land-SF(Gross): 5,750 No. of Units (Potential): 50

Shape: Rectangular Topography: Level Frontage Feet: 50 Frontage Desc.: 50' x 115'

Zoning Code: Development Agreement - PID

Zoning Desc.: Development

Agreement - Wells North PID

Flood Plain: No

Utilities: Water Public, Sewer Source of Land Info.: Public Records

Comments

Lots in Phase 4 are located within the Celina ISD and are in the Wells North PID. Home prices are ranging from \$349,000 - \$505,000.

Improvement and Site Data

Bluewood, Phase 4 - 50' Lots



Location & Property Identification

Property Name: The Homestead at Ownsby

Farms, Phase 1 - 50' Lots

Residential, Single Family Lot Sub-Property Type:

Address: West side of John Campbell

Trail, west of SH-289 (Preston

Road)

City/State/Zip: Celina, TX 75009

County: Collin Submarket: Celina

Market Orientation: Suburban

Property Location: 3808 Horseshoe Trail

IRR Event ID: 2509164



Sale Information

Sale Price: \$65,819 Effective Sale Price: \$65,819 01/02/2020 Sale Date: Sale Status: Closed \$/Acre(Gross): \$477,988 \$/Land SF(Gross): \$10.97 \$/Unit: \$1,316 /Unit

Grantor/Seller: CADG Ownsby Farms, LLC Grantee/Buyer: Megatel Homes, LLC

Property Rights: Fee Simple Cash to seller Financing:

Terms of Sale: The base lot price was set at

\$60,000/lot (\$1,200/FF) in May 2018 with an annual 6% escalation. Homebuilders also pay an additional \$1,000/lot amenity fee and \$500/lot

marketing fee.

Confirmed-Seller

Document Type: Deed

Verification Type:

Recording No.: 20200103000015440 Verified By: Shelley Sivakumar Verification Date: 10/01/2020 Confirmation Source: **Centurion American**

Comments

Lots in this development are located in the Celina ISD. Home prices are ranging from \$250,000 to \$320,000. The development is located in the Ownsby Farms PID.

Improvement and Site Data

Legal/Tax/Parcel ID: The Homestead at Ownsby

Farms, Block J, Lot 3/Tax ID

2779194

0.14 Acres(Gross): Land-SF(Gross): 6,000 No. of Units (Potential): 50

Shape: Rectangular Topography: Level Frontage Feet: 50 50' x 120' Frontage Desc.: Zoning Code: PD - 39

Zoning Desc.: Planned Development

Flood Plain:

Utilities: Water Public, Sewer Source of Land Info.: **Engineering Report**

The Homestead at Ownsby Farms, Phase 1 - 50' Lots



Location & Property Identification

Property Name: Creeks of Legacy West, Phase

2 - 50' Lots

Sub-Property Type: Residential, Single Family Lot

Address: Northwest of Frontier

Parkway and Legacy Drive

City/State/Zip: Celina, TX 75009

County: Denton
Submarket: Celina

Market Orientation: Suburban

IRR Event ID: 2509112



Sale Information

 Sale Price:
 \$70,000

 Effective Sale Price:
 \$70,000

 Sale Date:
 08/21/2020

 Sale Status:
 Closed

 \$/Acre(Gross):
 \$508,351

 \$/Land SF(Gross):
 \$11.67

 \$/Unit:
 \$1,400 /Unit

Grantor/Seller: CADG Creek of Legacy

Stonegate LLC

Grantee/Buyer: KB Home Lone Star, Inc.

Property Rights: Fee Simple Financing: Cash to seller

Terms of Sale: This represents a "bulk" sale

of 146 lots of 50' lots in Phase 2 at \$70,000 (\$1,400/FF).

Document Type: Deed

Recording No.: 2020-129790

Verified By: Shelley Sivakumar

Verification Date: 10/01/2020

Confirmation Source: Centurion American

Verification Type: Confirmed-Seller

Legal/Tax/Parcel ID: Creeks of Legacy West, Phase

2, Block J, Lot 24/Tax ID

775376

Acres(Gross): 0.14 Land-SF(Gross): 6,000 No. of Units (Potential): 50

Shape: Rectangular

Topography: Level
Frontage Feet: 50
Frontage Desc.: 50' x 120'
Zoning Code: PD

Zoning Desc.: Planned Development

Flood Plain: No

Utilities: Water Public, Sewer Source of Land Info.: Past Appraisal

Comments

Phase 2 was completed in late July 2020. This sale represents a "bulk" purchase of 146 lots. Lots are located in the Prosper ISD. Home prices are ranging from \$300,000 to \$350,000.

Improvement and Site Data

Creeks of Legacy West, Phase 2 - 50' Lots



Location & Property Identification

Property Name: Sutton Fields II, Proposed

Phases 8A & 8B - 50' Lo

Sub-Property Type: Residential, Single Family Lot

Address: North side of Crutchfield

Drive, east of FM-1385

City/State/Zip: Celina, TX 75009

County: Denton

Submarket: Celina

Market Orientation: Suburban

IRR Event ID: 2511985



Sale Information

 Sale Price:
 \$60,000

 Effective Sale Price:
 \$60,000

 Sale Date:
 10/01/2021

 Sale Status:
 In-Contract

 \$/Acre(Gross):
 \$454,545

 \$/Land SF(Gross):
 \$10.43

 \$/Unit:
 \$1,200 /Unit

Grantor/Seller: CADG Sutton Fields II LLC
Grantee/Buyer: D.R. Horton Homes

Property Rights: Fee Simple

Financing: Fee simple

Cash to seller

Terms of Sale: The base lot price is set at

\$60,000/lot (\$1,200/FF) with an annual 6% escalation, a \$1,500/lot amenity center fee, and \$500/lot marketing fee.

Document Type: Contract of Sale
Verified By: Shelley Sivakumar
Verification Date: 10/08/2020

Confirmation Source: Centurion American
Verification Type: Confirmed-Seller

Legal/Tax/Parcel ID: Sutton Fields II, Proposed 116

lots in Phases 8A & 8B

Acres(Gross): 0.13 Land-SF(Gross): 5,750 No. of Units (Potential): 50

Shape: Rectangular
Topography: Level
Frontage Feet: 50
Frontage Desc.: 50' x 115'
Zoning Code: PD

Zoning Desc.: Planned Development

Flood Plain: No

Utilities:Water Public, SewerUtilities Desc.:Sutton Fields II PIDSource of Land Info.:Public Records

Comments

Phases 8A and 8B are proposed to be developed with a total of 116 lots. The development is located in the Prosper ISD. Home prices are projected to range from \$240,000 to \$300,000 in these phases.

Improvement and Site Data

Sutton Fields II, Proposed Phases 8A & 8B - 50' Lo

Legacy Hills Public Improvement District (Tract 13 and Tract 14)



Location & Property Identification

Property Name: Parks at Wilson Creek - 50'

Lots

Sub-Property Type: Residential, Single Family Lot

Address: East/West sides of Roseland

Parkway, north of Future Collin County Outer Loop

City/State/Zip: Celina, TX 75009

County: Collin
Submarket: Celina
Market Orientation: Suburban

IRR Event ID: 2679813



Sale Information

 Sale Price:
 \$70,000

 Effective Sale Price:
 \$70,000

 Sale Date:
 12/31/2022

 Sale Status:
 In-Contract

 \$/Acre(Gross):
 \$508,351

 \$/Land SF(Gross):
 \$11.67

 \$/Unit:
 \$1,400 /Unit

Grantor/Seller: The Parks at Wilson Creek, L.P.

Grantee/Buyer: Highland Homes - Dallas, LLC

Property Rights: Fee Simple Financing: Cash to seller

Terms of Sale: The base lot price was set at

\$70,000/lot with substantial completion expected by December 31, 2022. The lots are contracted with an annual 6.5% escalation, a \$3,500/lot marketing and amenity fee, and a \$3,000/lot school fee.

Document Type: Contract of Sale
Verified By: Shelley Sivakumar

Verification Date: 07/15/2021
Confirmation Source: James Melino
Verification Type: Confirmed-Seller

Improvement and Site Data

Legal/Tax/Parcel ID: Charles P. Rice 320-acre

Survey, Abst. 771; J.B.

Wilmeth 78-acre Survey, Abst. 985; J.B. Wilmeth 320-acre Survey, Abst. 983; Levin Routh 640-acre Survey, Abst. 779; Samuel Queen Survey, Abst.

731, Collin County,TX

Acres(Gross): 0.14 Land-SF(Gross): 6,000 No. of Units (Potential): 50

Shape: Rectangular Topography: Level Corner Lot: No

Frontage Desc.: 50' x 120'

Zoning Code: Development Agreement Zoning Desc.: Development Agreement

Flood Plain: No

Utilities: Water Public, Sewer

Utilities Desc.: PID

Parks at Wilson Creek - 50' Lots

Legacy Hills Public Improvement District (Tract 13 and Tract 14)



Improvement and Site Data (Cont'd)

Source of Land Info.: Engineering Report

Comments

This is a proposed master-planned development which is being placed into a Public Improvement District. Phase 1 is planned to be developed with 357 lots with 40', 50', and 60' frontages. The 50' lots are contracted with 66 lots to Highland Homes and 66 lots to David Weekley Homes at the same contract terms. Lots are located in the Celina ISD.



Location & Property Identification

Property Name: Cambridge Crossing - 50' Lots

Sub-Property Type: Residential, Single Family Lot

Address: Northeast quadrant of Legacy

Drive and Punk Carter

Parkway

City/State/Zip: Celina, TX 75009

County: Collin Submarket: Celina

Market Orientation: Suburban

IRR Event ID: 2679828



Sale Information

 Sale Price:
 \$70,000

 Effective Sale Price:
 \$70,000

 Sale Date:
 03/31/2022

 Sale Status:
 In-Contract

 \$/Acre(Gross):
 \$508,351

 \$/Land SF(Gross):
 \$11.67

 \$/Unit:
 \$1,400 /Unit

Grantor/Seller: Tollway/Outer Loop LP
Grantee/Buyer: Highland Homes - Dallas, LLC

Property Rights: Fee Simple Financing: Cash to seller

Terms of Sale: The base lot price was set at

\$70,000/lot for substantial completion by March 2022. Lots are contracted with an annual 6.5% oscalation.

annual 6.5% escalation.

Document Type: Contract of Sale

Verified By: Shelley Sivakumar

Verification Date: 07/15/2021

Confirmation Source: James Melino

Verification Type: Confirmed-Seller

Improvement and Site Data

Legal/Tax/Parcel ID: This proposed phase is

currently under construction

Acres(Gross): 0.14
Land-SF(Gross): 6,000
No. of Units (Potential): 50

Shape: Rectangular Topography: Level Frontage Feet: 50 Frontage Desc.: 50' x 120'

Zoning Code: Planned Development Zoning Desc.: Planned Development

Flood Plain: No

Utilities: Water Public, Sewer
Utilities Desc.: Cambridge Crossing PID
Source of Land Info.: Engineering Report

Comments

This is a new phase currently under construction in this master-planned residential development. Lots are located in the Celina ISD.

Cambridge Crossing - 50' Lots



Land Sales - 60 Foot Lots



Location & Property Identification

Property Name: Lilyana, Phase 2A-2 - 60' Lots

Sub-Property Type: Residential, Single Family Lot

Address: North side of Daisy Corner

Drive, west of Wells Road

(CR-84)

City/State/Zip: Celina, TX 75009

County: Collin
Submarket: Celina

Market Orientation: Suburban

Property Location: 1712 Daisy Corner Drive

IRR Event ID: 2677544



Sale Price: \$87,065 Effective Sale Price: \$87,065 Sale Date: 07/12/2021 Sale Status: Closed \$/Acre(Gross): \$526,709 \$/Land SF(Gross): \$12.09 \$/Unit: \$1,451 /Unit Grantor/Seller: Lilyana Phase 3, LLC

Grantee/Buyer: American Legend Homes LLC

Property Rights: Fee Simple Financing: Cash to seller

Terms of Sale: The base lot price was set at

\$84,000/lot in 01/21 with an

annual 6.0% escalation.

Document Type: Deed

Recording No.: 20210617001223790
Verified By: Shelley Sivakumar

Verification Date: 07/12/2021

Confirmation Source: Kim Comiskey (Hillwood

Communities)

Verification Type: Confirmed-Seller

Sale Information

Lot 14/Tax ID 2826407

Acres(Gross): 0.17

Land-SF(Gross): 7,200

No. of Units (Potential): 60

Shape: Rectangular

Topography: Level

Legal/Tax/Parcel ID:

Topography: Level
Frontage Feet: 60
Frontage Desc.: 60' x 120'

Zoning Code: Development Agreement

Zoning Desc.: Development

Agreement - Wells South PID

Lilyana, Phase 2A-2, Block E,

Flood Plain: No

Utilities: Water Public, Sewer Source of Land Info.: Public Records

Comments

Lots in this master-planned residential development are located in the city of Celina, and are within the Prosper ISD. Home prices are ranging from \$439,000 to \$533,000.

Improvement and Site Data



Location & Property Identification

Property Name: Bluewood, Phase 4 - 60' Lots
Sub-Property Type: Residential, Single Family Lot

Address: North side of Cobalt Drive,

north of Ownsby Parkway

City/State/Zip: Celina, TX 75009

County: Collin Submarket: Celina

Market Orientation: Suburban

Property Location: 1112 Cobalt Drive

IRR Event ID: 2474692



Sale Information

 Sale Price:
 \$75,000

 Effective Sale Price:
 \$75,000

 Sale Date:
 02/22/2021

 Sale Status:
 Closed

 \$/Acre(Gross):
 \$473,485

 \$/Land SF(Gross):
 \$10.87

 \$/Unit:
 \$1,250 /Unit

Grantor/Seller: Bluewood Phase 4, LLC
Grantee/Buyer: M/I Homes of DFW, LLC

Property Rights: Fee Simple Financing: Cash to seller

Terms of Sale: This lot price represents a bulk

purchase of 24 lots - 60' and 31 lots - 50' lots in one transaction at substantial

completion.

Document Type: Deed

Recording No.: 20210224000359320

Verified By: Shelley Sivakumar

Verification Date: 05/10/2021

Confirmation Source: Kim Comiskey

(Huffines - 972-571-6687)

Verification Type: Confirmed-Seller

Improvement and Site Data

Legal/Tax/Parcel ID: Bluewood, Phase 4, Block M,

Lot 14/Tax ID 2830237

Acres(Gross): 0.16 Land-SF(Gross): 6,900 No. of Units (Potential): 60

Shape: Rectangular
Topography: Level
Frontage Feet: 60
Frontage Desc.: 60' x 115'
Zoning Code: PID

Zoning Desc.: Wells North Public Improvement District

Flood Plain: No

Utilities: Water Public, Sewer Source of Land Info.: Public Records

Comments

Lots in Phase 4 are located in the Wells North PID and are within the Celina ISD. Home prices are ranging from \$349,000 - \$505,000.



Location & Property Identification

Property Name: The Homestead at Ownsby

Farms, Phase 1 - 60' Lots

Sub-Property Type: Residential, Single Family Lot

Address: West side of John Campbell

Trail, west of SH-289 (Preston

Road)

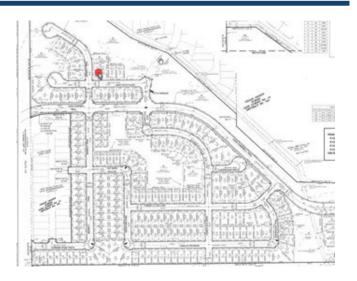
City/State/Zip: Celina, TX 75009

County: Collin Submarket: Celina

Market Orientation: Suburban

Property Location: 3620 Bennett Trail

IRR Event ID: 2509172



Sale Information

 Sale Price:
 \$80,948

 Effective Sale Price:
 \$80,948

 Sale Date:
 06/10/2020

 Sale Status:
 Closed

 \$/Acre(Gross):
 \$489,704

 \$/Land SF(Gross):
 \$11.24

 \$/Unit:
 \$1,349 /Unit

Grantor/Seller: CADG Ownsby Farms, LLC
Grantee/Buyer: Megatel Homes, LLC

Property Rights: Fee Simple Financing: Cash to seller

Terms of Sale: The base lot price was set at

\$72,000/lot (\$1,200/FF) in May 2018 with an annual

6.0% escalation. Homebuilders also pay \$1,000/lot amenity fee and \$500/lot marketing fee.

Document Type: Deed

Recording No.: 20200612000877470

Verified By: Shelley Sivakumar

Verification Date: 10/01/2020

Confirmation Source: Centurion American
Verification Type: Confirmed-Seller

Improvement and Site Data

Legal/Tax/Parcel ID: The Homestead at Ownsby

Farms, Block A, Lot 14/Tax ID

2779049

Acres(Gross): 0.17 Land-SF(Gross): 7,200 No. of Units (Potential): 60

Shape: Rectangular
Topography: Level
Frontage Feet: 60
Frontage Desc.: 60' x 120'
Zoning Code: PD - 39

Zoning Desc.: Planned Development

Flood Plain: No

Utilities: Water Public, Sewer Source of Land Info.: Engineering Report

Comments

Lots in this development are located in the Celina ISD. Home prices are ranging from \$300,000 to \$400,000. The development is located in the Ownsby Farms PID.



Location & Property Identification

Property Name: Creeks of Legacy West, Phase

2 - 60' Lots

Sub-Property Type: Residential, Single Family Lot

Address: Northwest of Frontier

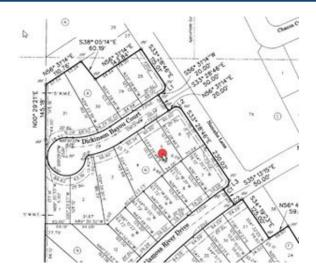
Parkway and Legacy Drive

City/State/Zip: Celina, TX 75009

County: Denton
Submarket: Celina

Market Orientation: Suburban

IRR Event ID: 2509102



Sale Information

 Sale Price:
 \$78,000

 Effective Sale Price:
 \$78,000

 Sale Date:
 08/18/2020

 Sale Status:
 Closed

 \$/Acre(Gross):
 \$471,869

 \$/Land SF(Gross):
 \$10.83

 \$/Unit:
 \$1,300 /Unit

Grantor/Seller: CADG Creeks of Legacy

Stonegate, L.L.C.

Confirmed-Seller

Grantee/Buyer: Trendmaker Homes DFW, LLC

Property Rights: Fee Simple Financing: Cash to seller

Terms of Sale: The base lot price of

\$78,000/lot (\$1,300/FF) was set in August 2020 with an annual 6% escalation.

Document Type: Deed

Verification Type:

Recording No.: 2020-125189

Verified By: Shelley Sivakumar

Verification Date: 10/01/2020

Confirmation Source: Centurion American

Improvement and Site Data

Legal/Tax/Parcel ID: Creeks of Legacy West, Phase

2, Block N, Lot 5/Tax ID

775442

Acres(Gross): 0.17 Land-SF(Gross): 7,200 No. of Units (Potential): 60

Shape: Rectangular
Topography: Level
Frontage Feet: 60
Frontage Desc.: 60' x 120'
Zoning Code: PD

Zoning Desc.: Planned Development

Flood Plain: No

Utilities: Water Public, Sewer
Source of Land Info.: Past Appraisal

Comments

Phase 2 was recently completed in July 2020. Lots are located in the Prosper ISD. Home prices are ranging from \$315,000 to \$400,000.



Location & Property Identification

Property Name: Sutton Fields II, Proposed

Phases 8A & 8B (60' Lot

Sub-Property Type: Residential, Single Family Lot

Address: North side of Crutchfield

Drive, east of FM-1385

City/State/Zip: Celina, TX 75009

County: Denton
Submarket: Celina

Market Orientation: Suburban

IRR Event ID: 2511995



Sale Information

 Sale Price:
 \$72,000

 Effective Sale Price:
 \$72,000

 Sale Date:
 10/01/2021

 Sale Status:
 In-Contract

 \$/Acre(Gross):
 \$454,545

 \$/Land SF(Gross):
 \$10.43

 \$/Unit:
 \$1,200 /Unit

Grantor/Seller: CADG Sutton Fields II LLC

Grantee/Buyer: D.R. Horton Homes

Property Rights: Fee Simple Financing: Cash to seller

Terms of Sale: The base lot price has been

set at \$72,000/lot (\$1,200/FF) for lots in Phases 8A & 8B with an annual 6% escalation, a \$1,500/lot amenity center fee, and \$500/lot marketing fee.

Document Type: Contract of Sale
Verified By: Shelley Sivakumar
Verification Date: 10/08/2020

Confirmation Source: Centurion American
Verification Type: Confirmed-Seller

Improvement and Site Data

Legal/Tax/Parcel ID: Sutton Fields II, Proposed 116

lots in Phases 8A & 8B

Acres(Gross): 0.16 Land-SF(Gross): 6,900 No. of Units (Potential): 60

Shape: Rectangular Topography: Level Frontage Feet: 60 Frontage Desc.: 60' x 115' Zoning Code: PD

Zoning Desc.: Planned Development

Flood Plain: No

Utilities:Water Public, SewerUtilities Desc.:Sutton Fields II PIDSource of Land Info.:Public Records

Comments

Lots in these proposed phases are located in the Prosper ISD. Home prices are projected to range from \$288,000 to \$360,000.



Location & Property Identification

Property Name: Parks at Wilson Creek - 60'

Lots

Sub-Property Type: Residential, Single Family Lot

Address: East/West sides of Roseland

Parkway, north of Future Collin County Outer Loop

City/State/Zip: Celina, TX 75009

County: Collin
Submarket: Celina
Market Orientation: Suburban

IRR Event ID: 2679818



Sale Information

 Sale Price:
 \$84,000

 Effective Sale Price:
 \$84,000

 Sale Date:
 12/31/2022

 Sale Status:
 In-Contract

 \$/Acre(Gross):
 \$469,012

 \$/Land SF(Gross):
 \$10.77

 \$/Unit:
 \$1,400 /Unit

Grantor/Seller: The Parks at Wilson Creek, L.P.

Grantee/Buyer: Tradition Homes, LLC

Property Rights: Fee Simple Financing: Cash to seller

Terms of Sale: The base lot price was set at

\$84,000/lot at substantial completion expected by December 2022. The lots are contracted with an annual 6.5% escalatiion, a \$3,500/lot marketing and amenity fee, and a \$3,000/lot school fee.

Document Type: Contract of Sale

Verified By: Shelley Sivakumar

Verification Date: 07/15/2021

Confirmation Source: James Melino
Verification Type: Confirmed-Seller

Improvement and Site Data

Legal/Tax/Parcel ID: Charles P. Rice 320-acre

Survey, Abst. 771; J.B.

Wilmeth 78-acre Survey, Abst. 985; J.B. Wilmeth 320-acre Survey, Abst. 983; Levin Routh 640-acre Survey, Abst. 779; Samuel Queen Survey, Abst. 731, Collin County,TX

Acres(Gross): 0.18
Land-SF(Gross): 7,800
No. of Units (Potential): 60

Shape: Rectangular Topography: Level Corner Lot: No Frontage Desc.: 60' x 130'

Zoning Code: Development Agreement Zoning Desc.: Development Agreement

Flood Plain: No

Utilities: Water Public, Sewer

Utilities Desc.: PID

Source of Land Info.: Engineering Report



Comments

This is a proposed master-planned development which is being placed into a Public Improvement District. Phase 1 is planned to be developed with 357 lots with 40', 50', and 60' frontages. The 60' lots are contracted with 49 lots to Perry Homes and 50 lots to Traditional Homes at the same contract terms. Lots are located in the Celina ISD.



Location & Property Identification

Cambridge Crossing - 60' Lots Property Name:

Residential, Single Family Lot Sub-Property Type:

Address: Northeast quadrant of Legacy

Drive and Punk Carter

Parkway

City/State/Zip: Celina, TX 75009

County: Collin Submarket: Celina

Market Orientation: Suburban

IRR Event ID: 2679824



Sale Information

Sale Price: \$84,000 Effective Sale Price: \$84,000 03/31/2022 Sale Date: Sale Status: In-Contract \$469,012 \$/Acre(Gross): \$/Land SF(Gross): \$10.77 \$/Unit: \$1,400 /Unit

Grantor/Seller: Tollway/Outer Loop LP Grantee/Buyer: Highland Homes - Dallas LLC

Property Rights: Fee Simple Financing: Cash to seller

Terms of Sale: The base lot price was set at

\$84,000/lot for substantial completion in 2022. The lots are contracted with an annual

6.5% escalation.

Document Type: Contract of Sale Verified By: Shelley Sivakumar Verification Date: 07/15/2021 **Confirmation Source:** James Melino Verification Type: Confirmed-Seller

Improvement and Site Data

Legal/Tax/Parcel ID: This proposed phase is currently under construction

Acres(Gross): 0.18 Land-SF(Gross): 7,800 No. of Units (Potential): 60

Shape: Rectangular Topography: Level Frontage Feet: 60

Frontage Desc.: Zoning Code: Planned Development Zoning Desc.: Planned Development

60' x 130'

Flood Plain: No

Utilities: Water Public, Sewer Utilities Desc.: Cambridge Crossing PID Source of Land Info.: **Engineering Report**

Comments

This is a new phase currently under construction in this master-planned residential development. Lots are located in the Celina ISD.





APPENDIX I FORMS OF CONSTRUCTION, FUNDING AND ACQUISITION AGREEMENTS



LEGACY HILLS PUBLIC IMPROVEMENT DISTRICT PHASE #1A CONSTRUCTION, FUNDING, AND ACQUISITION AGREEMENT

THIS LEGACY HILLS PUBLIC IMPROVEMENT DISTRICT PHASE #1A CONSTRUCTION, FUNDING, AND ACQUISITION AGREEMENT (this "Agreement"), dated as of October 12, 2021 (the "Effective Date"), is by and between the CITY OF CELINA, TEXAS, a home rule municipality of the State of Texas (the "City"), MM CELINA 294, LLC, a Texas limited liability company (the "Developer"), and NORTH PARKWAY MUNICIPAL MANAGEMENT DISTRICT NO. 1, a special district created under Sections 52 and 52-a, Article III, and Section 59, Article XVI, Texas Constitution and Chapter 3986, Texas Special District Local Laws Code, formerly known as NORTH CELINA MUNICIPAL MANAGEMENT DISTRICT NO. 3 (the "MMD") (individually referred to as a "Party" and collectively as the "Parties").

ARTICLE I DEFINITIONS

The following terms shall have the meanings ascribed to them in this Article I for purposes of this Agreement. Unless otherwise indicated, any other terms, capitalized or not, when used herein shall have the meanings ascribed to them in the Service and Assessment Plan (as hereinafter defined).

- "Actual Cost(s)" means the costs of the Phase #1A Improvements actually paid or incurred for the design, construction and installation of the Phase #1A Improvements.
- "Administrator" means, initially, MuniCap, Inc., or any other individual or entity designated by the City to administer the District.
- "Annual Service Plan Update" means the annual update to the Service and Assessment Plan prepared by the Administrator pursuant to Section VII of the Service and Assessment Plan and approved by the City.
 - "Budgeted Cost(s)" means the costs shown on Exhibit A attached hereto.
- "Certification for Payment" means a certificate, substantially in the form of Exhibit C hereto or otherwise agreed to by the Developer, the MMD Representative, and the City Representative, executed by the Developer, provided to the City Representative, the MMD and Trustee, specifying the amount of work performed and the amount charged for that work, including materials and labor costs, presented to the Trustee to request payment from the Phase #1A Improvements Account or the Phase #1A Developer Improvement Account of the Project Fund, as applicable, for the Actual Costs of the Phase #1A Improvements in accordance with the Indenture.

- "City Manager" means the City Manager of the City, or its designee.
- "City Inspector" means an individual employed by or an agent of the City whose job is, in part or in whole, to inspect infrastructure to be owned by the City for compliance with all rules and regulations applicable to the development and the infrastructure inspected.
- "City Representative" means City Manager of the City, or any other official or agent of the City later authorized by the City to undertake the action referenced herein.
- "Closing Disbursement Request" means the certificate, substantially in the form of Exhibit B hereto or otherwise mutually agreed to by the Developer, Administrator, the MMD Representative, and City Representative, specifying the amounts to be disbursed for the costs related to the creation of the District and the costs of issuance of the Bonds.
- "Construction Contracts" means the contracts for the construction of the Phase #1A Improvements. "Construction Contract" means any one of the Construction Contracts.
- "Contract Revenue Bonds" means the North Parkway Municipal Management District No. 1 Special Assessment Contract Revenue Bonds, Series 2021 (Legacy Hills Public Improvement District Phase #1A-1B Improvements) to be issued by the MMD and secured by the Indenture and payments under the Interlocal Agreement, a portion of which payments are to be derived from the Phase #1A Assessments.
- "Cost(s)" means the Budgeted Cost(s) or the Actual Cost(s) of a Phase #1A Improvement as reflected in a construction contract, if greater than the Budgeted Cost(s).
- "Cost Overrun" means, with respect to each Phase #1A Improvement, the Cost(s) or Actual Cost(s) as appropriate of such Phase #1A Improvement in excess the Budgeted Cost(s).
- "Cost Underrun" means, with respect to each Phase #1A Improvement, the amount by which the Budgeted Cost(s) exceeds the Actual Cost(s), as appropriate, of such Phase #1A Improvement.
- "Development Agreement" means that certain Development, Settlement and Annexation Agreement, between the City and Dynavest Joint Venture, a joint venture formed under the laws of the State of Texas with its principal place of business in Dallas, Texas, effective as of September 8, 2020, as amended by the First Amendment to Development, Settlement and Annexation Agreement, between the City, MM Celina 3200, LLC, a Texas limited liability company ("MM Celina 3200"), and the MMD, effective on August 2, 2021, as amended by the Second Amendment to Development, Settlement and Annexation Agreement, between the City, MM Celina 3200, and the MMD, and as may be amended.
- **"District"** means the Legacy Hills Public Improvement District created by the City on September 14, 2021.

"Final Completion" means completion of a Phase #1A Improvement (including a section or segment of a Phase #1A Improvement) in compliance with existing City standards for dedication to the MMD and subsequent transfer to the City in accordance with the Development Agreement.

"Force Majeure" means any act that (i) materially and adversely affects the affected Party's ability to perform the relevant obligations under this Agreement or delays such affected Party's ability to do so, (ii) is beyond the reasonable control of the affected Party, (iii) is not due to the affected Party's fault or negligence and (iv) could not be avoided, by the Party who suffers it, by the exercise of commercially reasonable efforts. "Force Majeure" shall include: (a) natural phenomena, such as storms, floods, lightning and earthquakes; (b) wars, civil disturbances, revolts, insurrections, terrorism, sabotage and threats of sabotage or terrorism; (c) transportation disasters, whether by ocean, rail, land or air; (d) strikes or other labor disputes that are not due to the breach of any labor agreement by the affected Party; (e) fires; (f) pandemics and epidemics in which a governmental entity issues a stop work order with respect to residential and commercial construction within the Development; (g) governmental shutdowns, and (h) actions or omissions of a governmental entity (including the actions of the City in its capacity as a governmental entity) that were not voluntarily induced or promoted by the affected Party, or brought about by the breach of its obligations under this Agreement or any applicable law or failure to comply with City regulations; provided, however, that under no circumstances shall Force Majeure include any of the following events: (u) economic hardship; (v) changes in market condition; (w) any strike or labor dispute involving the employees of the Developer or any affiliate of the Developer, other than industry or nationwide strikes or labor disputes; or (x) the occurrence of any manpower, material or equipment shortages beyond the reasonable control of the Developer.

"Indenture" means that certain Indenture of Trust between the MMD and Wilmington Trust, National Association, Dallas, Texas, as trustee, dated as of October 1, 2021 relating to the Contract Revenue Bonds.

"Interlocal Agreement" means the "Interlocal Agreement" dated as of October 12, 2021 between the City and the MMD relating to the Contract Revenue Bonds and Phase #1A-1B Improvements.

"MMD Act" means, collectively, Chapter 3986, Texas Special District Local Laws and Chapter 375, Texas Local Government Code.

"MMD Representative" means President or Vice President of the Board of Directors of the MMD, or any other official or agent of the MMD later authorized by the MMD to undertake the action referenced herein.

"Phase #1A Assessed Property" means any property that benefits from the Phase #1A Improvements within the District on which Assessments have been imposed as shown in the Phase #1A Assessment Roll, as the Phase #1A Assessment Roll is updated each year by the Annual Service Plan Update. Phase #1A Assessed Property includes Parcels within the District other than Non-Benefited Property.

- "Phase #1A Assessment Fund" means an interest-bearing fund by such name created pursuant to the Interlocal Agreement into which the City shall deposit the collected Phase #1A Assessment Revenues, which shall be utilized as described in the Interlocal Agreement.
- "Phase #1A Developer Improvement Account" means that account of such name created in the Project Fund pursuant to the Indenture.
- "Phase #1A Improvements" mean, collectively, the Phase #1A Improvements listed in Exhibit A to be constructed in compliance with City ordinances. An individual Phase #1A Improvement, including a completed segment or part, shall be referred to as a Phase #1A Improvement.
- "Phase #1A Improvements Account" means that account of such name created in the Project Fund pursuant to the Indenture.
- "Phase #1A Reimbursement Agreement" means the Legacy Hills Public Improvement District Phase #1A Reimbursement Agreement dated as of October 12, 2021, by and between the City and the District.
- **"PID Act"** means the Public Improvement District Assessment Act, Texas Local Government Code, Chapter 372, Improvement Districts in Municipalities and Counties, Subchapter A, Public Improvement Districts, as amended.
- "Plans" means the plans, specifications, schedules and related construction contracts for the Phase #1A Improvements, respectively, approved pursuant to the applicable standards and ordinances of the City, the Development Agreement, and any other applicable governmental entities.
- "Project Fund" means the fund, including the accounts created and established under such fund, where monies from the proceeds of the sale of the Contract Revenue Bonds, excluding those deposited in other funds in accordance with the Indenture, and interest and gains therefrom, shall be deposited, and the fund by such name created under the Indenture.
- "Service and Assessment Plan" means the Legacy Hills Public Improvement District Service and Assessment Plan, adopted by the City Council on October 12, 2021, as the same may be updated, amended, or supplemented, for the purpose of assessing allocated cost(s) against the property located within the boundaries of the District having terms, provisions and findings approved and agreed to by the Developer and the City, as required by this Agreement and in accordance with the PID Act.
- "Substantial Completion" means the time at which the construction of a Phase #1A Improvement (or specified part thereof) has progressed to the point where such Phase #1A Improvement (or a specified part thereof) is sufficiently complete in accordance with the

Construction Contracts related thereto so that such Phase #1A Improvement (or a specified part thereof) can be utilized for the purposes for which it is intended.

"**Trustee**" means Wilmington Trust, National Association acting in its capacity as Trustee for the Contract Revenue Bonds pursuant to the Indenture.

ARTICLE II RECITALS

Section 2.01. The District and the Phase #1A Improvements.

- (a) The City has created the District under the PID Act for the financing of, among other things, the acquisition, construction and installation of the Phase #1A Improvements.
- (b) The Phase #1A Improvements are eligible to be financed with the collection of Assessments from property within the District to the extent specified in the Service and Assessment Plan and subject to the provisions of the Development Agreement.
- (c) The Developer will undertake the construction and installation of the Phase #1A Improvements for dedication to and acceptance by the City in accordance with the terms and conditions contained in the Development Agreement.
- (d) The proceeds from the issuance and sale of the Contract Revenue Bonds shall be deposited in accordance with the Indenture.

Section 2.02. <u>Agreements</u>. In consideration of the mutual promises and covenants set forth herein, and for other valuable consideration, the receipt and sufficiency of which are hereby acknowledged, the City, the MMD, and the Developer agree that the foregoing recitals, as applicable to each, are true and correct and further make the agreements set forth herein.

ARTICLE III FUNDING

Section 3.01. Reimbursements.

(a) The MMD shall reimburse the Developer for the Budgeted Cost(s) of the Phase #1A Improvements, from the proceeds of the Contract Revenue Bonds, which Contract Revenue Bonds are secured by payments to be made by the City to the MMD pursuant to the Interlocal Agreement. Payments by the City under the Interlocal Agreement shall be made from amounts on deposit within the Phase #1A Assessment Fund for the payment of cost(s) of the Phase #1A Improvements as provided in the Interlocal Agreement. The Developer agrees and acknowledges that it is responsible for all Actual Costs, Cost Overruns, except to the extent as provided for in Section 4.04 below, and all expenses related to the Phase #1A Improvements.

- (b) The obligation of owners of Phase #1A Assessed Property within the District, including the Developer to the extent it owns any Phase #1A Assessed Property in the District, to pay Assessments is not in any way dependent on the availability of amounts in the Phase #1A Improvements Account of the Project Fund or the Phase #1A Assessment Fund to make payments under the Interlocal Agreement, or otherwise available from other sources, including the net proceeds of the Contract Revenue Bonds, to pay for all or any portion of the Actual Cost(s) of the Phase #1A Improvement hereunder.
- (c) The MMD and the City shall have no responsibility whatsoever to the Developer with respect to the investment of any funds held in the Project Fund by the Trustee under the provisions of the Indenture, including any loss of all or a portion of the principal invested or any penalty for liquidation of an investment. Any such loss may diminish the amounts available in the Project Fund to pay the Costs of the Phase #1A Improvements in the District.
- (d) The Developer acknowledges that any lack of availability of amounts in the Phase #1A Improvements Account of the Project Fund or the Assessment Fund to make payments under the Interlocal Agreement or otherwise available from other sources, including the net proceeds of the Contract Revenue Bonds, to pay the costs of the Phase #1A Improvements shall in no way diminish any obligation of the Developer with respect to the construction of or contributions for the Phase #1A Improvements required by this Agreement, the Development Agreement, or any other agreement to which the Developer is a party or any governmental approval to which the Developer or any land within the District is subject.
- (e) The Developer acknowledges that some funds may not be immediately available for reimbursement for Actual Costs of the Phase #1A Improvements submitted and approved with an approved Certification for Payment. The Parties hereto acknowledge that these remaining amounts will be disbursed, to the extent of available monies in the Project Fund under the terms of the Indenture, as money is deposited into the Project Fund for the payment of such Costs. Both Parties acknowledge that the availability of funds in the Project Fund does not relieve the Developer from its responsibility to construct or ensure the construction of the Phase #1A Improvements
- (f) The MMD shall not be required to make any payment to the Developer under this Agreement unless all of the following conditions are met: (1) the Developer is current on all Phase #1A Assessments and the payment of all taxes, assessments, fees and other obligations to the MMD; (2) the Developer is not in default under this Agreement, the Development Agreement or a Developer Continuing Disclosure Agreement; and (3) the City has inspected and approved any portion of Phase #1A Improvements for which the Developer seeks reimbursement.

(g) The City shall not be required to make payment to the Developer pursuant to this Agreement. This City's obligation shall be limited to the obligations set forth in the Interlocal Agreement and the Phase #1A Reimbursement Agreement.

Section 3.02. <u>Disbursements</u>; <u>Transfers at Contract Revenue Bond Closing</u>.

- (a) The City, the MMD and the Developer agree that from the proceeds of the Contract Revenue Bonds and upon the presentation of evidence satisfactory to the MMD and the City, the MMD will cause the Trustee to pay at closing of the Contract Revenue Bonds from the Costs of Issuance Account of the Project Fund and/or the Phase #1A Improvements Account of the Project Fund, an amount not to exceed the amount set forth in the Indenture to the persons entitled to the payment for costs of issuance and payment of costs incurred in the establishment, administration, and operation of the District as of the date of delivery of the Bonds, as described in the Service and Assessment Plan.
- (b) The MMD, the City and the Developer agree that upon the presentation of evidence satisfactory to the MMD Representative and the City Representative, the MMD will, on an monthly basis if a Certification for Payment is approved by the MMD and the City, cause the payment for Actual Cost(s) of Phase #1A Improvements, to the Developer or its assignees from funds available in the Phase #1A Improvements Account and the Phase #1A Developer Improvement Account of the Project Fund. These payments will be delivered to the Developer or its assignees pursuant to the submission of a Certification for Payment, substantially in the form of **Exhibit B** and **Exhibit C**, as applicable, attached hereto.
- Section 3.03. <u>Accounts</u>. In addition to the Costs of Issuance Account, there shall be two subaccounts, the Phase #1A Improvements Account and the Phase #1A Developer Improvement Account, in the Project Fund administered by the Trustee in accordance with the Indenture:
- (a) The Phase #1A Improvements Account of the Project Fund. Certain proceeds from the issuance and sale of the Bonds attributable to the Phase #1A Improvements shall be deposited into the Phase #1A Improvements Account of the Project Fund in the amount shown in the Indenture.
- (b) The Phase #1A Developer Improvement Account of the Project Fund. On the Closing Date and pursuant to the terms of the Indenture and the Interlocal Agreement, the Developer shall make an initial deposit to the Phase #1A Developer Improvement Account of the Project Fund in the amount shown in the Indenture.

ARTICLE IV CONSTRUCTION OF PHASE #1A IMPROVEMENTS

Section 4.01. <u>Duty of Developer to Construct</u>.

- (a) All Phase #1A Improvements shall be constructed by or at the direction of the Developer in accordance with the Plans and in accordance with this Agreement and the Development Agreement. The Developer shall perform or cause to be performed all of its obligations and shall conduct all operations with respect to the construction of Phase #1A Improvements in a good, workmanlike and commercially reasonable manner, with the standard of diligence and care normally employed by duly qualified persons utilizing their commercially reasonable efforts in the performance of comparable work and in accordance with generally accepted practices appropriate to the activities undertaken. The Developer shall employ at all times adequate staff or consultants with the requisite experience necessary to administer and coordinate all work related to the design, engineering, acquisition, construction and installation of the Phase #1A Improvements to be acquired and accepted by the MMD from the Developer and conveyed to the City by the MMD as provided in this Agreement and the Development Agreement.
- (b) The Developer shall not be relieved of its obligation to construct or cause to be constructed each Phase #1A Improvement and, upon completion, inspection, and acceptance, convey each Phase #1A Improvement to the MMD for conveyance to the City in accordance with the terms hereof, even if there are insufficient funds to pay the Actual Cost(s) of the Phase #1A Improvements in the Phase #1A Improvements Account of the Project Fund to make payments as provided in the Interlocal Agreement.
- Section 4.02. <u>No Competitive Bidding</u>. The Phase #1A Improvements shall not require competitive bidding pursuant to Section 252.022(9) of the Texas Local Government Code, as amended.
- Section 4.03. <u>Independent Contractor</u>. In performing this Agreement, the Developer is an independent contractor and not the agent or employee of the City or the MMD with respect to the Phase #1A Improvements.
- Section 4.04. Remaining Funds after Completion of a Phase #1A Improvement. Upon the Final Completion of a Phase #1A Improvement (or its completed segment or phase thereof) and payment of all outstanding invoices for such Phase #1A Improvement, if the Actual Cost(s) of such Phase #1A Improvement (or its completed segment or phase thereof) is less than the Budgeted Cost(s) (a "Cost Underrun"), any remaining Budgeted Cost(s) will be available to pay Cost Overruns on any other Phase #1A Improvement (or its completed segment or phase thereof) with the approval of the City Representative and the MMD Representative and provided that all Phase #1A Improvements as set forth in the Service and Assessment Plan are undertaken at least in part.

Any Cost Underrun for any Phase #1A Improvement (or its completed segment or phase thereof) is available to pay Cost Overruns on any other Phase #1A Improvement (or its completed segment or phase thereof), and may be added to the amount approved for payment in any Certification for Payment if approved by the City Representative and the MMD Representative. Any net balance remaining in the Phase #1A Improvements Account of the Project Fund, after a reconciliation of Cost Overruns and Cost Underruns related to Phase #1A Improvements (or its completed segment or phase thereof) will be distributed in accordance with the terms of the Indenture.

Section 4.05. <u>Contracts and Change Orders</u>. The Developer shall be responsible for entering into all contracts and any supplemental agreements (herein referred to as "change orders") required for the construction of the Phase #1A Improvements. The Developer may approve and implement any change orders, even if such change order would increase the Cost of a Phase #1A Improvement, but the Developer shall be solely responsible for payment of any Cost Overruns resulting from such change orders, except for amounts available and approved pursuant to Section 4.04.

ARTICLE V ACQUISITION, CONSTRUCTION, AND PAYMENT

Section 5.01. Closing Disbursement Request. In order to receive the disbursement from the Project Fund at closing of the Contract Revenue Bonds described in Section 3.02, the Developer shall cause to be delivered to the Trustee at closing a Closing Disbursement Request, substantially in the form of **Exhibit B** hereto or otherwise acceptable and agreed to by the Developer, Administrator, the City Representative, and the MMD for the disbursements described in Section 3.02.

Section 5.02. Payment Requests for the Phase #1A Improvements.

(a) No payment hereunder shall be made from the Project Fund for a Phase #1A Improvement (or its completed segment or phase thereof), until a Certification for Payment is received from the Developer for work with respect to a Phase #1A Improvement (or its completed segment or phase thereof) and approved for payment by the City and the MMD. Upon receipt of a Certification for Payment, substantially in the form of **Exhibit C** hereto (along with all accompanying documentation required by the City and the MMD from the Developer, the City Inspector (for a Phase #1A Improvement to be conveyed to the City by the MMD after conveyance thereto) shall conduct a review in order to confirm that such request is complete, to confirm that the work with respect to such Phase #1A Improvement identified therein for which payment is requested was performed in accordance with all applicable governmental laws, rules and regulations and applicable Plans therefor and with the terms of this Agreement and the Development Agreement, and to verify and approve the Actual Cost of such work specified in such Certification for Payment (collectively, the "Developer Compliance Requirements"), and shall, upon the conclusion of the review,

forward the request to the City Representative. The City Inspector and/or City Representative shall also conduct such review as is required in his discretion to confirm the matters certified in the Certification for Payment. The Developer agrees to cooperate with the City Inspector and/or City Representative in conducting each such review and to provide the City Inspector and/or City Representative with such additional information and documentation as is reasonably necessary for the City Inspector and/or City Representative to conclude each such review.

- (b) Within fifteen (15) business days of receipt of any Certification for Payment, the City Representative shall either (i) approve and execute the Certification for Payment and forward the Certification for Payment to the MMD Representative who shall forward it to the Trustee for payment in accordance with the provisions of Section 5.03 hereof, or (ii) in the event the City Representative disapproves the Certification for Payment, give written notification to the Developer of the City Representative's disapproval, in whole or in part, of such Certification for Payment, specifying the reasons for such disapproval and the additional requirements to be satisfied for approval of such Certification for Payment. If a Certification for Payment seeking reimbursement is approved only in part, the City Representative shall specify the extent to which the Certification for Payment is approved and shall deliver such partially approved Certification for Payment to the MMD Representative who shall forward it to the Trustee for payment in accordance with the provisions of Section 5.03 hereof, and any such partial work shall be processed for payment under Section 5.03, notwithstanding such partial denial.
- (c) If the City Representative denies or partially denies the Certification for Payment, the denial must be in writing delivered to the Developer, stating the reason(s) for denial. The denial may be appealed to the City Council by the Developer in writing within 30 days of being denied by the City Representative. Denial of the Certification for Payment by the City Council shall be attempted to be resolved by half-day mediation between the parties in the event an agreement is not otherwise reached by the parties, with the mediator's fee being paid by Developer. The Certification for Payment shall not be forwarded by the City Representative to the MMD Representative or the Trustee, as applicable, for payment until the dispute is resolved by the City and the Developer. Upon approval of a previously denied or partially denied Certificate for Payment, the approved portions of such Certificate for Payment shall be forwarded to the MMD Representative for approval and subsequent submission to the Trustee for payment in accordance with the provisions of Section 5.02(b) hereof.

Section 5.03. Payment for Phase #1A Improvement.

(a) The City shall forward each reviewed and approved Certification for Payment, as evidence by the signature of the City Representative to the MMD Representative who shall approve

such Certification for Payment, and forward it to the Trustee with instructions to make payment: (i) first, from the Phase #1A Improvements Account until the funds on deposit therein have been expended, and (ii) thereafter, from funds on deposit in the Phase #1A Developer Improvement Account, for such approved Certification for Payment pursuant to the terms of the Certification for Payment, in an amount not to exceed the Budgeted Cost(s), except as provided for in Section 4.04. In the event of any conflict between this provision and Section 6.5 of the Indenture, Section 6.5 of the Indenture shall control.

(b) Notwithstanding any other provisions of this Agreement, the Trustee, shall make payment directly to the person or entity specified by the Developer in an approved Certification for Payment, including: (1) a general contractor or supplier of materials or services or jointly to Developer (or any permitted assignee of such Developer) and the general contractor or supplier of materials or services, as indicated in an approved Certification for Payment; (2) to the Developer or any assignee of the Developer if an unconditional lien release is attached to such Certification for Payment; and, (3) to the Developer, or to the third party contractor directly, at Developer's request as specified in the Certification for Payment, in the event the Developer provides a general contractor's or suppliers of materials unconditional lien release for a portion of the work covered by the Developer or any assignee of the Developer to the extent of such lien release. Neither the MMD, the MMD Representative, nor the City, City Council, City Manager, or City Representative shall have any liability for relying on the accuracy of the payee information in any Certification for Payment as presented by the Developer or its assignees.

(c) <u>Withholding Payments</u>.

Nothing in this Agreement shall be deemed to prohibit the Developer or the City from contesting in good faith the validity or amount of any mechanic's or materialman's lien and/or judgment nor limit the remedies available to the Developer or the City with respect thereto, including the withholding of any payment that may be associated with the exercise of any such remedy, so long as such delay in performance shall not subject the Phase #1A Improvements to foreclosure, forfeiture, or sale. In the event that any such mechanics or materialman's lien and/or judgment with respect to any Phase #1A Improvement is contested, the Developer shall post or cause delivery of a surety bond in the amount determined by the City or City may decline to accept the Phase #1A Improvement until such mechanics or materialman's lien and/or judgment is satisfied.

ARTICLE VI OWNERSHIP AND TRANSFER OF PHASE #1A IMPROVEMENT

Section 6.01. <u>Phase #1A Improvement to be Owned by the City – Title Evidence</u>. The Developer shall furnish to the City a preliminary title report for land with respect to the Phase #1A Improvements, including any related rights-of-way, easements, and open spaces if any, to be

acquired and accepted by the City from the MMD after conveyance of such Phase #1A Improvements to the MMD by the Developer and not previously dedicated or otherwise conveyed to the City by the MMD after conveyance to the MMD by the Developer, for review and approval at least 30 calendar days prior to the transfer of title of a Phase #1A Improvement to the City. The City shall approve the preliminary title report unless it reveals a matter which, in the reasonable judgment of the City, could materially affect the City's clean title or use and enjoyment of any part of the property or easement covered by the preliminary title report. In the event the City does not approve the preliminary title report, the City shall not be obligated to accept title to the Phase #1A Improvement until the Developer has cured such objections to title to the satisfaction of the City.

Section 6.02. Phase #1A Improvement Constructed on City Land or Developer Land. If the Phase #1A Improvement is on land owned by the City, the City hereby grants to the Developer a license to enter upon such land for purposes related to construction (and maintenance pending acquisition and acceptance) of the Phase #1A Improvement. If the Phase #1A Improvement is on land owned by the Developer, the Developer hereby grants to the City an easement to enter upon such land for purposes related to inspection and maintenance (pending acquisition and acceptance) of the Phase #1A Improvement. The grant of the permanent easement shall not relieve the Developer of any obligation to grant the City title to property and/or easements related to the Phase #1A Improvement as required by the Development Agreement or as should in the City's reasonable judgment be granted to provide for convenient access to and routine and emergency maintenance of such Phase #1A Improvement. The provisions for inspection and acceptance of such Phase #1A Improvement otherwise provided herein shall apply.

ARTICLE VII REPRESENTATIONS, WARRANTIES AND COVENANTS

Section 7.01. <u>Representations, Covenants and Warranties of the Developer</u>. The Developer represents and warrants for the benefit of the City and the MMD as follows:

- (a) <u>Organization</u>. The Developer entities are Texas limited liability companies duly formed, organized and validly existing under the laws of the State of Texas, are in compliance with the laws of the State of Texas, and have the power and authority to own their properties and assets and to carry on their business in the State of Texas as now being conducted as hereby contemplated.
- (b) <u>Authority</u>. The Developer entities have the power and authority to enter into this Agreement, and haves taken all action necessary to cause this Agreement to be executed and delivered, and this Agreement has been duly and validly executed and delivered by the Developer.

- (c) <u>Binding Obligation</u>. This Agreement is a legal, valid and binding obligation of the Developer, enforceable against the Developer in accordance with its terms, subject to bankruptcy and other equitable principles.
- (d) <u>Compliance with Law</u>. The Developer shall not commit, suffer or permit any act to be done in, upon or to the lands of the Developer in the District or the Phase #1A Improvements in violation of any law, ordinance, rule, regulation or order of any governmental authority or any covenant, condition or restriction now or hereafter affecting the lands in the District or the Phase #1A Improvements.
- (e) Requests for Payment. The Developer represents and warrants that (i) it will not request payment from the Project Fund for the acquisition or construction of any improvement that are not part of the Phase #1A Improvements, and (ii) it will diligently follow all procedures set forth in this Agreement with respect to the Certification for Payments.
- (f) <u>Financial Records</u>. For a period of two years after completion of the Phase #1A Improvements, the Developer covenants to maintain proper books of record and account for the construction of the Phase #1A Improvements and all Costs related thereto. Such accounting books shall be maintained in accordance with generally accepted accounting principles, and shall be available for inspection by the City and the MMD or their respective agents at any reasonable time during regular business hours on reasonable notice.
- (g) <u>Plans</u>. The Developer represents that it has obtained or will obtain approval of the Plans from all appropriate departments of the City and from any other public entity or public utility from which such approval must be obtained. The Developer further agrees that, subject to the terms hereof, the Phase #1A Improvements will be constructed in full compliance with such Plans and any change orders thereto consistent with the PID Act and the Development Agreement.
- (h) <u>Additional Information</u>. The Developer agrees to cooperate with all reasonable written requests for nonproprietary information by the MMD, the MMD Representative, the City Manager or the City Representative related to the status of construction of the Phase #1A Improvements within the District.
- (i) <u>Financial Resources</u>. The Developer represents and warrants that it has the financial resources, or the ability to obtain sufficient financial resources, to meet its obligations under this Agreement and the Development Agreement.
 - (j) <u>Continuing Disclosure Agreement</u>. The Developer agrees to provide the information required pursuant to the Continuing Disclosure Agreement executed by the Developer, the Administrator, and MuniCap, Inc. as Dissemination Agent, dated as October 1, 2021 in connection with the Contract Revenue Bonds.

- (k) <u>Tax Certificate</u>. The MMD will deliver a certificate relating to the Contract Revenue Bonds (such certificate, as it may be amended and supplemented from time to time, being referred to herein as the "Tax Certificate") containing covenants and agreements designed to satisfy the requirements of 26 U.S. Code Sections 103 and 141 through 150, inclusive, and the federal income tax regulations issued thereunder relating to the use of the proceeds of the Contract Revenue Bonds or of any monies, securities or other obligations on deposit to the credit of any of the funds and accounts created by the Indenture or this Agreement or otherwise that may be deemed to be proceeds of the Contract Revenue Bonds within the meaning of 26 U.S. Code Section 148 (collectively, "Bond Proceeds").
- (1) The Developer covenants to provide, or cause to be provided, such facts and estimates as the MMD reasonably considers necessary to enable it to execute and deliver its Tax Certificate. The Developer further covenants that (i) such facts and estimates will be based on its reasonable expectations on the date of issuance of the Bonds and will be, to the best of the knowledge of the officers of the Developer providing such facts and estimates, true, correct and complete as of that date, and (ii) the Developer will make reasonable inquires to ensure such truth, correctness and completeness. The Developer covenants that it will not make, or (to the extent that it exercises control or direction) permit to be made, any use or investment of the Bond Proceeds (including, but not limited to, the use of the Phase #1A Improvements) that would cause any of the covenants or agreements of the MMD contained in the Tax Certificate to be violated or that would otherwise have an adverse effect on the tax-exempt status of the interest payable on the Contract Revenue Bonds for federal income tax purposes.

Section 7.02. <u>City Authority; Representations.</u> The City represents and warrants to the Developer and the District that (1) the City has the authority to enter into and perform its obligations under this Agreement; (2) the person executing this Agreement on behalf of the City has been duly authorized to do so; (3) this Agreement is binding upon the City in accordance with its terms; and (4) the execution of this Agreement and the performance by the City of its obligations under this Agreement do not constitute a breach or event of default by the City under any other agreement, instrument, or order to which the City is a party or by which the City is bound.

Section 7.03. MMD Representations. The MMD represents and warrants to the Developer and the City that (1) the MMD has the authority to enter into and perform its obligations under this Agreement; (2) the person executing this Agreement on behalf of the MMD has been duly authorized to do so; (3) this Agreement is binding upon the MMD in accordance with its terms; and (4) the execution of this Agreement and the performance by the MMD of its obligations under this Agreement do not constitute a breach or event of default by the MMD under any other agreement, instrument, or order to which the MMD is a party or by which the MMD is bound.

Section 7.04. <u>Indemnification and Hold Harmless</u>. THE DEVELOPER SHALL INDEMNIFY AND HOLD HARMLESS THE INSPECTORS;, THE CITY, ITS OFFICIALS,

EMPLOYEES, OFFICERS, REPRESENTATIVES AND AGENTS; AND THE MMD, ITS OFFICIALS, OFFICERS, REPRESENTATIVES AND AGENTS (EACH AN "INDEMNIFIED PARTY"), FROM AND AGAINST ALL ACTIONS, DAMAGES, CLAIMS, LOSSES OR EXPENSE OF EVERY TYPE AND DESCRIPTION TO WHICH THEY MAY BE SUBJECTED OR PUT: (I) BY REASON OF, OR RESULTING FROM THE BREACH OF ANY PROVISION OF THIS AGREEMENT BY THE DEVELOPER; (II) THE NEGLIGENT DESIGN, ENGINEERING, AND/OR CONSTRUCTION BY THE DEVELOPER OR ANY ARCHITECT, ENGINEER OR CONTRACTOR HIRED BY THE DEVELOPER OF ANY OF THE PHASE #1A IMPROVEMENTS ACQUIRED FROM THE DEVELOPER HEREUNDER; (III) THE DEVELOPER'S NONPAYMENT UNDER CONTRACTS BETWEEN THE DEVELOPER **AND** ENGINEERS, ADVISORS, ITS CONSULTANTS, CONTRACTORS. SUBCONTRACTORS AND SUPPLIERS IN THE PROVISION OF THE PHASE #1A IMPROVEMENTS; (IV) ANY CLAIMS OF PERSONS EMPLOYED BY THE DEVELOPER OR ITS AGENTS TO CONSTRUCT THE PHASE #1A IMPROVEMENTS; OR (V) ANY CLAIMS AND SUITS OF THIRD PARTIES, INCLUDING BUT NOT LIMITED TO DEVELOPER'S RESPECTIVE PARTNERS, OFFICERS, DIRECTORS, EMPLOYEES, REPRESENTATIVES, AGENTS, SUCCESSORS, ASSIGNEES, VENDORS, GRANTEES AND/OR TRUSTEES, REGARDING OR RELATED TO THE PHASE #1A IMPROVEMENTS OR ANY AGREEMENT OR RESPONSIBILITY REGARDING THE PHASE #1A IMPROVEMENTS, INCLUDING CLAIMS AND CAUSES OF ACTION WHICH MAY ARISE OUT OF THE SOLE OR PARTIAL NEGLIGENCE OF AN INDEMNIFIED PARTY (THE "CLAIMS"). NOTWITHSTANDING THE FOREGOING, NO INDEMNIFICATION IS GIVEN HEREUNDER FOR ANY ACTION, DAMAGE, CLAIM, LOSS OR EXPENSE DETERMINED BY A COURT OF COMPETENT JURISDICTION TO BE DIRECTLY ATTRIBUTABLE TO THE WILLFUL MISCONDUCT OF ANY INDEMNIFIED PARTY, DEVELOPER IS EXPRESSLY REQUIRED TO DEFEND CITY AND MMD AGAINST ALL SUCH CLAIMS, AND CITY AND MMD ARE REQUIRED TO REASONABLY COOPERATE AND ASSIST DEVELOPER IN PROVIDING SUCH DEFENSE.

IN ITS REASONABLE DISCRETION, EACH OF THE CITY AND MMD SHALL HAVE THE RIGHT TO APPROVE OR SELECT DEFENSE COUNSEL TO BE RETAINED BY DEVELOPER IN FULFILLING ITS OBLIGATIONS HEREUNDER TO DEFEND AND INDEMNIFY THE INDEMNIFIED PARTIES, UNLESS SUCH RIGHT IS EXPRESSLY WAIVED BY CITY OR MMD IN WRITING. THE INDEMNIFIED PARTIES RESERVE THE RIGHT TO PROVIDE A PORTION OR ALL OF THEIR/ITS OWN DEFENSE, AT THEIR/ITS SOLE COST; HOWEVER, INDEMNIFIED PARTIES ARE UNDER NO OBLIGATION TO DO SO. ANY SUCH ACTION BY AN INDEMNIFIED PARTY IS NOT TO BE CONSTRUED AS A WAIVER OF DEVELOPER'S OBLIGATION TO DEFEND INDEMNIFIED PARTIES OR AS A WAIVER OF DEVELOPER'S OBLIGATION TO INDEMNIFY INDEMNIFIED PARTIES, PURSUANT TO THIS AGREEMENT. DEVELOPER SHALL RETAIN CITY-APPROVED OR MMD-APPROVED DEFENSE COUNSEL WITHIN SEVEN (7) BUSINESS

DAYS OF WRITTEN NOTICE FROM AN INDEMNIFIED PARTY THAT IT IS INVOKING ITS RIGHT TO INDEMNIFICATION UNDER THIS AGREEMENT. IF DEVELOPER FAILS TO RETAIN COUNSEL WITHIN SUCH TIME PERIOD, INDEMNIFIED PARTIES SHALL HAVE THE RIGHT TO RETAIN DEFENSE COUNSEL ON ITS OWN BEHALF, AND DEVELOPER SHALL BE JOINTLY AND SEVERALLY LIABLE FOR ALL REASONABLE COSTS INCURRED BY INDEMNIFIED PARTIES.

THIS SECTION 7.04 SHALL SURVIVE THE TERMINATION OF THIS AGREEMENT.

THE PARTIES AGREE AND STIPULATE THAT THIS INDEMNIFICATION COMPLIES WITH THE CONSPICUOUSNESS REQUIREMENT AND THE EXPRESS NEGLIGENCE TEST, AND IS VALID AND ENFORCEABLE AGAINST THE DEVELOPER.

Section 7.05. <u>Use of Monies by MMD</u>. The MMD agrees not to take any action or direct the Trustee to take any action to expend, disburse or encumber the money held in the Project Fund and any money to be transferred thereto for any purpose other than the purposes permitted by the Indenture. Prior to the acceptance of all the Phases #1A Improvements, the MMD agrees not to modify or supplement the Indenture without the approval of the Developer if as a result or as a consequence of such modification or supplement: (a) the amount of money that would otherwise have been available under the Indenture for disbursement for the Costs of the Phase #1A Improvements is reduced, delayed or deferred, (b) the obligations or liabilities of the Developer are or may be substantially increased or otherwise adversely affected in any manner, or (c) the rights of the Developer are or may be modified, limited, restricted or otherwise substantially adversely affected in any manner.

Section 7.06. <u>No Reduction of Assessments</u>. The City and the Developer agree not to take any action or actions to reduce the total amount of such Assessments to be levied as of the effective date of this Agreement.

ARTICLE VIII TERMINATION

Section 8.01. <u>Mutual Consent</u>. This Agreement may be terminated by the mutual, written consent of the City, the MMD, and the Developer, in which event the MMD and the City may either execute contracts for or perform any remaining work related to the Phase #1A Improvements not accepted by the MMD or the City or other appropriate entity and use all or any portion of funds on deposit in the Project Fund or other amounts transferred to the Project Fund under the terms of the Indenture to pay for same, and the Developer shall have no claim or right to any further payments for the Cost(s) of a Phase #1A Improvement hereunder, except as otherwise may be provided in such written consent.

Section 8.02. City's Election for Cause.

- (a) The City, upon notice to Developer and the MMD and the passage of the cure period identified in subsection (b) below, may terminate this Agreement, without the consent of the Developer and the MMD if the Developer or the MMD shall breach any material covenant or default in the performance of any material obligation hereunder.
- If any such event described in Section 8.02(a) occurs, the City shall give written (b) notice of its knowledge of such event to the Developer and the MMD, and the Developer agrees to promptly meet and confer with the City Inspector and other appropriate City staff and consultants as to options available to assure timely completion, subject to the terms of this Agreement, of the Phase #1A Improvements. Such options may include, but not be limited to, the termination of this Agreement by the City. If the City elects to terminate this Agreement, the City shall first notify the Developer (and any mortgagee or trust deed beneficiary specified in writing by the Developer to the City to receive such notice) and the MMD of the grounds for such termination and allow the Developer and the MMD a minimum of 45 days to eliminate or to mitigate to the satisfaction of the City the grounds for such termination. Such period may be extended, at the sole discretion of the City, if the Developer and the MMD, to the reasonable satisfaction of the City, is proceeding with diligence to eliminate or mitigate such grounds for termination. If at the end of such period (and any extension thereof), as determined reasonably by the City, the Developer and the MMD have not eliminated or completely mitigated such grounds to the satisfaction of the City, the City may then terminate this Agreement. In the event of the termination of this Agreement, the Developer is entitled to payment for work accepted by the City related to a Phase #1A Improvement only as provided for under the terms of an indenture and this Agreement prior to the termination date of this Agreement. Notwithstanding the foregoing, so long as the Developer has breached any material covenant or defaulted in the performance of any material obligation hereunder, notice of which has been given by the City to the Developer and the MMD, and such event has not been cured or otherwise eliminated by the Developer, the City may in its discretion cause the trustee to cease making payments for the Actual Costs of Phase #1A Improvements, provided that the Developer shall receive payment of the Actual Costs of any Phase #1A Improvements that were accepted by the City at the time of the occurrence of such breach or default by the Developer upon submission of the documents and compliance with the other applicable requirements of this Agreement, the Indenture, and the Development Agreement.
- (c) If this Agreement is terminated by the MMD and the City for cause, the MMD and the City may either execute contracts for or perform any remaining work related to the Phase #1A Improvements not accepted by the MMD or the City and the MMD may use all or any portion of the funds on deposit in the Project Fund or other amounts transferred to the Project Fund and the Developer shall have no claim or right to any further payments for the Phase #1A Improvements hereunder, except as otherwise may be provided upon the mutual written consent of the City, the MMD, and the Developer or as provided for in the Phase #1A Reimbursement Agreement. The MMD and the City shall have no obligation to perform any work related to a Phase #1A

Improvement or to incur any expense or cost in excess of the remaining balance of the Project Fund.

Section 8.03. <u>Termination Upon Redemption or Defeasance of Bonds</u>. This Agreement will terminate automatically and with no further action by the MMD, the City or the Developer upon the redemption or defeasance of all outstanding Contract Revenue Bonds issued under the Indenture.

Section 8.04. <u>Construction of the Phase #1A Improvements Upon Termination of this Agreement</u>. Notwithstanding anything to the contrary contained herein, upon the termination of this Agreement pursuant to this Article VIII, the Developer shall perform its obligations with respect to the Phase #1A Improvements in accordance with this Agreement and the Development Agreement.

Section 8.05. <u>Force Majeure</u>. Each Party shall use good faith, due diligence and reasonable care in the performance of its respective obligations under this Agreement, and time shall be of the essence in such performance; however, in the event a Party is unable, due to Force Majeure, to perform its obligations under this Agreement, then the obligations affected by the Force Majeure shall be temporarily suspended. Within fifteen (15) business days after the occurrence of a Force Majeure, the Party claiming the right to temporarily suspend its performance, shall give notice to all the Parties, including a detailed explanation of the Force Majeure and a description of the action that will be taken to remedy the Force Majeure and resume full performance at the earliest possible time.

ARTICLE IX MISCELLANEOUS

Section 9.01. <u>Limited Liability of City and MMD</u>. The Developer agrees that any and all obligations of each of the City and the MMD arising out of or related to this Agreement are special obligations of the City and the MMD, and the MMD's obligations to make any payments hereunder are restricted entirely to the monies, in the Project Fund and, subject in all respects to Article III hereof, from no other source. Neither the MMD, the MMD Representative, nor any other MMD officer, official, or agent or City, the City Inspector, the City Representative, nor any other City employee, officer, official, or agent shall incur any liability hereunder to the Developer or any other party in their individual capacities by reason of their actions hereunder or execution hereof.

Section 9.02. <u>Audit</u>. The MMD, the MMD Representative, the City Inspector or a finance officer of the City shall have the right, during normal business hours and upon the giving of three business days' prior written notice to a Developer, to review all books and records of the Developer pertaining to Costs and expenses incurred by the Developer only with respect to any of the Phase #1A Improvements and any bids taken or received for the construction thereof or materials therefor.

Section 9.03. <u>Notices</u>. Any notice, payment or instrument required or permitted by this Agreement to be given or delivered to any party shall be deemed to have been received when personally delivered or transmitted by telecopy or facsimile transmission (which shall be immediately confirmed by telephone and shall be followed by mailing an original of the same within twenty-four (24) hours after such transmission) or seventy-two (72) hours following deposit of the same in any United States Post Office, registered or certified mail, postage prepaid, addressed as follows:

To the City: Attn: City Manager

City of Celina, Texas

142 N. Ohio

Celina, Texas 75009

With a copy to: Attn: Julie Fort

Messer, Fort & McDonald 6371 Preston Road, Suite 200

Frisco, Texas 75034

And to: Attn: Robert Dransfield

Norton Rose Fulbright US LLP 2200 Ross Avenue, Suite 3600

Dallas, Texas 75201

To the Developer: Attn: Mehrdad Moayedi

MM Celina 294, LLC;

1800 Valley View Lane, Suite 300 Farmers Branch, Texas 75234

With a copy to: Attn: J. Prabha Cinclair

Miklos Cinclair, PLLC

1800 Valley View Lane, Suite 360 Farmers Branch, Texas 75234

To the MMD: Attn: Ross Martin

Winstead PC

2728 N. Harwood Street, Suite 500

Dallas, Texas 75201

Email: rmartin@winstead.com

Any party may change its address or addresses for delivery of notice by delivering written notice of such change of address to the other party.

The City shall advise the Developer and the MMD of the name and address of any person who is to receive any notice or other communication pursuant to this Agreement.

Section 9.04. <u>Severability</u>. If any part of this Agreement is held to be illegal or unenforceable by a court of competent jurisdiction, the remainder of this Agreement shall be given effect to the fullest extent possible.

Section 9.05. Successors and Assigns. This Agreement shall be binding upon and inure to the benefit of the successors and assigns of the parties hereto. Any receivables due under this Agreement may be assigned by the Developer without the consent of, but upon written notice to the City and the MMD pursuant to Section 9.03 of this Agreement. The obligations, requirements, or covenants of this Agreement shall be able to be assigned to an affiliate or related entity of the Developer, or any lien holder on the Property, without prior written consent of the City or the MMD. The obligations, requirements, or covenants of this Agreement shall not be assigned by the Developer to a non-affiliate or non-related entity of the Developer without prior written consent of the City Manager and the MMD, except pursuant to a collateral assignment to any person or entity providing financing to the Developer for the Developer for a Phase #1A Improvement, provided such person or entity expressly agrees to assume all obligations of the Developer hereunder if there is a default under such financing and such Person elects to complete the Phase #1A Improvement. In connection with any consent of the City or the MMD, the City and the MMD may condition their respective consent upon the acceptability of the financial condition of the proposed assignee, upon the assignee's express assumption of all obligations of the Developer hereunder and/or upon any other reasonable factor which the City or the MMD deems relevant in the circumstances. In any event, any such assignment shall be in writing, shall clearly identify the scope of the rights and/or obligations assigned.

Section 9.06. Other Agreements. The obligations of the Developer hereunder shall be those of a Party hereto and not as an owner of property in the District. Nothing herein shall be construed as affecting the MMD's, the City's or the Developer's rights or duties to perform their respective obligations under other agreements, use regulations, ordinances or subdivision requirements relating to the development of the lands in the District, including the applicable Construction Contracts and the Development Agreement. To the extent there is a conflict between this Agreement and the Development Agreement Agreement shall control. To the extent there is a conflict between this Agreement, the Phase #1A Reimbursement Agreement, the Phase #1A Reimbursement Agreement, and the Indenture, the Indenture shall control.

Section 9.07. <u>Waiver</u>. Failure by a Party to insist upon the strict performance of any of the provisions of this Agreement by any other Party, or the failure by a Party to exercise its rights upon the default of any other Party, shall not constitute a waiver of such Party's right to insist and demand strict compliance by such other Party with the terms of this Agreement thereafter.

Section 9.08. <u>Merger</u>. No other agreement, statement or promise made by any Party or any employee, officer or agent of any Party with respect to any matters covered hereby that is not in writing and signed by all the Parties to this Agreement shall be binding.

Section 9.09. <u>Parties in Interest</u>. Nothing in this Agreement, expressed or implied, is intended to or shall be construed to confer upon or to give to any person or entity other than the Parties hereto any rights, remedies or claims under or by reason of this Agreement or any covenants, conditions or stipulations hereof, and all covenants, conditions, promises and

agreements in this Agreement contained by or on behalf of the Parties shall be for the sole and exclusive benefit of the Parties.

- Section 9.10. <u>Amendment</u>. This Agreement may be amended upon Agreement of the Parties, from time to time in a manner consistent with the PID Act and the MMD Act, in writing hereto and executed in counterparts, each of which shall be deemed an original.
- Section 9.11. <u>Counterparts</u>. This Agreement may be executed in counterparts, each of which shall be deemed an original.
- Section 9.12. <u>Effective Date</u>. This Agreement shall become effective upon its execution and delivery, by the Parties hereto. All representations and warranties set forth therein shall be deemed to have been made on the Effective Date.
- Section 9.13. <u>Term.</u> The term of this Agreement, other than the provisions contained in Section 7.02, which shall survive the termination of this Agreement, shall be thirty (30) years or the later of the date on which all amounts under the Phase #1A Reimbursement Agreement have been paid upon the redemption or defeasance of all outstanding Contract Revenue Bonds issued under the Indenture.
- Section 9.14 <u>No Waiver of Powers or Immunity</u>. Each of the City and the MMD does not waive or surrender any of its governmental powers, immunities, or rights except as necessary to allow Developer to enforce its remedies under this Agreement.
- Section 9.15. No Boycott Israel. The Developer hereby verifies that it and its parent company, wholly- or majority-owned subsidiaries, and other affiliates, if any, do not boycott Israel and, to the extent this Agreement is a contract for goods or services, will not boycott Israel during the term of this Agreement. The foregoing verification is made solely to comply with Section 2270.002, Texas Government Code, and to the extent such Section does not contravene applicable Federal law. As used in the foregoing verification, 'boycott Israel' means refusing to deal with, terminating business activities with, or otherwise taking any action that is intended to penalize, inflict economic harm on, or limit commercial relations specifically with Israel, or with a person or entity doing business in Israel or in an Israeli-controlled territory, but does not include an action made for ordinary business purposes. The Developer understands "affiliate" to mean an entity that controls, is controlled by, or is under common control with the Developer and exists to make a profit.
- Section 9.16. Not a Listed Company. The Developer hereby represents that neither it nor any of its parent company, wholly- or majority-owned subsidiaries, and other affiliates is a company identified on a list prepared and maintained by the Texas Comptroller of Public Accounts under Section 2252.153 or Section 2270.0201, Texas Government Code, and posted on any of the following pages of such officer's internet website: https://comptroller.texas.gov/purchasing/docs/sudan-list.pdf, https://comptroller.texas.gov/purchasing/docs/fto-list.pdf. The foregoing representation is made solely to comply with Section 2252.152, Texas Government Code, and to the extent such Section does not contravene applicable Federal law and excludes the Developer and each of its parent

company, wholly- or majority-owned subsidiaries, and other affiliates, if any, that the United States government has affirmatively declared to be excluded from its federal sanctions regime relating to Sudan or Iran or any federal sanctions regime relating to a foreign terrorist organization. The Developer understands "affiliate" to mean any entity that controls, is controlled by, or is under common control with the Developer and exists to make a profit.

Section 9.17 <u>Verification Regarding Energy Company Boycotts</u>. To the extent this Agreement constitutes a contract for goods or services for which a written verification statement is required under Section 2274.002 (as added by Senate Bill 13 in the 87th Texas Legislative Session), Texas Government Code, as amended, the Developer hereby verifies that it and its parent company, wholly- or majority- owned subsidiaries, and other affiliates, if any, do not boycott energy companies and, will not boycott energy companies during the term of this Agreement. The foregoing verification is made solely to comply with Section 2274.002, Texas Government Code, as amended, to the extent Section 2274.002, Texas Government Code does not contravene applicable Texas or federal law. As used in the foregoing verification, "boycott energy companies" shall have the meaning assigned to the term "boycott energy company" in Section 809.001, Texas Government Code. The Developer understands "affiliate" to mean an entity that controls, is controlled by, or is under common control with the Developer and exists to make a profit.

Section 9.18 <u>Verification Regarding Discrimination Against Firearm Entity or Trade Association</u>. To the extent this Agreement constitutes a contract for goods or services for which a written verification statement is required under Section 2274.002 (as added by Senate Bill 19 in the 87th Texas Legislative Session, "SB 19"), Texas Government Code, as amended, the Developer hereby verifies that it and its parent company, wholly- or majority- owned subsidiaries, and other affiliates, if any,

- (1) do not have a practice, policy, guidance or directive that discriminates against a firearm entity or firearm trade association; and
- (2) will not discriminate during the term of this Agreement against a firearm entity or firearm trade association.

The foregoing verification is made solely to comply with Section 2274.002, Texas Government Code, as amended, to the extent Section 2274.002, Texas Government Code does not contravene applicable Texas or federal law. As used in the foregoing verification, "discriminate against a firearm entity or firearm trade association" shall have the meaning assigned to such term in Section 2274.001(3) (as added by SB 19), Texas Government Code. The Developer understands "affiliate" to mean an entity that controls, is controlled by, or is under common control with the Developer and exists to make a profit.

[Execution pages follow]

IN WITNESS WHEREOF,	the parties have executed this Agreement as of the Effective
Date.	
	CITY OF CELINA
	By: Name: Mindy Koehne, Mayor Pro-Tem
ATTEST:	
Vicki Tarrant, City Secretary	
APPROVED AS TO FORM	

Julie Fort, Attorney for the City

[Signature Page for Phase #1A CFA]

DEVELOPER:

MM Celina 294, LLC a Texas limited liability company

By: MM Celina 3200, LLC a Texas limited liability company Its Manager

> By: MMM Ventures, LLC, a Texas limited liability company Its Manager

> > By: 2M Ventures, LLC, a Delaware limited liability company Its Manager

> > > By:
> > > Name: Mehrdad Moayedi
> > > Its: Manager

[Signature Page for Phase #1A CFA]

MMD:	
	NORTH PARKWAY MUNICIPAL MANAGEMENT DISTRICT NO. 1
	By: Name: Greg Leveling Its: President
ATTEST:	
By:Robert Klarer, Secretary	

Exhibit A

Phase #1A Improvements and Budgeted Costs

Exhibit B

FORM OF CLOSING DISBURSEMENT REQUEST

The undersigned is an agent for MM Celina 294, LLC, a Texas limited liability company (the "<u>Developer</u>") and requests payment from:

Closing Costs Description	Cost	PID A	llocated Cost
follows:			
administration, and operation of	the Legacy Hills Public I	mprovement Distric	et (the " <u>District</u> "), as
DOLLARS	(\$) for c	costs incurred in	the establishment,
Project Fund] from Wilmington	Trust, National Associa	ntion, (the "Trustee"	') in the amount of
[the Costs of Issuance Ac	count of the Project Fund][the Phase #1A Pro	jects Account of the

Closing Costs Description	Cost	PID Allocated Cost
TOTAL		

Unless otherwise defined, any capitalized terms used herein shall have the meanings ascribed to them in the Legacy Hills Public Improvement District Phase #1A Construction, Funding, and Acquisition Agreement (the "Phase #1A CFA Agreement").

In connection to the above referenced payments, the Developer represents and warrants to the City and the MMD as follows:

- 1. The undersigned is a duly authorized officer of the Developer, is qualified to execute this Closing Disbursement Request on behalf of the Developer, and is knowledgeable as to the matters set forth herein.
- 2. The payment requested for the above referenced establishment, administration, and operation of the District at the time of the delivery of the Contract Revenue Bonds has not been the subject of any prior payment request submitted to the City.
- 3. The amount listed for the below itemized costs is a true and accurate representation of the Actual Costs incurred by Developer with the establishment of the District at the time of the delivery of the Contract Revenue Bonds, and such costs are in compliance with and within the costs as set forth in the Service and Assessment Plan.
- 4. The Developer is in compliance with the terms and provisions of the Phase #1A CFA Agreement, the Indenture, and the Service and Assessment Plan.
- 5. All conditions set forth in the Indenture for the payment hereby requested have been satisfied.

6. The Developer agrees to cooperate with the City and the MMD in conducting their review of the requested payment, and agrees to provide additional information and documentation as is reasonably necessary for the City and the MMD to complete said review.

Payments requested hereunder shall be made as directed below:

- a. X amount to Person or Account Y for Z goods or services.
- b. Payment Instructions

I hereby declare that the above representations and warranties are true and correct.

DEVELOPER:

MM Celina 294, LLC a Texas limited liability company

By: MM Celina 3200, LLC a Texas limited liability company Its Manager

> By: MMM Ventures, LLC, a Texas limited liability company Its Manager

> > By: 2M Ventures, LLC, a Delaware limited liability company Its Manager

> > > By:
> > > Name: Mehrdad Moayedi

Its: Manager

APPROVAL OF REQUEST BY CITY

The City is in receipt of the attached Closing Disbursement Request, acknowledges the Closing Disbursement Request, and finds the Closing Disbursement Request to be in order. After reviewing the Closing Disbursement Request, the City approves the Closing Disbursement Request.

Name: _ Title: _	
Title: _	
Date: _	
The MMD is in receipt of the attached Closing Disbursement Request, and finds the Closing Disburset the Closing Disbursement Request, the MMD approve	rsement Request, acknowledges the Closing ment Request to be in order. After reviewing es the Closing Disbursement Request.
	GEMENT DISTRICT NO. 1
Ву: _	
Name: _	
Title: _	
Date:	

Exhibit C

FORM OF CERTIFICATION FOR PAYMENT

The undersigned is an agent for MM Celina 294, LL	.C, a Texas limited liability company
(the "Developer") and requests payment from the [Phase #1A	A Improvements Account][Phase #1A
Developer Improvement Account] of the Project Fund (as defined in the Phase #1A CFA
Agreement) from the Wilmington Trust, National Associat	tion (the "Trustee") for the Contract
Revenue Bonds in the amount of \$ for	or labor, materials, fees, and/or other
general costs related to the construction of certain Phase #1A	A Improvements related to the Legacy
Hills Public Improvement District (the "Phase #1A Improv	ements"). Unless otherwise defined,
any capitalized terms used herein shall have the meanings	ascribed to them in the Legacy Hills
Public Improvement District Phase #1A Construction, Fund	ling, and Acquisition Agreement (the
"Phase #1A CFA Agreement").	

In connection to the above referenced payment, the Developer represents and warrants to the City as follows:

- 1. The undersigned is a duly authorized officer of the Developer, is qualified to execute this Certification for Payment on behalf of the Developer, and is knowledgeable as to the matters set forth herein.
- 2. The payment requested for the below referenced Phase #1A Improvements have not been the subject of any prior payment request submitted to the City or, if previously requested, no disbursement was made with respect thereto.
- 3. The amount listed for the Phase #1A Improvements below is a true and accurate representation of the costs associated with the creation, acquisition, or construction of said Phase #1A Improvement, and such costs are in compliance with the Phase #1A CFA Agreement and the Service and Assessment Plan.
- 4. The Developer is in compliance with the terms and provisions of the Phase #1A CFA Agreement, the Development Agreement and the Service and Assessment Plan.
- 5. All conditions set forth in the Phase #1A CFA Agreement, and the Development Agreement for the payment hereby requested have been satisfied.
- 6. The work with respect to the Phase #1A Improvement referenced below (or its completed segment) has been completed and the City may begin inspection of the Phase #1A Improvement.
- 7. The Developer agrees to cooperate with the City and the MMD in conducting their review of the requested payment, and agrees to provide additional information and documentation as is reasonably necessary for the City and the MMD to complete said review.

8. As required by Texas Local Government Code, Section 252.051, as amended, the Developer has provided the City with an independent appraisal of any Phase #1A Improvement consisting of any real property, or any interest in real property including easements and rights-of-way and open space if any, to be acquired by the City.

Payments requested should include the following:

Payee / Description of Phase #1A Improvement	Total Cost of Phase #1A Improvement	Budgeted Cost of Phase #1A Improvement	Amount to be paid from the Phase #1A Improvements Account	Amount to be paid from the Phase #1A Developer Improvement Account

Attached hereto, are receipts, purchase orders, change orders, and similar instruments which support and validate the above requested payments.

Pursuant to the Phase #1A CFA Agreement, after receiving this Certification for Payment, the City is authorized to inspect the Phase #1A Improvement (or completed segment or phase) and confirm that said work has been completed in accordance with all applicable governmental laws, rules, and Plans. Afterwards, the City must then accept or deny this Certification for Payment.

Payments requested hereunder shall be made as directed below:

c.	X amount to Person or Account Y for Z goods or services.

1	\mathbf{r}_{4}
а	HIC

I	hereb	v d	eclar	e that	the	above	representa	ations	and	warranti	es are	true and	1 correct

By:		
Name:		
Title:		
Date:		

APPROVAL OF REQUEST BY CITY

The City is in receipt of the attached Certification for Payment, acknowledges the Certification for Payment, and finds the Certification for Payment to be in order. After reviewing the Certification for Payment, the City approves the Certification for Payment.

	CITY OF CELINA, TEXAS
	By:
	Name:
	Title:
	Date:
APPROVAL	OF REQUEST BY MMD
<u>*</u>	rtification for Payment, acknowledges the Certification n for Payment to be in order. After reviewing the oves the Certification for Payment.
	NORTH PARKWAY MUNICIPAL MANAGEMENT DISTRICT NO. 1
	By:
	Name:
	Title:
Date:	

LEGACY HILLS PUBLIC IMPROVEMENT DISTRICT PHASE #1B CONSTRUCTION, FUNDING, AND ACQUISITION AGREEMENT

THIS LEGACY HILLS PUBLIC IMPROVEMENT DISTRICT PHASE #1B CONSTRUCTION, FUNDING, AND ACQUISITION AGREEMENT (this "Agreement"), dated as of October 12, 2021 (the "Effective Date"), is by and between the CITY OF CELINA, TEXAS, a home rule municipality of the State of Texas (the "City"), MM CELINA 40, LLC, a Texas limited liability company (the "Developer"), and NORTH PARKWAY MUNICIPAL MANAGEMENT DISTRICT NO. 1, a special district created under Sections 52 and 52-a, Article III, and Section 59, Article XVI, Texas Constitution and Chapter 3986, Texas Special District Local Laws Code, formerly known as NORTH CELINA MUNICIPAL MANAGEMENT DISTRICT NO. 3 (the "MMD") (individually referred to as a "Party" and collectively as the "Parties").

ARTICLE I DEFINITIONS

The following terms shall have the meanings ascribed to them in this Article I for purposes of this Agreement. Unless otherwise indicated, any other terms, capitalized or not, when used herein shall have the meanings ascribed to them in the Service and Assessment Plan (as hereinafter defined).

- "Actual Cost(s)" means the costs of the Phase #1B Improvements actually paid or incurred for the design, construction and installation of the Phase #1B Improvements.
- "Administrator" means, initially, MuniCap, Inc., or any other individual or entity designated by the City to administer the District.
- "Annual Service Plan Update" means the annual update to the Service and Assessment Plan prepared by the Administrator pursuant to Section VII of the Service and Assessment Plan and approved by the City.
 - "Budgeted Cost(s)" means the costs shown on Exhibit A attached hereto.
- "Certification for Payment" means a certificate, substantially in the form of Exhibit C hereto or otherwise agreed to by the Developer, the MMD Representative, and the City Representative, executed by the Developer, provided to the City Representative, the MMD and Trustee, specifying the amount of work performed and the amount charged for that work, including materials and labor costs, presented to the Trustee to request payment from the Phase #1B Improvements Account or the Phase #1B Developer Improvement Account of the Project Fund, as applicable, for the Actual Costs of the Phase #1B Improvements in accordance with the Indenture.

- "City Manager" means the City Manager of the City, or its designee.
- "City Inspector" means an individual employed by or an agent of the City whose job is, in part or in whole, to inspect infrastructure to be owned by the City for compliance with all rules and regulations applicable to the development and the infrastructure inspected.
- "City Representative" means City Manager of the City, or any other official or agent of the City later authorized by the City to undertake the action referenced herein.
- "Closing Disbursement Request" means the certificate, substantially in the form of Exhibit B hereto or otherwise mutually agreed to by the Developer, Administrator, the MMD Representative, and City Representative, specifying the amounts to be disbursed for the costs related to the creation of the District and the costs of issuance of the Bonds.
- "Construction Contracts" means the contracts for the construction of the Phase #1B Improvements. "Construction Contract" means any one of the Construction Contracts.
- "Contract Revenue Bonds" means the North Parkway Municipal Management District No. 1 Special Assessment Contract Revenue Bonds, Series 2021 (Legacy Hills Public Improvement District Phase #1A-1B Improvements) to be issued by the MMD and secured by the Indenture and payments under the Interlocal Agreement, a portion of which payments are to be derived from the Phase #1B Assessments.
- "Cost(s)" means the Budgeted Cost(s) or the Actual Cost(s) of a Phase #1B Improvement as reflected in a construction contract, if greater than the Budgeted Cost(s).
- "Cost Overrun" means, with respect to each Phase #1B Improvement, the Cost(s) or Actual Cost(s) as appropriate of such Phase #1B Improvement in excess the Budgeted Cost(s).
- "Cost Underrun" means, with respect to each Phase #1B Improvement, the amount by which the Budgeted Cost(s) exceeds the Actual Cost(s), as appropriate, of such Phase #1B Improvement.
- "Development Agreement" means that certain Development, Settlement and Annexation Agreement, between the City and Dynavest Joint Venture, a joint venture formed under the laws of the State of Texas with its principal place of business in Dallas, Texas, effective as of September 8, 2020, as amended by the First Amendment to Development, Settlement and Annexation Agreement, between the City, MM Celina 3200, LLC, a Texas limited liability company ("MM Celina 3200"), and the MMD, effective on August 2, 2021, as amended by the Second Amendment to Development, Settlement and Annexation Agreement, between the City, MM Celina 3200, and the MMD, and as may be amended.
- "District" means the Legacy Hills Public Improvement District created by the City on September 14, 2021.

"Final Completion" means completion of a Phase #1B Improvement (including a section or segment of a Phase #1B Improvement) in compliance with existing City standards for dedication to the MMD and subsequent transfer to the City in accordance with the Development Agreement.

"Force Majeure" means any act that (i) materially and adversely affects the affected Party's ability to perform the relevant obligations under this Agreement or delays such affected Party's ability to do so, (ii) is beyond the reasonable control of the affected Party, (iii) is not due to the affected Party's fault or negligence and (iv) could not be avoided, by the Party who suffers it, by the exercise of commercially reasonable efforts. "Force Majeure" shall include: (a) natural phenomena, such as storms, floods, lightning and earthquakes; (b) wars, civil disturbances, revolts, insurrections, terrorism, sabotage and threats of sabotage or terrorism; (c) transportation disasters, whether by ocean, rail, land or air; (d) strikes or other labor disputes that are not due to the breach of any labor agreement by the affected Party; (e) fires; (f) pandemics and epidemics in which a governmental entity issues a stop work order with respect to residential and commercial construction within the Development; (g) governmental shutdowns, and (h) actions or omissions of a governmental entity (including the actions of the City in its capacity as a governmental entity) that were not voluntarily induced or promoted by the affected Party, or brought about by the breach of its obligations under this Agreement or any applicable law or failure to comply with City regulations; provided, however, that under no circumstances shall Force Majeure include any of the following events: (u) economic hardship; (v) changes in market condition; (w) any strike or labor dispute involving the employees of the Developer or any affiliate of the Developer, other than industry or nationwide strikes or labor disputes; or (x) the occurrence of any manpower, material or equipment shortages beyond the reasonable control of the Developer.

"Indenture" means that certain Indenture of Trust between the MMD and Wilmington Trust, National Association, Dallas, Texas, as trustee, dated as of October 1, 2021 relating to the Contract Revenue Bonds.

"Interlocal Agreement" means the "Interlocal Agreement" dated as of October 12, 2021 between the City and the MMD relating to the Contract Revenue Bonds and Phase #1A-1B Improvements.

"MMD Act" means, collectively, Chapter 3986, Texas Special District Local Laws and Chapter 375, Texas Local Government Code.

"MMD Representative" means President or Vice President of the Board of Directors of the MMD, or any other official or agent of the MMD later authorized by the MMD to undertake the action referenced herein.

"Phase #1B Assessed Property" means any property that benefits from the Phase #1B Improvements within the District on which Assessments have been imposed as shown in the Phase #1B Assessment Roll, as the Phase #1B Assessment Roll is updated each year by the Annual Service Plan Update. Phase #1B Assessed Property includes Parcels within the District other than Non-Benefited Property.

- "Phase #1B Assessment Fund" means an interest-bearing fund by such name created pursuant to the Interlocal Agreement into which the City shall deposit the collected Phase #1B Assessment Revenues, which shall be utilized as described in the Interlocal Agreement.
- "Phase #1B Developer Improvement Account" means that account of such name created in the Project Fund pursuant to the Indenture.
- "Phase #1B Improvements" mean, collectively, the Phase #1B Improvements listed in Exhibit A to be constructed in compliance with City ordinances. An individual Phase #1B Improvement, including a completed segment or part, shall be referred to as a Phase #1B Improvement.
- "Phase #1B Improvements Account" means that account of such name created in the Project Fund pursuant to the Indenture.
- "Phase #1B Reimbursement Agreement" means the Legacy Hills Public Improvement District Phase #1B Reimbursement Agreement dated as of October 12, 2021, by and between the City and the District.
- **"PID Act"** means the Public Improvement District Assessment Act, Texas Local Government Code, Chapter 372, Improvement Districts in Municipalities and Counties, Subchapter A, Public Improvement Districts, as amended.
- "Plans" means the plans, specifications, schedules and related construction contracts for the Phase #1B Improvements, respectively, approved pursuant to the applicable standards and ordinances of the City, the Development Agreement, and any other applicable governmental entities.
- "Project Fund" means the fund, including the accounts created and established under such fund, where monies from the proceeds of the sale of the Contract Revenue Bonds, excluding those deposited in other funds in accordance with the Indenture, and interest and gains therefrom, shall be deposited, and the fund by such name created under the Indenture.
- "Service and Assessment Plan" means the Legacy Hills Public Improvement District Service and Assessment Plan, adopted by the City Council on October 12, 2021, as the same may be updated, amended, or supplemented, for the purpose of assessing allocated cost(s) against the property located within the boundaries of the District having terms, provisions and findings approved and agreed to by the Developer and the City, as required by this Agreement and in accordance with the PID Act.
- "Substantial Completion" means the time at which the construction of a Phase #1B Improvement (or specified part thereof) has progressed to the point where such Phase #1B Improvement (or a specified part thereof) is sufficiently complete in accordance with the

Construction Contracts related thereto so that such Phase #1B Improvement (or a specified part thereof) can be utilized for the purposes for which it is intended.

"**Trustee**" means Wilmington Trust, National Association acting in its capacity as Trustee for the Contract Revenue Bonds pursuant to the Indenture.

ARTICLE II RECITALS

Section 2.01. The District and the Phase #1B Improvements.

- (a) The City has created the District under the PID Act for the financing of, among other things, the acquisition, construction and installation of the Phase #1B Improvements.
- (b) The Phase #1B Improvements are eligible to be financed with the collection of Assessments from property within the District to the extent specified in the Service and Assessment Plan and subject to the provisions of the Development Agreement.
- (c) The Developer will undertake the construction and installation of the Phase #1B Improvements for dedication to and acceptance by the City in accordance with the terms and conditions contained in the Development Agreement.
- (d) The proceeds from the issuance and sale of the Contract Revenue Bonds shall be deposited in accordance with the Indenture.

Section 2.02. <u>Agreements</u>. In consideration of the mutual promises and covenants set forth herein, and for other valuable consideration, the receipt and sufficiency of which are hereby acknowledged, the City, the MMD, and the Developer agree that the foregoing recitals, as applicable to each, are true and correct and further make the agreements set forth herein.

ARTICLE III FUNDING

Section 3.01. Reimbursements.

(a) The MMD shall reimburse the Developer for the Budgeted Cost(s) of the Phase #1B Improvements, from the proceeds of the Contract Revenue Bonds, which Contract Revenue Bonds are secured by payments to be made by the City to the MMD pursuant to the Interlocal Agreement. Payments by the City under the Interlocal Agreement shall be made from amounts on deposit within the Phase #1B Assessment Fund for the payment of cost(s) of the Phase #1B Improvements as provided in the Interlocal Agreement. The Developer agrees and acknowledges that it is responsible for all Actual Costs, Cost Overruns, except to the extent as provided for in Section 4.04 below, and all expenses related to the Phase #1B Improvements.

- (b) The obligation of owners of Phase #1B Assessed Property within the District, including the Developer to the extent it owns any Phase #1B Assessed Property in the District, to pay Assessments is not in any way dependent on the availability of amounts in the Phase #1B Improvements Account of the Project Fund or the Phase #1B Assessment Fund to make payments under the Interlocal Agreement, or otherwise available from other sources, including the net proceeds of the Contract Revenue Bonds, to pay for all or any portion of the Actual Cost(s) of the Phase #1B Improvement hereunder.
- (c) The MMD and the City shall have no responsibility whatsoever to the Developer with respect to the investment of any funds held in the Project Fund by the Trustee under the provisions of the Indenture, including any loss of all or a portion of the principal invested or any penalty for liquidation of an investment. Any such loss may diminish the amounts available in the Project Fund to pay the Costs of the Phase #1B Improvements in the District.
- (d) The Developer acknowledges that any lack of availability of amounts in the Phase #1B Improvements Account of the Project Fund or the Assessment Fund to make payments under the Interlocal Agreement or otherwise available from other sources, including the net proceeds of the Contract Revenue Bonds, to pay the costs of the Phase #1B Improvements shall in no way diminish any obligation of the Developer with respect to the construction of or contributions for the Phase #1B Improvements required by this Agreement, the Development Agreement, or any other agreement to which the Developer is a party or any governmental approval to which the Developer or any land within the District is subject.
- (e) The Developer acknowledges that some funds may not be immediately available for reimbursement for Actual Costs of the Phase #1B Improvements submitted and approved with an approved Certification for Payment. The Parties hereto acknowledge that these remaining amounts will be disbursed, to the extent of available monies in the Project Fund under the terms of the Indenture, as money is deposited into the Project Fund for the payment of such Costs. Both Parties acknowledge that the availability of funds in the Project Fund does not relieve the Developer from its responsibility to construct or ensure the construction of the Phase #1B Improvements
- (f) The MMD shall not be required to make any payment to the Developer under this Agreement unless all of the following conditions are met: (1) the Developer is current on all Phase #1B Assessments and the payment of all taxes, assessments, fees and other obligations to the MMD; (2) the Developer is not in default under this Agreement, the Development Agreement or a Developer Continuing Disclosure Agreement; and (3) the City has inspected and approved any portion of Phase #1B Improvements for which the Developer seeks reimbursement.

(g) The City shall not be required to make payment to the Developer pursuant to this Agreement. This City's obligation shall be limited to the obligations set forth in the Interlocal Agreement and the Phase #1B Reimbursement Agreement.

Section 3.02. <u>Disbursements</u>; <u>Transfers at Contract Revenue Bond Closing</u>.

- (a) The City, the MMD and the Developer agree that from the proceeds of the Contract Revenue Bonds and upon the presentation of evidence satisfactory to the MMD and the City, the MMD will cause the Trustee to pay at closing of the Contract Revenue Bonds from the Costs of Issuance Account of the Project Fund and/or the Phase #1B Improvements Account of the Project Fund, an amount not to exceed the amount set forth in the Indenture to the persons entitled to the payment for costs of issuance and payment of costs incurred in the establishment, administration, and operation of the District as of the date of delivery of the Bonds, as described in the Service and Assessment Plan.
- (b) The MMD, the City and the Developer agree that upon the presentation of evidence satisfactory to the MMD Representative and the City Representative, the MMD will, on an monthly basis if a Certification for Payment is approved by the MMD and the City, cause the payment for Actual Cost(s) of Phase #1B Improvements, to the Developer or its assignees from funds available in the Phase #1B Improvements Account and the Phase #1B Developer Improvement Account of the Project Fund. These payments will be delivered to the Developer or its assignees pursuant to the submission of a Certification for Payment, substantially in the form of **Exhibit B** and **Exhibit C**, as applicable, attached hereto.
- Section 3.03. <u>Accounts</u>. In addition to the Costs of Issuance Account, there shall be two subaccounts, the Phase #1B Improvements Account and the Phase #1B Developer Improvement Account, in the Project Fund administered by the Trustee in accordance with the Indenture:
- (a) The Phase #1B Improvements Account of the Project Fund. Certain proceeds from the issuance and sale of the Bonds attributable to the Phase #1B Improvements shall be deposited into the Phase #1B Improvements Account of the Project Fund in the amount shown in the Indenture.
- (b) The Phase #1B Developer Improvement Account of the Project Fund. On the Closing Date and pursuant to the terms of the Indenture and the Interlocal Agreement, the Developer shall make an initial deposit to the Phase #1B Developer Improvement Account of the Project Fund in the amount shown in the Indenture.

ARTICLE IV CONSTRUCTION OF PHASE #1B IMPROVEMENTS

Section 4.01. <u>Duty of Developer to Construct</u>.

- (a) All Phase #1B Improvements shall be constructed by or at the direction of the Developer in accordance with the Plans and in accordance with this Agreement and the Development Agreement. The Developer shall perform or cause to be performed all of its obligations and shall conduct all operations with respect to the construction of Phase #1B Improvements in a good, workmanlike and commercially reasonable manner, with the standard of diligence and care normally employed by duly qualified persons utilizing their commercially reasonable efforts in the performance of comparable work and in accordance with generally accepted practices appropriate to the activities undertaken. The Developer shall employ at all times adequate staff or consultants with the requisite experience necessary to administer and coordinate all work related to the design, engineering, acquisition, construction and installation of the Phase #1B Improvements to be acquired and accepted by the MMD from the Developer and conveyed to the City by the MMD as provided in this Agreement and the Development Agreement.
- (b) The Developer shall not be relieved of its obligation to construct or cause to be constructed each Phase #1B Improvement and, upon completion, inspection, and acceptance, convey each Phase #1B Improvement to the MMD for conveyance to the City in accordance with the terms hereof, even if there are insufficient funds to pay the Actual Cost(s) of the Phase #1B Improvements in the Phase #1B Improvements Account of the Project Fund to make payments as provided in the Interlocal Agreement.

Section 4.02. <u>No Competitive Bidding</u>. The Phase #1B Improvements shall not require competitive bidding pursuant to Section 252.022(9) of the Texas Local Government Code, as amended.

Section 4.03. <u>Independent Contractor</u>. In performing this Agreement, the Developer is an independent contractor and not the agent or employee of the City or the MMD with respect to the Phase #1B Improvements.

Section 4.04. Remaining Funds after Completion of a Phase #1B Improvement. Upon the Final Completion of a Phase #1B Improvement (or its completed segment or phase thereof) and payment of all outstanding invoices for such Phase #1B Improvement, if the Actual Cost(s) of such Phase #1B Improvement (or its completed segment or phase thereof) is less than the Budgeted Cost(s) (a "Cost Underrun"), any remaining Budgeted Cost(s) will be available to pay Cost Overruns on any other Phase #1B Improvement (or its completed segment or phase thereof) with the approval of the City Representative and the MMD Representative and provided that all Phase #1B Improvements as set forth in the Service and Assessment Plan are undertaken at least in part.

Any Cost Underrun for any Phase #1B Improvement (or its completed segment or phase thereof) is available to pay Cost Overruns on any other Phase #1B Improvement (or its completed segment or phase thereof), and may be added to the amount approved for payment in any Certification for Payment if approved by the City Representative, and the MMD Representative. Any net balance remaining in the Phase #1B Improvements Account of the Project Fund, after a reconciliation of Cost Overruns and Cost Underruns related to Phase #1B Improvements (or its completed segment or phase thereof) will be distributed in accordance with the terms of the Indenture.

Section 4.05. <u>Contracts and Change Orders</u>. The Developer shall be responsible for entering into all contracts and any supplemental agreements (herein referred to as "change orders") required for the construction of the Phase #1B Improvements. The Developer may approve and implement any change orders, even if such change order would increase the Cost of a Phase #1B Improvement, but the Developer shall be solely responsible for payment of any Cost Overruns resulting from such change orders, except for amounts available and approved pursuant to Section 4.04.

ARTICLE V ACQUISITION, CONSTRUCTION, AND PAYMENT

Section 5.01. Closing Disbursement Request. In order to receive the disbursement from the Project Fund at closing of the Contract Revenue Bonds described in Section 3.02, the Developer shall cause to be delivered to the Trustee at closing a Closing Disbursement Request, substantially in the form of **Exhibit B** hereto or otherwise acceptable and agreed to by the Developer, Administrator, the City Representative, and the MMD for the disbursements described in Section 3.02.

Section 5.02. Payment Requests for the Phase #1B Improvements.

(a) No payment hereunder shall be made from the Project Fund for a Phase #1B Improvement (or its completed segment or phase thereof), until a Certification for Payment is received from the Developer for work with respect to a Phase #1B Improvement (or its completed segment or phase thereof) and approved for payment by the City and the MMD. Upon receipt of a Certification for Payment, substantially in the form of **Exhibit C** hereto (along with all accompanying documentation required by the City and the MMD from the Developer, the City Inspector (for a Phase #1B Improvement to be conveyed to the City by the MMD after conveyance thereto) shall conduct a review in order to confirm that such request is complete, to confirm that the work with respect to such Phase #1B Improvement identified therein for which payment is requested was performed in accordance with all applicable governmental laws, rules and regulations and applicable Plans therefor and with the terms of this Agreement and the Development Agreement, and to verify and approve the Actual Cost of such work specified in such Certification for Payment (collectively, the "Developer Compliance Requirements"), and shall, upon the conclusion of the review,

forward the request to the City Representative. The City Inspector and/or City Representative shall also conduct such review as is required in his discretion to confirm the matters certified in the Certification for Payment. The Developer agrees to cooperate with the City Inspector and/or City Representative in conducting each such review and to provide the City Inspector and/or City Representative with such additional information and documentation as is reasonably necessary for the City Inspector and/or City Representative to conclude each such review.

- (b) Within fifteen (15) business days of receipt of any Certification for Payment, the City Representative shall either (i) approve and execute the Certification for Payment and forward the Certification for Payment to the MMD Representative who shall forward it to the Trustee for payment in accordance with the provisions of Section 5.03 hereof, or (ii) in the event the City Representative disapproves the Certification for Payment, give written notification to the Developer of the City Representative's disapproval, in whole or in part, of such Certification for Payment, specifying the reasons for such disapproval and the additional requirements to be satisfied for approval of such Certification for Payment. If a Certification for Payment seeking reimbursement is approved only in part, the City Representative shall specify the extent to which the Certification for Payment is approved and shall deliver such partially approved Certification for Payment to the MMD Representative who shall forward it to the Trustee for payment in accordance with the provisions of Section 5.03 hereof, and any such partial work shall be processed for payment under Section 5.03, notwithstanding such partial denial.
- (c) If the City Representative denies or partially denies the Certification for Payment, the denial must be in writing delivered to the Developer, stating the reason(s) for denial. The denial may be appealed to the City Council by the Developer in writing within 30 days of being denied by the City Representative. Denial of the Certification for Payment by the City Council shall be attempted to be resolved by half-day mediation between the parties in the event an agreement is not otherwise reached by the parties, with the mediator's fee being paid by Developer. The Certification for Payment shall not be forwarded by the City Representative to the MMD Representative or the Trustee, as applicable, for payment until the dispute is resolved by the City and the Developer. Upon approval of a previously denied or partially denied Certificate for Payment, the approved portions of such Certificate for Payment shall be forwarded to the MMD Representative for approval and subsequent submission to the Trustee for payment in accordance with the provisions of Section 5.02(b) hereof.

Section 5.03. Payment for Phase #1B Improvement.

(a) The City shall forward each reviewed and approved Certification for Payment, as evidence by the signature of the City Representative to the MMD Representative who shall approve

such Certification for Payment, and forward it to the Trustee with instructions to make payment: (i) first, from the Phase #1B Improvements Account until the funds on deposit therein have been expended, and (ii) thereafter, from funds on deposit in the Phase #1B Developer Improvement Account, for such approved Certification for Payment pursuant to the terms of the Certification for Payment, in an amount not to exceed the Budgeted Cost(s), except as provided for in Section 4.04. In the event of any conflict between this provision and Section 6.5 of the Indenture, Section 6.5 of the Indenture shall control.

(b) Notwithstanding any other provisions of this Agreement, the Trustee, shall make payment directly to the person or entity specified by the Developer in an approved Certification for Payment, including: (1) a general contractor or supplier of materials or services or jointly to Developer (or any permitted assignee of such Developer) and the general contractor or supplier of materials or services, as indicated in an approved Certification for Payment; (2) to the Developer or any assignee of the Developer if an unconditional lien release is attached to such Certification for Payment; and, (3) to the Developer, or to the third party contractor directly, at Developer's request as specified in the Certification for Payment, in the event the Developer provides a general contractor's or suppliers of materials unconditional lien release for a portion of the work covered by the Developer or any assignee of the Developer to the extent of such lien release. Neither the MMD, the MMD Representative, nor the City, City Council, City Manager, or City Representative shall have any liability for relying on the accuracy of the payee information in any Certification for Payment as presented by the Developer or its assignees.

(c) <u>Withholding Payments</u>.

Nothing in this Agreement shall be deemed to prohibit the Developer or the City from contesting in good faith the validity or amount of any mechanic's or materialman's lien and/or judgment nor limit the remedies available to the Developer or the City with respect thereto, including the withholding of any payment that may be associated with the exercise of any such remedy, so long as such delay in performance shall not subject the Phase #1B Improvements to foreclosure, forfeiture, or sale. In the event that any such mechanics or materialman's lien and/or judgment with respect to any Phase #1B Improvement is contested, the Developer shall post or cause delivery of a surety bond in the amount determined by the City or City may decline to accept the Phase #1B Improvement until such mechanics or materialman's lien and/or judgment is satisfied.

ARTICLE VI OWNERSHIP AND TRANSFER OF PHASE #1B IMPROVEMENT

Section 6.01. <u>Phase #1B Improvement to be Owned by the City – Title Evidence</u>. The Developer shall furnish to the City a preliminary title report for land with respect to the Phase #1B Improvements, including any related rights-of-way, easements, and open spaces if any, to be

acquired and accepted by the City from the MMD after conveyance of such Phase #1B Improvements to the MMD by the Developer and not previously dedicated or otherwise conveyed to the City by the MMD after conveyance to the MMD by the Developer, for review and approval at least 30 calendar days prior to the transfer of title of a Phase #1B Improvement to the City. The City shall approve the preliminary title report unless it reveals a matter which, in the reasonable judgment of the City, could materially affect the City's clean title or use and enjoyment of any part of the property or easement covered by the preliminary title report. In the event the City does not approve the preliminary title report, the City shall not be obligated to accept title to the Phase #1B Improvement until the Developer has cured such objections to title to the satisfaction of the City.

Section 6.02. Phase #1B Improvement Constructed on City Land or Developer Land. If the Phase #1B Improvement is on land owned by the City, the City hereby grants to the Developer a license to enter upon such land for purposes related to construction (and maintenance pending acquisition and acceptance) of the Phase #1B Improvement. If the Phase #1B Improvement is on land owned by the Developer, the Developer hereby grants to the City an easement to enter upon such land for purposes related to inspection and maintenance (pending acquisition and acceptance) of the Phase #1B Improvement. The grant of the permanent easement shall not relieve the Developer of any obligation to grant the City title to property and/or easements related to the Phase #1B Improvement as required by the Development Agreement or as should in the City's reasonable judgment be granted to provide for convenient access to and routine and emergency maintenance of such Phase #1B Improvement. The provisions for inspection and acceptance of such Phase #1B Improvement otherwise provided herein shall apply.

ARTICLE VII REPRESENTATIONS, WARRANTIES AND COVENANTS

Section 7.01. <u>Representations, Covenants and Warranties of the Developer</u>. The Developer represents and warrants for the benefit of the City and the MMD as follows:

- (a) <u>Organization</u>. The Developer entities are Texas limited liability companies duly formed, organized and validly existing under the laws of the State of Texas, are in compliance with the laws of the State of Texas, and have the power and authority to own their properties and assets and to carry on their business in the State of Texas as now being conducted as hereby contemplated.
- (b) <u>Authority</u>. The Developer entities have the power and authority to enter into this Agreement, and haves taken all action necessary to cause this Agreement to be executed and delivered, and this Agreement has been duly and validly executed and delivered by the Developer.

- (c) <u>Binding Obligation</u>. This Agreement is a legal, valid and binding obligation of the Developer, enforceable against the Developer in accordance with its terms, subject to bankruptcy and other equitable principles.
- (d) <u>Compliance with Law</u>. The Developer shall not commit, suffer or permit any act to be done in, upon or to the lands of the Developer in the District or the Phase #1B Improvements in violation of any law, ordinance, rule, regulation or order of any governmental authority or any covenant, condition or restriction now or hereafter affecting the lands in the District or the Phase #1B Improvements.
- (e) <u>Requests for Payment</u>. The Developer represents and warrants that (i) it will not request payment from the Project Fund for the acquisition or construction of any improvement that are not part of the Phase #1B Improvements, and (ii) it will diligently follow all procedures set forth in this Agreement with respect to the Certification for Payments.
- (f) <u>Financial Records</u>. For a period of two years after completion of the Phase #1B Improvements, the Developer covenants to maintain proper books of record and account for the construction of the Phase #1B Improvements and all Costs related thereto. Such accounting books shall be maintained in accordance with generally accepted accounting principles, and shall be available for inspection by the City and the MMD or their respective agents at any reasonable time during regular business hours on reasonable notice.
- (g) <u>Plans</u>. The Developer represents that it has obtained or will obtain approval of the Plans from all appropriate departments of the City and from any other public entity or public utility from which such approval must be obtained. The Developer further agrees that, subject to the terms hereof, the Phase #1B Improvements will be constructed in full compliance with such Plans and any change orders thereto consistent with the PID Act and the Development Agreement.
- (h) <u>Additional Information</u>. The Developer agrees to cooperate with all reasonable written requests for nonproprietary information by the MMD, the MMD Representative, the City Manager or the City Representative related to the status of construction of the Phase #1B Improvements within the District.
- (i) <u>Financial Resources</u>. The Developer represents and warrants that it has the financial resources, or the ability to obtain sufficient financial resources, to meet its obligations under this Agreement and the Development Agreement.
 - (j) <u>Continuing Disclosure Agreement</u>. The Developer agrees to provide the information required pursuant to the Continuing Disclosure Agreement executed by the Developer, the Administrator, and MuniCap, Inc. as Dissemination Agent, dated as October 1, 2021 in connection with the Contract Revenue Bonds.

- (k) <u>Tax Certificate</u>. The MMD will deliver a certificate relating to the Contract Revenue Bonds (such certificate, as it may be amended and supplemented from time to time, being referred to herein as the "Tax Certificate") containing covenants and agreements designed to satisfy the requirements of 26 U.S. Code Sections 103 and 141 through 150, inclusive, and the federal income tax regulations issued thereunder relating to the use of the proceeds of the Contract Revenue Bonds or of any monies, securities or other obligations on deposit to the credit of any of the funds and accounts created by the Indenture or this Agreement or otherwise that may be deemed to be proceeds of the Contract Revenue Bonds within the meaning of 26 U.S. Code Section 148 (collectively, "Bond Proceeds").
- (1) The Developer covenants to provide, or cause to be provided, such facts and estimates as the MMD reasonably considers necessary to enable it to execute and deliver its Tax Certificate. The Developer further covenants that (i) such facts and estimates will be based on its reasonable expectations on the date of issuance of the Bonds and will be, to the best of the knowledge of the officers of the Developer providing such facts and estimates, true, correct and complete as of that date, and (ii) the Developer will make reasonable inquires to ensure such truth, correctness and completeness. The Developer covenants that it will not make, or (to the extent that it exercises control or direction) permit to be made, any use or investment of the Bond Proceeds (including, but not limited to, the use of the Phase #1B Improvements) that would cause any of the covenants or agreements of the MMD contained in the Tax Certificate to be violated or that would otherwise have an adverse effect on the tax-exempt status of the interest payable on the Contract Revenue Bonds for federal income tax purposes.

Section 7.02. <u>City Authority; Representations.</u> The City represents and warrants to the Developer and the District that (1) the City has the authority to enter into and perform its obligations under this Agreement; (2) the person executing this Agreement on behalf of the City has been duly authorized to do so; (3) this Agreement is binding upon the City in accordance with its terms; and (4) the execution of this Agreement and the performance by the City of its obligations under this Agreement do not constitute a breach or event of default by the City under any other agreement, instrument, or order to which the City is a party or by which the City is bound.

Section 7.03. MMD Representations. The MMD represents and warrants to the Developer and the City that (1) the MMD has the authority to enter into and perform its obligations under this Agreement; (2) the person executing this Agreement on behalf of the MMD has been duly authorized to do so; (3) this Agreement is binding upon the MMD in accordance with its terms; and (4) the execution of this Agreement and the performance by the MMD of its obligations under this Agreement do not constitute a breach or event of default by the MMD under any other agreement, instrument, or order to which the MMD is a party or by which the MMD is bound.

Section 7.04. <u>Indemnification and Hold Harmless</u>. THE DEVELOPER SHALL INDEMNIFY AND HOLD HARMLESS THE INSPECTORS;, THE CITY, ITS OFFICIALS,

EMPLOYEES, OFFICERS, REPRESENTATIVES AND AGENTS; AND THE MMD, ITS OFFICIALS, OFFICERS, REPRESENTATIVES AND AGENTS (EACH AN "INDEMNIFIED PARTY"), FROM AND AGAINST ALL ACTIONS, DAMAGES, CLAIMS, LOSSES OR EXPENSE OF EVERY TYPE AND DESCRIPTION TO WHICH THEY MAY BE SUBJECTED OR PUT: (I) BY REASON OF, OR RESULTING FROM THE BREACH OF ANY PROVISION OF THIS AGREEMENT BY THE DEVELOPER; (II) THE NEGLIGENT DESIGN, ENGINEERING, AND/OR CONSTRUCTION BY THE DEVELOPER OR ANY ARCHITECT, ENGINEER OR CONTRACTOR HIRED BY THE DEVELOPER OF ANY OF THE PHASE #1B IMPROVEMENTS ACQUIRED FROM THE DEVELOPER HEREUNDER; (III) THE DEVELOPER'S NONPAYMENT UNDER CONTRACTS BETWEEN THE DEVELOPER **AND** ENGINEERS, ADVISORS, ITS CONSULTANTS, CONTRACTORS. SUBCONTRACTORS AND SUPPLIERS IN THE PROVISION OF THE PHASE #1B IMPROVEMENTS; (IV) ANY CLAIMS OF PERSONS EMPLOYED BY THE DEVELOPER OR ITS AGENTS TO CONSTRUCT THE PHASE #1B IMPROVEMENTS; OR (V) ANY CLAIMS AND SUITS OF THIRD PARTIES, INCLUDING BUT NOT LIMITED TO DEVELOPER'S RESPECTIVE PARTNERS, OFFICERS, DIRECTORS, EMPLOYEES, REPRESENTATIVES, AGENTS, SUCCESSORS, ASSIGNEES, VENDORS, GRANTEES AND/OR TRUSTEES, REGARDING OR RELATED TO THE PHASE #1B IMPROVEMENTS OR ANY AGREEMENT OR RESPONSIBILITY REGARDING THE PHASE #1B IMPROVEMENTS, INCLUDING CLAIMS AND CAUSES OF ACTION WHICH MAY ARISE OUT OF THE SOLE OR PARTIAL NEGLIGENCE OF AN INDEMNIFIED PARTY (THE "CLAIMS"). NOTWITHSTANDING THE FOREGOING, NO INDEMNIFICATION IS GIVEN HEREUNDER FOR ANY ACTION, DAMAGE, CLAIM, LOSS OR EXPENSE DETERMINED BY A COURT OF COMPETENT JURISDICTION TO BE DIRECTLY ATTRIBUTABLE TO THE WILLFUL MISCONDUCT OF ANY INDEMNIFIED PARTY, DEVELOPER IS EXPRESSLY REQUIRED TO DEFEND CITY AND MMD AGAINST ALL SUCH CLAIMS, AND CITY AND MMD ARE REQUIRED TO REASONABLY COOPERATE AND ASSIST DEVELOPER IN PROVIDING SUCH DEFENSE.

IN ITS REASONABLE DISCRETION, EACH OF THE CITY AND MMD SHALL HAVE THE RIGHT TO APPROVE OR SELECT DEFENSE COUNSEL TO BE RETAINED BY DEVELOPER IN FULFILLING ITS OBLIGATIONS HEREUNDER TO DEFEND AND INDEMNIFY THE INDEMNIFIED PARTIES, UNLESS SUCH RIGHT IS EXPRESSLY WAIVED BY CITY OR MMD IN WRITING. THE INDEMNIFIED PARTIES RESERVE THE RIGHT TO PROVIDE A PORTION OR ALL OF THEIR/ITS OWN DEFENSE, AT THEIR/ITS SOLE COST; HOWEVER, INDEMNIFIED PARTIES ARE UNDER NO OBLIGATION TO DO SO. ANY SUCH ACTION BY AN INDEMNIFIED PARTY IS NOT TO BE CONSTRUED AS A WAIVER OF DEVELOPER'S OBLIGATION TO DEFEND INDEMNIFIED PARTIES OR AS A WAIVER OF DEVELOPER'S OBLIGATION TO INDEMNIFY INDEMNIFIED PARTIES, PURSUANT TO THIS AGREEMENT. DEVELOPER SHALL RETAIN CITY-APPROVED OR MMD-APPROVED DEFENSE COUNSEL WITHIN SEVEN (7) BUSINESS

DAYS OF WRITTEN NOTICE FROM AN INDEMNIFIED PARTY THAT IT IS INVOKING ITS RIGHT TO INDEMNIFICATION UNDER THIS AGREEMENT. IF DEVELOPER FAILS TO RETAIN COUNSEL WITHIN SUCH TIME PERIOD, INDEMNIFIED PARTIES SHALL HAVE THE RIGHT TO RETAIN DEFENSE COUNSEL ON ITS OWN BEHALF, AND DEVELOPER SHALL BE JOINTLY AND SEVERALLY LIABLE FOR ALL REASONABLE COSTS INCURRED BY INDEMNIFIED PARTIES.

THIS SECTION 7.04 SHALL SURVIVE THE TERMINATION OF THIS AGREEMENT.

THE PARTIES AGREE AND STIPULATE THAT THIS INDEMNIFICATION COMPLIES WITH THE CONSPICUOUSNESS REQUIREMENT AND THE EXPRESS NEGLIGENCE TEST, AND IS VALID AND ENFORCEABLE AGAINST THE DEVELOPER.

Section 7.05. <u>Use of Monies by MMD</u>. The MMD agrees not to take any action or direct the Trustee to take any action to expend, disburse or encumber the money held in the Project Fund and any money to be transferred thereto for any purpose other than the purposes permitted by the Indenture. Prior to the acceptance of all the Phases #1B Improvements, the MMD agrees not to modify or supplement the Indenture without the approval of the Developer if as a result or as a consequence of such modification or supplement: (a) the amount of money that would otherwise have been available under the Indenture for disbursement for the Costs of the Phase #1B Improvements is reduced, delayed or deferred, (b) the obligations or liabilities of the Developer are or may be substantially increased or otherwise adversely affected in any manner, or (c) the rights of the Developer are or may be modified, limited, restricted or otherwise substantially adversely affected in any manner.

Section 7.06. <u>No Reduction of Assessments</u>. The City and the Developer agree not to take any action or actions to reduce the total amount of such Assessments to be levied as of the effective date of this Agreement.

ARTICLE VIII TERMINATION

Section 8.01. <u>Mutual Consent</u>. This Agreement may be terminated by the mutual, written consent of the City, the MMD, and the Developer, in which event the MMD and the City may either execute contracts for or perform any remaining work related to the Phase #1B Improvements not accepted by the MMD or the City or other appropriate entity and use all or any portion of funds on deposit in the Project Fund or other amounts transferred to the Project Fund under the terms of the Indenture to pay for same, and the Developer shall have no claim or right to any further payments for the Cost(s) of a Phase #1B Improvement hereunder, except as otherwise may be provided in such written consent.

Section 8.02. City's Election for Cause.

- (a) The City, upon notice to Developer and the MMD and the passage of the cure period identified in subsection (b) below, may terminate this Agreement, without the consent of the Developer and the MMD if the Developer or the MMD shall breach any material covenant or default in the performance of any material obligation hereunder.
- If any such event described in Section 8.02(a) occurs, the City shall give written (b) notice of its knowledge of such event to the Developer and the MMD, and the Developer agrees to promptly meet and confer with the City Inspector and other appropriate City staff and consultants as to options available to assure timely completion, subject to the terms of this Agreement, of the Phase #1B Improvements. Such options may include, but not be limited to, the termination of this Agreement by the City. If the City elects to terminate this Agreement, the City shall first notify the Developer (and any mortgagee or trust deed beneficiary specified in writing by the Developer to the City to receive such notice) and the MMD of the grounds for such termination and allow the Developer and the MMD a minimum of 45 days to eliminate or to mitigate to the satisfaction of the City the grounds for such termination. Such period may be extended, at the sole discretion of the City, if the Developer and the MMD, to the reasonable satisfaction of the City, is proceeding with diligence to eliminate or mitigate such grounds for termination. If at the end of such period (and any extension thereof), as determined reasonably by the City, the Developer and the MMD have not eliminated or completely mitigated such grounds to the satisfaction of the City, the City may then terminate this Agreement. In the event of the termination of this Agreement, the Developer is entitled to payment for work accepted by the City related to a Phase #1B Improvement only as provided for under the terms of an indenture and this Agreement prior to the termination date of this Agreement. Notwithstanding the foregoing, so long as the Developer has breached any material covenant or defaulted in the performance of any material obligation hereunder, notice of which has been given by the City to the Developer and the MMD, and such event has not been cured or otherwise eliminated by the Developer, the City may in its discretion cause the trustee to cease making payments for the Actual Costs of Phase #1B Improvements, provided that the Developer shall receive payment of the Actual Costs of any Phase #1B Improvements that were accepted by the City at the time of the occurrence of such breach or default by the Developer upon submission of the documents and compliance with the other applicable requirements of this Agreement, the Indenture, and the Development Agreement.
- (c) If this Agreement is terminated by the MMD and the City for cause, the MMD and the City may either execute contracts for or perform any remaining work related to the Phase #1B Improvements not accepted by the MMD or the City and the MMD may use all or any portion of the funds on deposit in the Project Fund or other amounts transferred to the Project Fund and the Developer shall have no claim or right to any further payments for the Phase #1B Improvements hereunder, except as otherwise may be provided upon the mutual written consent of the City, the MMD, and the Developer or as provided for in the Phase #1B Reimbursement Agreement. The MMD and the City shall have no obligation to perform any work related to a Phase #1B

Improvement or to incur any expense or cost in excess of the remaining balance of the Project Fund.

Section 8.03. <u>Termination Upon Redemption or Defeasance of Bonds</u>. This Agreement will terminate automatically and with no further action by the MMD, the City or the Developer upon the redemption or defeasance of all outstanding Contract Revenue Bonds issued under the Indenture.

Section 8.04. <u>Construction of the Phase #1B Improvements Upon Termination of this Agreement.</u> Notwithstanding anything to the contrary contained herein, upon the termination of this Agreement pursuant to this Article VIII, the Developer shall perform its obligations with respect to the Phase #1B Improvements in accordance with this Agreement and the Development Agreement.

Section 8.05. Force Majeure. Each Party shall use good faith, due diligence and reasonable care in the performance of its respective obligations under this Agreement, and time shall be of the essence in such performance; however, in the event a Party is unable, due to Force Majeure, to perform its obligations under this Agreement, then the obligations affected by the Force Majeure shall be temporarily suspended. Within fifteen (15) business days after the occurrence of a Force Majeure, the Party claiming the right to temporarily suspend its performance, shall give notice to all the Parties, including a detailed explanation of the Force Majeure and a description of the action that will be taken to remedy the Force Majeure and resume full performance at the earliest possible time.

ARTICLE IX MISCELLANEOUS

Section 9.01. <u>Limited Liability of City and MMD</u>. The Developer agrees that any and all obligations of each of the City and the MMD arising out of or related to this Agreement are special obligations of the City and the MMD, and the MMD's obligations to make any payments hereunder are restricted entirely to the monies, in the Project Fund and, subject in all respects to Article III hereof, from no other source. Neither the MMD, the MMD Representative, nor any other MMD officer, official, or agent or City, the City Inspector, the City Representative, nor any other City employee, officer, official, or agent shall incur any liability hereunder to the Developer or any other party in their individual capacities by reason of their actions hereunder or execution hereof.

Section 9.02. <u>Audit</u>. The MMD, the MMD Representative, the City Inspector or a finance officer of the City shall have the right, during normal business hours and upon the giving of three business days' prior written notice to a Developer, to review all books and records of the Developer pertaining to Costs and expenses incurred by the Developer only with respect to any of the Phase #1B Improvements and any bids taken or received for the construction thereof or materials therefor.

Section 9.03. <u>Notices</u>. Any notice, payment or instrument required or permitted by this Agreement to be given or delivered to any party shall be deemed to have been received when personally delivered or transmitted by telecopy or facsimile transmission (which shall be immediately confirmed by telephone and shall be followed by mailing an original of the same within twenty-four (24) hours after such transmission) or seventy-two (72) hours following deposit of the same in any United States Post Office, registered or certified mail, postage prepaid, addressed as follows:

To the City: Attn: City Manager

City of Celina, Texas

142 N. Ohio

Celina, Texas 75009

With a copy to: Attn: Julie Fort

Messer, Fort & McDonald 6371 Preston Road, Suite 200

Frisco, Texas 75034

And to: Attn: Robert Dransfield

Norton Rose Fulbright US LLP 2200 Ross Avenue, Suite 3600

Dallas, Texas 75201

To the Developer: Attn: Mehrdad Moayedi

MM Celina 40, LLC;

1800 Valley View Lane, Suite 300 Farmers Branch, Texas 75234

With a copy to: Attn: J. Prabha Cinclair

Miklos Cinclair, PLLC

1800 Valley View Lane, Suite 360 Farmers Branch, Texas 75234

To the MMD: Attn: Ross Martin

Winstead PC

2728 N. Harwood Street, Suite 500

Dallas, Texas 75201

Email: rmartin@winstead.com

Any party may change its address or addresses for delivery of notice by delivering written notice of such change of address to the other party.

The City shall advise the Developer and the MMD of the name and address of any person who is to receive any notice or other communication pursuant to this Agreement.

Section 9.04. <u>Severability</u>. If any part of this Agreement is held to be illegal or unenforceable by a court of competent jurisdiction, the remainder of this Agreement shall be given effect to the fullest extent possible.

Section 9.05. Successors and Assigns. This Agreement shall be binding upon and inure to the benefit of the successors and assigns of the parties hereto. Any receivables due under this Agreement may be assigned by the Developer without the consent of, but upon written notice to the City and the MMD pursuant to Section 9.03 of this Agreement. The obligations, requirements, or covenants of this Agreement shall be able to be assigned to an affiliate or related entity of the Developer, or any lien holder on the Property, without prior written consent of the City or the MMD. The obligations, requirements, or covenants of this Agreement shall not be assigned by the Developer to a non-affiliate or non-related entity of the Developer without prior written consent of the City Manager and the MMD, except pursuant to a collateral assignment to any person or entity providing financing to the Developer for the Developer for a Phase #1B Improvement, provided such person or entity expressly agrees to assume all obligations of the Developer hereunder if there is a default under such financing and such Person elects to complete the Phase #1B Improvement. In connection with any consent of the City or the MMD, the City and the MMD may condition their respective consent upon the acceptability of the financial condition of the proposed assignee, upon the assignee's express assumption of all obligations of the Developer hereunder and/or upon any other reasonable factor which the City or the MMD deems relevant in the circumstances. In any event, any such assignment shall be in writing, shall clearly identify the scope of the rights and/or obligations assigned.

Section 9.06. Other Agreements. The obligations of the Developer hereunder shall be those of a Party hereto and not as an owner of property in the District. Nothing herein shall be construed as affecting the MMD's, the City's or the Developer's rights or duties to perform their respective obligations under other agreements, use regulations, ordinances or subdivision requirements relating to the development of the lands in the District, including the applicable Construction Contracts and the Development Agreement. To the extent there is a conflict between this Agreement and the Development Agreement Agreement shall control. To the extent there is a conflict between this Agreement, the Phase #1B Reimbursement Agreement shall control. To the extent there is a conflict between this Agreement, and the Indenture, the Indenture shall control.

Section 9.07. <u>Waiver</u>. Failure by a Party to insist upon the strict performance of any of the provisions of this Agreement by any other Party, or the failure by a Party to exercise its rights upon the default of any other Party, shall not constitute a waiver of such Party's right to insist and demand strict compliance by such other Party with the terms of this Agreement thereafter.

Section 9.08. <u>Merger</u>. No other agreement, statement or promise made by any Party or any employee, officer or agent of any Party with respect to any matters covered hereby that is not in writing and signed by all the Parties to this Agreement shall be binding.

Section 9.09. <u>Parties in Interest</u>. Nothing in this Agreement, expressed or implied, is intended to or shall be construed to confer upon or to give to any person or entity other than the Parties hereto any rights, remedies or claims under or by reason of this Agreement or any covenants, conditions or stipulations hereof, and all covenants, conditions, promises and

agreements in this Agreement contained by or on behalf of the Parties shall be for the sole and exclusive benefit of the Parties.

- Section 9.10. <u>Amendment</u>. This Agreement may be amended upon Agreement of the Parties, from time to time in a manner consistent with the PID Act and the MMD Act, in writing hereto and executed in counterparts, each of which shall be deemed an original.
- Section 9.11. <u>Counterparts</u>. This Agreement may be executed in counterparts, each of which shall be deemed an original.
- Section 9.12. <u>Effective Date</u>. This Agreement shall become effective upon its execution and delivery, by the Parties hereto. All representations and warranties set forth therein shall be deemed to have been made on the Effective Date.
- Section 9.13. <u>Term.</u> The term of this Agreement, other than the provisions contained in Section 7.02, which shall survive the termination of this Agreement, shall be thirty (30) years or the later of the date on which all amounts under the Phase #1B Reimbursement Agreement have been paid upon the redemption or defeasance of all outstanding Contract Revenue Bonds issued under the Indenture.
- Section 9.14 <u>No Waiver of Powers or Immunity</u>. Each of the City and the MMD does not waive or surrender any of its governmental powers, immunities, or rights except as necessary to allow Developer to enforce its remedies under this Agreement.
- Section 9.15. No Boycott Israel. The Developer hereby verifies that it and its parent company, wholly- or majority-owned subsidiaries, and other affiliates, if any, do not boycott Israel and, to the extent this Agreement is a contract for goods or services, will not boycott Israel during the term of this Agreement. The foregoing verification is made solely to comply with Section 2270.002, Texas Government Code, and to the extent such Section does not contravene applicable Federal law. As used in the foregoing verification, 'boycott Israel' means refusing to deal with, terminating business activities with, or otherwise taking any action that is intended to penalize, inflict economic harm on, or limit commercial relations specifically with Israel, or with a person or entity doing business in Israel or in an Israeli-controlled territory, but does not include an action made for ordinary business purposes. The Developer understands "affiliate" to mean an entity that controls, is controlled by, or is under common control with the Developer and exists to make a profit.
- Section 9.16. Not a Listed Company. The Developer hereby represents that neither it nor any of its parent company, wholly- or majority-owned subsidiaries, and other affiliates is a company identified on a list prepared and maintained by the Texas Comptroller of Public Accounts under Section 2252.153 or Section 2270.0201, Texas Government Code, and posted on any of the following pages of such officer's internet website: https://comptroller.texas.gov/purchasing/docs/sudan-list.pdf, https://comptroller.texas.gov/purchasing/docs/fto-list.pdf. The foregoing representation is made solely to comply with Section 2252.152, Texas Government Code, and to the extent such Section does not contravene applicable Federal law and excludes the Developer and each of its parent

company, wholly- or majority-owned subsidiaries, and other affiliates, if any, that the United States government has affirmatively declared to be excluded from its federal sanctions regime relating to Sudan or Iran or any federal sanctions regime relating to a foreign terrorist organization. The Developer understands "affiliate" to mean any entity that controls, is controlled by, or is under common control with the Developer and exists to make a profit.

Section 9.17 <u>Verification Regarding Energy Company Boycotts</u>. To the extent this Agreement constitutes a contract for goods or services for which a written verification statement is required under Section 2274.002 (as added by Senate Bill 13 in the 87th Texas Legislative Session), Texas Government Code, as amended, the Developer hereby verifies that it and its parent company, wholly- or majority- owned subsidiaries, and other affiliates, if any, do not boycott energy companies and, will not boycott energy companies during the term of this Agreement. The foregoing verification is made solely to comply with Section 2274.002, Texas Government Code, as amended, to the extent Section 2274.002, Texas Government Code does not contravene applicable Texas or federal law. As used in the foregoing verification, "boycott energy companies" shall have the meaning assigned to the term "boycott energy company" in Section 809.001, Texas Government Code. The Developer understands "affiliate" to mean an entity that controls, is controlled by, or is under common control with the Developer and exists to make a profit.

Section 9.18 <u>Verification Regarding Discrimination Against Firearm Entity or Trade Association</u>. To the extent this Agreement constitutes a contract for goods or services for which a written verification statement is required under Section 2274.002 (as added by Senate Bill 19 in the 87th Texas Legislative Session, "SB 19"), Texas Government Code, as amended, the Developer hereby verifies that it and its parent company, wholly- or majority- owned subsidiaries, and other affiliates, if any,

- (1) do not have a practice, policy, guidance or directive that discriminates against a firearm entity or firearm trade association; and
- (2) will not discriminate during the term of this Agreement against a firearm entity or firearm trade association.

The foregoing verification is made solely to comply with Section 2274.002, Texas Government Code, as amended, to the extent Section 2274.002, Texas Government Code does not contravene applicable Texas or federal law. As used in the foregoing verification, "discriminate against a firearm entity or firearm trade association" shall have the meaning assigned to such term in Section 2274.001(3) (as added by SB 19), Texas Government Code. The Developer understands "affiliate" to mean an entity that controls, is controlled by, or is under common control with the Developer and exists to make a profit.

[Execution pages follow]

IN WITNESS WHEREOF,	, the parties have executed this Agreement as of the Effective
Date.	
	CITY OF CELINA
	By: Name: Mindy Koehne, Mayor Pro-Tem
ATTEST:	
Vicki Tarrant, City Secretary	

APPROVED AS TO FORM

Julie Fort, Attorney for the City

[Signature Page for Phase #1B CFA]

DEVELOPER:

MM Celina 40, LLC a Texas limited liability company

By: MMM Ventures, LLC, a Texas limited liability company Its Manager

By: 2M Ventures, LLC,

a Delaware limited liability company

Its Manager

By: _____

Name: Mehrdad Moayedi

Its: Manager

[Signature Page for Phase #1B CFA]

MMD:	
	NORTH PARKWAY MUNICIPAL MANAGEMENT DISTRICT NO. 1
	By: Name: Greg Leveling Its: President
ATTEST:	
By:Robert Klarer, Secretary	

Exhibit A

Phase #1B Improvements and Budgeted Costs

Exhibit B

FORM OF CLOSING DISBURSEMENT REQUEST

The undersigned is an agent for MM Celina 40, LLC, a Texas limited liability company (the "<u>Developer</u>") and requests payment from:

Closing Costs Description	Cost	PID Allocated Cost	
administration, and operation of follows:	the Legacy Hills Public Improv	rement District (the " <u>District</u> "),	as
DOLLARS	(\$) for costs	incurred in the establishmen	nt,
Project Fund] from Wilmington	Trust, National Association,	(the " <u>Trustee</u> ") in the amount	of
[the Costs of Issuance Ac	count of the Project Fund][the l	Phase #1B Projects Account of t	he

Unless otherwise defined, any capitalized terms used herein shall have the meanings ascribed to them in the Legacy Hills Public Improvement District Phase #1B Construction, Funding, and Acquisition Agreement (the "Phase #1B CFA Agreement").

TOTAL

In connection to the above referenced payments, the Developer represents and warrants to the City and the MMD as follows:

- 1. The undersigned is a duly authorized officer of the Developer, is qualified to execute this Closing Disbursement Request on behalf of the Developer, and is knowledgeable as to the matters set forth herein.
- 2. The payment requested for the above referenced establishment, administration, and operation of the District at the time of the delivery of the Contract Revenue Bonds has not been the subject of any prior payment request submitted to the City.
- 3. The amount listed for the below itemized costs is a true and accurate representation of the Actual Costs incurred by Developer with the establishment of the District at the time of the delivery of the Contract Revenue Bonds, and such costs are in compliance with and within the costs as set forth in the Service and Assessment Plan.
- 4. The Developer is in compliance with the terms and provisions of the Phase #1B CFA Agreement, the Indenture, and the Service and Assessment Plan.
- 5. All conditions set forth in the Indenture for the payment hereby requested have been satisfied.

6. The Developer agrees to cooperate with the City and the MMD in conducting their review of the requested payment, and agrees to provide additional information and documentation as is reasonably necessary for the City and the MMD to complete said review.

Payments requested hereunder shall be made as directed below:

- a. X amount to Person or Account Y for Z goods or services.
- b. Payment Instructions

I hereby declare that the above representations and warranties are true and correct.

DEVELOPER:

MM Celina 40, LLC a Texas limited liability company

By: MMM Ventures, LLC, a Texas limited liability company Its Manager

> By: 2M Ventures, LLC, a Delaware limited liability company

Its Manager

By:
Name: Mehrdad Moayedi

Its: Manager

APPROVAL OF REQUEST BY CITY

The City is in receipt of the attached Closing Disbursement Request, acknowledges the Closing Disbursement Request, and finds the Closing Disbursement Request to be in order. After reviewing the Closing Disbursement Request, the City approves the Closing Disbursement Request.

Name: _ Title: _	
Title: _	
Date: _	
The MMD is in receipt of the attached Closing Disbursement Request, and finds the Closing Disburset the Closing Disbursement Request, the MMD approve	rsement Request, acknowledges the Closing ment Request to be in order. After reviewing es the Closing Disbursement Request.
	GEMENT DISTRICT NO. 1
Ву: _	
Name: _	
Title: _	
Date:	

Exhibit C

FORM OF CERTIFICATION FOR PAYMENT

The undersigned is an agent for MM Celina	a 40, LLC, a Texas limited liability company (
the "Developer") and requests payment from the [F	Phase #1B Improvements Account][Phase #1B
Developer Improvement Account] of the Projec	t Fund (as defined in the Phase #1B CFA
Agreement) from the Wilmington Trust, National	Association (the "Trustee") for the Contract
Revenue Bonds in the amount of \$	for labor, materials, fees, and/or other
general costs related to the construction of certain F	Phase #1B Improvements related to the Legacy
Hills Public Improvement District (the "Phase #11	3 Improvements"). Unless otherwise defined,
any capitalized terms used herein shall have the m	neanings ascribed to them in the Legacy Hills
Public Improvement District Phase #1B Construction	on, Funding, and Acquisition Agreement (the
"Phase #1B CFA Agreement").	

In connection to the above referenced payment, the Developer represents and warrants to the City as follows:

- 1. The undersigned is a duly authorized officer of the Developer, is qualified to execute this Certification for Payment on behalf of the Developer, and is knowledgeable as to the matters set forth herein.
- 2. The payment requested for the below referenced Phase #1B Improvements have not been the subject of any prior payment request submitted to the City or, if previously requested, no disbursement was made with respect thereto.
- 3. The amount listed for the Phase #1B Improvements below is a true and accurate representation of the costs associated with the creation, acquisition, or construction of said Phase #1B Improvement, and such costs are in compliance with the Phase #1B CFA Agreement and the Service and Assessment Plan.
- 4. The Developer is in compliance with the terms and provisions of the Phase #1B CFA Agreement, the Development Agreement and the Service and Assessment Plan.
- 5. All conditions set forth in the Phase #1B CFA Agreement, and the Development Agreement for the payment hereby requested have been satisfied.
- 6. The work with respect to the Phase #1B Improvement referenced below (or its completed segment) has been completed and the City may begin inspection of the Phase #1B Improvement.
- 7. The Developer agrees to cooperate with the City and the MMD in conducting their review of the requested payment, and agrees to provide additional information and documentation as is reasonably necessary for the City and the MMD to complete said review.

8. As required by Texas Local Government Code, Section 252.051, as amended, the Developer has provided the City with an independent appraisal of any Phase #1B Improvement consisting of any real property, or any interest in real property including easements and rights-of-way and open space if any, to be acquired by the City.

Payments requested should include the following:

Payee / Description	Total Cost of Phase	Budgeted Cost of	Amount to be paid	Amount to be
of Phase #1B	#1B Improvement	Phase #1B	from the Phase #1B	paid from the
Improvement		Improvement	Improvements	Phase #1B
			Account	Developer
				Improvement
				Account

Attached hereto, are receipts, purchase orders, change orders, and similar instruments which support and validate the above requested payments.

Pursuant to the Phase #1B CFA Agreement, after receiving this Certification for Payment, the City is authorized to inspect the Phase #1B Improvement (or completed segment or phase) and confirm that said work has been completed in accordance with all applicable governmental laws, rules, and Plans. Afterwards, the City must then accept or deny this Certification for Payment.

Payments requested hereunder shall be made as directed below:

c.	X amount to Person or Account Y for Z goods or services.
đ.	Etc.

I hereby declare that the above representations and warranties are true and correct.

By:			
Name:			
Title:			
Date: -			

APPROVAL OF REQUEST BY CITY

The City is in receipt of the attached Certification for Payment, acknowledges the Certification for Payment, and finds the Certification for Payment to be in order. After reviewing the Certification for Payment, the City approves the Certification for Payment.

	CITY OF CELINA, TEXAS
	By:
	Name:
	Title:
	Date:
APPROVAL	OF REQUEST BY MMD
<u>*</u>	rtification for Payment, acknowledges the Certification n for Payment to be in order. After reviewing the oves the Certification for Payment.
	NORTH PARKWAY MUNICIPAL MANAGEMENT DISTRICT NO. 1
	By:
	Name:
	Title:
Date:	

APPENDIX J MARKET STUDY



% Zonda



Dynavest – Celina, TX MM Dynavest 3,200 LLC July 2021

% Zonda

Project Overview	4
Key Findings	8
For Sale Product, Pricing, & Absorption	14
For Sale Competitive Supply Analysis	21
New Home Demand Model	28
Apartment Recommendations & Conclusions	31
Apartment Market Analysis	37
Retail Demand Analysis	73
Office Demand Analysis	93
Location Analysis	112
Economic & Demographic Overview	119
Housing Market Analysis	127
Retail Market Trends	140
Office Market Trends	150
Appendix	162

Background/Objectives, Key Contacts & Limiting Conditions

BACKGROUND & OBJECTIVES

MM Celina Dynavest 3,200 LLC ("Client") is assessing the development opportunity associated with the 3,235-acre Dynavest tract in Celina, Texas. At build-out, the community could approximately 6,955 single-family homes, 4,074 apartments, and 1.355 million square feet of commercial space (retail and office). Client's goal is to understand the market-based opportunity for this site considering current and expected economic, housing, and commercial market conditions.

Note: This report was completed during the ongoing global health crisis created by the COVID-19 (coronavirus) outbreak, the duration and consequences of which are still largely unknown. Our research and conclusions are based upon the best information available to us at the time of publication.

LIMITING CONDITIONS

Client is responsible for representations about the development plans, marketing expectations and for disclosure of any significant information that might affect the ultimate realization of the projected results. There will usually be differences between projected and actual results because events and circumstances frequently do not occur as expected, and the difference may be material. We have no responsibility to update our report for events and circumstances occurring after the date of our report. Payment of any and all of our fees and expenses is not in any way contingent upon any factor other than our providing services related to this report.

KEY CONTACTS

The following key team members participated on this analysis:

Tim Sullivan, Senior Managing Principal, oversees our Advisory practice. With over 38 years of experience, Mr. Sullivan is an expert in residential and mixed-use feasibility studies, strategic planning and product development, and regularly conducts market analyses around the United States and internationally.

Kimberly Byrum, Managing Principal. Ms. Byrum is an expert in multifamily feasibility studies, econometric forecasting, and product development and has completed numerous studies in her 30 years of experience in the Real Estate Industry. She has worked extensively on all multifamily product types throughout the United States.

Bryan Glasshagel, Senior Vice President. Mr. Glasshagel has over 21 years of experience in the real estate and banking industries. He regularly directs the analysis of residential and mixed-use communities in Houston and around Texas.

John Christian, Vice President. Mr. Christian brings valuable expertise with 24 years of market research experience in economic development, real estate and transportation. He brings multifamily expertise conducting due diligence that includes unit mix analysis, pricing and forecasting with in-depth experience in student housing throughout the United States.

Shaun McCutcheon, Vice President. Mr. McCutcheon has 17 years of experience in the real estate industry and specializes in market analysis for our master planned consulting assignments. Mr. McCutcheon has worked all over the United States on residential assignments and leads our commercial studies.

Additional support was provided as needed.

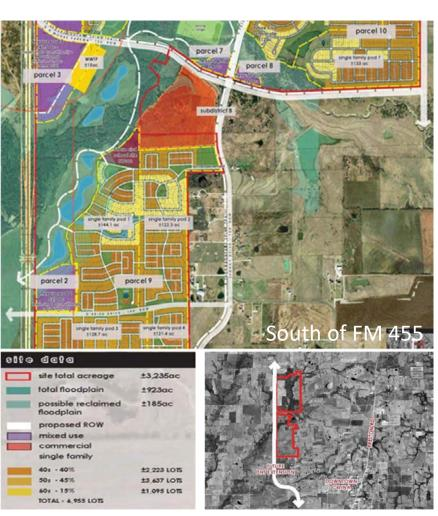
Project Overview

Overall Site Plan

Project Overview







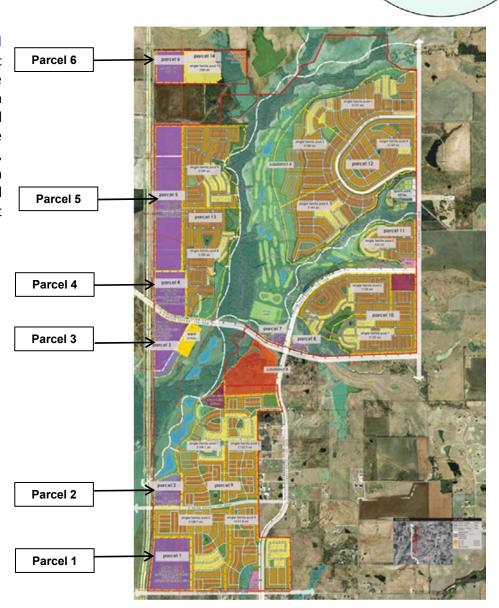
⁵ Source: MM Celina Dynavest 3,200 LLC

Commercial Site Plan

Project Overview

The Subject Property comprises a series of commercial parcels on the western portion of the Dynavest tract that will include retail, office, and other potential uses. These commercial parcels are shown in purple on the site plan and total 276 acres. These parcels represent a logical location for commercial development since they are situated along the future expansion of Dallas North Tollway, offering a high traffic and highly visible regional location in the future. The commercial parcels will also be supported by the significant for sale and apartment development planned for the Subject Property.

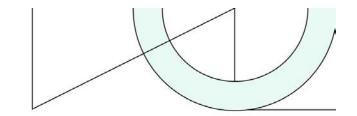
	Flex Use	Commercial	Multifamily
Parcel	Acres	Acres	Acres
1		20	
2	27		
3		21.5	20
4		20	20
5	122		
6	26		
TOTAL	175	61.5	40



⁶ Source: Dynavest, KFM Engineering

Site Photos

Project Overview



The Dynavest tract offers an attractive rolling topography and desirable natural setting. With significant frontage along the future extension of the Dallas North Tollway (frontage roads in place by August 2022), the Dynavest tract will offer excellent access and visibility. The site offers a rolling topography and natural setting that is preserved down the spine of the property (between development sections to the east and west). No negative site conditions were noted during our fieldwork.










⁷ Source: Zonda

Key Findings



Summary of Key Conclusions (For Sale Housing) Key Findings

The following bullet points summarize the key findings from our research:

- Our analysis indicates a strong opportunity exists for the development of the Subject Property. This is based on several factors:
 - ✓ Strong demand for new homes in the CMA with nearly 4,000 annual starts (up 31% YOY) and 3,200 annual closings (up 29% YOY).
 - ✓ Established strong demand at large-scale MPCs in the CMA (Sutton Fields and Light Farms).
 - ✓ Unique ability to introduce 40' wide lot product that can mitigate the impact of rising home prices in the CMA and DFW.
 - ✓ Recommended price points that target the core of the new home market in the CMA (\$300,000 to \$500,000 53% of starts).
 - ✓ Ability to fill the expected demand void as communities in the CMA build-out (Sutton Field, Light Farms, etc.).
 - ✓ Vacant developed lot supply levels in the CMA (13.5 months) are significantly constrained (equilibrium is 20 to 24 months).
 - ✓ High-volume builder partners should result in top of market absorption for the Subject Property.
- The Subject Property could face some potential headwinds as well. Challenges that will need to be mitigated include:
 - ✓ Local services near the Subject Property remain limited. While this will evolve over time, residents in the area currently must drive 13 miles to larger format shopping options. Mitigating factor is a Brookshire's grocery store is less than five miles away.
 - ✓ While current supply levels in the CMA are constrained, an additional 44,400 future platted lots exist in the CMA (Celina and Prosper ISDs). While these lots are not under active development, supply conditions will need to be monitored.
 - ✓ Internal competition for sales will be strong at the Subject Property with between four and seven builders concurrently selling homes on each lot size. Adequate product and price segmentation will be needed to minimize internal cannibalization of sales.
- Based on the proposed lot sizes, our concluded base prices for the Subject Property range from \$310,990 to \$485,490 (July 2021 dollars). In addition to base prices, we estimated that buyers will spend 3.0% of base prices on options and upgrades and 1.0% of base prices on lot premiums to arrive at an average sale price of \$398,629 (\$164/SF). This creates an attractive market position when compared to large-scale communities such as Sutton Fields (\$307,999 to \$515,950), Light Farms (\$390,000 to \$717,000), Green Meadows (\$380,900 to \$649,990), and Cambridge Crossing (\$490,990 to \$654,990).
- Based upon the proposed lot sizes and our recommended price points, we estimate that the Subject Property could achieve a peak annual absorption pace of 654 homes sold per year. Our hypothetical build-out of the community occurs over the course of roughly 13 years with a strong mix of product offered throughout much of the lifecycle of the community. At 654 sales per year, the Subject Property would rank as the most active new home community in the Metroplex. As a comparison, the five most active new home communities in the Metroplex started between 507 and 605 homes between 3Q20 and 2Q21. While aggressive, we believe the combination of attractive pricing, high-volume builder partners, established demand in the CMA, and market-wide supply constraints will allow the Subject Property to achieve these absorption levels.

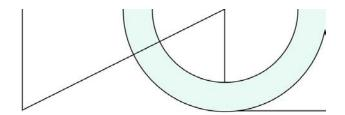
Summary of Key Conclusions (Apartments)

Key Findings

The following are the key findings from our research.



- ✓ Positive unit absorption resulting in high occupancies and positive rent growth;
- ✓ Minimal current apartment stock in the CMA portion of the Frisco submarket;
- ✓ Demand has typically been strongest for one-bedroom units; and
- ✓ Continued job growth and development commencing along the Dallas North Tollway and in the Celina area.
- Based on market conditions, two phases of development are recommended. The following are the recommended phasing:
 - ✓ Phase I should be delivered in first quarter of 2024 at the earliest and the second phase two years later (any additional phases should be developed afterwards depending on the performance of the first two phases and future pipeline supply).
 - ✓ Building design is recommended as garden-style design with surface parking as well as carports and detached garages.
 - ✓ Phase I: 300 units with sizes ranging from 650 to 1,550 square feet and rent from \$1,412 to \$2,496 per month (\$1.86 per square foot on average).
 - ✓ Phase II: 300 units with sizes ranging from 625 to 1,575 square feet and rent from \$1,395 to \$2,520 per month (\$1.91 per square foot on average). Phase II has smaller units and three-bedroom townhomes.
 - ✓ Estimated average absorption is 30 units per month.
 - ✓ Future phases should come online based on the absorption, stabilization, and performance of the first two phases and market demand.



Summary of Key Conclusions (Retail) Key Findings

The chart below considers the supportable square footage by retail type and translates that into a realistic buildout for the Celina Dynavest Commercial Core currently and using household growth and income projections through 2036. The recommended retail program equates to a demand for marginal retail demand currently but an additional 145,500 square feet by the end of 2026, an additional +/-259,000 square feet by the end of 2031, and an additional 268,500 square feet by the end of 2036 (total of 673,000 square feet of supportable retail space).

Potential annual lease rates for in-line retail space at Celina Dynavest Commercial Core are estimated to be approximately \$25.00 to \$30.00 per square foot per year on a NNN basis. Anchor tenant lease rates are typically negotiable and dependent on store size, lease duration, and tenant improvement allowances among other variables.

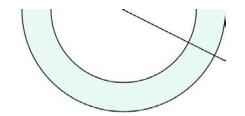
At a building coverage ratio of 30%, a retail development comprising 673,000 square feet would require approximately 51.5 acres of land.

Hypothetical Retail Buildout at Dynavest Celina Commercial Site (Square Feet)					
	2021	2026	2031	2036	TOTAL
Dept. Stores Excluding Leased Depts.	0	30,000	30,000	25,000	85,000
Bldg Material & Supplies Dealers	0	0	0	72,000	72,000
Grocery Stores	0	55,000	0	55,000	110,000
Restaurants/Other Eating Places	0	25,000	25,000	25,000	75,000
Sporting Goods/Hobby/Musical Instr	0	0	27,000	12,000	39,000
Health & Personal Care Stores	0	9,000	12,000	9,000	30,000
Other General Merchandise Stores	0	10,000	15,000	11,000	36,000
Furniture Stores	0	0	15,000	7,500	22,500
Clothing Stores	0	0	15,000	6,000	21,000
Home Furnishings Stores	0	0	10,000	6,000	16,000
Auto Parts, Accessories & Tire	0	7,000	7,000	7,000	21,000
Other Miscellaneous Store Retailers	0	5,000	5,000	5,000	15,000
Electronics & Appliance Stores	0	2,500	3,000	3,000	8,500
Office Supplies, Stationery & Gifts	0	0	0	10,000	10,000
Used Merchandise Stores	0	0	0	0	0
Jewelry, Luggage & Leather Goods	0	0	3,000	3,000	6,000
Beer, Wine & Liquor Stores	0	2,000	2,000	2,000	6,000
Book, Periodical & Music	0	0	3,000	1,500	4,500
Shoe Stores	0	0	3,000	1,500	4,500
Specialty Food Stores	0	0	2,000	2,000	4,000
Direct Selling Establishments	0	0	0	0	0
Drinking Places - Alcoholic Beverages	0	0	2,000	2,000	4,000
Florists	0	0	0	2,000	2,000
Special Food Services	0	0	0	1,000	1,000
Lawn & Garden Equip & Supply	0	0	0	0	0
Non-Traditional Retail (Fitness Centers)	0	0	20,000	0	20,000
Non-Traditional Retail (Movie Theater/ Ent.)	0	0	60,000	0	60,000
TOTAL	0	145,500	259,000	268,500	673,000

Source: Zonda, ESRI, ULI

Summary of Key Conclusions (Office)

Key Findings



Our demand model supports absorption of approximately 41,500 square feet of office space at the Subject Project annually over the next 15 years, for a total of 665,000 square feet of leasable office space. Our office demand analysis is based on job growth projections by industry for the Dallas-Ft Worth MSA's office market which are then refined by applying low and high capture rate estimates for the local submarket and ultimately for the Subject Property. The tables below represent realistic demand (average of low and high capture percentages) for office space annually over the next 15 years. We project that demand for office space increases over time, as the area grows and evolves into an increasingly viable location for future office development.

Potential annual lease rates for office space at Celina Dynavest Commercial Core are estimated to be approximately \$26.00 to \$30.00 per square foot per year. For perspective, lease rates for newly completed office space range from \$24.50 per square foot per year in Prosper to \$27.00 per square foot per year in Celina to \$39.00 per square foot per year in Frisco.

At a building coverage ratio of 40%, an office development comprising 665,000 square feet would require approximately 38.2 acres of land.

(Wor	ZONDA Buildout for CELINA DYNAVEST (Woods & Poole Projections) - Office Size and Demand (SF) Capture Rates										
Year	Estimated Annual Capture: Estimated Annual Capture: CEI Year PLANO/ ALLEN SUBMARKET (%) DYNAVEST (SUBJECT) (%)										
	Low	High	Low	High							
2021	20.0%	30.0%	0.0%	0.0%							
2022	20.0%	30.0%	0.0%	0.0%							
2023	10.0%	15.0%	1.0%	2.0%							
2024	10.0%	15.0%	1.0%	2.0%							
2025	10.0%	15.0%	1.0%	2.0%							
2026	7.5%	12.5%	2.5%	5.0%							
2027	7.5%	12.5%	2.5%	5.0%							
2028	7.5%	12.5%	2.5%	5.0%							
2029	7.5%	12.5%	2.5%	5.0%							
2030	5.0%	6.0%	5.0%	10.0%							
2031	5.0%	6.0%	5.0%	10.0%							
2032	5.0%	6.0%	5.0%	10.0%							
2033	5.0%	6.0%	5.0%	10.0%							
2034	5.0%	6.0%	5.0%	10.0%							
2035	5.0%	6.0%	5.0%	10.0%							
2036	5.0%	6.0%	5.0%	10.0%							

Assumptions/ Rationale:

The Plano' Allen market comprises 5.2% of the total office inventory in the Dallas-Ft Worth MSAs, and current indicators are stronger than the overall capture in terms of office development: annual deliveries over the past five years represent 18.5% of the MSA, and absorption equates to 53% of overall absorption. Over the past two years, deliveries have comprised 11.4% of the MSA and absorption has represented 0.5% of the MSA. Currently the amount of space under construction represents 46.5% of the DFW market, and the submarket is projected to represent 20% of deliveries and 33% of absorption over the next five years. Accordingly, we suggest a strong capture of 20.0% to 30.0% of the overall market over the near term, followed by more moderate capture over time.

Subject: Capture as a percentage of the Plano/ Allen market is minimal in the near term (0.0% to 2.0%), based on the limited office development activity that has occurred to date in and around Celina as well as feedback from commercial brokers that are active in the local market. Capture can in increase over time, as the local population grows and complimentary uses are introduced (retail, multifamily) in and around the masterplan.

on Dalla
on Avera
e Avera
Avera
Avg.
r term Avg.
Avg.

ZONDA Opt		INA DYNAVEST (Woods ze and Demand (SF)	& Poole Projections) -
Year	Dallas-Ft Worth MSAs Office Demand (SF)		Total Office Demand (SF) CELINA DYNAVEST
2021	28,360,913	7,090,228	0
2022	12.041.675	3.010.419	0
2023	11,697,019	1,462,127	23,394
2024	11,931,694	1,491,462	23,863
2025	11,979,844	1,497,480	23,960
2026	12,236,844	1,223,684	49,712
2027	12,377,569	1,237,757	50,284
2028	12,443,413	1,244,341	50,551
2029	12,597,481	1,259,748	51,177
2030	12,735,031	700,427	54,124
2031	12,894,894	709,219	54,803
2032	13,029,006	716,595	55,373
2033	13,163,638	724,000	55,945
2034	13,319,419	732,568	56,608
2035	13,474,844	741,116	57,268
2036	13,634,738	749,911	57,948
AVERAGE: TOTAL:	13,619,876 217,918,019	1,536,943 24,591,083	41,563 665,011

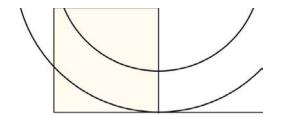
For Perspective - REIS/ CoStar Market Data

or respective rizio, ecotar marrier zata		
Plano/ Allen market share of Dallas-Ft Worth MSAs	5.2%	
Avg. Annual Deliveries in Dallas-Ft Worth MSAs (1982 - 2020)	7,125,641	
Avg. Annual Deliveries in Dallas-Ft Worth MSAs (2015 - 2020)	7,333,333	
Avg. Annual Deliveries in Dallas-Ft Worth MSAs (2019 - 2020)	6,400,000	
Avg. Annual Deliveries in Dallas-Ft Worth MSAs (2021P - 2025P)	1,784,000	
Dallas-Ft Worth MSAs Under Construction (Current)	1,684,700	
Average Absorption in Dallas-Ft Worth MSAs (2015 - 2020)	2,437,833	Plano/ Allen
Average Absorption in Dallas-Ft Worth MSAs (2019 - 2020)	657,000	% share of
Average Absorption in Dallas-Ft Worth MSAs (2021P - 2025P)	1,790,600	DFW MSAs
Avg. Annual Deliveries in Plano/ Allen (2015 - 2020)	1,356,500	18.5%
Avg. Deliveries in Plano/ Allen (2019 - 2020)	728,500	11.4%
Avg. Absorption in Plano/ Allen (2015 - 2020)	1,296,167	53.2%
Avg. Absorption in Plano/ Allen (2019 - 2020)	3,500	0.5%
Plano/ Allen Under Construction (Current)	784,000	46.5%
Avg. Deliveries in Plano/ Allen (2021P - 2025P)	371,800	20.8%
Avg. Absorption in Plano/ Allen (2021P - 2025P)	600,800	33.6%

Source: Zonda, Woods & Poole, REIS

Absorption Summary

Key Findings



Based upon our analysis, the Subject Property can likely build-out over the course of 15 years. While demand exists today for both the for sale and for rent residential components of the Subject Property, commercial components will need to come online as additional households/rooftops are added both within the Subject Property and in Celina and as infrastructure improvements are completed (i.e. extension of the Dallas North Tollway). Growth or infrastructure delays could negatively impact demand for the commercial components of the Subject Property, pushing out the potential market-entry dates or extending the absorption timelines shown in the table below (particularly as it relates to potential demand for office space). While we project the for rent residential component bringing 300 units to market in 2023 and 2025, this delivery schedule should increase as shown below as the local area continues to evolve and grow.

		Annual Absorption (Lots/Units/SF)																		
Project Name	Land Use	Total Lots/Units/SF	2020	2021	2022	2023	2024	2025	2026	2027	2028	2029	2030	2031	2032	2033	2034	2035	2036	2037
Dynavest Dynavest Dynavest Dynavest	For Sale Residential For Rent Residential Retail Office	6,955 4,074 673,000 665,011				174 36,375 23,394	545 300 36,375 23,863	610 36,375 23,960	654 300 36,375 49,712	654 450 51,800 50,284	654 51,800 50,551	654 500 51,800 51,177	567 350 51,800 54,124	486 51,800 54,803	486 425 53,700 55,373	486 400 53,700 55,945	486 53,700 56,608	498 475 53,700 57,268	450 53,700 57,948	424
Totals by Land Use:	Land Use For Sale Residential % of Total (Cumulative)	Total Lots/Units/SF 6,955	2020 0 0%	2021 0 0%	2022 0 0%	2023 174 3%	2024 545 10%	2025 610 19%	2026 654 29%	2027 654 38%	2028 654 47%	2029 654 57%	2030 567 65%	2031 486 72%	2032 486 79%	2033 486 86%	2034 486 93%	2035 498 100%	2036 0 100%	2037 0 100%
	For Rent Residential % of Total (Cumulative)	4,074	0 0%	0 0%	0 0%	0 0%	300 7%	0 7%	300 15%	450 26%	0 26%	500 38%	350 47%	0 47%	425 57%	400 67%	0 67%	475 79%	450 90%	424 100%
	Retail % of Total (Cumulative)	673,000	0 0%	0 0%	0 0%	36,375 5%	36,375 11%	36,375 16%	36,375 22%	51,800 29%	51,800 37%	51,800 45%	51,800 52%	51,800 60%	53,700 68%	53,700 76%	53,700 84%	53,700 92%	53,700 100%	0 100%
	Office % of Total (Cumulative)	665,011	0 0%	0 0%	0 0%	23,394 4%	23,863 7%	23,960 11%	49,712 18%	50,284 26%	50,551 33%	51,177 41%	54,124 49%	54,803 57%	55,373 66%	55,945 74%	56,608 83%	57,268 91%	57,948 100%	0 100%

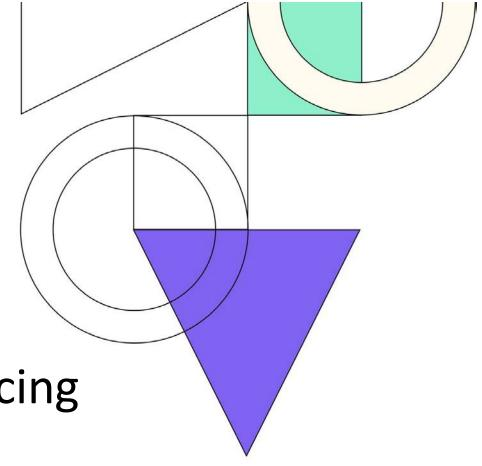
Footnotes:

Source: Zonda

¹⁾ For Sale Residential: Given our build-out methodology and calculations, some annual figures are adjusted by 0.5 to account for rounding needed to match overall unit counts.

²⁾ For Rent Residential: Units in italics are approximate delivery dates for later phases not assessed in our market studies (assumption is these phases will be brought to market once earlier phases are stabilized)

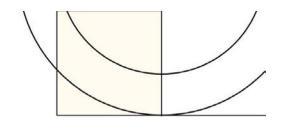
³⁾ Retail: Given that our demand model calculates demand in five year intervals, the table above spreads project level absorption across the intervening years using demand in place currently, demand in 2026, demand in 2031, and demand in 2036.



For Sale Product, Pricing & Absorption

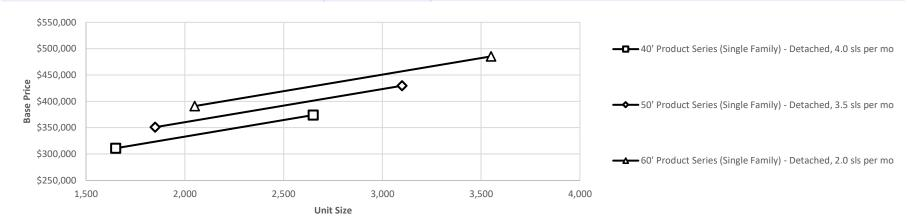
Current & Recommended Pricing

For Sale Product, Pricing, and Absorption



Based on the proposed lot sizes, our concluded base prices for the Subject Property range from \$310,990 to \$485,490 (July 2021 dollars). In addition to base prices, we estimated that buyers will spend 3.0% of base prices on options and upgrades and 1.0% of base prices on lot premiums to arrive at an average sale price of \$398,629 (\$164/SF). This creates an attractive market position when compared to large-scale communities such as Sutton Fields (\$307,999 to \$515,950), Light Farms (\$390,000 to \$717,000), Green Meadows (\$380,900 to \$649,990), and Cambridge Crossing (\$490,990 to \$654,990). Given that each product series will include between four and seven builder programs, actual base prices will likely land slightly above or below our recommendations given product offering differences amongst builder partners. While the Subject Property could support higher home prices, our recommendations took into account the expected builder partners and were designed to optimize the overall sales/absorption potential of the community.

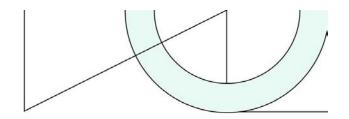
								Incentives —		 Typical Spending — 		Estimated	Existing	
				# of	Est % of	Average	Base	Price	Options/	Options /	Lot	Closing	Closing	Est.
Ref	Project/Subdivision	Туре	Configuration	Units	Total Units	Unit Size	Price	Reduction	Upgrades	Upgrades	Premiums	Price	\$/SF	Sales Rate
Α	40' Product Series	Single Family	Detached	2,223	32%	2,150	\$342,490	\$0	\$0	\$10,275	\$3,425	\$356,190	\$166	4.00
Б	FOLD It at Oi.	Oissels Familie	Detected	0.007	500 /	0.475	#000 00F	00	Φ0	044.744	00.004	# 405.000	0404	0.50
В	50' Product Series	Single Family	Detached	3,637	52%	2,475	\$390,365	\$0	\$0	\$11,711	\$3,904	\$405,980	\$164	3.50
С	60' Product Series	Single Family	Detached	1,095	16%	2.800	\$438.240	\$0	\$0	\$13,147	\$4,382	\$455,770	\$163	2.00
C	00 Floduct Selles	Single Lanliy	Detached	1,095	10 /0	2,000	ψ430,240	ΨU	ΨΟ	φ13,147	ψ 4 ,302	φ433,770	φ103	2.00
Comm	nunity Summary			6,955	100%	2,422	\$382,600	\$0	\$0	\$11,478	\$3,826	\$397,904	\$164	9.50



¹⁵ Source: Zonda

Price Appreciation

For Sale Product, Pricing, and Absorption



While our recommended prices are in July 2021 dollars, continued strong price appreciation is expected over the near-term in the Metroplex. The table below shows our current recommended prices (July 2021 dollars) being inflated by projected appreciation rates from a variety of sources (Zonda, Zillow, Moody's, etc.):

			Builder		Average	2021	2022	2023	2024	2025
Ref Project/Subdivision	Туре	Configuration	Programs	# of Units	Total Price	3.7%	4.5%	3.7%	3.5%	3.0%
1 40' Product Series	Single Family	Detached	4	2,223	\$356,190	\$369,369	\$385,990	\$400,272	\$414,281	\$426,710
2 50' Product Series	Single Family	Detached	7	3,637	\$405,980	\$421,001	\$439,946	\$456,224	\$472,192	\$486,357
3 60' Product Series	Single Family	Detached	7	1,095	\$455,770	\$472,633	\$493,902	\$512,176	\$530,102	\$546,005
Community Summary				6,955	\$397,904	\$412,627	\$431,195	\$447,149	\$462,799	\$476,683

Note: 2021 appreciation in the table above is for the remaining five months of the year.

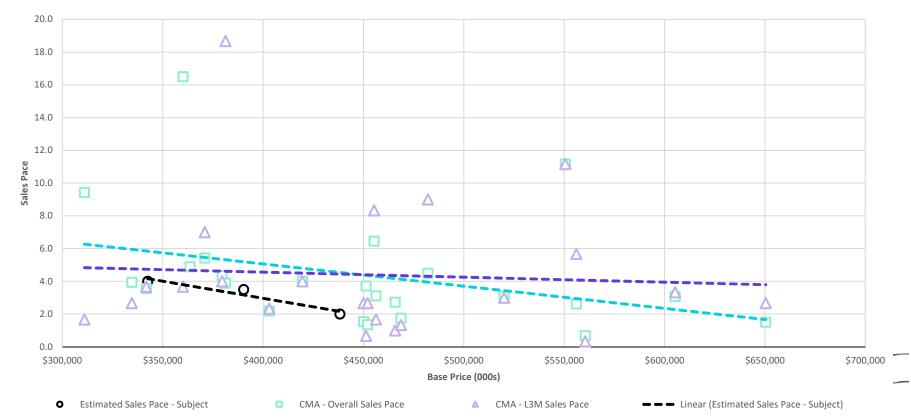
While strong demand and the high cost of building materials will likely continue to influence pricing in 2021, appreciation levels could taper off in 2022 if material pricing stabilizes, affordability levels continue to erode, or if interest rates increase. Early signs of this are emerging with price increases across the Metroplex slowing over the past couple of months (some builders have paused price increases).

¹⁶ Source: Zonda; Zillow; Moody's

Elasticity of Demand

For Sale Product, Pricing, and Absorption

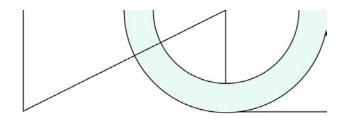
Our market research indicates that the competitive market is elastic with a direct relationship between price and absorption. The chart below reflects two markers for each of the actively selling communities surveyed for this engagement. One marker reflects the sales rate since the builder program opened and one reflects the sales rate for the builder program over the past three months. The trend lines in the competitive market provide support for our projected sales rates for the Subject Property. While our concluded absorption rates are slightly below the overall trendlines, this is reasonable given the impact of select D.R. Horton communities (above 16.0 sales per month) and the fact that the Subject Property will have between four and seven concurrently selling builder programs on each lot size (enhanced internal competition for sales).



¹⁷ Source: Zonda; Individual Communities

CMA Starts, Closings, & Inventory

For Sale Product, Pricing, and Absorption



In aggregate, start and closing activity at communities surveyed in the CMA increased significantly over the past 12 months. Driven mainly by new communities brought to market, new home starts at surveyed communities in Celina increased 59% over the past year. Sutton Fields (#8) and Light Farms (#29) were among the 30 most active communities in the Dallas-Ft. Worth MSA.

	A	nnual Star	ts	Anr	nual Closii	ngs	VDL In	ventory	1Q21 VDL	Inventory	Future Lots	Remaining
Community	2Q20	2Q21	Peak	2Q20	2Q21	Peak	2Q20	2Q21	Months	Years	2Q21	Years
Sutton Fields	336	434	434	333	279	363	352	222	6.1	0.5	771	2.3
Light Farms	224	271	384	230	283	358	338	302	13.4	1.1	352	2.4
The Columns	18	224	224	-	39	47	243	19	1.0	0.1	0	0.1
Cambridge Crossing	7	138	138	-	55	55	310	183	15.9	1.3	1,221	10.2
Bluewood	234	120	234	182	162	228	62	154	15.4	1.3	138	2.4
Glen Crossing	44	107	107	54	87	87	216	166	18.6	1.6	0	1.6
Chalk Hill	-	89	89	-	5	5	-	68	9.2	0.8	279	3.9
Buffalo Ridge	63	74	74	61	25	67	24	11	1.8	0.1	71	1.1
Green Meadows	-	13	13	-	-	-	-	383	353.5	29.5	3,993	336.6
Total	926	1,470	-	860	935	-	1,545	1,508	12.3	1.0	6,825	5.7

Most active surveyed communities in Celina have less than four years of remaining lot supply. Seven communities that started 1,319 new homes between 3Q20 and 2Q21 have less than fours year of remaining lot supply. Only larger-scale communities such as Green Meadows and Cambridge Crossing (both higher price points communities) will significantly overlap sales activity at the Subject Property. Given price points and builder mix, the Subject Property represents excellent replacement product for Sutton Fields (most active community in the CMA). Given that the CMA has 44,400 future platted lots (including the Subject Property and the communities listed above), supply conditions should be monitored on a go forward basis.

¹⁸ Source: Zonda; Individual Communities

Marketing and Absorption Assumptions

For Sale Product, Pricing, and Absorption

Our hypothetical build-out of the Subject Property has several underlying marketing assumptions. In order to achieve an optimal build-out of the Subject Property, our absorption projections were based upon the following:
□ Sales activity ramps up over the first 24 months (80% of peak in M1-12, 90% of peak in M13-24, and 100% of peak in M25+). □ Each product series / lot size will feature between four and seven concurrently selling builder programs. □ Inclusion of appropriately segmented and priced product series that limits internal cannibalization of sales. □ Access to the Subject Property via future Dallas North Tollway frontage roads. □ Inclusion of high-volume builder partners (D.R. Horton, Lennar, etc.). □ Lot development and delivery pace that keeps up with the projected build-out schedule. □ A regional marketing program with staffed models and regular business hours.
Our build-out also assumes an eventual leveling out of start and closing activity in the Dallas-Ft. Worth MSA (volume likely continuing to rise through 2021 and 2022). While our near-term projections do not call for a decline in activity, double-digit increases in annual start and closing activity will likely pull back in the coming years.
While at the top of the market, our absorption projections for the Subject Property appear achievable. Our peak projected annua absorption pace for the Subject Property is 654 home sales in year four of development activity (2026). While higher than current activity levels at other communities in the CMA and the broader market, we believe several factors support this conclusion:
□ Subject Property is effectively replacement product for Sutton Fields (Centurion American community with 434 annual starts). □ Price position that is at the lower-end of the CMA (both the 40′ and 50′ product series focus on prices below \$400,000). □ Many communities surveyed in the competitive market will build-out prior to the Subject Property being brought to market. □ Inclusion of builder partners that typically achieve top of market absorption rates (D.R. Horton and Lennar). □ Both the CMA (13.7 months) and the Metroplex (13.5 months) have VDL levels significantly below equilibrium (20 to 24 months).

At 654 sales per year, the Subject Property would rank as the most active new home community in the Metroplex. As a comparison, the ___ five most active new home communities in the Metroplex started between 507 and 605 homes between 3Q20 and 2Q21.




Estimated Annual Absorption

For Sale Product, Pricing, and Absorption

Based upon the proposed lot sizes and our recommended price points, we estimate that the Subject Property could achieve a peak annual absorption pace of 654 homes sold per year. Our hypothetical build-out of the community occurs over the course of roughly 13 years with a strong mix of product offered throughout much of the lifecycle of the community:

			Builder		Average															
Ref Project/Subdivision	Туре	Configuration	Programs	# of Units	Yr/Pace	2021	2022	2023	2024	2025	2026	2027	2028	2029	2030	2031	2032	2033	2034	2035
1 40' Product Series	Single Family	Detached	4	2,223	171			51	160	179	192	192	192	192	192	192	192	192	192	105
2 50' Product Series	Single Family	Detached	7	3,637	280			78	245	274	294	294	294	294	294	294	294	294	294	393
3 60' Product Series	Single Family	Detached	7	1,095	137			45	140	157	168	168	168	168	81					
Community Summary				6,955	588	0	0	174	545	610	654	654	654	654	567	486	486	486	486	498



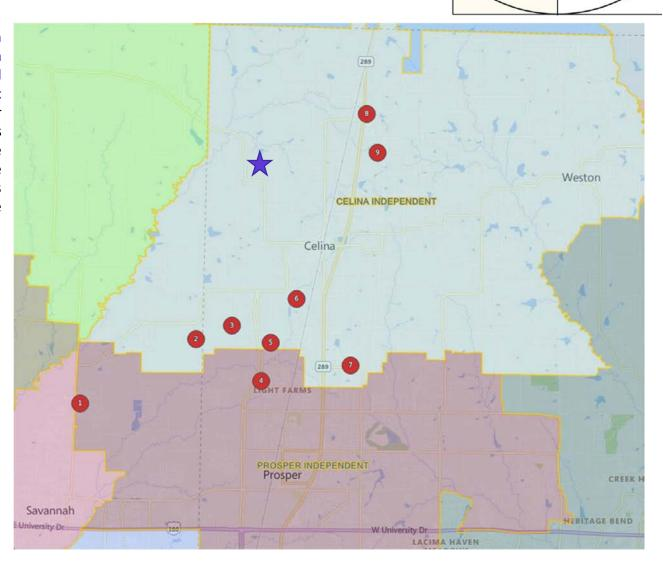
For Sale Competitive Supply Analysis

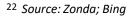
Location of Surveyed New Home Communities

For Sale Competitive Supply Analysis

We identified nine communities with 27 builder programs in Celina that can be used to understand the pricing and absorption potential of the Subject Property. These communities offer similar lot sizes and varying price points in locations that feature comparable access and school quality. The performance of these communities is likely indicative of the potential of the Subject Property.

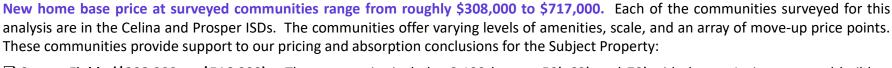
#	Community
1	Sutton Fields
2	Green Meadows
3	Cambridge Crossing
4	Light Farms
5	The Columns
6	Glen Crossing
7	Bluewood
8	Chalk Hill
9	Buffalo Ridge





Competitive Supply Summary

For Sale Competitive Supply Analysis



These communicies provide support to our pricing and absorption conclusions for the subject Property.	
□ Sutton Fields (\$308,000 to \$516,000) — The community includes 2,122 lots on 50′, 60′, and 70′ wide lots. Active surv include Stonehollow, Lennar, D.R. Horton, and First Texas. Between 3Q20 and 2Q21, Sutton Fields started 434 homes.	eyed builders
□ Cambridge Crossing (\$491,000 to \$655,000) – The community includes 1,549 lots on 50′, 60′, 70′, and 74′ wide lots. Ac builders include Highland, Perry, Coventry, and Union Main. Between 3Q20 and 2Q21, Cambridge Crossing started 138 homeons.	•
☐ Green Meadows (\$381,000 to \$650,000) — The community includes 4,389 lots on 40′, 50, 55′, 60′, 65′, and 75′ wide surveyed builders include Pacesetter, CastleRock, and Gehan. Since opening in early 2021, Green Meadows sold 69 homes	
□ Light Farms (\$390,000 to \$717,000) – The community includes 2,616 lots on 40′, 45′, 50′, 60′, 70′, and 80′ wide lots. Ac builders include Trophy, K. Hovnanian, Toll Brother, and Drees. Between 3Q20 and 2Q21, Light Farms started 271 homes.	tive surveyed
☐ Glen Crossing (\$369,000 to \$500,000) — The community includes 413 lots on 50' and 60' wide lots. Active surveyed bu History Maker and Highland. Between 3Q20 and 2Q21, Glen Crossing started 107 homes.	ilders include
□ Chalk Hill (\$342,000 to \$416,000) – The community includes 436 lots on 50' wide lots. Active surveyed builders include Be Horton. Between 3Q20 and 2Q21, Chalk Hill started 89 homes.	azer and D.R.
☐ Bluewood (\$345,000 to \$408,000) — The community includes 861 lots on 50', 60', and 70' wide lots. D.R. Horton is curre active builder. Between 3020 and 2021. Bluewood started 120 homes.	ently the only

☐ The Columns (\$324,000 to \$393,000) — The community includes 261 lots on 40′ wide lots. D.R. Horton is currently the only active builder. Between 3Q20 and 2Q21, The Columns started 224 homes.

☐ Buffalo Ridge (\$347,000 to \$416,000) – The community includes 240 lots on 50' and 60' wide lots. D.R. Horton is currently the only

active builder. Between 3Q20 and 2Q21, Buffalo Ridge started 74 homes.

²³ Source: Zonda; Individual Communities

Competitive Supply Summary For Sale Competitive Supply Analysis

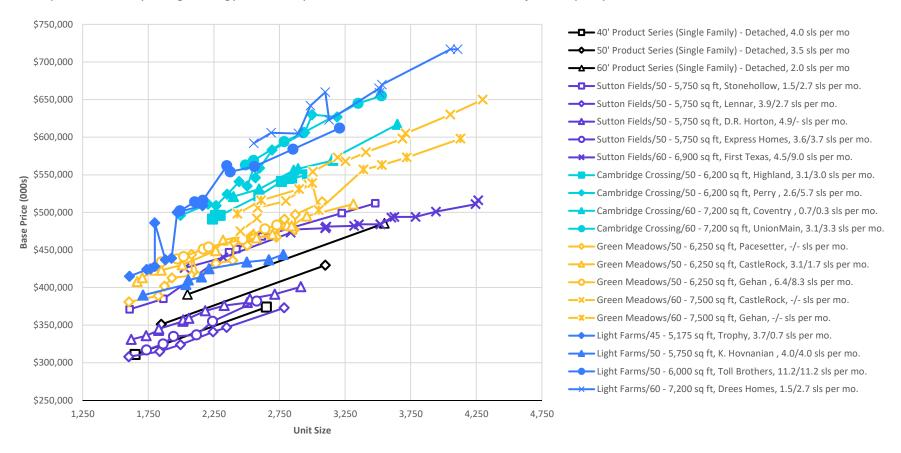
						ontracts/	Avg.				Pymt Im	
				Total	Sales	L3M	Unit	Base	Base	Mo.		Mo.
Ref	Community - Builder	Master Plan	Config.	Units	Pace	SP	Size	Price	\$/SF	HOA	Tax	Paymnt
1	Sutton Fields/50 - Stonehollow	Sutton Fields	5,750	66	1.54	2.67	2,521	\$450,115	\$184	\$46	2.6%	\$2,976
2	Sutton Fields/50 - Lennar	Sutton Fields	5,750	100	3.94	2.67	2,136	\$334,666	\$160	\$46	2.6%	\$2,224
3	Sutton Fields/50 - D.R. Horton	Sutton Fields	5,750	164	4.89	-	2,175	\$363,692	\$171	\$46	2.6%	\$2,413
4	Sutton Fields/50 - Express Homes	Sutton Fields	5,750	71	3.55	3.67	2,080	\$341,833	\$166	\$46	2.6%	\$2,271
5	Sutton Fields/60 - First Texas	Sutton Fields	6,900	217	4.49	9.00	3,325	\$482,185	\$149	\$46	2.6%	\$3,185
6	Cambridge Crossing/50 - Highland	Cambridge Crossing	6,200	69	3.08	3.00	2,567	\$520,133	\$204	\$139	2.4%	\$3,425
7	Cambridge Crossing/50 - Perry	Cambridge Crossing	6,200	83	2.61	5.67	2,563	\$556,054	\$218	\$139	2.4%	\$3,652
8	Cambridge Crossing/60 - Coventry	Cambridge Crossing	7,200	58	0.68	0.33	2,959	\$560,561	\$191	\$139	2.4%	\$3,681
9	Cambridge Crossing/60 - UnionMain	Cambridge Crossing	7,200	59	3.06	3.33	2,940	\$605,323	\$208	\$139	2.4%	\$3,964
10	Green Meadows/50 - Pacesetter	Green Meadows	6,250	49	-	-	2,350	\$444,488	\$192	\$148	2.9%	\$3,138
11	Green Meadows/50 - CastleRock	Green Meadows	6,250	89	3.11	1.67	2,383	\$456,276	\$198	\$148	2.9%	\$3,217
12	Green Meadows/50 - Gehan	Green Meadows	6,250	75	6.45	8.33	2,258	\$455,365	\$204	\$148	2.9%	\$3,211
13	Green Meadows/60 - CastleRock	Green Meadows	7,500	-	-	-	3,231	\$560,221	\$176	\$156	2.9%	\$3,922
14	Green Meadows/60 - Gehan	Green Meadows	7,500	-	-	-	3,196	\$541,990	\$173	\$156	2.9%	\$3,799
15	Light Farms/45 - Trophy	Light Farms	5,175	53	3.72	0.67	1,851	\$451,344	\$244	\$125	2.9%	\$3,161
16	Light Farms/50 - K. Hovnanian	Light Farms	5,750	121	4.01	4.00	2,266	\$419,650	\$188	\$125	2.9%	\$2,948
17	Light Farms/50 - Toll Brothers	Light Farms	6,000	54	11.16	11.16	2,451	\$550,620	\$228	\$125	2.9%	\$3,829
18	Light Farms/60 - Drees Homes	Light Farms	7,200	92	1.51	2.67	3,278	\$650,445	\$201	\$132	2.9%	\$4,507
19	Glen Crossing/50 - History Maker	Glen Crossing	6,000	56	2.18	2.33	2,338	\$403,090	\$175	\$71	2.6%	\$2,678
20	Glen Crossing/50 - Highland	Glen Crossing	6,000	106	2.73	1.00	2,618	\$465,823	\$179	\$71	2.6%	\$3,084
21	Glen Crossing/60 - Highland	Glen Crossing	7,200	77	1.74	1.33	2,819	\$468,740	\$166	\$71	2.6%	\$3,103
22	Glen Crossing/60 - History Maker	Glen Crossing	7,200	42	1.35	2.67	2,816	\$452,157	\$164	\$71	2.6%	\$2,995
23	Chalk Hill/50 - Beazer	Chalk Hill	6,000	32	4.36	4.00	2,097	\$379,657	\$189	\$75	2.5%	\$2,496
24	Chalk Hill/50 - D.R. Horton	Chalk Hill	6,000	126	9.42	1.67	2,036	\$310,990	\$155	\$75	2.5%	\$2,058
25	Bluew ood/50 - D.R. Horton	Bluew ood	5,750	246	5.42	7.00	2,166	\$371,000	\$175	\$53	2.5%	\$2,419
26	Buffalo Ridge/50 - D.R. Horton	Buffalo Ridge	6,000	169	3.89	18.67	2,384	\$381,333	\$164	\$33	2.5%	\$2,464
27	The Columns/40 - D.R. Horton	The Columns	4,200	262	16.50	3.67	2,185	\$360,115	\$170	\$58	2.9%	\$2,480
	Total Units - CMA: 101			Average:	4.39	4.40	2,518	\$456,958	\$185	\$97	2.6%	\$3,085
				Median:	3.64	3.00	2,384	\$452,157	\$179	\$75	2.6%	\$3,103

²⁴ Source: Zonda; Individual Communities

Base Price Positioning: Large-Scale MPCs

For Sale Competitive Supply Analysis

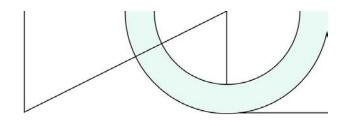
Our product and pricing recommendations position the Subject Property toward the lower-end of large-scale master planned communities in the CMA. Given similar projected builder partners, our recommendations position the Subject Property most similar to Centurion American's Sutton Fields (most active community in the CMA). While the CMA can support significantly higher price points, our recommendations optimize the absorption potential of the Subject Property (significant focus on home prices below \$400,000). This absorption focused pricing strategy should expedite lot and land sales at the Subject Property as well.



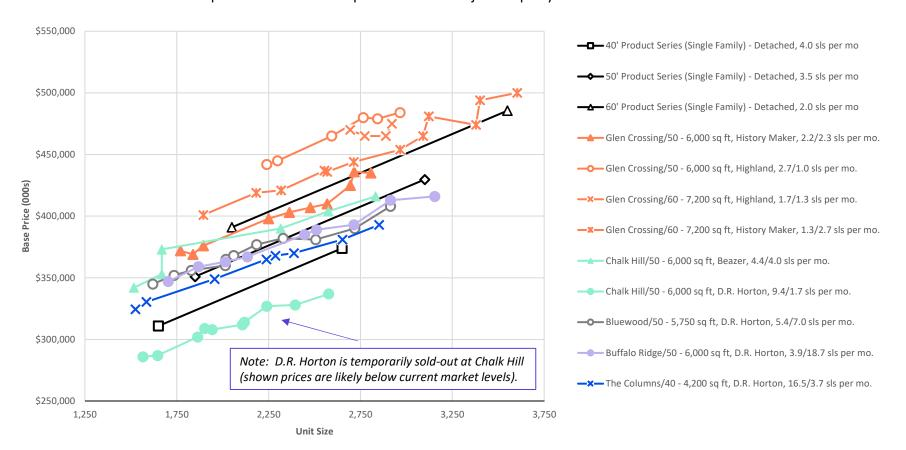
²⁵ Source: Zonda; Individual Communities

Base Price Positioning: Smaller-Scale Communities

For Sale Competitive Supply Analysis



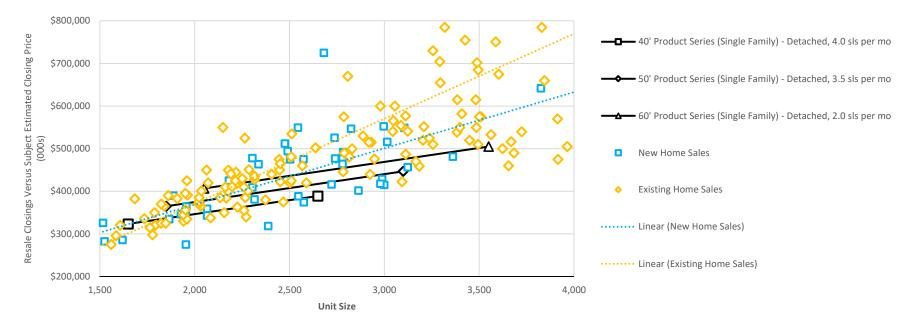
Our product and pricing recommendations position the Subject Property similar to nearby smaller-scale communities in the CMA. In terms of location, the Subject Property is closest to both Chalk Hill (Centurion American community) and Buffalo Ridge (D.R. Horton community). Given location similarities and similar builder partners, our pricing recommendations are in line with these communities. D.R. Hortons's The Columns (16.5 sales per month) illustrates the absorption power of attractively priced 40' wide lot product in the CMA. This bodes well for the market acceptance of 40' wide lot product at the Subject Property.



²⁶ Source: Zonda; Individual Communities


Sale Price Positioning: 5-Mile Radius MLS Home Sales (Trailing Three Months) For Sale Competitive Supply Analysis

Our recommended prices position the Subject Property similar to slightly below trend lines for local area new and existing homes sold via the MLS. With a price position near the lower-end of new home communities in the CMA, our recommended prices for the Subject Property are similar to slightly below the trendline for new home sold via the MLS. Existing homes sold within a five-mile radius typically offer larger lot sizes (average of 0.75-acres) and are priced at a premium to many of the new homes being sold on smaller lots (average of 6,400 square feet). Based upon local area MLS sales trends, our recommended home sizes and prices are market tested and accepted.



			Sales	Year	Lot			Avg.	Net	Pricer Per	
Reference Area	Date Range	Sales	Pace Overall	Built	Size	Bed	Bath	Sq. Ft.	Price	Square Foot	
New Home Sales	Apr-21 to Jul-21	45	15.78	2021	6,407	3.80	2.82	2,527	\$438,463	\$175	
Existing Home Sales	Apr-21 to Jul-21	138	46.77	2010	32,568	3.89	2.93	2,765	\$523,447	\$189	
Market Average	Total	Sales - 183		2013	26,771	3.87	2.91	2,707	\$502,549	\$186	
Market Median				2018	7,405	4.00	3.00	2,568	\$460,000	\$180	

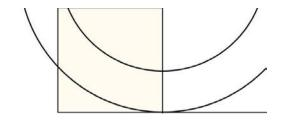
²⁷ Source: Zonda; NTREIS MLS



New Home Demand Model

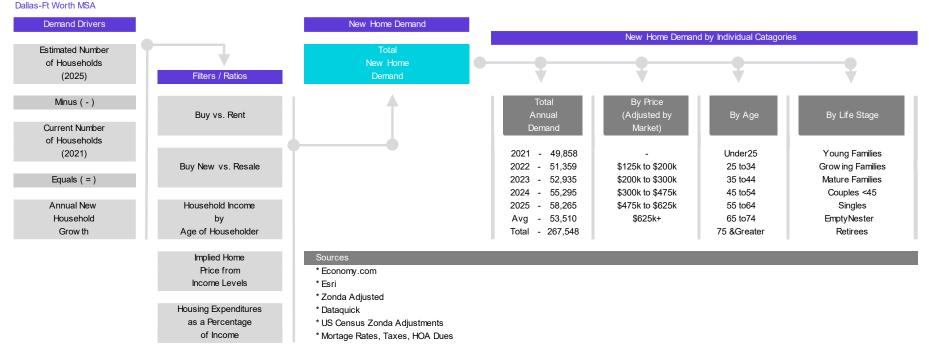
New Home Demand Model Overview

New Home Demand Model



Our proprietary new home demand model is based on expected household growth and existing household turnover in the Dallas-Ft. Worth MSA. Our demand model generates expected annual new home demand over the next five years by home price range, age and income levels, and life stage categories (families, singles, younger couples, empty nesters, and retirees). The model focuses both on demand generated by household growth and turnover in existing households.

NEW HOME DEMAND MODEL FLOW CHART:



²⁹ Source: Zonda

Projected New Home Demand

New Home Demand Model

Our demand analysis indicates that significant demand exists for entry-level and move-up priced new homes across the Dallas-Ft. Worth

MSA. Based upon our demand model, 27% of annual demand for new homes is centered around households that earn between \$100,000 and \$150,000 per year. Households in this income range can generally afford homes priced from \$300,000 to \$475,000 (overlapping recommended pricing at the Subject Property). Within these income ranges, roughly 42% of demand is coming from family households and 32% from empty nester or retiree households.

Hypothetical New Home Demand by Year 60,000 58,265 58,000 55,295 56,000 52.935 54,000 51,359 52,000 49,858 50.000 48,000 46,000 44,000 2021 2022 2023 2024 2025 - 2021 to 2025 Avg Demand by Home Price Range -- Demand by Age and Income (Absolute Numbers) -- Demand by LifeStage (Absolute Numbers) -% of Annual Household HH by % of Total 2021 to Under Home Price 25 to 65 to 75 & Young Growing Mature Couples Annual Retirees Income Range Income Purchase Range* 2025 25 54 74 Greater Demand Income \$50.000 - \$74.999 573.690 18.7% \$125.000 to \$200.000 8.220 15.4% 418 1.713 1.418 1.344 1.417 1.187 725 1.244 1.197 1.257 1.912 Income \$75,000 - \$99,999 418,580 13.6% \$200,000 to \$300,000 10,754 20.1% 413 2,414 2,167 1,921 1,915 1,336 593 1,786 1,335 1,055 1,302 1,627 1,725 1,929 27.1% 3,072 650 2.416 2,210 Income \$100,000 - \$149,999 575,122 18.7% \$300,000 to \$475,000 14,491 307 2,794 3.577 2,540 1,560 2.109 1,557 1.661 2,129 2,419 Income \$150,000 - \$199,999 285,083 9.3% \$475,000 to \$625,000 9,280 17.3% 104 1,362 2,539 2,385 1,752 857 290 1,449 1,537 1,153 1,314 1,735 1,146 Income \$200,000 + 330,703 10.8% \$625,000 or Greater 10,765 20.1% 90 3,225 2,577 1,121 401 1,612 803 1,347 2,482 1,521

12.068 11.947 10.201

6.061

7.662

6.134

5.663

7.614

9.618

8.718

Average Demand (\$50K+)

2.183.178

71.0%

\$125.000 +

53.510

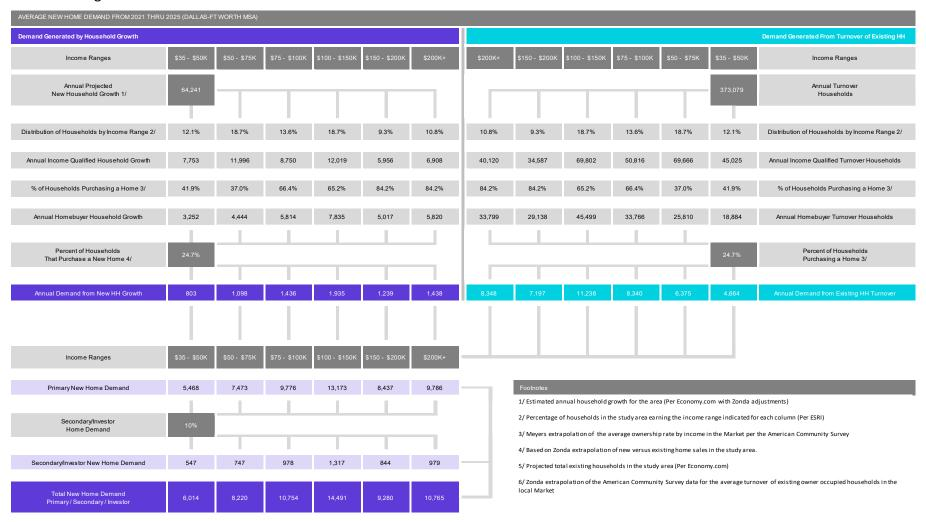
100.0%

³⁰ Source: Zonda

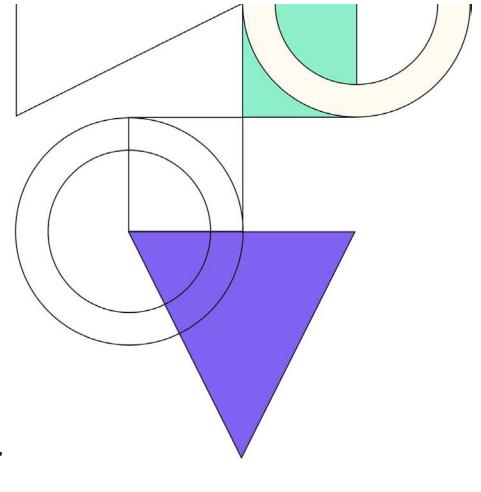
New Home Demand Model Calculations

New Home Demand Model

The tables below provide a step-by-step walk through of the calculations used to arrive at our average 2021-2025 new home sales by income range for the Dallas-Ft. Worth MSA.



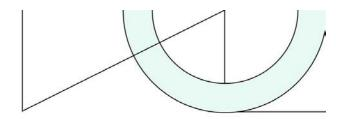
³¹ Source: Zonda



Apartment Recommendations & Conclusions

Recommended Rent Positioning

Apartment Recommendations & Conclusions



Zonda Advisory recommends an average market rental rate of \$1,787 per month or \$1.86 per square foot for Phase I and \$1,753 per month or \$1.91 per square feet for Phase II in today's dollars (July 2021). These figures are based on Advisory's recommended unit mix and sizes. A comparison of the rental rates for Celina Dynavest Apartments I to the selected comparables is as follows:

Rental Comparison													
Property Name by Property Type	# Units	Year Complete	Avg. Unit Size	Avg. Market Monthly Rent	Avg. Market Rent PSF	Concessions	Avg. Eff. Monthly Rent	Avg. Eff. Rent PSF	Parking Options Included in Rent	Avg. Eff. Monthly Rent Excluding Parking	Avg. Eff. Rent PSF Excluding Parking	% Occupied	Amenity Package*
Celina Dynafest Apartments I	300	2024	960	\$1,787	\$1.86	0.0%	\$1,787	\$1.86	\$0	\$1,787	\$1.86	N/A	\$733
Celina Dynafest Apartments II	300	2026	920	\$1,753	\$1.91	0.0%	\$1,753	\$1.91	\$0	\$1,753 	\$1.91	N/A	\$732
Celina													
Avilla Parkway	108	2021	965	\$2,404	\$2.49	8.3%	\$2,204	\$2.28	\$0	\$2,204	\$2.28	75% Lease-Up	\$1,153
Savannah/U.S. 380 Comparables	1,496	2017	1,002	\$1,819	\$1.82	1.8%	\$1,788	\$1.78	(\$113)	\$1,675	\$1.67	96%	\$728
Cortland Windsong Ranch The Travis The Mansions 3Eighty The Estates 3Eighty	300 345 431 420	2016 2020 2016 2016	1,174 904 1,078 880	\$2,319 \$1,559 \$1,875 \$1,619	\$1.98 \$1.72 \$1.74 \$1.84	0.8% 0.0% 0.9% 5.0%	\$2,302 \$1,559 \$1,858 \$1,538	\$1.96 \$1.72 \$1.72 \$1.75	(\$210) (\$53) (\$181) (\$25)	\$2,092 \$1,506 \$1,677 \$1,513	\$1.78 \$1.67 \$1.56 \$1.72	96% 95% 97% 97%	\$873 \$635 \$813 \$615
Little Elm/Frisco/FM 423 Comparables	1,460	2014	945	\$1,636	\$1.73	0.0%	\$1,636	\$1.74	(\$60)	\$1,576	\$1.67	96%	\$618
Newman Village Overlook by the Park Bell Frisco at Main Orion McCord Park	300 384 360 416	2020 2014 2012 2012	752 959 887 1,120	\$1,322 \$1,625 \$1,623 \$1,883	\$1.76 \$1.69 \$1.83 \$1.68	0.0% 0.0% 0.0% 0.0%	\$1,322 \$1,625 \$1,623 \$1,883	\$1.76 \$1.69 \$1.83 \$1.68	(\$43) (\$25) \$0 (\$155)	\$1,279 \$1,600 \$1,623 \$1,728	\$1.70 \$1.67 \$1.83 \$1.54	96% 97% 93% 98%	\$547 \$618 \$535 \$741

<u>Celina</u> – Avilla Parkway is achieving the highest rents on a monthly (\$2,404) and per square foot basis (\$2.49) because it is a single-family for rent community. The property has an amenity package of \$1,153 including a value of \$440 for product design (single-family detached). Avilla Parkway is a new property and still in lease-up (75%).

<u>Savannah/U.S. 380</u> - The comparables are garden-style, except for The Travis which is a wrap product. Parking is included in rent ranging in values from \$25 to \$210. The average amenity package is \$728 among these comparables. Cortland Windsong Ranch offers larger units; while The Estates 3Eighty focused on smaller units. The comparables are highly occupied at 96% and offering concessions of 1.8% on average.

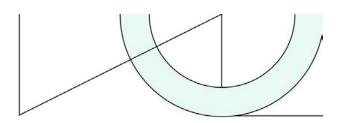
<u>Little Elm/Frisco/FM 423</u> - The newest property in this area is Newman Village. The community features smaller units and a very low amenity offering compared to most newly constructed properties. Bell Frisco at Main offers the lowest amenity package value; while Orion McCord Park offers the highest amenity value (\$741). Parking included in rent is offered in three comparables. No concessions are reported in this geographic area which is also experiencing strong occupancy (96%).

Zonda's Recommended Rent Positioning Notes

Apartment Recommendations & Conclusions

Zonda Advisory's recommended rental rates for the Subject are reconciled at a premium to the competitive set of rental projects analyzed. The Subject rental rates are influenced by the following factors:

- 1) Competitive Amenity Package: The Celina Dynavest Apartments will offer an amenity package that will be in line with the most recently constructed comparables (see page 51). The subject's amenity package is targeted mostly toward couples and some single renters. Zonda Advisory estimates the average age of renters will be 35.7 years. Targeted renters must earn a minimum income of \$61,597.
- 2) Age adjustment: The Celina Dynavest Apartments Phase I will be delivered to the market in 2024, which will make the subject an average of eight years newer than the comparable set. According to Marshal & Swift, the age adjustment for an eight year old property is 5% which equates to \$41 per unit or \$0.04 per square foot (see page 50).



Summary of Adjust	tments
Stripped Rent	\$1.04 psf
+Age Adjustment	<u>\$0.04 psf</u>
+Location Adjusment	\$0.01 psf
Adjusted Stripped Rent	\$1.10 psf
+Amenity Adjustment	<u>\$0.76 psf</u>
All-In Rent	\$1.86 psf

*Summary of adjustments is not equal to all-in rent due to rounding

3) Location Adjustment: The subject is located in Celina west of FM 455, about 3 miles west of Preston Road (Route 289), and possibly less than a mile from the Dallas North Tollway extension. A location adjustment for Celina Dynavest Apartments is calculated based on the weighted average of the four closest comparables. The location adjustment of 0.9% results in a base increase of \$10 per month or \$0.01 per square foot (see page 54). The location premium assumes that the Dallas North Tollway's extension (Phase 4A extends FM 428 north to the Grayson County line) is built by 2024.

Targeted Average Rents by Bedroom Count Detail

Apartment Recommendations & Conclusions

The recommended unit mix for Phase I consists of 58.3% one bedrooms, 35.0% two bedrooms, and 6.7% three bedrooms. This mix results in a weighted average unit size of 960 square feet. The estimated age of the residents based on the unit mix provided is 35.7 years.

Zonda Advisory Reco	mmended	Rents - Celina	Dynavest Apar	tments I				
Unit Type	Units	% of Mix	Size (SF)	Per Unit Adjusted "Stripped" Rent	Per Unit Total Amenities	Base Rent	All In Rent	PSF
1BR/1BA	45	15.0%	650	\$699	\$713	\$1,412	\$1,412	\$2.17
1BR/1BA	65	21.7%	750	\$800	\$713	\$1,513	\$1,513	\$2.02
1BR/1BA	40	13.3%	825	\$876	\$713	\$1,588	\$1,588	\$1.93
1BR/1BA	25	8.3%	925	\$977	\$708	\$1,684	\$1,684	\$1.82
2BR/2BA	25	8.3%	1,050	\$1,219	\$747	\$1,965	\$1,965	\$1.87
2BR/2BA	35	11.7%	1,150	\$1,301	\$747	\$2,048	\$2,048	\$1.78
2BR/2BA	30	10.0%	1,250	\$1,383	\$773	\$2,156	\$2,156	\$1.72
2BR/2BA	15	5.0%	1,350	\$1,466	\$773	\$2,238	\$2,238	\$1.66
3BR/2BA	10	3.3%	1,425	\$1,675	\$773	\$2,448	\$2,448	\$1.72
3BR/2.5BA	10	3.3%	1,550	\$1,699	\$798	\$2,496	\$2,496	\$1.61
Total/Average	300	100.0%	960	\$1,054	\$733	\$1,787	\$1,787	\$1.86

The recommended unit mix for Phase II consists of 61.7% one bedrooms, 33.3% two bedrooms, and 5.0% three bedrooms. This mix results in a weighted average unit size of 920 square feet.

Zonda Advisory Reco	mmended	Rents - Celina	Dynavest Apar	tments II				
Unit Type	Units	% of Mix	Size (SF)	Per Unit Adjusted "Stripped" Rent	Per Unit Total Amenities	Base Rent	All In Rent	PSF
1BR/1BA	50	16.7%	625	\$682	\$713	\$1,395	\$1,395	\$2.23
1BR/1BA	70	23.3%	725	\$783	\$713	\$1,496	\$1,496	\$2.06
1BR/1BA	35	11.7%	800	\$859	\$713	\$1,572	\$1,572	\$1.97
1BR/1BA	30	10.0%	900	\$961	\$708	\$1,669	\$1,669	\$1.85
2BR/2BA	20	6.7%	1,025	\$1,213	\$747	\$1,960	\$1,960	\$1.91
2BR/2BA	30	10.0%	1,125	\$1,295	\$747	\$2,042	\$2,042	\$1.81
2BR/2BA	35	11.7%	1,225	\$1,377	\$773	\$2,150	\$2,150	\$1.75
2BR/2BA	15	5.0%	1,325	\$1,459	\$773	\$2,232	\$2,232	\$1.68
3BR/2BA	10	3.3%	1,400	\$1,693	\$773	\$2,466	\$2,466	\$1.76
3BR/2.5BATH	5	1.7%	1,575	\$1,722	\$798	\$2,520	\$2,520	\$1.60
Total/Average	300	100.0%	920	\$1,022	\$732	\$1,753	\$1,753	\$1.91

The recommended rents include surface parking on a first come, first serve basis. Zonda Advisory recommends offering assigned covered parking and detached garages as additional parking options for monthly premiums of \$35 and \$125, respectively.

CMA & Absorption Forecast


Apartment Recommendations & Conclusions

The table illustrates historical absorptions and completions in the CMA (see map on page 63). Historically, absorption within the CMA has slightly lagged new deliveries with occupancy averaging 94.4% over the period examined. Occupancy reached a low in 2016 at 92.9%; while occupancy peaked at 95.5% in 2011. In years with no completions, absorption was positive (except for 2012).

1A Forecast							
Year	Metro Job Growth	Total Stock	Occupied Stock	Completions	Net Absorption	Vacancy Rate	Rent Growth
2011	2.3%	1,830	1,747	0	33	4.5%	6.3%
2012	2.5%	1,830	1,732	0	(15)	5.3%	3.8%
2013	3.0%	1,830	1,742	0	10	4.8%	5.0%
2014	4.0%	2,041	1,936	211	194	5.1%	3.3%
2015	4.2%	2,041	1,938	0	2	5.0%	10.8%
2016	3.7%	2,893	2,689	852	751	7.1%	3.3%
2017	2.7%	3,973	3,717	1,080	1,028	6.4%	-0.2%
2018	2.3%	4,357	4,072	384	355	6.5%	0.2%
2019	2.8%	4,357	4,107	0	35	5.7%	2.8%
2020	-3.1%	4,657	4,426	300	319	5.0%	4.8%
2021	4.3%	5,203	4,947	546	521	4.9%	5.5%
2022	4.2%	6,338	5,966	1,134	1,019	5.9%	3.0%
2023	2.6%	7,367	6,928	1,029	962	5.9%	2.8%
2024	1.8%	8,205	7,710	838	782	6.0%	2.6%
2025	1.2%	9,093	8,532	888	822	6.2%	2.2%

The average annual pace of absorption during the forecast period is expected to trail new completions by an average of 65 units per year. Occupancy over the forecasted period is expected to average 94.2% which is slightly higher than the previous five-year average but lower than the historical average (94.4%). The forecast is indicative of increased supply and robust job growth over the next five years. Considering all the factors and the competitive environment expected upon first delivery of units in 2024, Zonda Advisory concludes an absorption pace of 30 units per month to be achievable for Celina Dynavest Apartments I, which equates to a 10-month lease-up period.

Apartment Market Analysis



Submarket Map – Frisco

Apartment Market Analysis - Market Overview

The Subject site is in the 75009 ZIP Code and is part of the Frisco submarket, per RealPage.

Principal Highways/Roadways

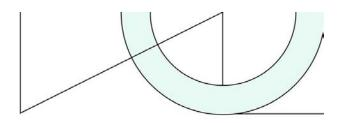
- Dallas North Tollway
- US Highway 380
- US Highway 377

2Q21 Apartment Submarket Characteristics

- 4.0% of total Metro Stock
- · Approximately 25,825 total units
- 96.1% Occupancy total stock
- Average Effective Rent 2010+ Construction: \$1,494 per month or \$1.54 per square foot

Submarket Business Summary

- Total Businesses 10,808
- Total Employees 99,837
- Top Sectors include Services (37.9%), Retail Trade (19.9%), and Finance, Insurance, and Real Estate (10.0%)



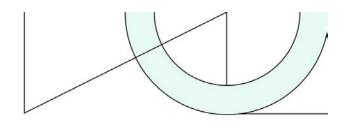


Frisco 9-ZIP Codes Submarket (RealPage, Inc.): 75009 (Subject), 75033, 75034, 75035, 75036, 75068, 75078, 76227, 76258

Proposed Site Plan

Apartment Market Analysis - Market Overview





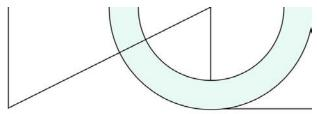
The purpose of this study is to evaluate the market opportunity to develop an apartment community within a mixed-use development (Celina Dynavest) in Celina, Texas, which is part of the Dallas-Plano-Irving, TX MDA. More specifically, the Subject (Celina Dynavest Apartments) is located west of FM 455 and north of Mimosa Lane.

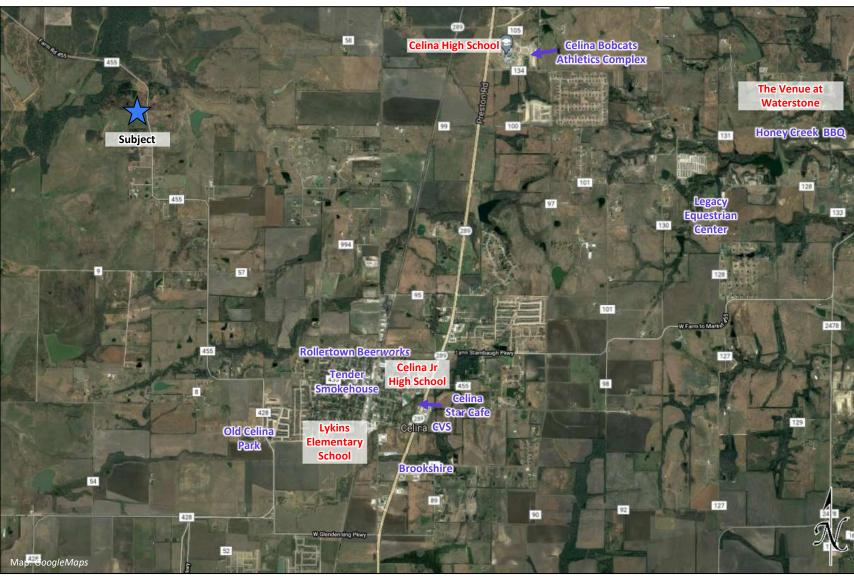
Celina Dynavest Apartments will sit on approximately 69 acres and total 2,960 market-rate units to be built in several phases. The subject will offer 300 units for each phase with a mix of one bedroom, two bedroom, and three bedroom units as well as a competitive amenity package. Surface parking will be included on a first come, first served basis with additional options offered for a monthly premium. Phase I is expected to be delivered in 2024; while Phase II is estimated to be completed in 2026. Timing of future phases should be based on the performance of the first two phases.



Site plan provided by KFM Engineering & Design

Aerial
Apartment Market Analysis – Market Overview





Zonda Dynavest Tract – MM Celina Dynavest 3200 LLC

Market Attributes

Apartment Market Analysis - Competitive Market - Overview

The subject site is located within the Frisco submarket of the Dallas-Plano-Irving, TX, MDA as defined by RealPage. The subject is located west of FM 455 and north of Mimosa Lane in Celina. The subject's ZIP Code (75009) has a population of 22,388, an average household income of \$153,577, and an average household size of 3.13. The city of Celina is located twenty miles north of Frisco and is conveniently located near the future Dallas North Tollway extension.

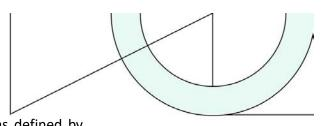
U.S. Route 289 (Preston Road), State Highway 380, and Dallas North Tollway are major arterial routes and provide access to employment centers throughout the submarket and surrounding areas. Residents of the subject's ZIP code (75009) work in Celina, McKinney, Dallas, and Frisco among other cities. Major employers include: Education, Government, Industrial, Service, and Healthcare. The top three employers in Celina are Chemtrade Logistics, and Martin Marietta.


The city of Celina was designated as an official Main Street City by the Texas Historical Commission and the National Trust for Historic Preservation in 1997. Celina's Historic Downtown Square and the Main Street District offer dinning, shopping, professional services, city offices, and green space all within walking distance of the Pavilion on the Square.

Celina is relatively proximate to colleges and universities in Collin, Denton, and Dallas Counties: Collin County Community College District (19.5 miles), Texas Woman's University (26.8 miles), University of North Texas (28.4 miles), The University of Texas at Dallas (31.6 miles), Austin College (33.1 miles), and Dallas College Brookhaven Campus (33.8 miles).

The site is a short drive to attractions and shops such as Preston Trail Farms (9.1 miles), Eden Hill Winery and Vineyard (10.4 miles), Ray Roberts Lake State Park Isle du Bois (14.1 miles), Dr. Pepper Ballpark (20.9 miles), IKEA (21.2 miles), The Cove at the Lakefront (21.4 miles), The Star in Frisco (22 miles), Legacy West and The Shops at Legacy (22 miles), Historic Downtown McKinney (22.2 miles), and Nebraska Furniture Mart (23.9 miles).

Ray Roberts Lake offers camping, hiking, biking, horse back riding, rollerblading, geocache, backpacking and fishing on the 29,000-acre lake. There are boat ramps, two marinas (Lake Ray Roberts Marina and Lone Star Lodge Marina), a fishing pier and fish cleaning stations.





Downtown Town Square - Celina



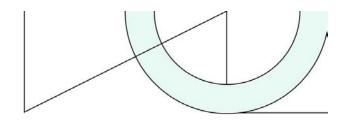
Colling College – McKinney
Campus



Ray Roberts Lake State Park

Texas Health Neighborhood Care and Wellness Center Prosper

Apartment Market Analysis - Competitive Market - Overview



Texas Health Prosper is licensed under Texas Health Presbyterian Hospital Plano and serves the Prosper, Celina, Little Elm, Cross Road, and surrounding Collin County communities. The 65,000 square foot facility is located one mile west of the Dallas North Tollway on U.S. Route 380 and University Drive. Texas Health is one of the largest faith-based, nonprofit health systems in the U.S. serving the greater Dallas Fort Worth area. In 2021 Fortune Magazine gave Texas Health - 100 Best Companies to Work For (for 7th year in a row) and in 2020 Fortune gave Best Workplaces for Women (5th year in a row). The Dallas Morning News also named Texas Health in the Top 100 Places to Work in 2020.

In addition, Texas Health Prosper also features a 17,400-square-foot, two-story medical office building with medical staff primary care physician and specialist offices. Texas Health Behavioral Health is also located on the second floor to provides patients support for a variety of issues including mental health, substance abuse issues and more.

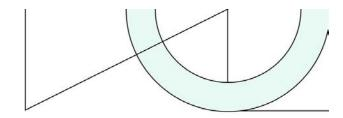
Texas Health Prosper Medical Services:

- Diagnostic Imaging
- Clinical Laboratory
- Community Fitness Center
- Physical Therapy
- Sports Rehabilitation
- Hand Therapy
- A 24/7 Emergency Department
- Physician Offices



News Impacting the Northern Frisco Submarket

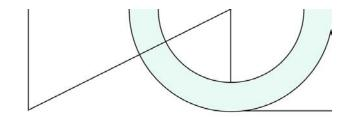
Apartment Market Analysis - Competitive Market - Overview



- The city of Celina is booming, both in terms of rooftops and residents. Residential building permits were up 50% last year, and they are pacing to jump even more this year. Celina's population of about 30,000 has tripled in the past four years and is expected to hit about 160,000 people by the end of the decade (bizjournals.com, 4/7/2021).
- Corson Cramer Development has purchased 220 acres for a new 783-home community in Celina. The project named North Sky Celina is west of Preston Road off Louisiana Drive. The community is planned to have homes ranging in price from the low \$200,000s to the \$400,000s. Construction is expected to begin in late summer, and a grand opening is planned for 2021 (bizjournals.com, 4/2/2021).
- The Toyota Stadium located in Frisco could become the training hub for an international team competing in the 2026 FIFA World Cup. Frisco Director of Sports and Events, Josh Dill, believes that this could bring a boost to the local economy and area. In addition, the global event would benefit Frisco-based soccer groups thanks to the worldwide spotlight (communityimpact.com, 6/29/2021).
- Rezoning was approved for a \$1 billion dollar mixed-use development (The Link) located south of US-380 along Legacy Drive, east of the PGA Frisco project. The 240-acre project will include up to 2,206 multifamily units, up to 500 single-family homes, and up to 2.5 million square feet of office space that would attract between 8,000 and 10,000 jobs. It is estimated to generate \$7 million a year in property taxes and \$3 million a year in sales tax revenue. Start of construction is unknown at this time (community) impact.com, 5/19,2021).
- Cambridge Cos. plans to start construction this summer on a \$1.5 billion community in Celina that will include 2,400 homes. The Parks at Wilson Creek will feature 720-acres of land located between Coit and Custer roads. Matt Alexander, Cambridge vice president, stated that Celina is one of the hottest submarkets in DFW and have a total of 7,300 lots to develop in Celina. The first model houses will open in early 2023. It will also include a 100-acre public central park with sports fields and an amenity center (dallasnews.com 5/19/2021).
- In April 2021, construction began on the biggest new hotel and resort project in Frisco, Texas. The Omni PGA Frisco Resort located south of US-380 is part of the half-billion-dollar PGA of America mixed-use development and will include 501 rooms and 127,000 square feet of conference and meeting space. The resort will also include seven 2,200-square-foot, four-bedroom golf villas and is set to open in the spring of 2023 (dallasnews.com 4/29/2021 and golfweek.usatoday.com 5/4/2021).
- PGA of America began construction on the PGA Frisco development which will include two championship golf courses, plus a short course, a practice area, clubhouse, and a 100,000 square feet headquarters building. The 665-acre complex is near US-380 and Teel Parkway and will open in 2022. The PGA has already booked the course for 23 major championships, including are two PGA Championships (the first in 2027) and three PGA Seniors (the first in 2023) (morningread.com, 3/22/2021 and Bisnow.com 1/15/2021).
- In December 2020, development group Vijay Borra of DFW Land-Celina Station LP acquired a 134-acre tract of land at the southeast corner of Dallas Parkway and the future Collin County Outer Loop Parkway as well as the northwest and southwest corners of the Dallas North Tollway and Punk Carter Parkway in the city of Celina. The site is just west of the 1,100-acre Light Farms community, which includes thousands of new homes. The property was approved for a mixed-use development that will include retail, office, and urban residential uses. Construction will begin late 2021 or early 2022 (dallasnews.com 12/21/2020).

News Impacting the Northern Frisco Submarket – Cont.

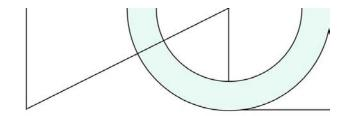
Apartment Market Analysis - Competitive Market - Overview



- Magnus Chemical has expanded to The Star Commerce Center in Frisco at 16005 Gateway Drive. Magnus Chemical's new space will accommodate the company's need for a larger store and distribution center to better supply the high demand of cleaning and sanitation products that has arisen with the COVID-19 pandemic (dmagazine.com, 10/22/2020).
- Construction is underway on the next phase of The Gate mixed-use development in Frisco. The 49-acre, \$1 billion project is on the Dallas North Tollway just north of the Dallas Cowboy's Star mixed-use project. The Gate is a project of Dubai-based Invest Group Overseas and it will include a 35,000-square-foot building that will house a Govidji's jewelry store plus restaurants. The Gate next phase is set to open at the end of 2021. Other projects under construction at The Gate: Dallas-based JMJ Development will feature a 28-story tower and will include 225 luxury hotel rooms and 150 condos units at the corner of Hickman Parkway and the Dallas North Tollway; a 16,000-square-feet of restaurant and retail space across the street (dmagazine.com 10/22/2020, dallasnews.com 6/1/2020).

Summary of Comparable Properties

Apartment Market Analysis - Rents



Zonda Advisory gathered data on nine comparable properties (3,064 units) in order to devise a pricing strategy for Celina Dynavest Apartments. The comparables were selected based on location, age, product type, and amenities.

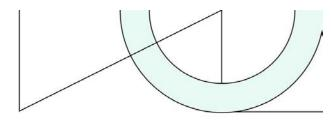
The comparable properties are located an average driving distance of 16.7 miles from the subject property. On average, the comparables are eight years old. The largest community is The Mansions 3Eighty with 431 units. W3 has the largest management presence with two properties totaling 851 units. All of the properties are garden-style communities, except for The Travis, which is a wrap product.

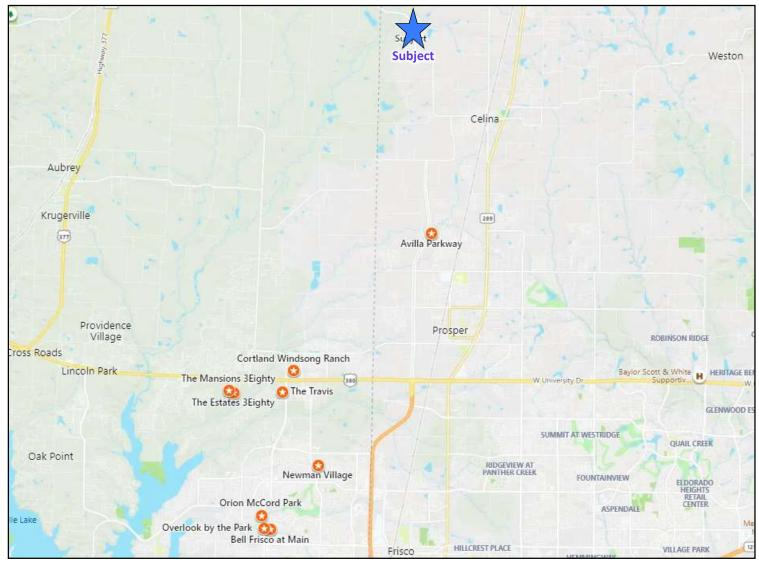
Summaryo	f Comparable Properties							
Comp#	Property Name	City	Property Manager	Revenue Management	# Units	# Stories	Year Built	Distance from Subject (Miles)
1	Avilla Parkway	Celina	Portico Property Management	Yes	108	1	2021	7.9
2	Cortland Windsong Ranch	Prosper	Cortland	Yes	300	2	2016	14.2
3	The Travis	Frisco	Westwood Residential	Yes	345	4	2020	15.2
4	The Mansions 3Eighty	Little Elm	W3	Yes	431	2	2016	15.8
5	The Estates 3Eighty	Little Elm	W3	Yes	420	3	2016	16.1
6	Newman Village	Frisco	Westwood Residential	Yes	300	4	2020	16.1
7	Orion McCord Park	Little Elm	RAM Partners LLC	Yes	416	2	2012	18.7
8	Overlook by the Park	Frisco	CAF Management	Yes	384	4	2014	19.2
9	Bell Frisco at Main	Frisco	Bell Partners	Yes	360	4	2012	20.1
	Total/Weighted Avg.				3,064	3	2016	16.7

All of the comparables are professionally managed and use revenue management software. These programs provide pricing recommendations based on historical demand, unit type availability, net rental pricing, lease term, days vacant, and comparable rental rates.

Location of Comparable Properties

Apartment Market Analysis - Rents

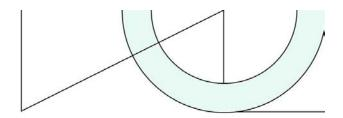






Stripped Rent

Apartment Market Analysis - Rents



In order to arrive at base rents, Zonda Advisory utilized a stripped rent trend line methodology where y = mx + b or Stripped Rent per Unit = slope x Unit Size + intercept. Using the equation, a Stripped Rent per Unit can be solved for any given unit size.

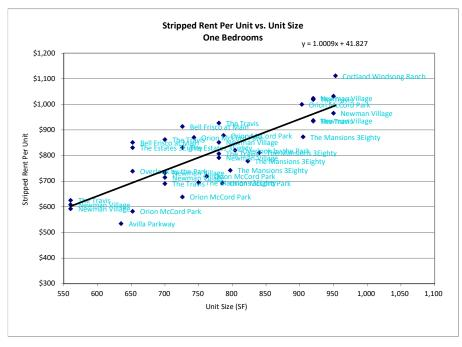
The Stripped Rent Analysis takes asking rents at each comparable development and then "strips" those rents of all upgrades, amenities, premiums and other factors to arrive at a true base rent for a given unit size. These deconstructed rents allow for an accurate "apples to apples" comparison (particularly for markets in which comparable product does not exist), that ultimately results in the ability to maximize revenue through highly granular research. The steps involved in this type of analysis include:

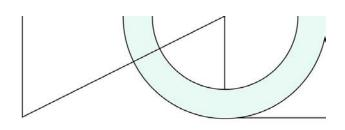
- Adjusting the base market rent for all unit and common amenities, based on national apartment resident surveys. These amenities include, but are not limited to, countertop material, flooring material, appliance packages, cabinetry finish, building design, fitness center components, pool design, pet amenities, and parking. The apartment is stripped of all unit and community amenities until it is a single dot on the stripped rent trend line with only four walls. This process is performed to determine an amenity package value at each community and arrive at a "stripped rent" for each utilized floor plan.
- Adjusting the Stripped Rent for age, so that it will reflect a rent level typical of a newly constructed property.
- Adjusting the Stripped Rent for premiums and discounts, which are established by using the comparable properties weighted average
 position to the trend line by floor plan type. This methodology implies that when stripped rents are compared, the differences in
 position relative to the trend line reflect location and other non-quantifiable factors such as property management and unit mix.

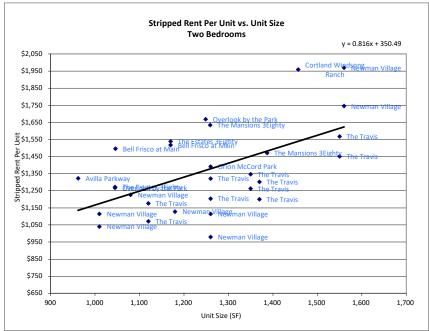
The concluded rents for the subject project reflect Zonda Advisory's assumptions of features/amenities, detailed in this report; the site's location premium or discount; and parking provision. These variables are applied to the subject project to arrive at an indicated mathematical market rent by floor plan.

Stripped Rent: One Bedroom and Two Bedroom Units

Apartment Market Analysis - Rents







One Bedrooms Trend Line:

Slope = 1.0009

Intercept = 41.83

Example: $(1.0009 \times 750 \text{ SF}) + 41.83 \times (1 + 0.0095 \text{ loc adj}) = 800

Two Bedroom Trend Line:

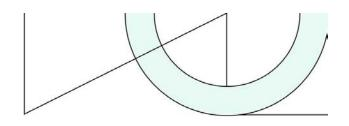
Slope = 0.8160

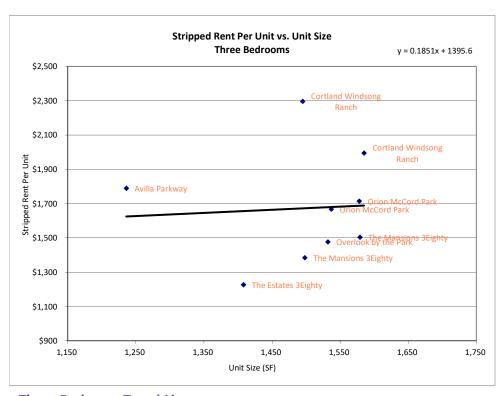
Intercept = 350.49

Example: $(0.8160 \times 1,150 \text{ SF}) + 350.49 \times (1 + 0.0095 \text{ loc adj}) = $1,301$

Stripped Rent: Three Bedroom Units

Apartment Market Analysis - Rents





Three Bedroom Trend Line:

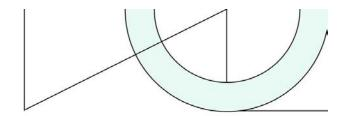
Slope = 0.1851

Intercept = 1,395.65

Example: $(0.1851 \times 1,550 \text{ SF}) + 1,395.65 \times (1 - 0.0095 \text{ loc adj}) = $1,699$

Age Adjustments

Apartment Market Analysis - Rents



Each comparable receives an adjustment so that it will reflect a rent level typical of a newly constructed property. The methodology employed in this analysis is based on a study performed by Marshall & Swift Valuation Service. The premise of this methodology is that depreciation is not linear and that the aging process is minimal at first but accelerates as a property ages and has adjustments along the way as periodic maintenance improvements are made.

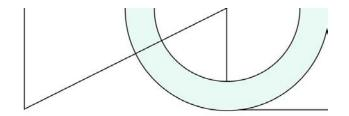
Age Adjustment				
Property Name	Year Built	Effective Year Built	Effective Age Difference to Subject	% Depreciation (50 Years)
Celina Dynavest Apartments I	2024	2024	0	0%
Avilla Parkway	2021	2021	3	1%
The Travis	2020	2020	4	2%
Newman Village	2020	2020	4	2%
Landing at Little Elm	2019	2019	5	3%
The Village at Lakefront	2017	2017	7	4%
Cortland Windsong Ranch	2016	2016	8	5%
Century 380	2016	2016	8	5%
The Estates 3Eighty	2016	2016	8	5%
The Mansions 3Eighty	2016	2016	8	5%
Overlook by the Park	2014	2014	10	6%
Orion McCord Park	2012	2012	12	8%
Bell Frisco at Main	2012	2012	12	8%

Source: Zonda Advisory, Marshall & Swift Valuation Service

While the subject is not yet constructed, using a completion date of 2024 for Phase I is appropriate for this analysis. Rent estimates are presented in July 2021 dollars. After completion, the subject will have an age difference of three years between today and its actual development date. The age adjustments applied in this analysis are based on an economic life of 50 years. When the community is completed, it will be an average of eight years newer than the comparables which equates to an age adjustment of 5% or \$41 per unit (\$0.04 per square foot).

Amenity Package Adjustment

Apartment Market Analysis - Rents



Amenity packages are compared to existing projects in the area, summarized on the table below. A detailed list of amenities for the Subject property is provided on page 57.

Amenity Package Summary					
Project Name	Unit Amenity Value	Community Amenity Value	Total Amenity Package		
Celina Dynafest Apartments I	\$420	\$312	\$733		
Avilla Parkway	\$403	\$748	\$1,153		
Cortland Windsong Ranch	\$433	\$440	\$873		
The Mansions 3Eighty	\$408	\$403	\$813		
Orion McCord Park	\$387	\$352	\$741		
The Travis	\$349	\$282	\$635		
Overlook by the Park	\$358	\$255	\$618		
The Estates 3Eighty	\$383	\$226	\$615		
Newman Village	\$292	\$247	\$547		
Bell Frisco at Main	\$378	\$146	\$535		
Weighted Average	\$402	\$425	\$829		

The comparables indicate amenity package values ranging from \$535 to \$1,153 per unit, with a weighted average of \$829 per unit. The highest amenity packages are set by Avilla Parkway, Cortland Windsong Ranch, and The Mansions 3Eighty.

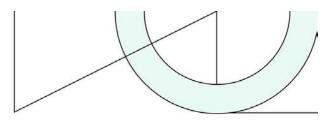
Celina Dynafest Apartments I is recommended to include an amenity package (\$733 per unit or \$0.76 per square foot) that will position the property competitively among the top properties as well as anticipate for future pipeline additions. Recommended featured unit and community amenities include hardwood-like flooring in the entry, kitchen, living and dining rooms, plush carpet in the bedrooms, granite countertops, espresso cabinetry, stainless steel appliances, side-by-side refrigerators, undermount sinks, track lighting, ceiling fans with light in both the living and bedrooms, walk-in closets, business center, conference room, pool table, demonstration kitchen, resident lounge, resort pool, firepit with seating area, gas BBQs, pet grooming area and park, and a fitness center.

Unit Amenity Summary – Competitive Set

Apartment Market Analysis - Rents

The table demonstrates the percentage of the comparables' units that contain the listed amenities. A standard amenity feature is considered a feature that is found in 70% or more of the comparables' units. Unique interior amenities are not to be dismissed, however, as they may reflect new trends.

APARTMENT UNIT	% of Units
Apartment Unit:9-Foot Ceiling	100.0%
Apartment Unit:Washer/Dryer Connection	100.0%
Apartment Unit:Crown Molding	78.9%
Apartment Unit:Outdoor Breezeways	75.4%
Apartment Unit - 2" Blinds	51.1%
Apartment Unit:Standard Patio/Balcony (=<100 sf)	50.9%
Apartment Unit:Oversized Patio/Balcony (>100 sf)	33.2%
Apartment Unit:10-Foot Ceiling	27.8%
Apartment Unit:Enclosed & Air Conditioned Breezeways	21.1%
Apartment Unit:Full Size Washer/Dryer (Front Load & Side/Side)	13.3%
Apartment Unit:Individual Private Entry to Private Front Yard	3.5%
Apartment Unit:French Door to Patio/Balcony	1.9%
TECHNOLOGY	% of Units
Technology:Programmable Thermostat	100.0%
Technology - Prewired for ATT U-Verse	53.0%
Technology:Prewired for High Speed Internet Access	31.3%
FLOORING	% of Units
Flooring:Hardwood Like (Entry)	96.5%
Flooring:Hardwood Like (Kitchen)	75.8%
Flooring:Hardwood Like (Bathroom)	75.8%
Flooring:Hardwood Like (Dining)	70.0%
Flooring:Hardwood Like (Living)	69.1%
Flooring:Upgraded Plush Carpet (Bedroom)	53.7%
'Flooring:Hardwood Like (Bedroom)	52.1%
Flooring:Upgraded Plush Carpet (Living)	30.9%
Flooring:Upgraded Plush Carpet (Dining)	30.0%
Flooring:Ceramic Tile (Bathroom)	24.2%
Flooring:Ceramic Tile (Kitchen)	24.2%
Flooring:Stained Concrete Throughout	12.5%
Flooring:Stained Concrete Throughout	12.5%
Flooring:Ceramic Tile (Entry)	3.5%
COUNTERTOP MATERIAL	% of Units
Countertop Material:Granite (Kitchen)	100.0%
Countertop Material:Granite (Bathroom)	78.9%
Countertop Material:Quartz (Kitchen)	21.1%
Countertop Material:Marble (Bathroom)	21.1%
. ,	

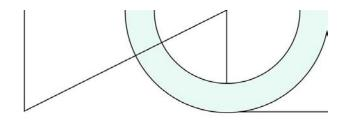


CABINETRY	% of Units
Cabinetry:Espresso (Kitchen)	70.7%
Cabinetry:Espresso (Bath)	70.7%
Cabinetry:White (Kitchen)	25.8%
Cabinetry:White (Bath)	25.8%
Cabinetry:Gray (Kitchen)	3.5%
Cabinetry:Gray (Bath)	3.5%
LIMNG	% of Units
Living:Ceiling Fan	76.2%
Living:42" Flat Screen Television Mounted to Wall	21.1%
Living:Built-in Bookshelves	1.3%
DINING	% of Units
Dining:Pendant or Track Lighting	75.4%
Dining:Painted Accent Wall	3.5%
KITCHEN	% of Units
Kitchen:Microwave	100.0%
Kitchen:Backsplash Ceramic Tile	100.0%
Kitchen:Ceramic Glass Cooktop	100.0%
Kitchen:Counter Seating to Accommodate Bar Stools	82.3%
Kitchen:Stainless Steel Appliances	82.0%
Kitchen:Track Lighting	75.4%
Kitchen:Undercabinet Lighting	65.9%
Kitchen:Undercabinet Lighting	65.9%
Kitchen:Frost Free Refrigerator with Icemaker	59.5%
Kitchen:Undermount Sink	36.3%
	36.3%
Kitchen:Side-by-Side Refrigerator with water dispenser	
Kitchen:Black Appliances	18.0%
Kitchen:Island	16.3%
Kitchen:Backsplash Painted	11.7%
Kitchen:Built-In Computer Desk	5.9%
BATHROOM	% of Units
Bathroom:Ceramic Tile Bath Surround	100.0%
Bathroom:Oval or Soak In Tub	66.7%
Bathroom - Framed Mirrors	42.6%
Bathroom:Jacuzzi Tub	41.4%
Bathroom:Double Vanity	29.3%
Bathroom:Separate Glass Enclosed Shower	23.6%
Bathroom:Curved Shower Curtain Bars	21.1%
Bathroom:Pedestal Sink	0.4%
BEDROOM	% of Units
Bedroom:Ceiling Fan	64.5%
STORAGE	% of Units
Storage:Walk-in Closet	99.0%
Storage:Pantry	75.3%
Storage:Wood rod and shelving in closet instead of wire shelving	65.6%
Storage:Entry Hall Closet	33.5%
Storage:Closet Attached to Unit	18.2%
Storage:Linen Closet	14.0%
•	

Zonda Dynavest Tract – MM Celina Dynavest 3200 LLC

Community Amenity Summary – Competitive Set

Apartment Market Analysis - Rents



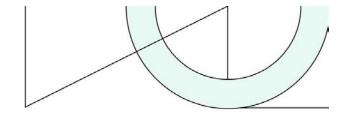
This table demonstrates the percentage of the comparables' units that have access to the listed community amenities. A standard amenity feature is considered a feature that is accessible to 70% or more of the comparables' units. Unique community amenities are not to be dismissed, however, as they may reflect new trends.

COMPLEX AMENITIES	% of Units
Complex Design:Elevators	60.1%
Complex Design:Podium or Wrap	21.1%
Complex Design:Two Story Unit/Townhome	2.9%
Complex Design - Product Type SFR	3.5%
CLUBHOUSE AMENITIES	% of Units
Community Amenities:Tanning Bed	100.0%
Clubhouse Amenities:Coffee Bar with Free Coffee	96.5%
Clubhouse Amenities:Resident Lounge with Televisions	78.9%
Clubhouse Amenities:Cooking Demonstration Kitchen	63.7%
Clubhouse Amenities:Pool Table	50.0%
Community Amenities:Mystic Tanning Bed	40.2%
Community Amenities:Poker Room	9.8%
FITNESS CENTER	% of Units
Fitness Center:Weight machines	96.5%
Fitness Center:Free Weights	96.5%
Fitness Center:Personal fitness trainer/organized classes	96.5%
Fitness Center:Massage services	37.6%
Fitness Center:Cross Fit Equipment	21.1%
Fitness Center:Spa like sanctuary with mineral pool, cold plunge	9.8%
SECURITY FEATURES	% of Units
Security Features:Building Security Cameras	75.4%
Security Features:Gated Community Access	21.1%

RESORT AMENITIES	% of Units
Resort Amenities:Jacuzzi	88.3%
Resort Amenities:Outdoor Firepit with Seating Area	40.2%
Resort Amenities:Public Hike/Bike/Jogging Trail	31.3%
Resort Amenities:Saltwater Pool	26.6%
Resort Amenities:Gas BBQ and Island Counter	24.6%
Resort Amenities:Putting Green	21.1%
Resort Amenities:Heated Swimming Pool	9.8%
Resort Amenities:Catch & Release Fishing Pond	9.8%
Resort Amenities:Outdoor Fireplace with Seating Area	3.5%
CHILDREN AMENITIES	% of Units
Children Amenities:Splash Fountain Park	39.5%
Children Amenities - Misc. 1	13.6%
PET AMENITIES	% of Units
Pet Amenities:Pet park	50.1%
SERVICES	% of Units
Services - Misc. 3	46.4%
Services:Trolly or Train Line	23.4%
Services:On-site retail	3.5%
TRASH	% of Units
Trash:Resident Recycling Program	21.1%
Trash:Trash Chutes	9.8%
PARKING	% of Units
Parking:Multilevel Parking Garage	36.4%
Parking:Bike Racks	26.2%
Parking:Bicycle Repair Room	21.1%
Parking:Underground Parking Garage	21.1%
Parking:Shared Zip Cars	11.3%

Location Adjustments

Apartment Market Analysis - Rents



Location premiums and discounts were established using the comparable properties weighted average position to the trendline by floor plan type. This methodology implies that when stripped rents are compared, the differences in position relative to the trend line reflect location and other non-quantifiable factors such as property management, unit mix, floorplan offerings, and product type.

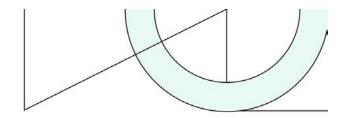
A series of variables was analyzed to properly determine the magnitude, if any, of a location adjustment. Factors such as proximity, average household income, traffic count, amenity package, Walk Score, and difference in rent for each unit type in each project to the trendlines shown earlier in this section were all considered.

Location Adjustment Analysis								
	Distance from	Average		Amenity	Walk	Walkscore	Weighted Average	Calculated
Property Name by Market Area	Subject (Miles)	Income 1/2 Mile	Traffic Count	Package	Score	Index	Distance to Trend	Location Adjustment
Celina Dynafest Apartments I	0.0	\$191,671	2,006	\$733	0	0.00	N/A	0.95%
Celina								<u>†</u>
Avilla Parkway	7.9	\$191,616	4,597	\$1,153	0	0.00	4%	
Savannah/U.S. 380 Comparables								
Cortland Windsong Ranch	14.2	\$141,900	4,992	\$873	21	1.23	21.2%	
The Travis	15.2	\$162,394	17,322	\$635	14	0.82	-0.5%	
The Mansions 3Eighty	15.8	\$123,612	46,854	\$813	20	1.17	-6.8%	
The Estates 3Eighty	16.1	\$120,647	46,854	\$615	26	1.53	11.4%	
Little Elm/Frisco/FM 423 Comparables								
Newman Village	16.1	\$175,844	6,365	\$547	8	0.47	-1.7%	
Orion McCord Park	18.7	\$122,457	35,429	\$741	20	1.17	-1.6%	
Overlook by the Park	19.2	\$134,544	44,620	\$618	31	1.82	5.0%	
Bell Frisco at Main	20.1	\$165,063	44,620	\$535	30	1.76	20.3%	

The comparables have premiums/discounts to the trend line ranging from -6.8% to 21.2%. All of the comparables have weak Walk Scores, which is typical for more rural or suburban areas. Average household incomes range from \$120,647 to \$191,616. Traffic counts at the comparables vary from 4,597 to 46,854 vehicles per day. Zonda Advisory elected to give the subject a location adjustment based on the weighted average distance to trend of the closest four comparables. The location adjustment of 0.9% results in a base increase of \$10 per month or \$0.01 per square foot. The location premium assumes that the Dallas North Tollway's extension (Phase 4A extends FM 428 north to the Grayson County line) is built by 2024. The weighted average distance to trend of all of the comparables is 4.8%.

Subject Property Indicated Effective Rent – Phase I

Apartment Market Analysis - Rents



Zonda Advisory adjusted for age, amenities, size, and location. Using the data presented in the trend line, the estimated "stripped" rent for each Subject unit was derived by the following formula: Predicted Stripped Rent per Unit = Slope x Unit Size + Intercept x (1 + Location Adjustment)

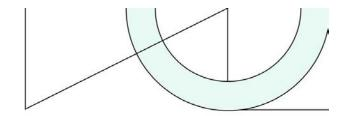
After estimating the "stripped" rent for each of the Subject's floor plans, the values associated with the recommended amenities (illustrated on the following page) were added to the "stripped" rent estimate to arrive at an indicated market rent. All rental rates are stated in July 2021 dollars.

Zonda Advisory Recommended Rents - Celina Dynavest Apartments I								
Unit Type	Units	% of Mix	Size (SF)	Per Unit Adjusted "Stripped" Rent	Per Unit Total Amenities	Base Rent	All In Rent	PSF
1BR/1BA	45	15.0%	650	\$699	\$713	\$1,412	\$1,412	\$2.17
1BR/1BA	65	21.7%	750	\$800	\$713	\$1,513	\$1,513	\$2.02
1BR/1BA	40	13.3%	825	\$876	\$713	\$1,588	\$1,588	\$1.93
1BR/1BA	25	8.3%	925	\$977	\$708	\$1,684	\$1,684	\$1.82
2BR/2BA	25	8.3%	1,050	\$1,219	\$747	\$1,965	\$1,965	\$1.87
2BR/2BA	35	11.7%	1,150	\$1,301	\$747	\$2,048	\$2,048	\$1.78
2BR/2BA	30	10.0%	1,250	\$1,383	\$773	\$2,156	\$2,156	\$1.72
2BR/2BA	15	5.0%	1,350	\$1,466	\$773	\$2,238	\$2,238	\$1.66
3BR/2BA	10	3.3%	1,425	\$1,675	\$773	\$2,448	\$2,448	\$1.72
3BR/2.5BA	10	3.3%	1,550	\$1,699	\$798	\$2,496	\$2,496	\$1.61
Total/Average	300	100.0%	960	\$1,054	\$733	\$1,787	\$1,787	\$1.86

Zonda Advisory recommends rents include surface parking on a first come, first serve basis. Zonda Advisory recommends offering assigned covered parking and detached garages as additional parking options for monthly premiums of \$35 and \$125, respectively.

Subject Property Indicated Effective Rent – Phase II

Apartment Market Analysis - Rents



Zonda Advisory adjusted for age, amenities, size, and location. Using the data presented in the trend line, the estimated "stripped" rent for each Subject unit was derived by the following formula: Predicted Stripped Rent per Unit = Slope x Unit Size + Intercept x (1 + Location Adjustment)

After estimating the "stripped" rent for each of the Subject's floor plans, the values associated with the recommended amenities (illustrated on the following page) were added to the "stripped" rent estimate to arrive at an indicated market rent. All rental rates are stated in July 2021 dollars.

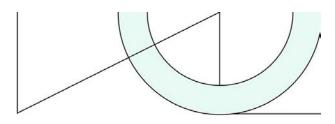
Zonda Advisory Recommended Rents - Celina Dynavest Apartments II								
Unit Type	Units	% of Mix	Size (SF)	Per Unit Adjusted "Stripped" Ren	Per Unit Total Amenities	Base Rent	All In Rent	PSF
1BR/1BA	50	16.7%	625	\$682	\$713	\$1,395	\$1,395	\$2.23
1BR/1BA	70	23.3%	725	\$783	\$713	\$1,496	\$1,496	\$2.06
1BR/1BA	35	11.7%	800	\$859	\$713	\$1,572	\$1,572	\$1.97
1BR/1BA	30	10.0%	900	\$961	\$708	\$1,669	\$1,669	\$1.85
2BR/2BA	20	6.7%	1,025	\$1,213	\$747	\$1,960	\$1,960	\$1.91
2BR/2BA	30	10.0%	1,125	\$1,295	\$747	\$2,042	\$2,042	\$1.81
2BR/2BA	35	11.7%	1,225	\$1,377	\$773	\$2,150	\$2,150	\$1.75
2BR/2BA	15	5.0%	1,325	\$1,459	\$773	\$2,232	\$2,232	\$1.68
3BR/2BA	10	3.3%	1,400	\$1,693	\$773	\$2,466	\$2,466	\$1.76
3BR/2.5BATH	5	1.7%	1,575	\$1,722	\$798	\$2,520	\$2,520	\$1.60
Total/Average	300	100.0%	920	\$1,022	\$732	\$1,753	\$1,753	\$1.91

Zonda Advisory recommends rents include surface parking on a first come, first serve basis. Zonda Advisory recommends offering assigned covered parking and detached garages as additional parking options for monthly premiums of \$35 and \$125, respectively.

Subject Property Recommended Amenities

Apartment Market Analysis - Rents

UNIT AMENITIES	% of Units	\$ Value
Apartment Unit:9-Foot Ceiling	100%	\$10
Apartment Unit:Standard Patio/Balcony (=<100 sf)	100%	\$12
Apartment Unit:Washer/Dryer Connection	100%	\$13
Apartment Unit:Full Size Washer/Dryer (Front Load & Side/Side)	42%	\$23
Apartment Unit:Full Size Washer/Dryer (Stackable)	58%	\$11
Apartment Unit:Outdoor Breezeways	100%	\$6
Technology:Programmable Thermostat	100%	\$17
Technology:Prewired for High Speed Internet Access	100%	\$18
Flooring:Hardwood Like (Entry)	100%	\$2
Flooring:Hardwood Like (Living)	100%	\$7
Flooring:Hardwood Like (Dining)	100%	\$4
Flooring:Engineered Hardwood (Kitchen)	100%	\$9
Flooring:Hardwood Like (Kitchen)	100%	\$3
Flooring:Hardwood Like (Bathroom)	100%	\$3
Flooring:Upgraded Plush Carpet (Bedroom)	100%	\$10
Countertop Material:Granite (Kitchen)	100%	\$18
Countertop Material:Granite (Bathroom)	100%	\$8
Cabinetry:Espresso (Kitchen)	100%	\$17
Cabinetry:Espresso (Bath)	100%	\$8
Living:Ceiling Fan	100%	\$12
Kitchen:Backsplash Ceramic Tile	100%	\$9
Kitchen:Side-by-Side Refrigerator with water dispenser	100%	\$12
Kitchen:Undercabinet Lighting	100%	\$7
Kitchen:Undermount Sink	100%	\$17
Kitchen:Microwave	100%	\$16
Kitchen:Track Lighting	100%	\$13
Kitchen:Island	50%	\$12
Kitchen:Counter Seating to Accommodate Bar Stools	50%	\$17
Kitchen:Ceramic Glass Cooktop	100%	\$13
Bathroom:Ceramic Tile Bath Surround	100%	\$8
Bathroom:Double Vanity	42%	\$12
Bathroom:Oval or Soak In Tub	42%	\$15
Bathroom:Separate Glass Enclosed Shower	100%	\$14
Bathroom - Framed Mirrors	100%	\$11
Bathroom:Half Bath	3%	\$25
Bedroom:Ceiling Fan	100%	\$11
Storage:Entry Hall Closet	100%	\$11
Storage:Pantry	100%	\$15
Storage:Linen Closet	100%	\$14
Storage:Walk-in Closet	122%	\$26



COMMUNITY AMENITIES	% of Units	\$ Value
Clubhouse Amenities:Business Center / Internet café	100%	\$7
Clubhouse Amenities:Conference Room	100%	\$8
Clubhouse Amenities:Coffee Bar with Free Coffee	100%	\$15
Clubhouse Amenities:Cooking Demonstration Kitchen	100%	\$4
Clubhouse Amenities:Pool Table	100%	\$7
Clubhouse Amenities:Shuffle Board	100%	\$5
Clubhouse Amenities:Resident Lounge with Televisions	100%	\$7
Community Amenities:WiFi in Common Areas & Pool	100%	\$26
Fitness Center:Cardio equipment	100%	\$15
Fitness Center:Weight machines	100%	\$14
Fitness Center:Free Weights	100%	\$8
Fitness Center:Indoor exercise studio	100%	\$10
Fitness Center:Spin Bikes	100%	\$9
Security Features:Gated Community Access	100%	\$12
Resort Amenities:Resort Pool	100%	\$14
Resort Amenities:Outdoor Firepit with Seating Area	100%	\$9
Resort Amenities:Gas BBQ and Island Counter	100%	\$8
Resort Amenities:Jacuzzi	100%	\$27
Resort Amenities:Private Hike/Bike/Jogging Trail	100%	\$10
Children Amenities:Playground	100%	\$8
Pet Amenities:Grooming Area/Dog Wash	100%	\$21
Pet Amenities:Pet park	100%	\$18
Services:Parcel Notification TV in Mailroom	100%	\$10
Services:Parcel Locker	100%	\$17
Trash:Resident Recycling Program	100%	\$17
Parking:Bike Storage	100%	\$6
Total Amenity Package		\$733

- This amenity package is preliminary and is subject to change.
- Amenity values are based on Zonda Advisory's research with apartment dwellers across the United States.
- Depending on the size and layout of a given unit, the level and type of amenity will vary. For instance, a smaller unit type may not have a double vanity.

Parking Comparison

Apartment Market Analysis - Rents

A summary of the parking options at each comparable property is presented in the table. The majority of the comparables offer surface parking on a first come, first served basis. The Estates 3Eighty and Overlook by the Park offer carports (one per unit) included in the monthly rents. The Travis and Newman Village offer one parking space per bed in a multilevel garage included in rents. Three comparables have attached garages in select units included in the monthly rent. Overlook by the Park offers detached garages for an additional fee at \$125 per month. The Travis offers additional parking spaces in its multilevel garage for \$25 per month. Carports are offered at four properties for fees ranging from \$25 to \$40 per month.

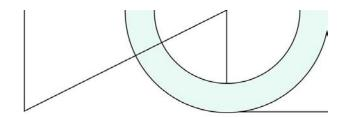
Rental Comparison							
	Pa	rking Options In	cluded in Rent		Additio	onal Parking Options	;
Property Name	Surface	Carport	Multilevel Parking Garage	Unit Attached Garage	Detached Garage	Multilevel Parking Garage	Carport
Avilla Parkway	First Come, First Served	-	-	-	-	-	\$25/mo
Cortland Windsong Ranch	First Come, First Served	-	-	Select Units	-	-	-
The Travis	-	_	One Per Bed	-	-	\$25/mo.	-
The Mansions 3Eighty	First Come, First Served	_	-	Select Units	-	-	_
The Estates 3Eighty	First Come, First Served	One Per Unit	-	-	-	-	-
Newman Village	-	-	One Per Bed	-	-	-	-
Orion McCord Park	First Come, First Served	_	-	Select Units	-	-	_
Overlook by the Park	First Come, First Served	One Per Unit	-	-	\$125/mo.	-	\$40/mo
Bell Frisco at Main	First Come, First Served	-	-		-	-	\$30/mo

Celina Dynavest Apartments I will offer parking in a surface lot on a first come, first served basis. Zonda Advisory recommends charging a monthly premium of \$35 for assigned covered parking and also offering detached garages for \$125 per moth. Zonda Advisory determined additional parking pricing based on the offerings at the comparables.

Zonda Dynavest Tract – MM Celina Dynavest 3200 LLC

Rent Escalator

Apartment Market Analysis - Rents



Zonda Advisory forecasts rent will equal \$2.04 by 1Q 2024 when Celina Dynavest Apartments I opens. Today's rent is grown by 9.7% as calculated by Zonda Advisory's Supply and Demand model. Phase II rents are projected to grow 15.0% to an opening rent of \$2.19 by 1Q 2026.

Celina Dynavest Apartments I						
		Today's Rents	Initial Occupancy Rent			
		July 2021	Mar. 2024			
	Size	All In Rent Per	Compounded Growth			
Unit Type	SF	Unit	9.7%			
1BR/1BA	650	\$1,412	\$1,549			
1BR/1BA	750	\$1,513	\$1,659			
1BR/1BA	825	\$1,588	\$1,743			
1BR/1BA	925	\$1,684	\$1,848			
2BR/2BA	1,050	\$1,965	\$2,156			
2BR/2BA	1,150	\$2,048	\$2,246			
2BR/2BA	1,250	\$2,156	\$2,365			
2BR/2BA	1,350	\$2,238	\$2,456			
3BR/2BA	1,350	\$2,448	\$2,685			
3BR/2.5BA	1,550	\$2,496	\$2,738			
Total/Average	960	\$1,787	\$1,960			
Rent PSF		\$1.86	\$2.04			

Celina Dynavest Apartments II						
			Initial Occupancy Rent Jan. 2026			
	Size	All In Rent Per	Compounded Growth			
Unit Type	SF	Unit	15.0%			
1BR/1BA	625	\$1,395	\$1,604			
1BR/1BA	725	\$1,496	\$1,721			
1BR/1BA	800	\$1,572	\$1,808			
1BR/1BA	900	\$1,669	\$1,919			
2BR/2BA	1,025	\$1,960	\$2,253			
2BR/2BA	1,125	\$2,042	\$2,348			
2BR/2BA	1,225	\$2,150	\$2,472			
2BR/2BA	1,325	\$2,232	\$2,566			
3BR/2BA	1,325	\$2,466	\$2,835			
3BR/2.5BA TH	1,575	\$2,520	\$2,897			
Total/Average Rent PSF	920	\$1,753 \$1.91	\$2,016 \$2.19			

Unit Mix Analysis – Market Overall and Subject Recommendation Apartment Market Analysis - Unit Mix

Comparables Unit Mix			
Floorplan Type	# Units	% of Mix	Wtd. Avg. Unit Size (SF)
1BR/1BA	1,854	60.5%	736
1BR/1.5BA	13	0.4%	1,188
2BR/1BA	72	2.3%	1,131
2BR/2BA	725	23.7%	1,225
3BR/2BA	251	8.2%	1,453
3BR/3BA	24	0.8%	1,408
4BR/4BA	48	1.6%	1,797
4BR/3BA Townhome	77	2.5%	1,913
Totals/Wtd. Averages	3,064	100.0%	973

The unit mix analysis consists of analyzing the current offerings at the comparables. Zonda Advisory surveyed nine comparable properties (3,064 units) in June 2021. Overall, the properties offer 60.9% one bedrooms, 26.0% two bedrooms, 9.0% three bedrooms, and 4.1% four bedrooms, which results in a weighted average unit size of 973 square feet.

Zonda Advisory Recommended Unit Mix - Phase I								
Unit Type	# Units	% of Mix	Unit Size (SF)	% of Total by No. Beds	Wtd. Avg. Unit Size (SF) by No. Beds			
1BR/1BA	45	15.0%	650					
1BR/1BA	65	21.7%	750					
1BR/1BA	40	13.3%	825					
1BR/1BA	25	8.3%	925	58.3%	766			
2BR/2BA	25	8.3%	1,050					
2BR/2BA	35	11.7%	1,150					
2BR/2BA	30	10.0%	1,250					
2BR/2BA	15	5.0%	1,350	35.0%	1,183			
3BR/2BA	10	3.3%	1,425					
3BR/2.5BA	10	3.3%	1,550	6.7%	1,488			
Total/Wtd. Avg.	300	100.0%	960	100.0%	960			

The recommended unit mix for Phase I is weighted as follows: one-bedrooms at 58.3%, two-bedrooms at 35.0%, and three bedrooms at 6.7%. The unit mix for the Subject results in a weighted average unit size of 960 square feet. The weighted average square footage of the one-bedroom units is 766 square feet compared to 744 square feet at the comparables.

Targeted Bedroom Unit Distribution Comparison

Apartment Market Analysis - Unit Mix

The comparables are weighted most heavily towards one bedrooms (60.9%), followed by two bedrooms (26.0%), three bedrooms (9.0%), and four bedrooms (4.1%). Newman Village offers the highest percentage of one bedrooms (92.7%). The largest percentage of two bedrooms is at Cortland Windsong Ranch (40%). Avilla Parkway has the largest percentage of three bedroom units (34.3%); while Orion McCord Park offers the largest percentage of four bedrooms (10.1%).

Comparables Unit Mix Analysis																		
	Year Built	Total	Average	To	otal % of N	Лiх			Average	Size		Ave	rage Rent	PSF		Total S	oread	
Property Name	or Renovated	Units	Unit Size	1 Beds	2 Beds	3 Beds	4 Beds	1 Beds	2 Beds	3 Beds	4 Beds	1 Beds	2 Beds	3 Beds	4 Beds	1 to 2 Beds	2 to 3 Beds	3 to 4 Beds
Celina Dynavest Apartments I	2024	300	960	58.3%	35.0%	6.7%	0.0%	766	1,183	1,488	-	\$1.99	\$1.76	\$1.66	-	-\$0.23	-\$0.10	-
Celina Dynavest Apartments II	2026	300	920	61.7%	33.3%	5.0%	0.0%	741	1,170	1,458	-	\$2.04	\$1.79	\$1.70	-	-\$0.25	-\$0.34	-
Avilla Parkway	2021	108	965	27.8%	38.0%	34.3%	-	635	962	1,236	-	\$2.38	\$2.36	\$2.18	-	(\$0.01)	(\$0.19)	-
The Travis	2020	345	904	67.8%	32.2%	-	-	724	1,285	-	-	\$1.91	\$1.50	-	-	(\$0.42)	-	-
Newman Village	2020	300	752	92.7%	7.3%	-	-	714	1,221	-	-	\$1.80	\$1.47	-	-	(\$0.33)	-	-
Cortland Windsong Ranch	2016	300	1,174	40.0%	40.0%	20.0%	-	849	1,315	1,540	-	\$2.03	\$1.95	\$1.90	-	(\$0.08)	(\$0.05)	-
The Mansions 3Eighty	2016	431	1,078	59.4%	23.2%	9.3%	8.1%	819	1,265	1,539	1,917	\$1.80	\$1.72	\$1.56	\$1.64	(\$0.08)	(\$0.16)	\$0.07
The Estates 3Eighty	2016	420	880	68.6%	20.0%	5.7%	5.7%	691	1,134	1,408	1,743	\$1.89	\$1.69	\$1.35	\$1.51	(\$0.20)	(\$0.34)	\$0.16
Overlook by the Park	2014	384	959	62.2%	25.3%	6.3%	6.3%	722	1,182	1,532	1,850	\$1.84	\$1.78	\$1.36	\$1.18	(\$0.07)	(\$0.42)	(\$0.18)
Orion McCord Park	2012	416	1,120	49.5%	30.3%	10.1%	10.1%	785	1,258	1,558	1,910	\$1.83	\$1.60	\$1.63	\$1.58	(\$0.23)	\$0.02	(\$0.05)
Bell Frisco at Main	2012	360	887	60.0%	26.7%	13.3%	-	689	1,124	1,309	-	\$1.94	\$1.75	\$1.70	-	(\$0.20)	(\$0.04)	-
Average	2016	340	973	60.9%	26.0%	9.0%	4.1%	739	1,216	1,449	1,868	\$1.88	\$1.74	\$1.72	\$1.51	(\$0.37)	(\$0.16)	(\$0.23)

The Unit Type Spread is an indicator of how units are performing against each other within a property and can provide a benchmark for the optimum mix. A general rule of thumb indicates that the one to two bedroom spreads should fall within -\$0.15 to -\$0.25. A greater negative spread indicates that one bedrooms may be outperforming two bedrooms and a lower negative spread is an indication that two bedrooms may be more desirable. The overall average spread equals -\$0.37, which indicates that the one bedrooms are performing well. Three bedroom spreads can vary due to the amount and size of offerings, but typically spreads should fall within -\$0.15 to +\$0.15. The overall spread is -0.16. The two bedrooms are outperforming the three bedroom units in four of the properties; while three bedrooms are doing well in three properties.

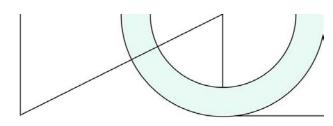
The recommended unit mix for Celina Dynavest Apartments I is weighted heavily towards one bedrooms (58.3%), followed by two bedrooms (35.0%), and three bedrooms (6.7%); while Phase II will consist of 61.7% one bedrooms, 33.3% two bedrooms, and 5.0% three bedrooms.

Inventory by Unit Type and Size

Apartment Market Analysis - Unit Mix

Zonda Advisory considered the impact the subject's units would have on the existing comparable inventory by unit size to identify the biggest risks of oversupplying the market within a certain offering.

Staying in the proven size ranges by the competitive set mitigates risk of market reaction to this new property and should help absorption during stabilization.



Highly concentrated floorplan size ranges are as follows:

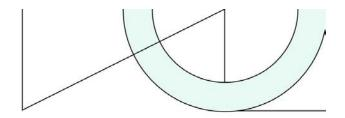
- 24.8% One-bedroom units, 700-799 square feet
- 14.8% One-bedroom units, 600-699 square feet
- 8.6% One-bedroom units, 800-899 square feet
- 7.1% One-bedroom units, 900-999 square feet
- 7.1% Two-bedroom units, 1,100-1,199 square feet

Comparables Unit	Mix Analysis						Recommend	ed Subject Uni	t Mix
Unit Size (SF)	# Units	% of Bedrooms	Wtd. Avg. Size (SF)	% of all units	Effective Rent	Effective Rent PSF	# Subject Units	% Subject Units	Subject's % of Market Inventory
One Bedroom Floo	orplans								
500-599	159	8.5%	560	5.2%	\$1,135	\$2.03			
600-699	452	24.2%	653	14.8%	\$1,330	\$2.04	45	15.0%	9.1%
700-799	761	40.8%	740	24.8%	\$1,355	\$1.83	65	21.7%	7.9%
800-899	264	14.1%	817	8.6%	\$1,480	\$1.81	40	13.3%	13.2%
900-999	218	11.7%	925	7.1%	\$1,659	\$1.79	25	8.3%	10.3%
1,000-1,099	4	0.2%	1,060	0.1%	\$1,805	\$1.70			
1,200-1,299	9	0.5%	1,246	0.3%	\$1,980	\$1.59			
Two Bedroom Floo	rplans								
900-999	41	5.1%	962	1.3%	\$2,274	\$2.36			
1,000-1,099	134	16.8%	1,055	4.4%	\$1,846	\$1.75	25	8.3%	15.7%
1,100-1,199	207	26.0%	1,164	6.8%	\$1,865	\$1.60	35	11.7%	14.5%
1,200-1,299	218	27.4%	1,260	7.1%	\$2,213	\$1.76	30	10.0%	12.1%
1,300-1,399	161	20.2%	1,367	5.3%	\$2,298	\$1.68	15	5.0%	8.5%
1,400-1,499	30	3.8%	1,457	1.0%	\$2,864	\$1.97			
1,500-1,599	6	0.8%	1,555	0.2%	\$2,341	\$1.51			
Three Bedroom Flo	oorplans								
1,200-1,299	37	13.5%	1,236	1.2%	\$2,690	\$2.18			
1,300-1,399	48	17.5%	1,309	1.6%	\$2,230	\$1.70			
1,400-1,499	74	26.9%	1,468	2.4%	\$2,466	\$1.68	10	3.3%	11.9%
1,500-1,599	116	42.2%	1,563	3.8%	\$2,511	\$1.61	10	3.3%	7.9%
Four Bedroom Floo	orplans								
1,700-1,799	24	19.2%	1,743	0.8%	\$2,637	\$1.51			
1,800-1,899	24	19.2%	1,850	0.8%	\$2,186	\$1.18			
1,900-1,999	77	61.6%	1,913	2.5%	\$3.075	\$1.61			

The largest risk to the existing inventory is in the 1,000-1,099 square foot two-bedroom units; however, the subject's floor plans in this square foot range will only increase the supply by 15.7%. Floor plans that present a significant increase in market inventory but make up a low portion of the subject property's unit mix generally pose less risk.

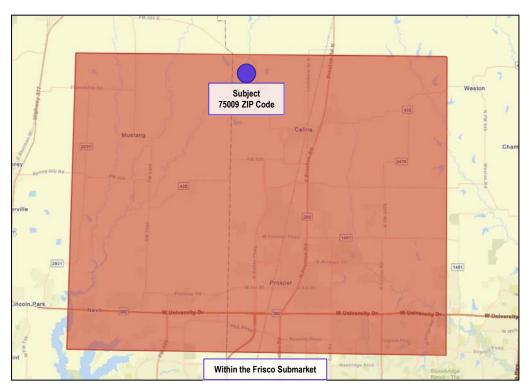
Supply and Demand Assumptions

Apartment Market Analysis - Supply & Demand



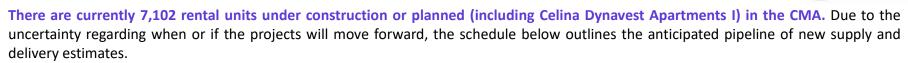
This section addresses historical and forecast data used to develop a supply and demand model. Supply is based on third party market data, local developers, planning and zoning departments, and other market participants. Demand data is derived using third party historical time series including economic data for the Dallas-Plano-Irving, TX Metropolitan Division Area (MDA) as reported by Moody's Analytics, the Bureau of Labor Statistics, and Zonda Advisory. **Economic forecasts are provided by Moody Analytics and include the impact of Covid-19.** Market and submarket multifamily data is provided by RealPage and independent research performed by Zonda Advisory.

Below is a map of the geography Advisory used for the supply and demand analysis. Due to the large size of the Frisco submarket and the location of the subject site, Zonda Advisory has selected a smaller CMA. The CMA is within the Frisco submarket as defined by RealPage with the subject located in the northwest part of 75009 ZIP code.



CMA Rental Pipeline Summary

Apartment Market Analysis - Supply & Demand



Advisory's assumptions are outline as follows:

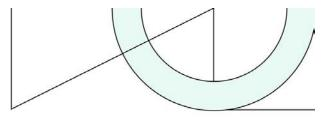
- 2021 80% of the identified pipeline in 2021;
- 2022 20% of the identified pipeline in 2021and 70% of the identified pipeline in 2022;
- 2023 30% of the identified pipeline in 2022 and 50% of the identified pipeline for 2023;
- 2024 20% of the identified pipeline for 2023 and 50% of the identified pipeline for 2024;
- 2025 20% of the pipeline for 2024 and 25% of the pipeline for 2025.

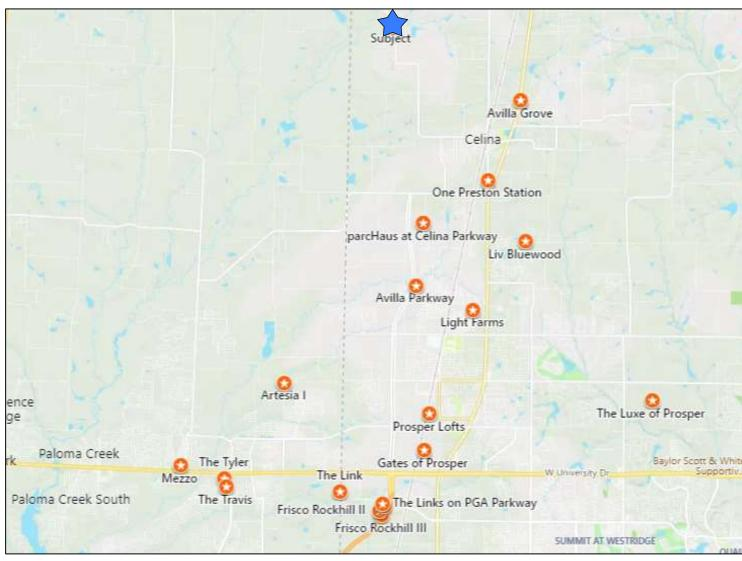
The annual delivery count will average 887 units per year through 2025. The forecast accounts for 62.5% of the pipeline through 2025.

Project Name	Stories	Status	Estimated Completion Date	# of Units	Distance to Subject (miles)	Location	Developer
Avilla Parkway	1	Under Construction	4Q21	108	7.9	3420 S Dallas Pwky., Celina, TX 75078	NexMetro Communities
The Luxe of Prosper	1	Under Construction	4Q21	230	13.6	8097 CR 124, Mckinney, TX 75071	W3 Luxury Living
The Travis	4	Completed	2Q21	345	15.2	900 Gordon Heights, Frisco, TX 75068	Westwood Residential
Total in 2021				683			
Avilla Grove	1	Under Construction	4Q22	200	6.4	1010 Preston Rd., Celina, TX 75009	NexMetro Communities
Liv Bluewood	3	Under Construction	4Q22	272	7.3	Choate Pkwy & Kinship Pkwy., Celina, TX 75009	LIV Development
Artesia I	3	Under Construction	4Q22	200	11.8	S. Teel Pkwy & Prosper Rd., Prosper, TX 75078	American Equity Partners
The Links on PGA Parkway	4	Under Construction	2Q22	375	12.4	15950 Paramount Way., Frisco, TX 75033	The Carbon Companies
Mezzo	3	Under Construction	2Q22	378	15.2	703 FM 1385, Aubrey, TX 76227	ZOM Living
Total in 2022				1,425			
Light Farms	2	Under Construction	1Q23	180		Starlight Creek Dr., Celina, TX 75009	BBLiving/Toll Brothers
One Preston Station	3	Planned	4Q23	240	5.2	1123 S. Oklahoma Dr., Celina, TX 75009	J Street Companies
parcHAUS at Celina Parkway	2	Planned	4Q23	181	5.6	5555 Co Rd 52, Celina, TX 75009	Providence Realty Advisors
Prosper Lofts	3	Planned	4Q23	319	11.5	408 W 5th St, Prosper, TX 75078	LIV Development
The Tyler	4	Planned	4Q23	283	15.1	Doe Creek Rd & E US 380, Frisco, TX 75068	Westwood Residential
Total in 2023				1,203			
Subject	N/A	Planned	2024	300	N/A	17838 W FM 455, Celina, TX 75009	MM Celina Dynavest 3,200 LLC
Gates of Prosper	5	Planned	2024	350	11.7	US-380 & Preston Rd., Prosper, TX 75078	Lincoln Property
Frisco Rockhill II	4	Planned	2024	293	12.6	Pleasant Ridge Way & Community Way, Frisco, TX 75033	The Carbon Companies
Frisco Rockhill III	4	Planned	2024	252	12.7	Pleasant Ridge Way & Community Way, Frisco, TX 75033	The Carbon Companies
Total in 2024				1,195			
Frisco Rockhill IV	4	Planned	2025	390	12.5	PGA Pkwy & Pleasant Ridge Way, Frisco, TX 75033	The Carbon Companies
The Link	7	Planned	2025	2,206	13.6	Legacy Dr & PGA Pkwy., Frisco, TX 75034	Stillwater Capital
Total in 2025				2,596			
Total				7,102			

CMA Rental Pipeline Map

Apartment Market Analysis - Supply & Demand

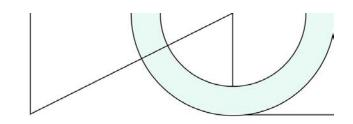




CMA Rentable Stock

Apartment Market Analysis - Supply & Demand

Rentable Stock			
Year	Rentable Stock (Units)	Net Change Completitions (Units)	% Change in Rentable Stock
2011	1,830	0	0.0%
2012	1,830	0	0.0%
2013	1,830	0	0.0%
2014	2,041	211	11.5%
2015	2,041	0	0.0%
2016	2,893	852	41.7%
2017	3,973	1,080	37.3%
2018	4,357	384	9.7%
2019	4,357	0	0.0%
2020	4,657	300	6.9%
2021	5,203	546	11.7%
2022	6,338	1,134	21.8%
2023	7,367	1,029	16.2%
2024	8,205	838	11.4%
2025	9,093	888	10.8%



The table presents the rentable inventory for the CMA from 2011 to 2020 and Zonda Advisory's new supply forecast for 2021 to 2025.

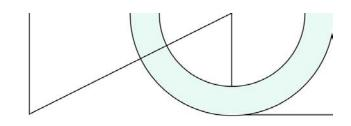
The peak in completions occurred in 2017 with 1,080 units. There were no completions in 2011, 2012, 2013, 2015, and 2019. The past five years have averaged 523 net completions per year (228 per year in the past three).

While there were minimal completions in the period from 2011 to 2015, completions ramped in 2016. Zonda Advisory forecasts an average annual supply of 887 units or 14.4% growth in rentable stock through 2025. The methodology is above the historical average as well as the previous five years.

Forecast Methodology

Apartment Market Analysis - Supply & Demand





To determine CMA demand growth going forward, the relationship between the change in the occupied stock (demand growth) in the CMA and several other factors were analyzed as follows:

- Annual employment growth rates were provided by the Bureau of Labor Statistics. Average annual occupancy was utilized in the calculations.
- Zonda Advisory determined that two variables had the best correlation with CMA demand growth: change in unemployment rate, and the CMA's share of available units (existing + new) as a percentage of the CMA's inventory.
- A multivariate regression model was used to devise the equation as follows:

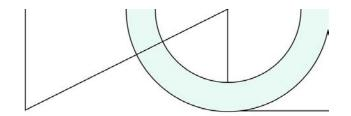
CMA Demand Growth =

[(Change in Unemployment Rate * -0.005847) + (Available Unit % to Stock * -0.043295] + 0.945365

- An estimate of annual CMA demand growth is obtained by multiplying the forecast unemployment rate by the calculated annual growth factors. The model's projected demand growth averages 14.1% per year, which is higher than the historical average of 10.8%. The historic high for demand growth was set in 2016 at 38.7% followed by 2017 at 38.2%.
- Zonda Advisory's projections are in line with the expected employment growth and supply of new deliveries over the next five years.

CMA Forecast

Apartment Market Analysis - Supply & Demand

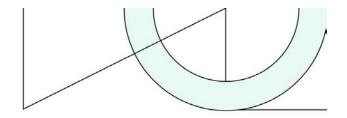


The CMA rent growth is forecast to average 3.2% with occupancy averaging 94.2% between 2021 and 2025. Both job growth and rent growth are predicted to outpace that of the previous five years. After an uptick in 2016, vacancy has decreased in the recent four years; however due to projected pipeline, vacancy is expected to slightly increase from 2022 to 2025. The model depicts the CMA as impacted by job growth combined with new supply.

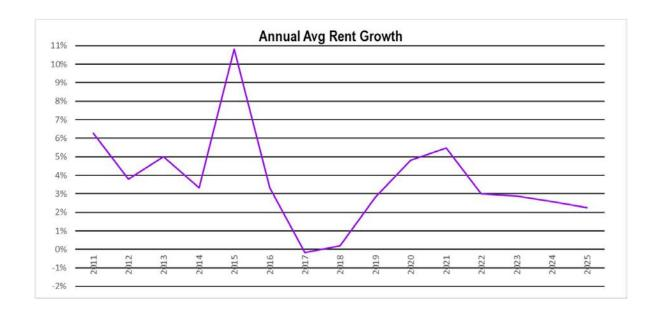
IA Forecast							
Year	Metro Job Growth	Total Stock	Occupied Stock	Completions	Net Absorption	Vacancy Rate	Rent Growth
2011	2.3%	1,830	1,747	0	33	4.5%	6.3%
2012	2.5%	1,830	1,732	0	(15)	5.3%	3.8%
2013	3.0%	1,830	1,742	0	10	4.8%	5.0%
2014	4.0%	2,041	1,936	211	194	5.1%	3.3%
2015	4.2%	2,041	1,938	0	2	5.0%	10.8%
2016	3.7%	2,893	2,689	852	751	7.1%	3.3%
2017	2.7%	3,973	3,717	1,080	1,028	6.4%	-0.2%
2018	2.3%	4,357	4,072	384	355	6.5%	0.2%
2019	2.8%	4,357	4,107	0	35	5.7%	2.8%
2020	-3.1%	4,657	4,426	300	319	5.0%	4.8%
2021	4.3%	5,203	4,947	546	521	4.9%	5.5%
2022	4.2%	6,338	5,966	1,134	1,019	5.9%	3.0%
2023	2.6%	7,367	6,928	1,029	962	5.9%	2.8%
2024	1.8%	8,205	7,710	838	782	6.0%	2.6%
2025	1.2%	9,093	8,532	888	822	6.2%	2.2%

Rent Inflation

Apartment Market Analysis - Supply & Demand



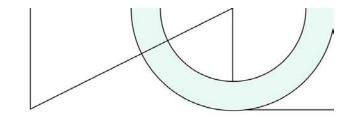
The chart displays the historical and forecasted rent growth through 2025. Same-store rent growth has been variable throughout the period examined. Rent growth was negative in 2017 but has averaged 4.0% for the historical period dating back to 2011. The strongest rent growth was reported in 2015 and averaged 10.8%. Over the same year, job growth averaged 4.2%.



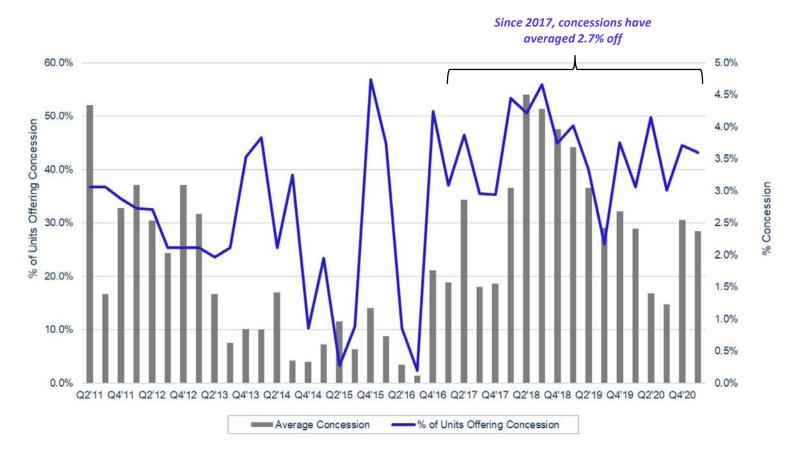
Rent growth is projected to average 3.2% per year throughout the forecast period as the CMA occupancy averages 94.2%. Rent growth is based on occupancy, and occupancy is reliant on employment growth as a driver, which is forecasted to average 2.8% over the next five years.

Historical Concession in the CMA

Apartment Market Analysis - Supply & Demand



Historical data from RealPage illustrates 10 years of average concessions and percentage of units offering a concession in the CMA. Concessions were highest at 4.5% in Q2 2018. The percent of units offering a concession peaked at 56.9% in Q4 2015. The average concession over the period examined was 2.0%. In the last three year period, concessions averaged 2.7% with 42.9% of the units reporting a concession.

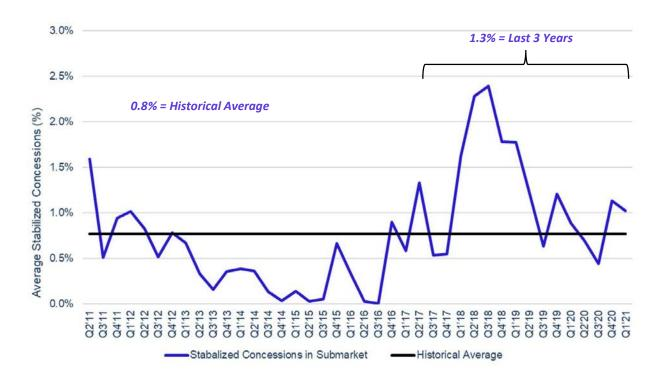


^

Stabilized Concession in the CMA

Apartment Market Analysis - Supply & Demand


The product of Average Concession and Percentage of Units Offering a Concession results in an estimated stabilized concession as illustrated below. The average stabilized concession for the 10-year period is 0.8%. Zonda Advisory's rent model methodology underwrites market rental rates of all comparables (including those in initial lease-up) in order to account for stabilized concessions in the submarket. A small concession is normal upon stabilization.



Zonda Dynavest Tract – MM Celina Dynavest 3200 LLC

Absorption Forecast

Apartment Market Analysis - Supply & Demand



The table illustrates absorption data for several recently delivered properties located in the surrounding areas. The properties are sorted by the date leasing began.


Absorption Forecast							
Property Name	# Units	Date Leasing Began	Stabilized Date (or current)	Occupancy at Stabilization (or current)	Months to Stabilization (or current)	Absorption/Mo.	Est. Avg. Concessions During Lease-Up
Lease-Up							
Avilla Parkway	108	May-21	Jul-21	75%	2	41	8.3%
			Stal	bilized			
The Travis	345	Nov-20	Jun-21	95%	7	47	3.9%
Newman Village	300	Mar-20	Dec-20	99%	9	33	3.7%
Total/Average	753			94%	7	40	4.5%
Lease-Up	108			75%	2	41	8.3%
Stabilized	645			97%	8	40	3.8%

Overall, the average absorption per month for the sample of stabilized properties is 40 units per month over an 8-month lease-up period. Avilla Parkway, the only property in lease-up, is reporting an absorption pace 41 units per month over 2 months.

During their lease-up, the currently stabilized properties averaged 3.8% in concessions. Avilla Parkway is offering 8.3% in concessions.

Considering all the factors and the competitive environment expected upon first delivery of units in 2024, Zonda Advisory concludes an absorption pace of 30 units per month to be achievable for Celina Dynavest Apartments I, which equates to a 10-month lease-up period.

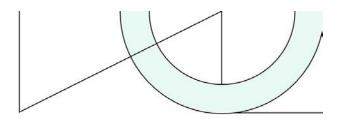
Retail Demand Analysis



Zonda Dynavest Tract – MM Celina Dynavest 3200 LLC

Site Location And Demographic Indicators

Retail Demand Analysis



The Primary Market Area (PMA) and Secondary Market Areas (SMA) used for our Retail Demand Analysis are shown on the map below.

The PMA is just over a three-mile radius surrounding the Commercial Core site (red line), while the SMA is a five-mile radius surrounding the Site (blue line). We use these boundaries to compare the existing supply of retailers versus the existing households within these boundaries, and estimate the additional opportunity for retail uses as household levels increase over time.

Primary Market Area (2021)

Population: 3,399 Households: 1,087 HH Income: \$85,567

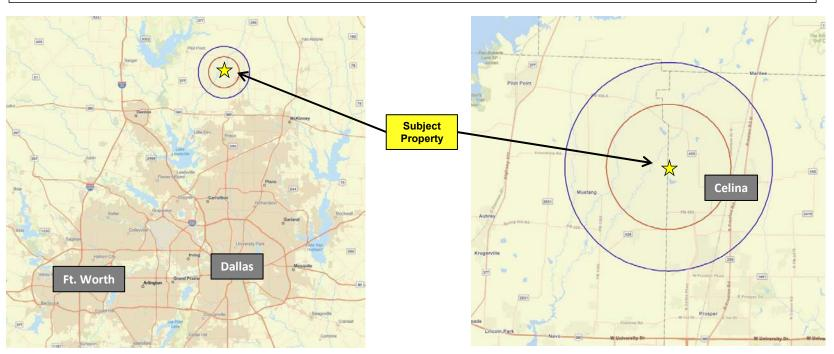
Per Capita Income: \$37,508

Primary Market Area (2026 Est.)

Population: 4,104 Households: 1,310 HH Income: \$100,159 Per Capita Income: \$42,236 Secondary Market Area (2026 Est.)

Population: 14,569 Households: 4,320 HH Income: \$115,896 Per Capita Income: \$48,282 Secondary Market Area (2021)

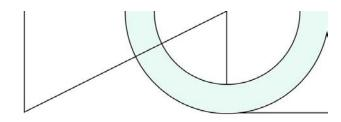
Population: 19,349 Households: 5,703 HH Income: \$126,699 Per Capita Income: \$52,770



Source: ESRI

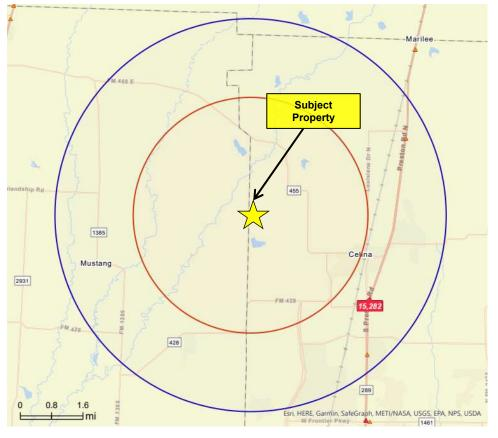
Average Daily Vehicle Traffic

Retail Demand Analysis



Current traffic levels are unknown at the Site, though vehicle traffic will increase over time with the expansion of the Dallas North Tollway as well as household growth from the Subject Property itself. Currently the highest recorded traffic levels in Celina are 15,282 ADTs along Preston Road, just south of the town center. Typically, retail centers require ADT's of at least 20,000 and prefer over 30,000 ADT's to locate at a site, indicating that it will require time for households to emerge in the community before retailers would consider locating here. Ultimately, the success of retail development at the Subject Property will depend upon demand from a combination of existing local households, future local residential growth, local workforce population and employment growth, and passerby traffic that does not live within the immediate

area.



Average Daily Traffic Volume
Up to 6,000 vehicles per day
6,001 - 15,000

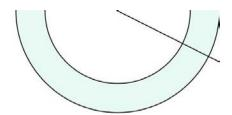
15,001 - 30,000
30,001 - 50,000
50,001 - 100,000

More than 100,000 per day

Source: ESRI

The Retail Landscape Surrounding The Site

Retail Demand Analysis

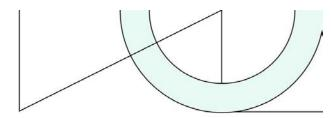


Existing retail centers are concentrated along U.S. 380 and Highway 289 in Prosper. These include several "big box" general merchandise, grocery, home improvements, and clothing stores. Nearly all of these retailers are over seven miles from the Subject Property, with concentrations along US 380 in Prosper, McKinney and Frisco. Currently, retail options in Celina are limited to a grocery store, drug store, and a few fast food restaurants. The lack of retail development near is due to the limited number of households in the area currently, but represents an opportunity to deliver new retail space as households continue to grow at the Subject Property and as the surrounding area evolves.



Retail Demand In Primary Market Area

Retail Demand Analysis



The chart below illustrates the Subject Property's capture rate of total retail demand in the PMA from our retail demand analysis. We estimate that the Subject Property can capture a relatively large portion of demand (+/-90%) within PMA since it represents a high visibility commercial location along a major road. It offers a "captive audience" of households within the Subject Property as well as future household growth in the local area. At a 90% capture rate, this equates to 39,737 square feet of unmet demand currently but increasing to 250,459 square feet demanded by 2026, 548,619 square feet demanded by 2031 and 811,489 square feet demanded by 2036. While demand is evident in select subcategories, it is important to note that some of these retail use types have minimal supportable square footage (less than 1,000 SF) and/or do not typically locate in new retail developments (Used Merchandise). Thus, they are not recommended for the Subject Property.

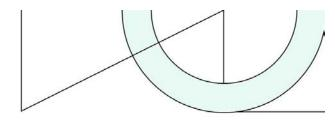
Tota	I Retail Demand - F			
Category	2021 Supportable SF	2026 Supportable SF	2031 Supportable SF	2036 Supportable SF
Dept. Stores Excluding Leased Depts.	8,123	42,257	90,555	133,136
Bldg Material & Supplies Dealers	6,913	35,959	77,058	113,292
Grocery Stores	5,689	41,326	91,750	136,205
Restaurants/Other Eating Places	3,931	30,222	67,422	100,220
Sporting Goods/Hobby/Musical Instr	3,736	19,436	41,650	61,234
Health & Personal Care Stores	3,016	15,689	33,621	49,430
Other General Merchandise Stores	2,443	17,527	38,871	57,688
Furniture Stores	2,176	11,322	24,262	35,670
Clothing Stores	2,075	10,794	23,131	34,007
Home Furnishings Stores	1,597	8,307	17,802	26,172
Auto Parts, Accessories & Tire	1,544	10,156	22,342	33,086
Other Miscellaneous Store Retailers	1,529	7,956	17,049	25,066
Electronics & Appliance Stores	963	5,011	10,737	15,786
Office Supplies, Stationery & Gifts	908	4,724	10,124	14,884
Used Merchandise Stores	706	3,672	7,869	11,569
Jewelry, Luggage & Leather Goods	593	3,084	6,609	9,717
Beer, Wine & Liquor Stores	461	2,401	5,144	7,563
Book, Periodical & Music	443	2,305	4,940	7,263
Shoe Stores	443	2,304	4,938	7,260
Specialty Food Stores	396	2,059	4,413	6,488
Direct Selling Establishments	350	1,820	3,900	5,734
Drinking Places - Alcoholic Beverages	236	1,229	2,635	3,874
Florists	184	960	2,056	3,023
Special Food Services	80	418	895	1,316
Lawn & Garden Equip & Supply	(4,386)	(2,650)	(195)	1,970
TOTAL	44,152	278,288	609,577	901,654

Retail Demand at Dynavest			•	•
	2021	2026	2031	2036
Category	Supportable SF	Supportable SF	Supportable SF	Supportable SF
Dept. Stores Excluding Leased Depts.	7,311	38,032	81,499	119,822
Bldg Material & Supplies Dealers	6,221	32,363	69,352	101,963
Grocery Stores	5,120	37,193	82,575	122,585
Restaurants/Other Eating Places	3,538	27,200	60,680	90,198
Sporting Goods/Hobby/Musical Instr	3,363	17,492	37,485	55,111
Health & Personal Care Stores	2,714	14,120	30,258	44,487
Other General Merchandise Stores	2,198	15,774	34,984	51,919
Furniture Stores	1,959	10,190	21,836	32,103
Clothing Stores	1,868	9,714	20,817	30,606
Home Furnishings Stores	1,437	7,476	16,021	23,555
Auto Parts, Accessories & Tire	1,389	9,141	20,108	29,777
Other Miscellaneous Store Retailers	1,377	7,160	15,344	22,560
Electronics & Appliance Stores	867	4,509	9,664	14,208
Office Supplies, Stationery & Gifts	817	4,252	9,111	13,396
Used Merchandise Stores	635	3,305	7,082	10,412
Jewelry, Luggage & Leather Goods	534	2,776	5,948	8,745
Beer, Wine & Liquor Stores	415	2,161	4,630	6,807
Book, Periodical & Music	399	2,075	4,446	6,536
Shoe Stores	399	2,074	4,444	6,534
Specialty Food Stores	356	1,853	3,972	5,840
Direct Selling Establishments	315	1,638	3,510	5,161
Drinking Places - Alcoholic Beverages	213	1,107	2,371	3,486
Florists	166	864	1,851	2,721
Special Food Services	72	376	806	1,185
Lawn & Garden Equip & Supply	(3,947)	(2,385)	(175)	1,773
TOTAL	39,737	250,459	548,619	811,489

Source: Zonda, ESRI, ULI

Retail Demand In Secondary Market Area

Retail Demand Analysis



The chart below illustrates the Subject Property's capture rate of total retail demand in the SMA from our retail demand analysis. We estimate that the Subject Property can capture a smaller portion of demand (+/-50%) within SMA since it represents a viable commercial location. However, the SMA is a larger area (78 square miles) and there are other viable retail development sites within the SMA. At a 50% capture rate, this equates to approximately 78,987 square feet demanded currently, 237,999 square feet demanded by 2026, 444,906 square feet demanded by 2031, and 632,962 square feet demanded by 2036, though various categories are suggested to be introduced at different times and not all retail categories are recommended for the site.

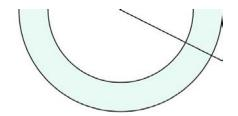
Total Retail Demand - Secondary Market Area									
Category	2021 Supportable SF	2026 Supportable SF	2031 Supportable SF	2036 Supportable SF					
Dept. Stores Excluding Leased Depts.	33,528	80,130	140,768	195,882					
Bldg Material & Supplies Dealers	26,358	66,049	117,696	164,637					
Grocery Stores	23,965	71,160	132,570	188,385					
Restaurants/Other Eating Places	12,761	48,824	95,748	138,398					
Sporting Goods/Hobby/Musical Instr	14,422	36,038	64,165	89,729					
Health & Personal Care Stores	2,714	19,486	41,310	61,146					
Other General Merchandise Stores	11,671	31,701	57,765	81,455					
Furniture Stores	8,985	21,473	37,723	52,493					
Clothing Stores	8,664	20,706	36,376	50,617					
Home Furnishings Stores	2,791	12,113	24,244	35,269					
Auto Parts, Accessories & Tire	6,872	18,455	33,527	47,227					
Other Miscellaneous Store Retailers	6,086	14,544	25,550	35,554					
Electronics & Appliance Stores	(1,223)	4,330	11,557	18,125					
Office Supplies, Stationery & Gifts	3,736	8,929	15,687	21,828					
Used Merchandise Stores	1,172	5,271	10,604	15,451					
Jewelry, Luggage & Leather Goods	2,620	6,261	10,998	15,304					
Beer, Wine & Liquor Stores	457	3,172	6,706	9,917					
Book, Periodical & Music	1,837	4,391	7,714	10,735					
Shoe Stores	1,842	4,403	7,735	10,764					
Specialty Food Stores	1,414	3,616	6,481	9,085					
Direct Selling Establishments	1,528	3,651	6,414	8,925					
Drinking Places - Alcoholic Beverages	1,017	2,430	4,269	5,940					
Florists	519	1,673	3,175	4,540					
Special Food Services	342	816	1,434	1,995					
Lawn & Garden Equip & Supply	(16,102)	(13,627)	(10,405)	(7,478					
TOTAL	157,974	475,998	889,813	1,265,924					

Retail Demand at Dynaves	t Celina Commercial S	ite - Secondary Ma	rket Area (50% Cap	oture)
Category	2021 Supportable SF	2026 Supportable SF	2031 Supportable SF	2036 Supportable SF
Dept. Stores Excluding Leased Depts.	16,764	40,065	70,384	97,941
Bldg Material & Supplies Dealers	13,179	33,025	58,848	82,319
Grocery Stores	11,983	35,580	66,285	94,192
Restaurants/Other Eating Places	6,381	24,412	47,874	69,199
Sporting Goods/Hobby/Musical Instr	7,211	18,019	32,083	44,865
Health & Personal Care Stores	1,357	9,743	20,655	30,573
Other General Merchandise Stores	5,835	15,851	28,883	40,727
Furniture Stores	4,492	10,737	18,862	26,246
Clothing Stores	4,332	10,353	18,188	25,309
Home Furnishings Stores	1,396	6,057	12,122	17,634
Auto Parts, Accessories & Tire	3,436	9,228	16,764	23,613
Other Miscellaneous Store Retailers	3,043	7,272	12,775	17,777
Electronics & Appliance Stores	(612)	2,165	5,778	9,062
Office Supplies, Stationery & Gifts	1,868	4,465	7,843	10,914
Used Merchandise Stores	586	2,635	5,302	7,726
Jewelry, Luggage & Leather Goods	1,310	3,130	5,499	7,652
Beer, Wine & Liquor Stores	228	1,586	3,353	4,959
Book, Periodical & Music	919	2,196	3,857	5,367
Shoe Stores	921	2,202	3,868	5,382
Specialty Food Stores	707	1,808	3,241	4,543
Direct Selling Establishments	764	1,826	3,207	4,463
Drinking Places - Alcoholic Beverages	508	1,215	2,134	2,970
Florists	260	837	1,588	2,270
Special Food Services	171	408	717	998
Lawn & Garden Equip & Supply	(8,051)	(6,813)	(5,203)	(3,739)
TOTAL	78,987	237,999	444,906	632,962

Source: Zonda, ESRI, ULI

Average Demand Of PMA And SMA

Retail Demand Analysis

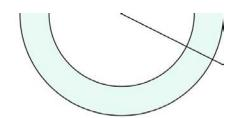


The average of these market areas also indicates growing demand in nearly every retail category. The average of the PMA and SMA equates to 59,362 square feet demanded currently, 244,229 square feet demanded by 2026, 496,763 square feet demanded by 2031 and 722,225 square feet by 2036. It is important to note that various categories are suggested to be introduced at different times and not all retail categories are recommended for the site. Further, we must consider the impact that online shopping is having on the amount spent in all retail categories—see the following page for an estimate of "brick and mortar" retail demand after subtracting out e-commerce retail spending.

Retail Demand at Dyna	vest Celina Comme	rcial Site (Average	of PMA and SMA)	
	2021	2026	2031	2036
Category	Supportable SF	Supportable SF	Supportable SF	Supportable SF
Dept. Stores Excluding Leased Depts.	12,038	39,048	75,942	108,881
Bldg Material & Supplies Dealers	9,700	32,694	64,100	92,141
Grocery Stores	8,551	36,387	74,430	108,389
Restaurants/Other Eating Places	4,959	25,806	54,277	79,698
Sporting Goods/Hobby/Musical Instr	5,287	17,756	34,784	49,988
Health & Personal Care Stores	2,036	11,932	25,457	37,530
Other General Merchandise Stores	4,017	15,813	31,933	46,323
Furniture Stores	3,226	10,463	20,349	29,175
Clothing Stores	3,100	10,034	19,503	27,957
Home Furnishings Stores	1,416	6,767	14,072	20,595
Auto Parts, Accessories & Tire	2,413	9,184	18,436	26,695
Other Miscellaneous Store Retailers	2,210	7,216	14,060	20,168
Electronics & Appliance Stores	128	3,337	7,721	11,635
Office Supplies, Stationery & Gifts	1,343	4,358	8,477	12,155
Used Merchandise Stores	611	2,970	6,192	9,069
Jewelry, Luggage & Leather Goods	922	2,953	5,724	8,199
Beer, Wine & Liquor Stores	322	1,873	3,991	5,883
Book, Periodical & Music	659	2,135	4,151	5,952
Shoe Stores	660	2,138	4,156	5,958
Specialty Food Stores	532	1,831	3,606	5,191
Direct Selling Establishments	539	1,732	3,359	4,812
Drinking Places - Alcoholic Beverages	361	1,161	2,253	3,228
Florists	213	850	1,719	2,496
Special Food Services	122	392	761	1,091
Lawn & Garden Equip & Supply	(5,999)	(4,599)	(2,689)	(983)
TOTAL	59,362	244,229	496,763	722,225

Source: Zonda, ESRI, ULI

Average Demand Of PMA And SMA – Less Online Shopping Estimate Retail Demand Analysis



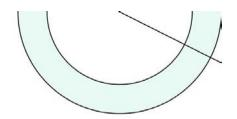
The table below estimates total demand for additional retail uses at the Subject Property minus estimated online shopping. According to an analysis of US Department of Commerce data by Digital Commerce 360, consumers spent \$861.12 billion online with U.S. merchants in 2020, up an incredible 44.0% year over year. This equates to 21.3% of spending in 2020, up from 15.8% in 2019 and 14.3% in 2018. While much of this spending was a function of stay-at-home practices due to COVID-19, it is likely that increased online spending is here to stay—thus we subtracted out 22% of demand from the previous page on this table below. After considering online spending, the average of the PMA and SMA equates to 49,425 square feet demanded by 2026, 417,164 square feet demanded by 2031 and 606,719 square feet demanded by 2036.

Retail Demand at Dyn	avest Celina Comme	rcial Site (Average	of PMA and SMA)	
Minus	+/-22% Online Shopp			
Category	2021 Supportable SF	2026 Supportable SF	2031 Supportable SF	2036 Supportable SF
Dept. Stores Excluding Leased Depts.	9,389	30,458	59, 235	84,928
Bldg Material & Supplies Dealers	7,566	25,501	49,998	71,870
Grocery Stores	8,551	36,387	74,430	108,389
Restaurants/Other Eating Places	4,959	25,806	54,277	79,698
Sporting Goods/Hobby/Musical Instr	4,124	13,849	27,131	38,991
Health & Personal Care Stores	1,588	9,307	19,856	29, 273
Other General Merchandise Stores	3, 133	12,334	24,908	36, 132
Furniture Stores	2,516	8,161	15,872	22,756
Clothing Stores	2,418	7,826	15, 212	21,807
Home Furnishings Stores	1,105	5,278	10,976	16,064
Auto Parts, Accessories & Tire	1,882	7,164	14,380	20,822
Other Miscellaneous Store Retailers	1,724	5,629	10,967	15,731
Electronics & Appliance Stores	100	2,603	6,022	9,075
Office Supplies, Stationery & Gifts	1,047	3,399	6,612	9,481
Used Merchandise Stores	476	2,317	4,830	7,074
Jewelry, Luggage & Leather Goods	719	2,303	4,464	6,395
Beer, Wine & Liquor Stores	322	1,873	3,991	5,883
Book, Periodical & Music	514	1,665	3,238	4,642
Shoe Stores	515	1,667	3, 242	4,647
Specialty Food Stores	415	1,428	2,813	4,049
Direct Selling Establishments	421	1,351	2,620	3,753
Drinking Places - Alcoholic Beverages	361	1,161	2,253	3,228
Florists	166	663	1,341	1,947
Special Food Services	95	306	594	851
Lawn & Garden Equip & Supply	(4, 679)	(3,587)	(2,097)	(767)
TOTAL	49,425	204,849	417,164	606,719

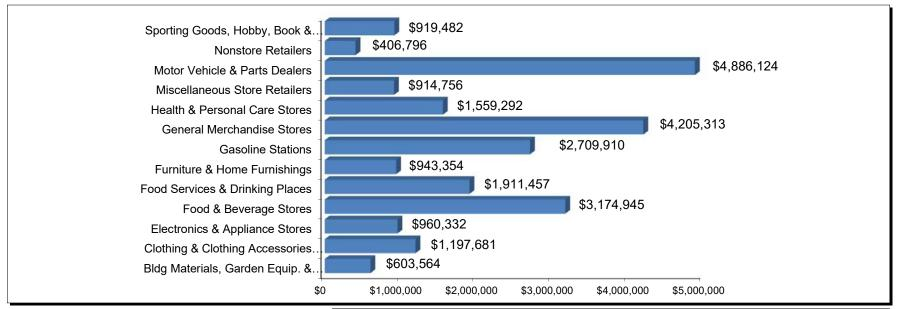
Excludes Grocery, Restaurants, Beer, Wine & Liquor and Drinking Places

Source: Zonda, ESRI, ULI, Digital Commerce 360

Opportunity To Capture Retail Sales By Segment – Primary Market Area (2021) Retail Demand Analysis



All major retail categories are undersupplied in the PMA. In the PMA, there are several retail categories where retail expenditures by local residents exceeds retail spending within the PMA (leakage). Top leakage categories include Motor Vehicle & Parts Dealers, General Merchandise Stores, Food and Beverage Stores, Gas Stations, and Food Services and Drinking Places.



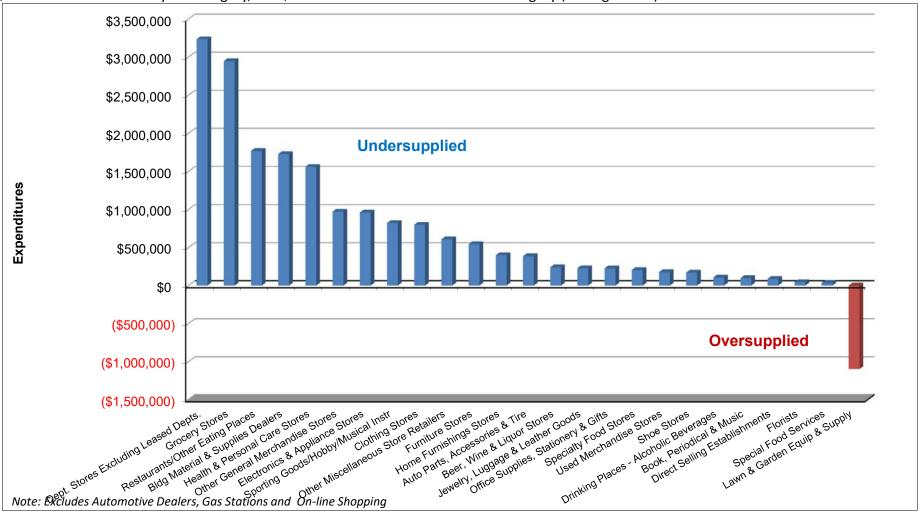
Note: Demand does not include future retail spending from households within the Subject Property or the overall PMA and is thus understated / conservative.

	<u>DEMAND</u> Retail Expenditures	SUPPLY Retail Spending	<u>LEAKAGE</u>	
Retail Categories	by Area Residents	Within the Area	Difference \$	Difference %
Bldg Materials, Garden Equip. & Supply	\$1,831,430	\$1,227,866	\$603,564	33.0%
Clothing & Clothing Accessories Stores	\$1,197,681	\$0	\$1,197,681	100.0%
Electronics & Appliance Stores	\$960,332	\$0	\$960,332	100.0%
Food & Beverage Stores	\$4,837,390	\$1,662,445	\$3,174,945	65.6%
Food Services & Drinking Places	\$2,958,148	\$1,046,691	\$1,911,457	64.6%
Furniture & Home Furnishings	\$943,354	\$0	\$943,354	100.0%
Gasoline Stations	\$2,709,910	\$0	\$2,709,910	100.0%
General Merchandise Stores	\$4,661,948	\$456,635	\$4,205,313	90.2%
Health & Personal Care Stores	\$1,559,292	\$0	\$1,559,292	100.0%
Miscellaneous Store Retailers	\$1,058,364	\$143,608	\$914,756	86.4%
Motor Vehicle & Parts Dealers	\$5,899,989	\$1,013,865	\$4,886,124	82.8%
Nonstore Retailers	\$406,796	\$0	\$406,796	100.0%
Sporting Goods, Hobby, Book & Music	\$919,482	\$0	\$919,482	100.0%
Total	\$29,944,116	\$5,551,110	\$24,393,006	81.5%

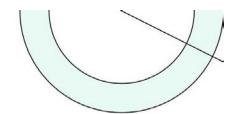
Additional Supportable Expenditures By Retail Type – Primary Market Area (2021)
Retail Demand Analysis



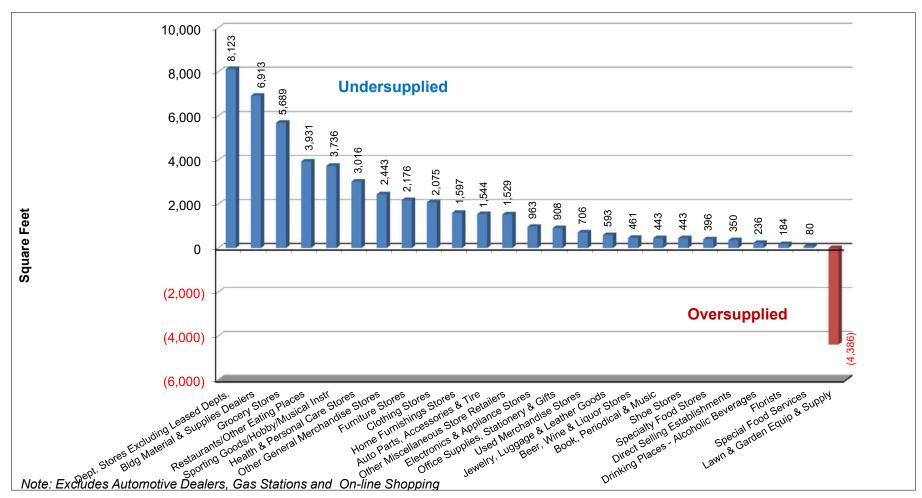
The chart below provides subcategory leakage/surplus levels for the over and under supplied retail segments in the PMA. There is evidence of unmet demand in nearly every subcategory in the PMA, including over \$3.0 million in unmet demand in the Department Store subcategory, \$2.9 million in the Grocery subcategory, and \$1.7 million in the Restaurants subcategory (among others).



Additional Supportable Square Feet By Retail Type — Primary Market Area (2021) Retail Demand Analysis

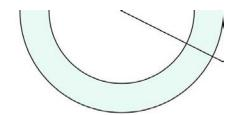


The chart below translates revenues for the current undersupplied retail categories into supportable square feet in the PMA. There are unmet expenditures in nearly every subcategory, most notably in the Department Store, Building Material, and Grocery Store subcategories. It is important to note that positive demand is minimal in several retail subcategories currently, with 23 subcategories having less than 5,000 square feet of positive demand. This could increase over time as new residential units are introduced in and around the Subject Property.

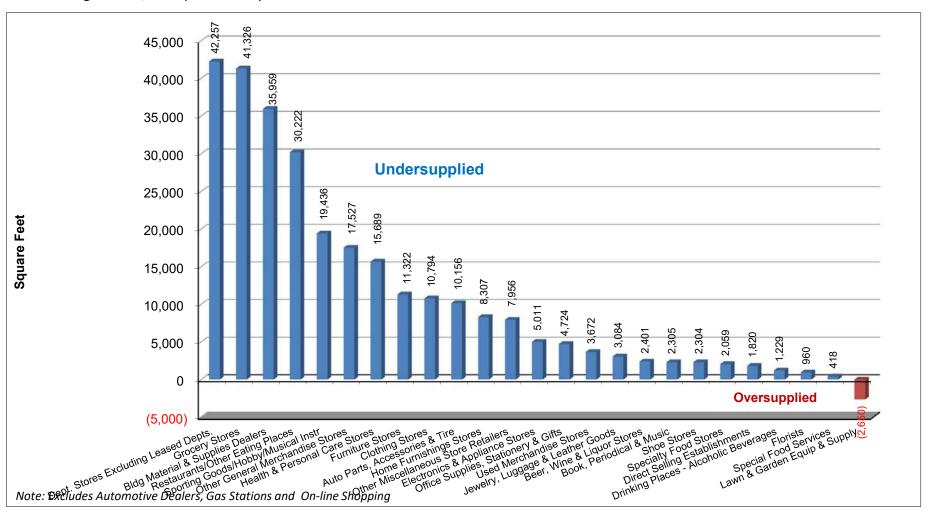


Zonda Dynavest Tract – MM Celina Dynavest 3200 LLC

Additional Supportable Square Feet By Retail Type – Primary Market Area (2026)
Retail Demand Analysis

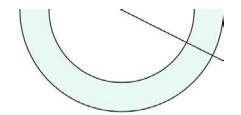


By 2026, additional demand from household growth in the PMA results in increasing unmet demand across a large number of retail subcategories in the PMA. Positive demand continues to grow in the Department Store, Grocery, Building Materials, and Restaurants with each reaching over 30,000 square feet by 2026.

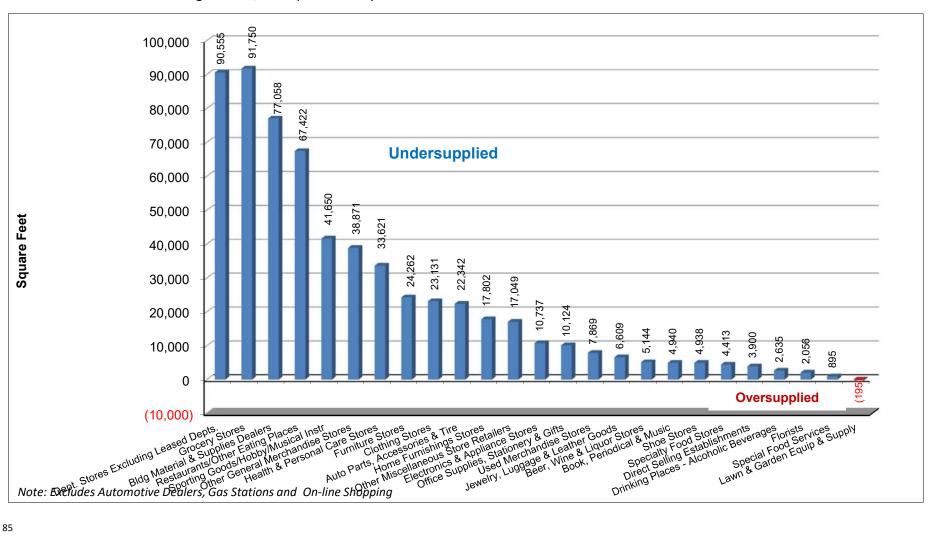


Dynavest Tract - MM Celina Dynavest 3200 LLC Zonda

Additional Supportable Square Feet By Retail Type – Primary Market Area (2031) **Retail Demand Analysis**

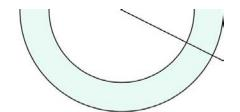


By 2031, additional demand from household growth in the PMA continues to grow and results in higher unmet demand across a large number of retail subcategories in the PMA. Positive demand continues to grow in the Department Store, Grocery, Building Materials, and Restaurants with each reaching over 60,000 square feet by 2031.

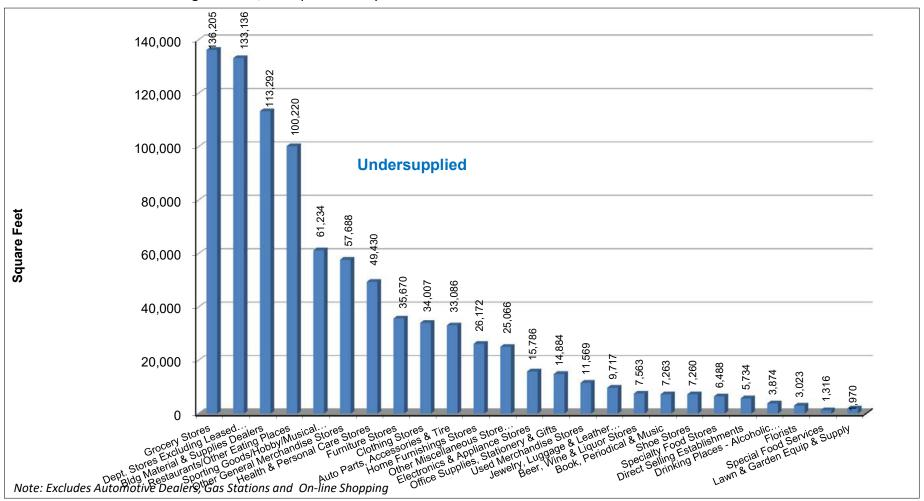


Zonda Dynavest Tract – MM Celina Dynavest 3200 LLC

Additional Supportable Square Feet By Retail Type – Primary Market Area (2036) Retail Demand Analysis



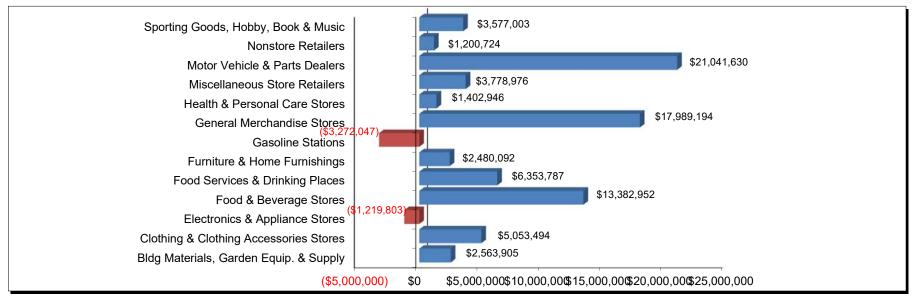
By 2036, additional demand from household growth in the PMA continues to grow and results in higher unmet demand across a large number of retail subcategories in the PMA. Positive demand continues to grow in the Department Store, Grocery, Building Materials, and Restaurants with each reaching over 100,000 square feet by 2036.



2021)

Opportunity To Capture Retail Sales By Segment – Secondary Market Area (2021) Retail Demand Analysis

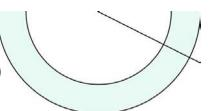
All major retail categories are undersupplied in the SMA. In the SMA, there are several retail categories where retail expenditures by local residents exceeds retail spending within the SMA (leakage). Top leakage categories include Motor Vehicle & Parts Dealers, General Merchandise Stores, and Food and Beverage Stores.



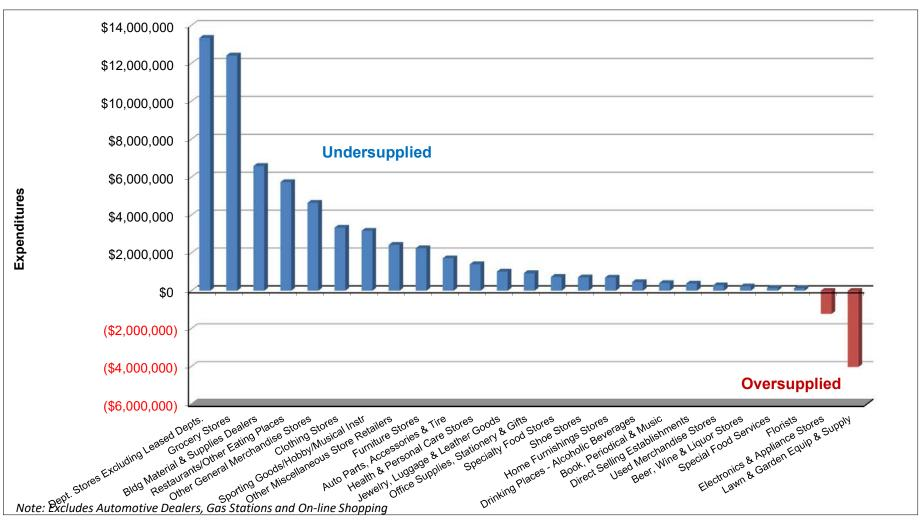
Note: Demand does not include future retail spending from households within the Subject Property or the overall PMA and is thus understated / conservative.

	<u>DEMAND</u> Retail Expenditures	SUPPLY Retail Spending	<u>LEAKAGE</u>	
Retail Categories	by Area Residents	Within the Area	Difference \$	Difference %
Bldg Materials, Garden Equip. & Supply	\$7,584,450	\$5,020,545	\$2,563,905	33.8%
Clothing & Clothing Accessories Stores	\$5,053,494	\$0	\$5,053,494	100.0%
Electronics & Appliance Stores	\$3,983,675	\$5,203,478	(\$1,219,803)	-30.6%
Food & Beverage Stores	\$19,421,421	\$6,038,469	\$13,382,952	68.9%
Food Services & Drinking Places	\$12,286,785	\$5,932,998	\$6,353,787	51.7%
Furniture & Home Furnishings	\$3,923,023	\$1,442,931	\$2,480,092	63.2%
Gasoline Stations	\$10,611,049	\$13,883,096	(\$3,272,047)	-30.8%
General Merchandise Stores	\$19,080,043	\$1,090,849	\$17,989,194	94.3%
Health & Personal Care Stores	\$6,238,738	\$4,835,792	\$1,402,946	22.5%
Miscellaneous Store Retailers	\$4,300,959	\$521,983	\$3,778,976	87.9%
Motor Vehicle & Parts Dealers	\$23,684,653	\$2,643,023	\$21,041,630	88.8%
Nonstore Retailers	\$1,683,516	\$482,792	\$1,200,724	71.3%
Sporting Goods, Hobby, Book & Music	\$3,825,698	\$248,695	\$3,577,003	93.5%
Total	\$121,677,504	\$47,344,651	\$74,332,853	61.1%

Additional Supportable Expenditures By Retail Type – Secondary Market Area (2021) Retail Demand Analysis



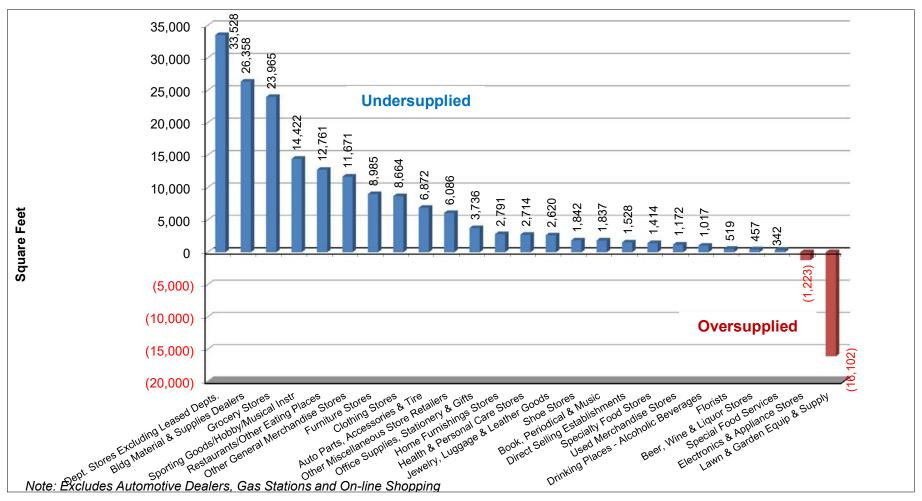
The chart below provides subcategory leakage/surplus levels the over and under supplied retail segments in the SMA. There is evidence of unmet demand in most subcategories in the SMA, including \$13.3 million in unmet demand in the Department Store subcategory, \$12.4 million in the Grocery subcategory, \$6.5 million in Building Materials, and \$5.7 million in the Restaurants subcategory (among others).





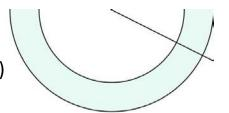
Additional Supportable Square Feet By Retail Type – Secondary Market Area (2021) Retail Demand Analysis

The chart below translates revenues for the current undersupplied retail categories into supportable square feet in the SMA. There are unmet expenditures in every subcategory, most notably in the Department Stores, Building Materials, and Grocery Store subcategories. It is important to note that positive demand is minimal in several retail subcategories currently, with 16 subcategories having less than 5,000 square feet of positive demand. This could increase over time as new residential units are introduced in and around the Subject Property.

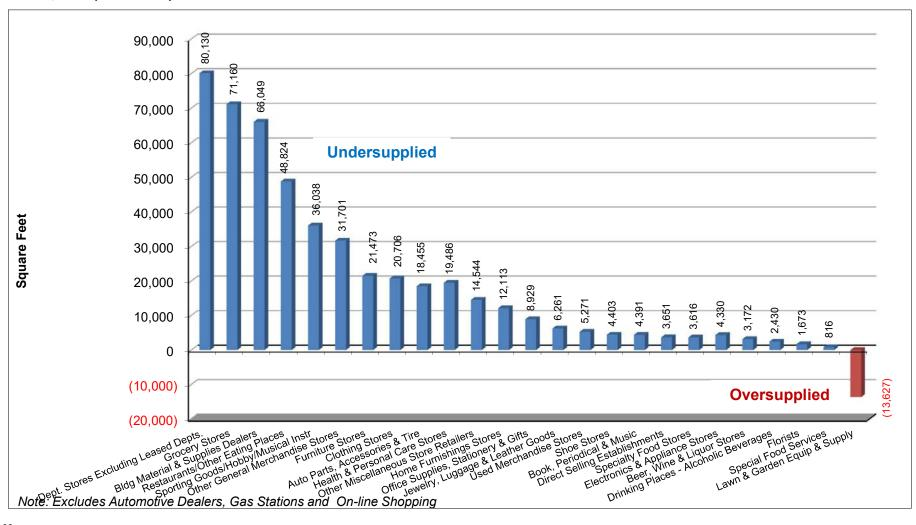


Zonda Dynavest Tract – MM Celina Dynavest 3200 LLC

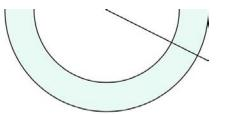
Additional Supportable Square Feet By Retail Type – Secondary Market Area (2026) Retail Demand Analysis



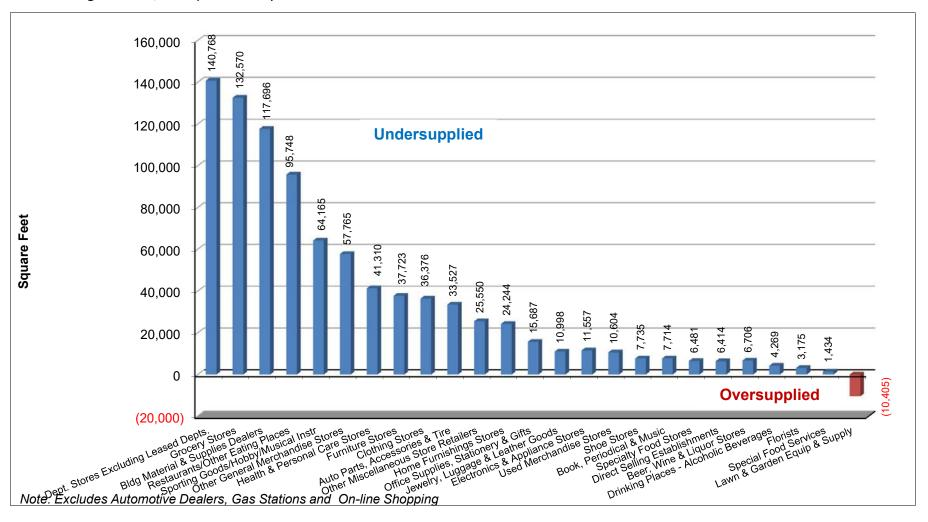
By 2026, additional demand from household growth in the SMA results in increasing unmet demand across a large number of retail subcategories in the SMA. Positive demand continues to grow in the Department Store, Grocery, and Building Materials with each reaching over 60,000 square feet by 2026.



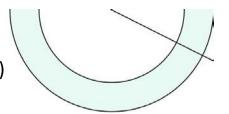
Additional Supportable Square Feet By Retail Type — Secondary Market Area (2031) Retail Demand Analysis



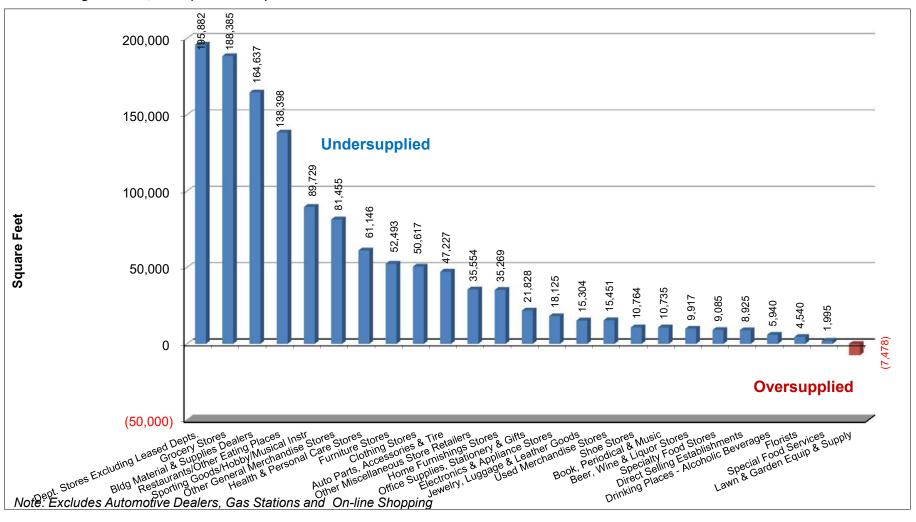
By 2031, additional demand from household growth in the SMA continues to grow and results in higher unmet demand across a large number of retail subcategories in the SMA. Positive demand continues to grow in the Department Store, Grocery, and Building Materials with each reaching over 110,000 square feet by 2031.




Additional Supportable Square Feet By Retail Type – Secondary Market Area (2036) Retail Demand Analysis



By 2036, additional demand from household growth in the SMA continues to grow and results in higher unmet demand across a large number of retail subcategories in the SMA. Positive demand continues to grow in the Department Store, Grocery, and Building Materials with each reaching over 160,000 square feet by 2036.



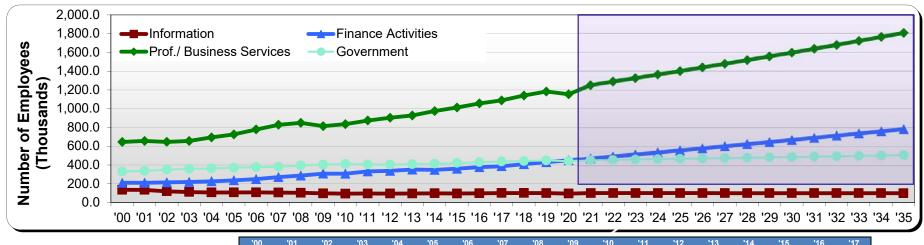
Office Demand Analysis



Office Oriented Job Growth By Industry

Office Demand Analysis

Projections for professional business services growth are very strong in the Dallas-Ft Worth MSAs. The Professional Business Services sector represents the largest office-oriented employment base in Dallas, with 1.154 million jobs as of 2020. In total, jobs in office-oriented fields totaled 2.1 million jobs as of 2020, a net increase of 800,000 jobs since 2001 (2.5% annual average increase). Going forward, Woods & Poole projects a net increase of 1,050,000 office jobs through 2035 (2.5% annual increase).



	'00	'01	'02	'03	'04	'05	'06	'07	'08	'09	'10	'11	'12	'13	'14	'15	'16	'17
Information	134.54	134.03	119.14	111.16	106.79	107.02	107.21	105.06	103.27	97.38	94.33	95.02	94.86	95.74	97.66	95.23	98.02	100.53
Finance Activities	209.33	208.97	214.29	218.37	225.18	236.13	248.96	269.72	286.62	307.11	306.43	330.94	337.00	350.95	347.12	360.19	376.80	386.38
Prof./ Business Services	645.18	655.45	645.91	656.24	693.88	726.07	778.25	828.32	848.65	813.84	835.34	873.62	902.98	928.13	974.26	1012.72	1055.93	1088.60
Government	330.70	336.02	350.00	358.35	362.59	369.95	375.41	381.14	394.04	403.30	410.32	405.34	402.81	407.67	413.70	421.06	429.00	436.31
% Change Information		-0.4%	-11.1%	-6.7%	-3.9%	0.2%	0.2%	-2.0%	-1.7%	-5.7%	-3.1%	0.7%	-0.2%	0.9%	2.0%	-2.5%	2.9%	2.6%
% Change Finance Activities		-0.2%	2.5%	1.9%	3.1%	4.9%	5.4%	8.3%	6.3%	7.1%	-0.2%	8.0%	1.8%	4.1%	-1.1%	3.8%	4.6%	2.5%
% Change Prof/Bus Services		1.59%	-1.5%	1.6%	5.7%	4.6%	7.2%	6.4%	2.5%	-4.1%	2.6%	4.6%	3.4%	2.8%	5.0%	3.9%	4.3%	3.1%
% Change Government	-	1.6%	4.2%	2.4%	1.2%	2.0%	1.5%	1.5%	3.4%	2.3%	1.7%	-1.2%	-0.6%	1.2%	1.5%	1.8%	1.9%	1.7%

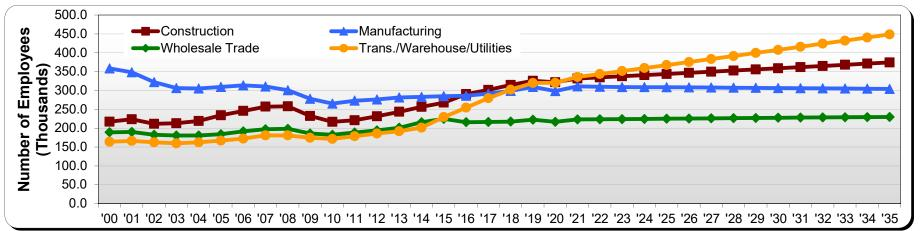
		'18	'19	'20	'21	'22	'23	'24	'25	'26	'27	'28	'29	'30	'31	'32	'33	'34	'35
	Information	100.83	99.78	94.92	99.74	99.72	99.69	99.65	99.61	99.57	99.52	99.47	99.41	99.35	99.28	99.20	99.12	99.04	98.94
	Finance Activities	408.55	429.68	448.86	472.38	493.57	514.97	536.54	558.29	580.21	602.28	624.51	646.89	669.41	692.06	714.85	737.77	760.82	784.01
	Prof./ Business Services	1140.59	1182.54	1154.55	1250.83	1289.48	1325.79	1363.11	1400.37	1438.79	1477.73	1516.74	1556.35	1596.47	1637.24	1678.53	1720.34	1762.78	1805.85
	Government	441.52	447.26	441.17	454.85	458.65	462.44	466.24	470.03	473.82	477.61	481.40	485.19	488.99	492.78	496.57	500.37	504.16	507.96
Γ	% Change Information	0.3%	-1.0%	-4.9%	5.1%	0.0%	0.0%	0.0%	0.0%	0.0%	0.0%	-0.1%	-0.1%	-0.1%	-0.1%	-0.1%	-0.1%	-0.1%	-0.1%
	% Change Finance Activities	5.7%	5.2%	4.5%	5.2%	4.5%	4.3%	4.2%	4.1%	3.9%	3.8%	3.7%	3.6%	3.5%	3.4%	3.3%	3.2%	3.1%	3.0%
	% Change Prof/Bus Services	4.8%	3.7%	-2.4%	8.3%	3.1%	2.8%	2.8%	2.7%	2.7%	2.7%	2.6%	2.6%	2.6%	2.6%	2.5%	2.5%	2.5%	2.4%
	% Change Government	1.2%	1.3%	-1.4%	3.1%	0.8%	0.8%	0.8%	0.8%	0.8%	0.8%	0.8%	0.8%	0.8%	0.8%	0.8%	0.8%	0.8%	0.8%

Source: Woods & Poole

Industrial Oriented Job Growth By Industry

Office Demand Analysis

When considering industrial-oriented industries which also need office space, trade/transportation/warehouse/utilities jobs and construction jobs are growing, but other industrial sectors are generally flat. Currently, the Construction sector is the strongest industrial-oriented sector in Dallas, with approximately 321,000 total jobs. The Trade/Transportation/Warehouse/Utilities sector is projected to expand the most over the next 15 years, with 128,000 jobs expected to be added through 2035 (0.9% annual increase). This increase in jobs is driven by increasing e-commerce growth and increased warehouse/distribution activity in the Dallas MSA.



	'00	'01	'02	'03	'04	'05	'06	'07	'08	'09	'10	'11	'12	'13	'14	'15	'16	'17
Construction	147.21	153.24	151.43	156.91	171.04	198.01	215.67	205.49	173.53	128.38	112.97	114.34	120.79	127.00	129.13	132.79	142.61	152.26
Manufacturing	165.85	158.41	143.60	137.04	137.63	141.50	145.59	143.46	135.81	120.66	116.05	118.71	123.21	124.78	125.97	127.73	129.24	131.89
Wholesale Trade	86.04	86.49	84.66	83.96	86.55	90.67	95.22	98.88	98.03	92.37	89.31	90.13	90.57	91.28	91.63	92.09	88.15	89.48
Trans./Warehouse/Utilities	68.04	69.58	70.09	71.04	72.91	76.04	81.23	83.38	82.21	77.60	74.70	78.07	81.06	82.05	85.53	96.18	109.19	130.45
% Change Construction	-	4.1%	-1.2%	3.6%	9.0%	15.8%	8.9%	-4.7%	-15.6%	-26.0%	-12.0%	1.2%	5.6%	5.1%	1.7%	2.8%	7.4%	6.8%
% Change Manufacturing	-	-4.5%	-9.4%	-4.6%	0.4%	2.8%	2.9%	-1.5%	-5.3%	-11.2%	-3.8%	2.3%	3.8%	1.3%	1.0%	1.4%	1.2%	2.0%
% Change Wholesale Trade	-	0.5%	-2.1%	-0.8%	3.1%	4.8%	5.0%	3.8%	-0.9%	-5.8%	-3.3%	0.9%	0.5%	0.8%	0.4%	0.5%	-4.3%	1.5%
% Trans./Warehouse/Utilities	_	2.3%	0.7%	1.3%	2.6%	4.3%	6.8%	2.6%	-1.4%	-5.6%	-3.7%	4.5%	3.8%	1.2%	4.2%	12.4%	13.5%	19.5%
	'18	'19	'20	'21	'22	'23	'24	'25	'26	'27	'28	'29	'30	'31	'32	'33	'34	'35
Construction	'18 163.95	'19 164.67	'20 165.37	'21 166.07	'22 166.75	'23 167.42	'24 168.09	'25 168.74	'26 169.38	'27 170.01	'28 170.63	'29 171.24	'30 171.84	'31 172.43	'32 173.01	'33 173.58	'34 174.15	'35 174.70
Construction Manufacturing								=*		=:			**	7.7				
	163.95	164.67	165.37	166.07	166.75	167.42	168.09	168.74	169.38	170.01	170.63	171.24	171.84	172.43	173.01	173.58	174.15	174.70
Manufacturing	163.95 137.11	164.67 137.82	165.37 137.49	166.07 137.68	166.75 137.24	167.42 137.18	168.09 137.19	168.74 137.05	169.38 136.95	170.01 136.79	170.63 136.69	171.24 136.58	171.84 136.45	172.43 136.32	173.01 136.18	173.58 136.05	174.15 135.91	174.70 135.76
Manufacturing Wholesale Trade	163.95 137.11 88.54	164.67 137.82 91.33	165.37 137.49 92.52	166.07 137.68 94.25	166.75 137.24 95.44	167.42 137.18 96.40	168.09 137.19 97.26	168.74 137.05 98.03	169.38 136.95 98.75	170.01 136.79 99.42	170.63 136.69 100.07	171.24 136.58 100.68	171.84 136.45 101.28	172.43 136.32 101.85	173.01 136.18 102.41	173.58 136.05 102.95	174.15 135.91 103.47	174.70 135.76 103.97
Manufacturing Wholesale Trade Trans./Warehouse/Utilities	163.95 137.11 88.54 152.84	164.67 137.82 91.33 156.39	165.37 137.49 92.52 159.97	166.07 137.68 94.25 163.58	166.75 137.24 95.44 167.22	167.42 137.18 96.40 170.90	168.09 137.19 97.26 174.61	168.74 137.05 98.03 178.35	169.38 136.95 98.75 182.13	170.01 136.79 99.42 185.94	170.63 136.69 100.07 189.79	171.24 136.58 100.68 193.68	171.84 136.45 101.28 197.61	172.43 136.32 101.85 201.58	173.01 136.18 102.41 205.59	173.58 136.05 102.95 209.64	174.15 135.91 103.47 213.74	174.70 135.76 103.97 217.88
Manufacturing Wholesale Trade Trans./Warehouse/Utilities % Change Construction	163.95 137.11 88.54 152.84 7.7%	164.67 137.82 91.33 156.39 0.4%	165.37 137.49 92.52 159.97 0.4%	166.07 137.68 94.25 163.58 0.4%	166.75 137.24 95.44 167.22 0.4%	167.42 137.18 96.40 170.90 0.4%	168.09 137.19 97.26 174.61 0.4%	168.74 137.05 98.03 178.35 0.4%	169.38 136.95 98.75 182.13 0.4%	170.01 136.79 99.42 185.94 0.4%	170.63 136.69 100.07 189.79 0.4%	171.24 136.58 100.68 193.68 0.4%	171.84 136.45 101.28 197.61 0.4%	172.43 136.32 101.85 201.58 0.3%	173.01 136.18 102.41 205.59 0.3%	173.58 136.05 102.95 209.64 0.3%	174.15 135.91 103.47 213.74 0.3%	174.70 135.76 103.97 217.88 0.3%

Source: Woods & Poole

Office Demand Growth From 2020 To 2021

Office Demand Analysis

By the end of 2021, our employment-based demand model yields approximately 28 million square feet of office space demanded in the Dallas-Ft Worth MSA, though we do not suggest any supportable office space demanded at the Subject Property. The total office space demanded by the end of 2021 is relatively high since it is rebounding off of negative space demanded in 2020 due to the COVID-19 pandemic.

		2020			2021		2020	to 2021
Industry	Total Employment 1/	Occupied in Office Buildings 2/	No. Employed in Office Buildings	Total Employment 3/	Occupied in Office Buildings	No. Employed in Office Buildings	Total Emp. Growth in Office Buildings	New Office Space Needed 4/
T 1''' 10" U								
Traditional Office Users								
Finance Activities	448,858	70%	314,201	472,376	70%	330,663	16,463	4,115,650
Information	94,915	50%	47,458	99,740	50%	49,870	2,413	603,125
Professional/Business Services	1,154,550	70%	808,185	1,250,827	70%	875,579	67,394	16,848,475
Education/Health Services	536,178	15%	80,427	579,799	15%	86,970	6,543	1,635,788
Leisure/Hospitality	394,525	10%	39,453	512,028	10%	51,203	11,750	2,937,575
Other Services	280,501	15%	42,075	313,397	15%	47,010	4,934	1,233,600
Government	441,174	15%	66,176	454,853	15%	68,228	2,052	512,963
Non-Traditional Office Users								
Mining	55,941	2.5%	1,399	65,757	2.5%	1,644	245	61,350
Construction	321,847	2.5%	8,046	331,721	2.5%	8,293	247	61,712
Manufacturing	298,359	2.5%	7,459	310,908	2.5%	7,773	314	78,431
Wholesale Trade	216,760	2.5%	5,419	223,262	2.5%	5,582	163	40,638
Retail Trade	454,624	2.5%	11,366	476,354	2.5%	11,909	543	135,813
Transportation/Utilities	320,393	2.5%	8,010	335,720	2.5%	8,393	383	95,794
Total	5,018,625	20%	1,439,672	5,426,742	20%	1,553,115	113,444	28,360,913
Annual Average								28,360,913
					Estimated Annual Ca	nture: PLANO/ ALL	FN SUBMARKET (%)	20.0% - 30.0%

Notes:

1/ Per Woods and Poole Economics, Inc.

2/ Zonda Estimate

3/ Per Woods and Poole Economics, Inc.

Estimated Annual Capture: PLANO/ ALLEN SUBMARKET (%) 20.0% - 30.0% Est. Annual Office Space Absorption: PLANO/ ALLEN SUBMARKET (SF) 5,672,182 - 8,508,274

Estimated Annual Capture: CELINA DYNAVEST (%) 5/ 0.0% - 0.0%

Est. Annual Office Space Absorption: CELINA DYNAVEST (SF)
Annual Average (SF): 0

^{4/} Assumes 250 square feet per employee for traditional office users and 250 square feet per employee for non-traditional office users.

^{5/} Reflects estimated capture rate of the Plano/ Allen submarket's capture of office inventory

Office Demand Growth From 2021 To 2022

Office Demand Analysis

By the end of 2022, our employment-based demand model yields approximately 12 million square feet of office space demanded in the Dallas-Ft Worth MSA, though we do not suggest any supportable office space demanded at the Subject Property.

	2021				2022		2021	1 to 2022	
Industry	Total Employment 1/	Occupied in Office Buildings 2/	No. Employed in Office Buildings	Total Employment 3/	Occupied in Office Buildings	No. Employed in Office Buildings	Total Emp. Growth in Office Buildings	New Office Space Needed 4/	
maustry	Employment i/	ZI	Office Buildings	Employment 3/	Buildings	Office Buildings	Buildings	Needed 4/	
Traditional Office Users									
Finance Activities	472,376	70%	330,663	493,570	70%	345,499	14,836	3,708,950	
Information	99,740	50%	49,870	99,716	50%	49,858	(12)	(3,000)	
Professional/Business Services	1,250,827	70%	875,579	1,289,480	70%	902,636	27,057	6,764,275	
Education/Health Services	579,799	15%	86,970	598,593	15%	89,789	2,819	704,775	
Leisure/Hospitality	512,028	10%	51,203	526,483	10%	52,648	1,446	361,375	
Other Services	313,397	15%	47,010	320,978	15%	48,147	1,137	284,288	
Government	454,853	15%	68,228	458,646	15%	68,797	569	142,237	
Non-Traditional Office Users									
Mining	65,757	2.5%	1,644	66,273	2.5%	1,657	13	3,225	
Construction	331,721	2.5%	8,293	334,715	2.5%	8,368	75	18,713	
Manufacturing	310,908	2.5%	7,773	309,714	2.5%	7,743	(30)	(7,463)	
Wholesale Trade	223,262	2.5%	5,582	223,585	2.5%	5,590	8	2,019	
Retail Trade	476,354	2.5%	11,909	478,460	2.5%	11,962	53	13,162	
Transportation/Utilities	335,720	2.5%	8,393	343,579	2.5%	8,589	196	49,119	
Total Annual Average	5,426,742	20%	1,553,115	5,543,792	20%	1,601,282	48,167	12,041,675 12,041,675	
, illiaai , worago	<u>I</u>				Estimated Annual Ca	inture: PLANO/ ALLI	EN SUBMARKET (%)	20.0% - 30.0%	

Notes:

1/ Per Woods and Poole Economics, Inc.

2/ Zonda Estimate

3/ Per Woods and Poole Economics, Inc.

5/ Reflects estimated capture rate of the Plano/ Allen submarket's capture of office inventory

Estimated Annual Capture: PLANO/ ALLEN SUBMARKET (%) 20.0% - 30.0% Est. Annual Office Space Absorption: PLANO/ ALLEN SUBMARKET (SF) 2,408,335 - 3,612,503

Estimated Annual Capture: CELINA DYNAVEST (%) 5/ 0.0% - 0.0%

Est. Annual Office Space Absorption: CELINA DYNAVEST (SF)
Annual Average (SF): 0

^{4/} Assumes 250 square feet per employee for traditional office users and 250 square feet per employee for non-traditional office users.



Office Demand Growth From 2022 To 2023

Office Demand Analysis

By the end of 2023, our employment-based demand model yields approximately 23,394 square feet of supportable office space demanded annually at the Subject Property.

		2022			2023		2022	to 2023
Industry	Total Employment 1/	Occupied in Office Buildings 2/	No. Employed in Office Buildings	Total Employment 3/	Occupied in Office Buildings	No. Employed in Office Buildings	Total Emp. Growth in Office Buildings	New Office Space Needed 4/
Traditional Office Users								
Finance Activities	493,570	70%	345,499	514,969	70%	360,478	14,979	3,744,825
Information	99,716	50%	49,858	99,687	50%	49,844	(15)	(3,625)
Professional/Business Services	1,289,480	70%	902,636	1,325,788	70%	928,052	25,416	6,353,900
Education/Health Services	598,593	15%	89,789	617,880	15%	92,682	2,893	723,262
Leisure/Hospitality	526,483	10%	52,648	541,080	10%	54,108	1,460	364,925
Other Services	320,978	15%	48,147	328,639	15%	49,296	1,149	287,288
Government	458,646	15%	68,797	462,440	15%	69,366	569	142,275
Non-Traditional Office Users								
Mining	66,273	2.5%	1,657	66,791	2.5%	1,670	13	3,238
Construction	334,715	2.5%	8,368	337,714	2.5%	8,443	75	18,744
Manufacturing	309,714	2.5%	7,743	309,151	2.5%	7,729	(14)	(3,519)
Wholesale Trade	223.585	2.5%	5,590	224.027	2.5%	5,601	11	2,763
Retail Trade	478.460	2.5%	11,962	480.643	2.5%	12,016	55	13,644
Transportation/Utilities	343,579	2.5%	8,589	351,467	2.5%	8,787	197	49,300
Total	5,543,792	20%	1,601,282	5,660,276	20%	1,648,070	46,788	11,697,019
Annual Average								11,697,019
					Estimated Annual Ca	apture: PLANO/ ALL	EN SUBMARKET (%)	10.0% - 15.0%

Notes:

1/ Per Woods and Poole Economics, Inc.

2/ Zonda Estimate

3/ Per Woods and Poole Economics, Inc.

Est. Annual Office Space Absorption: PLANO/ ALLEN SUBMARKET (SF) 1,169,702 - 1,754,553

Estimated Annual Capture: CELINA DYNAVEST (%) 5/ 1.0% - 2.0% Est. Annual Office Space Absorption: CELINA DYNAVEST (SF) 11,697 - 35,091 Annual Average (SF): 23,394

^{4/} Assumes 250 square feet per employee for traditional office users and 250 square feet per employee for non-traditional office users.

^{5/} Reflects estimated capture rate of the Plano/ Allen submarket's capture of office inventory



Office Demand Growth From 2023 To 2024

Office Demand Analysis

By the end of 2024, our employment-based demand model yields approximately 23,863 square feet of supportable office space demanded annually at the Subject Property.

	2023				2024		2023 to 2024		
Industry	Total Employment 1/	Occupied in Office Buildings 2/	No. Employed in Office Buildings	Total Employment 3/	Occupied in Office Buildings	No. Employed in Office Buildings	Total Emp. Growth in Office Buildings	New Office Space Needed 4/	
Traditional Office Users									
Finance Activities	514,969	70%	360,478	536,544	70%	375,581	15,102	3,775,625	
Information	99,687	50%	49,844	99.652	50%	49,826	(18)	(4,375)	
Professional/Business Services	1,325,788	70%	928,052	1,363,105	70%	954,174	26,122	6,530,475	
Education/Health Services	617,880	15%	92,682	637,669	15%	95,650	2,968	742,087	
Leisure/Hospitality	541,080	10%	54,108	555,824	10%	55,582	1,474	368,600	
Other Services	328,639	15%	49,296	336,383	15%	50,457	1,162	290,400	
Government	462,440	15%	69,366	466,235	15%	69,935	569	142,313	
Non-Traditional Office Users									
Mining	66,791	2.5%	1,670	67,316	2.5%	1,683	13	3,281	
Construction	337,714	2.5%	8,443	340,717	2.5%	8,518	75	18,769	
Manufacturing	309,151	2.5%	7,729	308,819	2.5%	7,720	(8)	(2,075)	
Wholesale Trade	224,027	2.5%	5,601	224,529	2.5%	5,613	13	3,138	
Retail Trade	480,643	2.5%	12,016	482,872	2.5%	12,072	56	13,931	
Transportation/Utilities	351,467	2.5%	8,787	359,391	2.5%	8,985	198	49,525	
Total Annual Average	5,660,276	20%	1,648,070	5,779,056	20%	1,695,797	47,727	11,931,694 11,931,694	
					Estimated Annual C	apture: PLANO/ ALLI	EN SUBMARKET (%)	10.0% - 15.0%	

Notes:

1/ Per Woods and Poole Economics, Inc.

2/ Zonda Estimate

3/ Per Woods and Poole Economics, Inc.

Est. Annual Office Space Absorption: PLANO/ ALLEN SUBMARKET (SF) 1,193,169 - 1,789,754

Estimated Annual Capture: CELINA DYNAVEST (%) 5/ 1.0% - 2.0% Est. Annual Office Space Absorption: CELINA DYNAVEST (SF) 11,932 - 35,795 23,863 Annual Average (SF):

^{4/} Assumes 250 square feet per employee for traditional office users and 250 square feet per employee for non-traditional office users.

^{5/} Reflects estimated capture rate of the Plano/ Allen submarket's capture of office inventory

Office Demand Growth From 2024 To 2025

Office Demand Analysis

By the end of 2025, our employment-based demand model yields approximately 23,960 square feet of supportable office space demanded annually at the Subject Property.

	2024			2025		2024 to 2025		
Industry	Total Employment 1/	Occupied in Office Buildings 2/	No. Employed in Office Buildings	Total Employment 3/	Occupied in Office Buildings	No. Employed in Office Buildings	Total Emp. Growth in Office Buildings	New Office Space Needed 4/
T 1::: 105 U								
Traditional Office Users	500 544	700/	075 504	550.004	700/	000 004	45.000	0.005.705
Finance Activities	536,544	70%	375,581	558,291	70%	390,804	15,223	3,805,725
Information	99,652	50%	49,826	99,614	50%	49,807	(19)	(4,750)
Professional/Business Services	1,363,105	70%	954,174	1,400,367	70%	980,257	26,083	6,520,850
Education/Health Services	637,669	15%	95,650	657,972	15%	98,696	3,045	761,363
Leisure/Hospitality	555,824	10%	55,582	570,723	10%	57,072	1,490	372,475
Other Services	336,383	15%	50,457	344,209	15%	51,631	1,174	293,475
Government	466,235	15%	69,935	470,026	15%	70,504	569	142,162
Non-Traditional Office Users								
Mining	67,316	2.5%	1,683	67,845	2.5%	1,696	13	3,306
Construction	340,717	2.5%	8,518	343,731	2.5%	8,593	75	18,837
Manufacturing	308.819	2.5%	7,720	308.689	2.5%	7.717	(3)	(813)
Wholesale Trade	224.529	2.5%	5,613	225,063	2.5%	5,627	13	3,338
Retail Trade	482,872	2.5%	12,072	485,135	2.5%	12,128	57	14,144
Transportation/Utilities	359,391	2.5%	8,985	367,348	2.5%	9,184	199	49,731
Total	5,779,056	20%	1,695,797	5.899.013	20%	1,743,716	47,919 [11,979,844
Annual Average	3,1.3,000	2370	.,555,161	5,555,616		.,,, 10	,510	11,979,844
					Estimated Annual C	apture: PLANO/ ALL	EN SUBMARKET (%)	10.0% - 15.0%

Notes:

1/ Per Woods and Poole Economics, Inc.

2/ Zonda Estimate

3/ Per Woods and Poole Economics, Inc.

5/ Reflects estimated capture rate of the Plano/ Allen submarket's capture of office inventory

Estimated Annual Capture: PLANO/ ALLEN SUBMARKET (%) 10.0% - 15.0%

Est. Annual Office Space Absorption: PLANO/ ALLEN SUBMARKET (SF) 1,197,984 - 1,796,977

Estimated Annual Capture: CELINA DYNAVEST (%) 5/ 1.0% - 2.0%

Est. Annual Office Space Absorption: CELINA DYNAVEST (SF) 11,980 - 35,940

Annual Average (SF): 23,960

^{4/} Assumes 250 square feet per employee for traditional office users and 250 square feet per employee for non-traditional office users.

Office Demand Growth From 2025 To 2026

Office Demand Analysis

By the end of 2026, our employment-based demand model yields approximately 49,712 square feet of supportable office space demanded annually at the Subject Property.

		2025			2026		2025	to 2026
Industry	Total Employment 1/	Occupied in Office Buildings 2/	No. Employed in Office Buildings	Total Employment 3/	Occupied in Office Buildings	No. Employed in Office Buildings	Total Emp. Growth in Office Buildings	New Office Space Needed 4/
mucuy								
Traditional Office Users								
Finance Activities	558,291	70%	390,804	580,208	70%	406,146	15,342	3,835,475
Information	99,614	50%	49,807	99,570	50%	49,785	(22)	(5,500)
Professional/Business Services	1,400,367	70%	980,257	1,438,792	70%	1,007,154	26,898	6,724,375
Education/Health Services	657,972	15%	98,696	678,774	15%	101,816	3,120	780,075
Leisure/Hospitality	570,723	10%	57,072	585,774	10%	58,577	1,505	376,275
Other Services	344,209	15%	51,631	352,118	15%	52,818	1,186	296,588
Government	470,026	15%	70,504	473,823	15%	71,073	570	142,388
Non-Traditional Office Users								
Mining	67,845	2.5%	1,696	68,379	2.5%	1,709	13	3,338
Construction	343,731	2.5%	8,593	346,749	2.5%	8,669	75	18,863
Manufacturing	308,689	2.5%	7,717	308,271	2.5%	7,707	(10)	(2,612)
Wholesale Trade	225,063	2.5%	5,627	225,605	2.5%	5,640	14	3,387
Retail Trade	485,135	2.5%	12,128	487,415	2.5%	12,185	57	14,250
Transportation/Utilities	367,348	2.5%	9,184	375,339	2.5%	9,383	200	49,944
Total Annual Average	5,899,013	20%	1,743,716	6,020,817	20%	1,792,664	48,947	12,236,844 12,236,844
	!				Estimated Annual C	apture: PLANO/ ALL	EN SUBMARKET (%)	7.5% - 12.5%
Notos				F-4 A		entions DIANO/ALLE	` '	

Notes:

1/ Per Woods and Poole Economics, Inc.

2/ Zonda Estimate

3/ Per Woods and Poole Economics, Inc.

Est. Annual Office Space Absorption: PLANO/ ALLEN SUBMARKET (SF) 917,763 - 1,529,605

Estimated Annual Capture: CELINA DYNAVEST (%) 5/ 2.5% - 5.0% Est. Annual Office Space Absorption: CELINA DYNAVEST (SF) 22,944 - 76,480 Annual Average (SF): 49,712

^{4/} Assumes 250 square feet per employee for traditional office users and 250 square feet per employee for non-traditional office users.

^{5/} Reflects estimated capture rate of the Plano/ Allen submarket's capture of office inventory

Office Demand Growth From 2026 To 2027

Office Demand Analysis

By the end of 2027, our employment-based demand model yields approximately 50,284 square feet of supportable office space demanded annually at the Subject Property.

		2026			2027		2026 to 2027		
Industry	Total Employment 1/	Occupied in Office Buildings 2/	No. Employed in Office Buildings	Total Employment 3/	Occupied in Office Buildings	No. Employed in Office Buildings	Total Emp. Growth in Office Buildings	New Office Space Needed 4/	
Traditional Office Users									
Finance Activities	580,208	70%	406,146	602,279	70%	421,595	15,450	3,862,425	
Information	99,570	50%	49.785	99,523	50%	49.762	(24)	(5,875)	
Professional/Business Services	1,438,792	70%	1,007,154	1,477,730	70%	1,034,411	27,257	6,814,150	
Education/Health Services	678,774	15%	101,816	700,064	15%	105,010	3,194	798,375	
Leisure/Hospitality	585,774	10%	58,577	600,979	10%	60,098	1,521	380,125	
Other Services	352,118	15%	52,818	360,107	15%	54,016	1,198	299,588	
Government	473,823	15%	71,073	477,614	15%	71,642	569	142,162	
Non-Traditional Office Users									
Mining	68,379	2.5%	1,709	68,920	2.5%	1,723	14	3,381	
Construction	346,749	2.5%	8,669	349,774	2.5%	8,744	76	18,906	
Manufacturing	308,271	2.5%	7,707	307,722	2.5%	7,693	(14)	(3,431)	
Wholesale Trade	225,605	2.5%	5,640	226,142	2.5%	5,654	13	3,356	
Retail Trade	487,415	2.5%	12,185	489,700	2.5%	12,243	57	14,281	
Transportation/Utilities	375,339	2.5%	9,383	383,359	2.5%	9,584	201	50,125	
Total	6,020,817	20%	1,792,664	6,143,913	20%	1,842,174	49,510	12,377,569	
Annual Average								12,377,569	
					Estimated Annual C	apture: PLANO/ ALL	EN SUBMARKET (%)	7.5% - 12.5%	
Notes:				Est. Annu	al Office Space Absor	ption: PLANO/ ALLE	N SUBMARKET (SF)	928.318 - 1.547.196	

Notes:

1/ Per Woods and Poole Economics, Inc.

^{2/} Zonda Estimate

^{3/} Per Woods and Poole Economics, Inc.

^{4/} Assumes 250 square feet per employee for traditional office users and 250 square feet per employee for non-traditional office users.

^{5/} Reflects estimated capture rate of the Plano/ Allen submarket's capture of office inventory



Office Demand Growth From 2027 To 2028

Office Demand Analysis

By the end of 2028, our employment-based demand model yields approximately 50,551 square feet of supportable office space demanded annually at the Subject Property.

		2027			2028		2027	to 2028
Industry	Total Employment 1/	Occupied in Office Buildings 2/	No. Employed in Office Buildings	Total Employment 3/	Occupied in Office Buildings	No. Employed in Office Buildings	Total Emp. Growth in Office Buildings	New Office Space Needed 4/
Traditional Office Users								
	600.070	700/	404 505	604 540	70%	407.450	45 500	2 200 775
Finance Activities	602,279	70%	421,595	624,512		437,158	15,563	3,890,775
Information	99,523	50%	49,762	99,471	50%	49,736	(26)	(6,500)
Professional/Business Services	1,477,730	70%	1,034,411	1,516,739	70%	1,061,717	27,306	6,826,575
Education/Health Services	700,064	15%	105,010	721,825	15%	108,274	3,264	816,037
Leisure/Hospitality	600,979	10%	60,098	616,342	10%	61,634	1,536	384,075
Other Services	360,107	15%	54,016	368,180	15%	55,227	1,211	302,738
Government	477,614	15%	71,642	481,404	15%	72,211	569	142,125
Non-Traditional Office Users								
Mining	68,920	2.5%	1,723	69,462	2.5%	1,737	14	3,388
Construction	349,774	2.5%	8,744	352,810	2.5%	8,820	76	18,975
Manufacturing	307,722	2.5%	7,693	307,302	2.5%	7,683	(11)	(2,625)
Wholesale Trade	226,142	2.5%	5,654	226,664	2.5%	5,667	13	3,263
Retail Trade	489.700	2.5%	12.243	491.974	2.5%	12,299	57	14,213
Transportation/Utilities	383,359	2.5%	9,584	391,419	2.5%	9,785	202	50,375
Total	6,143,913	20%	1,842,174	6,268,104	20%	1,891,948	49.774	12,443,413
Annual Average	1, 2,010		,,	-,,		, ,	.,	12,443,413
					Estimated Annual Ca	apture: PLANO/ ALLI	EN SUBMARKET (%)	7.5% - 12.5%
Notes:				Est. Annu	al Office Space Absor	ption: PLANO/ ALLE	N SUBMARKET (SF)	933,256 - 1,555,427

Notes:

1/ Per Woods and Poole Economics, Inc.

2/ Zonda Estimate

3/ Per Woods and Poole Economics, Inc.

5/ Reflects estimated capture rate of the Plano/ Allen submarket's capture of office inventory

^{4/} Assumes 250 square feet per employee for traditional office users and 250 square feet per employee for non-traditional office users.

Office Demand Growth From 2028 To 2029

Office Demand Analysis

By the end of 2029, our employment-based demand model yields approximately 51,177 square feet of supportable office space demanded annually at the Subject Property.

		2028			2029		2028	to 2029
Industry	Total Employment 1/	Occupied in Office Buildings 2/	No. Employed in Office Buildings	Total Employment 3/	Occupied in Office Buildings	No. Employed in Office Buildings	Total Emp. Growth in Office Buildings	New Office Space Needed 4/
	. ,			. ,				
Traditional Office Users								
Finance Activities	624,512	70%	437,158	646,890	70%	452,823	15,665	3,916,150
Information	99,471	50%	49,736	99,411	50%	49,706	(30)	(7,500)
Professional/Business Services	1,516,739	70%	1,061,717	1,556,347	70%	1,089,443	27,726	6,931,400
Education/Health Services	721,825	15%	108,274	744,056	15%	111,608	3,335	833,662
Leisure/Hospitality	616,342	10%	61,634	631,870	10%	63,187	1,553	388,200
Other Services	368,180	15%	55,227	376,332	15%	56,450	1,223	305,700
Government	481,404	15%	72,211	485,192	15%	72,779	568	142,050
Non-Traditional Office Users								
Mining	69,462	2.5%	1,737	70,013	2.5%	1,750	14	3,444
Construction	352,810	2.5%	8,820	355,851	2.5%	8,896	76	19,006
Manufacturing	307,302	2.5%	7,683	306,909	2.5%	7,673	(10)	(2,456)
Wholesale Trade	226,664	2.5%	5,667	227,161	2.5%	5,679	12	3,106
Retail Trade	491,974	2.5%	12,299	494,235	2.5%	12,356	57	14,131
Transportation/Utilities	391,419	2.5%	9,785	399,513	2.5%	9,988	202	50,587
Total	6,268,104	20%	1,891,948	6,393,780	20%	1,942,337	50,390	12,597,481
Annual Average								12,597,481
					Estimated Annual C	apture: PLANO/ ALL	EN SUBMARKET (%)	7.5% - 12.5%

Notes:

1/ Per Woods and Poole Economics, Inc.

2/ Zonda Estimate

3/ Per Woods and Poole Economics, Inc.

Estimated Annual Capture: PLANO/ ALLEN SUBMARKET (%) 7.5% - 12.5%
Est. Annual Office Space Absorption: PLANO/ ALLEN SUBMARKET (SF) 944,811 - 1,574,685

Estimated Annual Capture: CELINA DYNAVEST (%) 5/ 2.5% - 5.0%
Est. Annual Office Space Absorption: CELINA DYNAVEST (SF) 23,620 - 78,734

Annual Average (SF): 51,177

^{4/} Assumes 250 square feet per employee for traditional office users and 250 square feet per employee for non-traditional office users.

^{5/} Reflects estimated capture rate of the Plano/ Allen submarket's capture of office inventory



Office Demand Growth From 2029 To 2030

Office Demand Analysis

By the end of 2030, our employment-based demand model yields approximately 54,124 square feet of supportable office space demanded annually at the Subject Property.

		2029			2030		2029	to 2030
	Total	Occupied in Office Buildings	No. Employed in	Total	Occupied in Office	No. Employed in	Total Emp. Growth in Office	New Office Space
Industry	Employment 1/	2/	Office Buildings	Employment 3/	Buildings	Office Buildings	Buildings	Needed 4/
Traditional Office Users								
Finance Activities	646,890	70%	452,823	669,406	70%	468,584	15,761	3,940,300
Information	99,411	50%	49,706	99,348	50%	49,674	(32)	(7,875)
Professional/Business Services	1,556,347	70%	1,089,443	1,596,467	70%	1,117,527	28,084	7,021,000
Education/Health Services	744,056	15%	111,608	766,736	15%	115,010	3,402	850,500
Leisure/Hospitality	631,870	10%	63,187	647,557	10%	64,756	1,569	392,175
Other Services	376,332	15%	56,450	384,570	15%	57,686	1,236	308,925
Government	485, 192	15%	72,779	488,986	15%	73,348	569	142,275
Non-Traditional Office Users								
Mining	70,013	2.5%	1,750	70,566	2.5%	1,764	14	3,456
Construction	355,851	2.5%	8,896	358,901	2.5%	8,973	76	19,063
Manufacturing	306,909	2.5%	7,673	306,500	2.5%	7,663	(10)	(2,556)
Wholesale Trade	227,161	2.5%	5,679	227,634	2.5%	5,691	12	2,956
Retail Trade	494,235	2.5%	12,356	496,474	2.5%	12,412	56	13,994
Transportation/Utilities	399,513	2.5%	9,988	407,644	2.5%	10,191	203	50,819
Total Annual Average	6,393,780	20%	1,942,337	6,520,789	20%	1,993,278	50,940	12,735,031 12,735,031
/ Wilder / Worldge					5.0% - 6.0%			

Notes:

1/ Per Woods and Poole Economics, Inc.

2/ Zonda Estimate

3/ Per Woods and Poole Economics, Inc.

5/ Reflects estimated capture rate of the Plano/ Allen submarket's capture of office inventory

Est. Annual Office Space Absorption: PLANO/ ALLEN SUBMARKET (SF) 636,752 - 764,102

Estimated Annual Capture: CELINA DYNAVEST (%) 5/ 5.0% - 10.0% Est. Annual Office Space Absorption: CELINA DYNAVEST (SF) 31,838 - 76,410 Annual Average (SF): 54,124

^{4/} Assumes 250 square feet per employee for traditional office users and 250 square feet per employee for non-traditional office users.

Office Demand Growth From 2030 To 2031

Office Demand Analysis

By the end of 2031, our employment-based demand model yields approximately 54,803 square feet of supportable office space demanded annually at the Subject Property.

		2030			2031		2030	to 2031
Industry	Total Employment 1/	Occupied in Office Buildings 2/	No. Employed in Office Buildings	Total Employment 3/	Occupied in Office Buildings	No. Employed in Office Buildings	Total Emp. Growth in Office Buildings	New Office Space Needed 4/
madaly	Limployment ii	4 1	Office Buildings	Employment of	Dananigs	Onice Buildings	Dunungs	Necucu 4
Traditional Office Users								
Finance Activities	669,406	70%	468,584	692,062	70%	484,443	15,859	3,964,800
Information	99,348	50%	49,674	99,279	50%	49,640	(35)	(8,625)
Professional/Business Services	1,596,467	70%	1,117,527	1,637,239	70%	1,146,067	28,540	7,135,100
Education/Health Services	766,736	15%	115,010	789,815	15%	118,472	3,462	865,463
Leisure/Hospitality	647,557	10%	64,756	663,423	10%	66,342	1,587	396,650 311,963
Other Services	384,570	15%	57,686	392,889	15%	58,933	1,248	
Government	488,986	15%	73,348	492,777	15%	73,917	569	142,163
Non-Traditional Office Users								
Mining	70,566	2.5%	1,764	71,126	2.5%	1,778	14	3,500
Construction	358,901	2.5%	8,973	361,960	2.5%	9,049	76	19,119
Manufacturing	306,500	2.5%	7,663	306,037	2.5%	7,651	(12)	(2,894)
Wholesale Trade	227,634	2.5%	5,691	228,080	2.5%	5,702	11	2,787
Retail Trade	496,474	2.5%	12,412	498,687	2.5%	12,467	55	13,831
Transportation/Utilities	407,644	2.5%	10,191	415,810	2.5%	10,395	204	51,037
Total Annual Average	6,520,789	20%	1,993,278	6,649,184	20%	2,044,857	51,580	12,894,894 12,894,894
Alliluai Avelage								· · ·
					Estimated Annual C	apture: PLANO/ ALL	EN SUBMARKET (%)	5.0% - 6.0%
Mata a.				F-4 A	al Office Cueses Abase	C BLANGLALLE	NI OLIDALA DIZET ZOEN	C44 74E 772 CO4

Notes:

1/ Per Woods and Poole Economics, Inc.

2/ Zonda Estimate

3/ Per Woods and Poole Economics, Inc.

5/ Reflects estimated capture rate of the Plano/ Allen submarket's capture of office inventory

Est. Annual Office Space Absorption: PLANO/ ALLEN SUBMARKET (SF) 644,745 - 773,694 Estimated Annual Capture: CELINA DYNAVEST (%) 5/ 5.0% - 10.0%

> Est. Annual Office Space Absorption: CELINA DYNAVEST (SF) 32,237 - 77,369 54,803 Annual Average (SF):

^{4/} Assumes 250 square feet per employee for traditional office users and 250 square feet per employee for non-traditional office users.

Office Demand Growth From 2031 To 2032

Office Demand Analysis

By the end of 2032, our employment-based demand model yields approximately 55,373 square feet of supportable office space demanded annually at the Subject Property.

		2031			2032		2031	to 2032
Industry	Total Employment 1/	Occupied in Office Buildings 2/	No. Employed in Office Buildings	Total Employment 3/	Occupied in Office Buildings	No. Employed in Office Buildings	Total Emp. Growth in Office Buildings	New Office Space Needed 4/
Traditional Office Users								
Finance Activities	692,062	70%	484,443	714,849	70%	500,394	15,951	3,987,725
Information	99,279	50%	49,640	99,203	50%	49,602	(38)	(9,500)
Professional/Business Services	1,637,239	70%	1,146,067	1,678,529	70%	1,174,970	28,903	7,225,750
Education/Health Services	789,815	15%	118,472	813,270	15%	121,991	3,518	879,563
Leisure/Hospitality	663,423	10%	66,342	679,453	10%	67,945	1,603	400,750
Other Services	392,889	15%	58,933	401,291	15%	60,194	1,260	315,075
Government	492,777	15%	73,917	496,572	15%	74,486	569	142,313
Non-Traditional Office Users								
Mining	71,126	2.5%	1,778	71,692	2.5%	1,792	14	3,538
Construction	361,960	2.5%	9,049	365,028	2.5%	9,126	77	19,175
Manufacturing	306,037	2.5%	7,651	305,568	2.5%	7,639	(12)	(2,931)
Wholesale Trade	228,080	2.5%	5,702	228,499	2.5%	5,712	10	2,619
Retail Trade	498,687	2.5%	12,467	500,871	2.5%	12,522	55	13,650
Transportation/Utilities	415,810	2.5%	10,395	424,015	2.5%	10,600	205	51,281
Total	6,649,184	20%	2,044,857	6.778.840	20%	2,096,973	52,116 Г	13,029,006
Annual Average	0,049,184	20%	2,0 44 ,857	0,778,840	20%	2,090,973	52,110	13,029,006
<u> </u>	•				5.0% - 6.0%			
Notes:				Est. Annu	651,450 - 781,740			

Notes:

1/ Per Woods and Poole Economics, Inc.

2/ Zonda Estimate

3/ Per Woods and Poole Economics, Inc.

5/ Reflects estimated capture rate of the Plano/ Allen submarket's capture of office inventory

	Estimated Annual Capture: CELINA DYNAVEST (%) 5/	5.0% - 10.0%	
E	st. Annual Office Space Absorption: CELINA DYNAVEST (SF)	32,573 - 78,174	
	Annual Avorago (SE):	55 37 3	

^{4/} Assumes 250 square feet per employee for traditional office users and 250 square feet per employee for non-traditional office users.

Office Demand Growth From 2032 To 2033

Office Demand Analysis

By the end of 2033, our employment-based demand model yields approximately 55,945 square feet of supportable office space demanded annually at the Subject Property.

		2032			2033		2032 to 2033		
Industry	Total Employment 1/	Occupied in Office Buildings 2/	No. Employed in Office Buildings	Total Employment 3/	Occupied in Office Buildings	No. Employed in Office Buildings	Total Emp. Growth in Office Buildings	New Office Space Needed 4/	
Traditional Office Users									
	744.040	700/	500.004	707 700	700/	E40 400	40.040	4 040 005	
Finance Activities	714,849	70%	500,394	737,768	70%	516,438	16,043	4,010,825	
Information	99,203	50%	49,602	99,123	50%	49,562	(40)	(10,000)	
Professional/Business Services	1,678,529	70%	1,174,970	1,720,336	70%	1,204,235	29,265	7,316,225	
Education/Health Services	813,270	15%	121,991	837,104	15%	125,566	3,575	893,775	
Leisure/Hospitality	679,453	10%	67,945	695,657	10%	69,566	1,620	405,100	
Other Services	401,291	15%	60,194	409,776	15%	61,466	1,273	318,188	
Government	496,572	15%	74,486	500,365	15%	75,055	569	142,237	
Non-Traditional Office Users									
Mining	71,692	2.5%	1,792	72,262	2.5%	1,807	14	3,563	
Construction	365,028	2.5%	9,126	368,105	2.5%	9,203	77	19,231	
Manufacturing	305,568	2.5%	7,639	305,110	2.5%	7,628	(11)	(2,863)	
Wholesale Trade	228,499	2.5%	5,712	228,888	2.5%	5.722	l `10´	2,431	
Retail Trade	500,871	2.5%	12,522	503,017	2.5%	12,575	54	13,412	
Transportation/Utilities	424,015	2.5%	10,600	432,257	2.5%	10,806	206	51,512	
Total Annual Average	6,778,840	20%	2,096,973	6,909,768	20%	2,149,628	52,655	13,163,638 13,163,638	
					5.0% - 6.0%				

Notes:

1/ Per Woods and Poole Economics, Inc.

2/ Zonda Estimate

3/ Per Woods and Poole Economics, Inc.

5/ Reflects estimated capture rate of the Plano/ Allen submarket's capture of office inventory

Estimated Annual Capture: PLANO/ ALLEN SUBMARKET (%) 5.0% - 6.0%

Est. Annual Office Space Absorption: PLANO/ ALLEN SUBMARKET (SF) 658,182 - 789,818

Estimated Annual Capture: CELINA DYNAVEST (%) 5/ 5.0% - 10.0%

Est. Annual Office Space Absorption: CELINA DYNAVEST (SF) 32,909 - 78,982

Annual Average (SF): 55,945

^{4/} Assumes 250 square feet per employee for traditional office users and 250 square feet per employee for non-traditional office users.

Office Demand Growth From 2033 To 2034

Office Demand Analysis

By the end of 2034, our employment-based demand model yields approximately 56,608 square feet of supportable office space demanded annually at the Subject Property.

		2033			2034		2033	to 2034
Industry	Total Employment 1/	Occupied in Office Buildings 2/	No. Employed in Office Buildings	Total Employment 3/	Occupied in Office Buildings	No. Employed in Office Buildings	Total Emp. Growth in Office Buildings	New Office Space Needed 4/
Traditional Office Users								
Finance Activities	737.768	70%	516,438	760,822	70%	532,575	16,138	4,034,450
Information	99.123	50%	49,562	99,038	50%	49,519	(43)	(10,625)
Professional/Business Services	1,720,336	70%	1,204,235	1,762,779	70%	1,233,945	29,710	7,427,525
Education/Health Services	837,104	15%	125,566	861,310	15%	129,197	3,631	907,725
Leisure/Hospitality	695,657	10%	69,566	712,040	10%	71,204	1,638	409,575
Other Services	409.776	15%	61,466	418,342	15%	62,751	1,285	321,225
Government	500,365	15%	75,055	504,164	15% 75,625 570		142,462	
Non-Traditional Office Users								
Mining	72,262	2.5%	1,807	72,840	2.5%	1,821	14	3,612
Construction	368,105	2.5%	9,203	371,189	2.5%	9,280	77	19,275
Manufacturing	305,110	2.5%	7,628	304,645	2.5%	7,616	(12)	(2,906)
Wholesale Trade	228,888	2.5%	5,722	229,240	2.5%	5,731	9	2,200
Retail Trade	503.017	2.5%	12,575	505.124	2.5%	12,628	53	13,169
Transportation/Utilities	432,257	2.5%	10,806	440,534	2.5%	11,013	207	51,731
Total	6,909,768	20%	2,149,628	7,042,067	20%	2,202,905	53,278 [13,319,419
Annual Average	3,000,.00		_, , ,	.,0.2,00.		_,,_	33,2.3	13,319,419
·				Estimated Annual Capture: PLANO/ ALLEN SUBMARKET (%)				5.0% - 6.0%
Notes:				Est. Annu	665,971 - 799,165			

Notes:

1/ Per Woods and Poole Economics, Inc.

2/ Zonda Estimate

3/ Per Woods and Poole Economics, Inc.

5/ Reflects estimated capture rate of the Plano/ Allen submarket's capture of office inventory

Estimated Annual Capture: CELINA DYNAVEST (%) 5/	5.0% - 10.0%	Ī
Est. Annual Office Space Absorption: CELINA DYNAVEST (SF)	33,299 - 79,917	
Annual Average (SF):	56,608	

^{4/} Assumes 250 square feet per employee for traditional office users and 250 square feet per employee for non-traditional office users.

Office Demand Growth From 2034 To 2035

Office Demand Analysis

By the end of 2035, our employment-based demand model yields approximately 57,268 square feet of supportable office space demanded annually at the Subject Property.

		2034			2035		2034	to 2035
	Total	Occupied in Office Buildings	No. Employed in	Total	Occupied in Office	No. Employed in	Total Emp. Growth in Office	New Office Space
Industry	Employment 1/	2/	Office Buildings	Employment 3/	Buildings	Office Buildings	Buildings	Needed 4/
Traditional Office Users								
Finance Activities	760,822	70%	E22 E7E	784,012	70%	E40 000	16 000	4.059.250
	· '		532,575	,		548,808	16,233	4,058,250
Information	99,038	50%	49,519	98,944	50%	49,472	(47)	(11,750)
Professional/Business Services	1,762,779	70%	1,233,945	1,805,850	70%	1,264,095	30,150	7,537,425
Education/Health Services	861,310	15%	129,197	885,932	15%	132,890	3,693	923,325
Leisure/Hospitality	712,040	10%	71,204	728,607	10%	72,861	1,657	414,175
Other Services	418,342	15%	62,751	426,992	15%	64,049	1,298	324,375
Government	504,164	15%	75,625	507,955	15%	76,193	569	142,163
Non-Traditional Office Users								
Mining	72,840	2.5%	1,821	73,421	2.5%	1,836	15	3,631
Construction	371,189	2.5%	9,280	374,286	2.5%	9,357	77	19,356
Manufacturing	304,645	2.5%	7,616	304,166	2.5%	7,604	(12)	(2,994)
Wholesale Trade	229,240	2.5%	5,731	229,557	2.5%	5,739	8	1,981
Retail Trade	505,124	2.5%	12,628	507,190	2.5%	12,680	52	12,912
Transportation/Utilities	440,534	2.5%	11,013	448,853	2.5%	11,221	208	51,994
Total	7,042,067	20%	2,202,905	7,175,765	20%	2,256,805	53,899	13,474,844
Annual Average	,		. ,					13,474,844
					Estimated Annual Ca	apture: PLANO/ ALL	EN SUBMARKET (%)	5.0% - 6.0%

Notes:

1/ Per Woods and Poole Economics, Inc.

3/ Per Woods and Poole Economics, Inc.

5/ Reflects estimated capture rate of the Plano/ Allen submarket's capture of office inventory

Estimated Annual Capture: PLANO/ ALLEN SUBMARKET (%) 5.0% - 6.0%

Est. Annual Office Space Absorption: PLANO/ ALLEN SUBMARKET (SF) 673,742 - 808,491

Estimated Annual Capture: CELINA DYNAVEST (%) 5/ 5.0% - 10.0%

Est. Annual Office Space Absorption: CELINA DYNAVEST (SF) 33,687 - 80,849

Annual Average (SF): 57,268

^{2/} Zonda Estimate

^{4/} Assumes 250 square feet per employee for traditional office users and 250 square feet per employee for non-traditional office users.



Office Demand Growth From 2035 To 2036

Office Demand Analysis

By the end of 2036, our employment-based demand model yields approximately 57,948 square feet of supportable office space demanded annually at the Subject Property.

		2035			2036		2035	to 2036		
Industry	Total Employment 1/	Occupied in Office Buildings 2/	No. Employed in Office Buildings	Total Employment 3/	Occupied in Office Buildings	No. Employed in Office Buildings	Total Emp. Growth in Office Buildings	New Office Space Needed 4/		
Traditional Office Users										
	704.040	700/	540,000	007.045	700/	EOE 440	40.000	4 000 075		
Finance Activities	784,012	70%	548,808	807,345	70%	565,142	16,333	4,083,275		
Information	98,944	50%	49,472	98,845	50%	49,423	(50)	(12,375)		
Professional/Business Services	1,805,850	70%	1,264,095	1,849,566	70%	1,294,696	30,601	7,650,300		
Education/Health Services	885,932	15%	132,890	910,950	15%	136,643	3,753	938,175		
Leisure/Hospitality	728,607	10%	72,861	745,357	10%	74,536	1,675	418,750		
Other Services	426,992	15%	64,049	435,726	15%	65,359	1,310	327,525		
Government	507,955	15%	76,193	511,756	15%	76,763	570	142,537		
Non-Traditional Office Users										
Mining	73,421	2.5%	1,836	74,007	2.5%	1,850	15	3,663		
Construction	374,286	2.5%	9,357	377,389	2.5%	9,435	78	19,394		
Manufacturing	304,166	2.5%	7,604	303.675	2.5%	7,592	(12)	(3,069)		
Wholesale Trade	229.557	2.5%	5,739	229,833	2.5%	5,746	7	1.725		
Retail Trade	507,190	2.5%	12,680	509,202	2.5%	12,730	50	12.575		
Transportation/Utilities	448,853	2.5%	11,221	457,215	2.5%	11,430	209	52,262		
Total	7,175,765	20%	2,256,805	7.310.866	20%	2,311,344	54,539 Г	13,634,738		
Annual Average	1,170,700	2370	2,200,000	.,010,000	2570	2,011,044	31,300	13,634,738		
				Estimated Annual Capture: PLANO/ ALLEN SUBMARKET (%						

Notes:

1/ Per Woods and Poole Economics, Inc.

2/ Zonda Estimate

3/ Per Woods and Poole Economics, Inc.

5/ Reflects estimated capture rate of the Plano/ Allen submarket's capture of office inventory

Est. Annual Office Space Absorption: PLANO/ ALLEN SUBMARKET (SF) 681,737 - 818,084


Estimated Annual Capture: CELINA DYNAVEST (%) 5/ 5.0% - 10.0%

Est. Annual Office Space Absorption: CELINA DYNAVEST (SF) 34,087 - 81,808

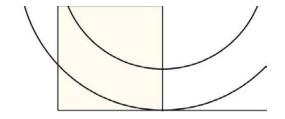
Annual Average (SF): 57,948

^{4/} Assumes 250 square feet per employee for traditional office users and 250 square feet per employee for non-traditional office users.

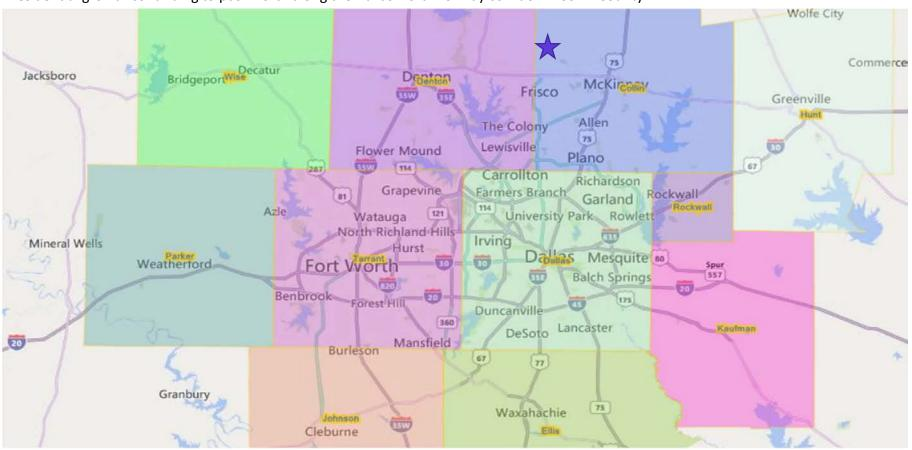




Location Among Dallas-Ft. Worth MSA Counties Location Analysis




The Subject Property is located along the future extension of the Dallas North Tollway in Celina, Texas. While located 44 miles north of Downtown Dallas, the Subject Property offers relatively easy access to other employment concentrations including Frisco (16 miles), McKinney (20 miles), Denton (30 miles), and Plano/Richardson (35 miles). The Subject Property should benefit from commercial and residential growth continuing to push north along the Dallas North Tollway corridor in Collin County.



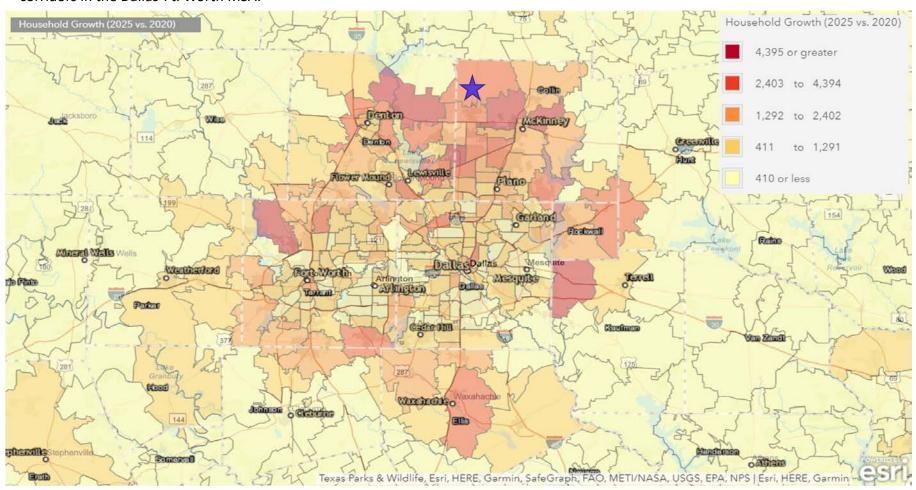
¹¹³ Source: Zonda

Household Growth by Zip Code

Location Analysis



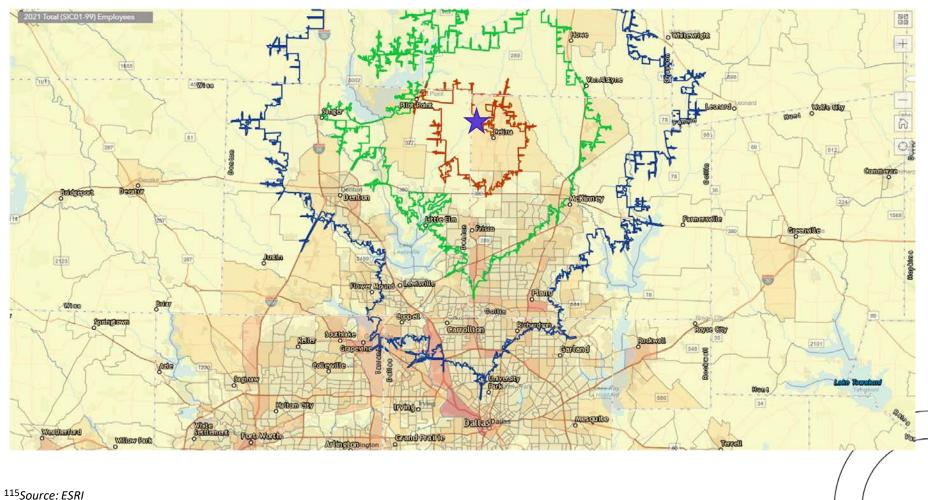
Strong levels of household growth are projected for the Subject Property zip code between 2020 and 2025. With significant development activity occurring along both the Dallas North Tollway and Highway 380, the Subject Property is located in one of the strongest growth corridors in the Dallas-Ft. Worth MSA.



Regional Proximity to Employment

Location Analysis

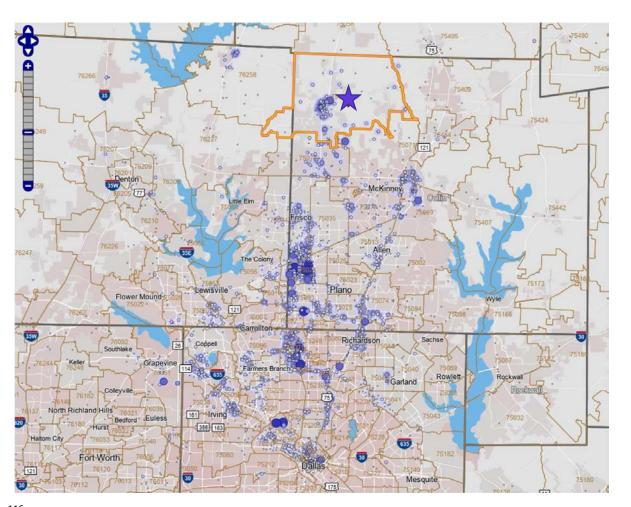
Most substantial employment concentrations are 30 to 60 minutes from the Subject Property. While the Subject Property is located within a 30-minute drive to employment concentrations in Frisco / North Plano (Dallas North Tollway and Highway 121) and McKinney, employment centers around DFW Airport, South Plano / Richardson, or Downtown Dallas are 45 to 60 minutes away. As the Dallas North Tollway continues to expand north, commute times (sans traffic) would be reduced.

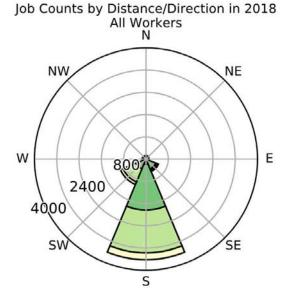


Commute Patterns

Location Analysis

Residents of the Subject Property zip code typically work commute south into closer-in locations in Collin and Dallas counties. Roughly 42% of residents in the Subject Property zip code commute 10 to 24 miles to work, while 39% commute over 25 miles to work. Key employment destinations for residents include Dallas (18%), Plano (15%), Frisco (7%), and McKinney (6%).



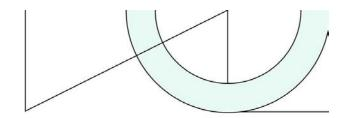


Jobs by Distance - Home Work Census B		lock to
	201	8
	Count	Share
Total Private Primary Jobs	5,647	100.0%
Less than 10 miles	599	10.6%
10 to 24 miles	2,363	41.8%
25 to 50 miles	2,178	38.6%
Greater than 50 miles	507	9.0%

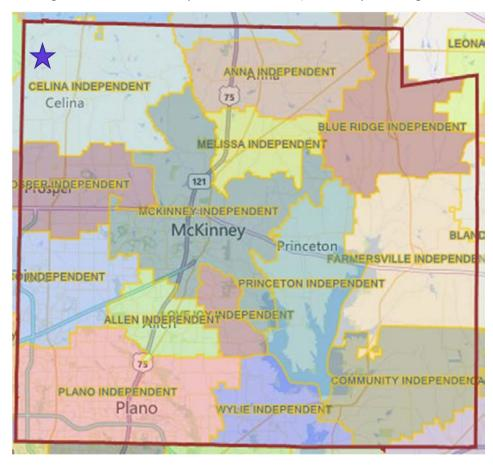
¹¹⁶Source: Census Bureau

School Performance

Location Analysis



The Subject Property is served by the above average rated Celina ISD. The Celina ISD received an above average rating of 7.5/10 from Greatschools.org and an "A" rating from the Texas Education Agency (TEA). Individual schools currently serving the Subject Property received "A" (middle) and "B" (elementary and high) from the TEA. Surrounding districts received "A" and "B" ratings from the TEA. With the likely inclusion of onsite elementary campuses at the Subject Property, the current lower rating of Celina Elementary (versus the "A" rating of O'Dell Elementary in the Celina ISD) will likely be mitigated over time.

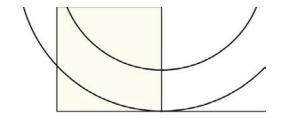


District	School	Great Schools	Number
Rank	District	Avg. Score	of Schools
7	Celina Independent School District	7.5	3
		Great School	TEA
Rank	Elementary Schools	Score	Grade
2	Celina Elementary School	5/10	B (84)
		Great School	Great School
Rank	Middle School	Score	Score
1	Celina Junior High	8/10	A (90)
		Great School	Great School
Rank	High School	Score	Score
1	Celina High School	7/10	B (89)

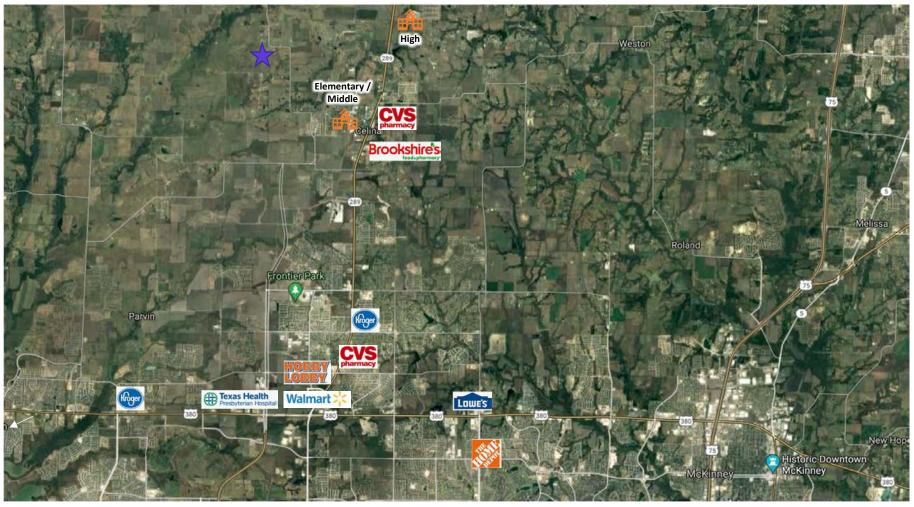
¹¹⁷Source: Greatschools.org; Texas Education Agency (TEA)

Proximity to Local Services

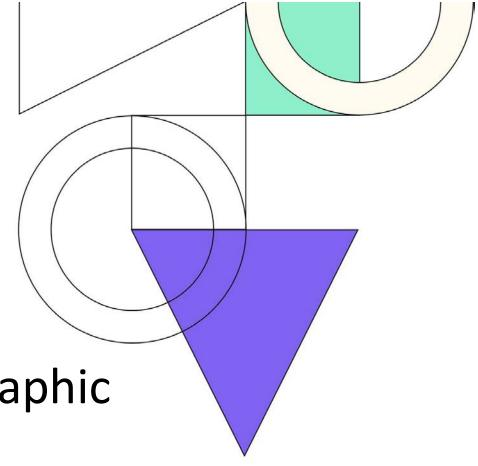
Location Analysis



Although this will improve over time, local services are limited around the Subject Property. While significant development activity is pushing north in Collin County, local area services remain limited. Celina offers a Brookshire's grocery store, but larger format shopping centers (Kroger, Walmart, etc.) are 13 miles to the south in Prosper. Schools serving the Subject Property are three to seven miles away.



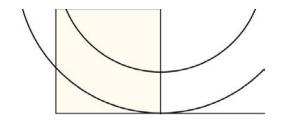
¹¹⁸ Source: Google Maps



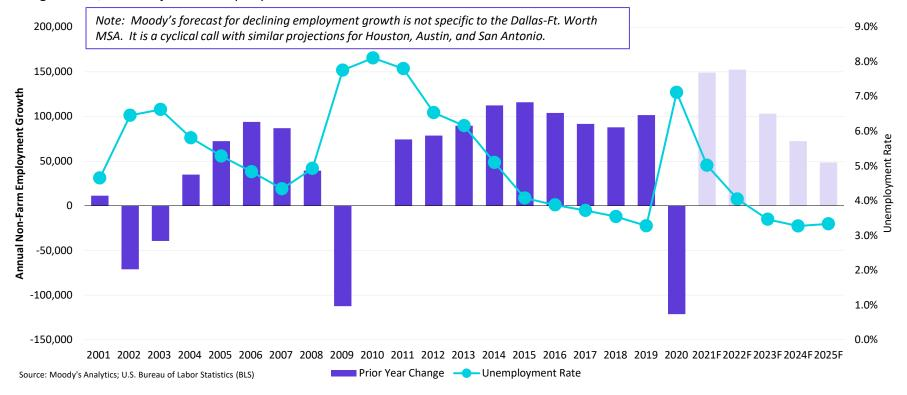
Economic & Demographic Analysis

Annual Employment Growth vs. Unemployment

Economic & Demographic Analysis



After nearly a decade of strong growth, the number of new jobs added in the Dallas-Ft. Worth MSA declined sharply in 2020 due to COVID-19. Economists at Zonda and Moody's project a sharp rebound with all jobs lost in 2020 regained by 2021. Moody's is projecting an average of 105,300 new jobs added per year between 2021 and 2025.




Dallas-Fort Worth-Arlington, TX Metropolitan Statistical Area - Moody's Analytics Five-Year Forecast

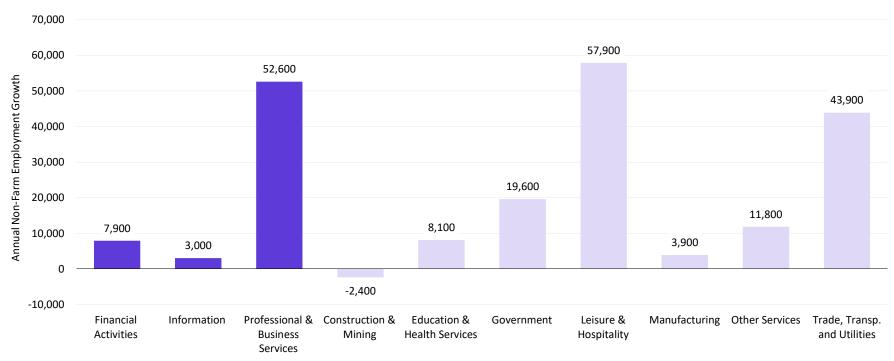
Category	2011	2012	2013	2014	2015	2016	2017	2018	2019	2020	2021F	2022F	2023F	2024F	2025F
Non-Farm Employment	3,006,492	3,085,233	3,175,042	3,287,700	3,403,867	3,508,083	3,599,983	3,688,000	3,789,792	3,668,525	3,817,839	3,970,524	4,073,858	4,146,424	4,195,089
Prior Year Change	74,558	78,742	89,808	112,658	116,167	104,217	91,900	88,017	101,792	(121,267)	149,314	152,685	103,334	72,566	48,666
Annual % Change	2.5%	2.6%	2.9%	3.5%	3.5%	3.1%	2.6%	2.4%	2.8%	-3.2%	4.1%	4.0%	2.6%	1.8%	1.2%
Unemployment Rate	7.8%	6.5%	6.2%	5.1%	4.1%	3.9%	3.7%	3.6%	3.3%	7.1%	5.0%	4.1%	3.5%	3.3%	3.3%

Employment by Industry

Economic & Demographic Analysis



With favorable comparisons to June 2020, most employment sectors are adding jobs in the Dallas-Ft. Worth MSA. As of June 2021, 90% of employment sectors are adding jobs year-over-year. At the height of the COVID-19 outbreak, the market shed 405,800 jobs. To date, the Metroplex has regained nearly 92% of the overall jobs lost at the height of the pandemic.



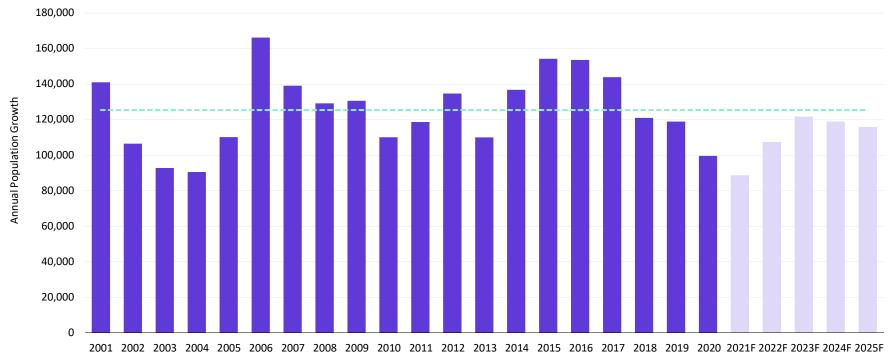
Source: Moody's Analytics; U.S. Bureau of Labor Statistics (BLS)

Category	Financial Activities	Information	Professional & Business Services	Construction & Mining	Education & Health Services	Government	Leisure & Hospitality	Manufacturing	Other Services	Trade, Transp. and Utilities
Current Month (Jun-2021)	330,500	79,800	660,300	216,400	446,400	448,900	375,900	282,000	121,600	824,000
Current Month (Jun-2020)	322,600	76,800	607,700	218,800	438,300	429,300	318,000	278,100	109,800	780,100
12-Month Change	7,900	3,000	52,600	-2,400	8,100	19,600	57,900	3,900	11,800	43,900

Annual Population Growth

Economic & Demographic Analysis

The Dallas-Ft. Worth MSA added an average of 127,400 new residents per year over the past five years. Strong domestic in-migration (average of 51,700 people per year since 2016) is fueling population growth in the Dallas-Ft. Worth MSA. Moody's is projecting that the Metroplex will add an average of 110,500 new residents per year between 2021 and 2025.



Source: Moody's Analytics; U.S. Census Bureau (BOC)

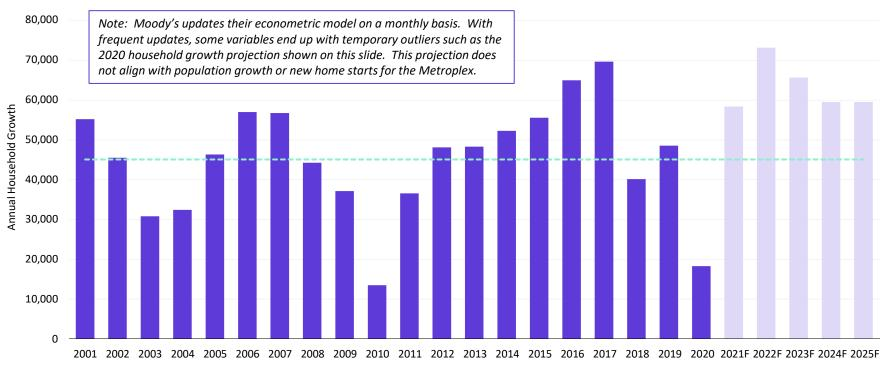
Dallas-Fort Worth-Arlington, TX Metropolitan Statistical Area - Moody's Analytics Five-Year Forecast

Category	2011	2012	2013	2014	2015	2016	2017	2018	2019	2020	2021F	2022F	2023F	2024F	2025F
Total Population	6,570,533	6,705,242	6,815,315	6,952,140	7,106,411	7,259,998	7,403,925	7,524,963	7,643,907	7,743,538	7,832,242	7,939,689	8,061,411	8,180,311	8,296,153
Prior Year Change	118,700	134,709	110,073	136,825	154,271	153,587	143,927	121,038	118,944	99,631	88,704	107,448	121,722	118,900	115,841 -
Annual % Change	1.8%	2.1%	1.6%	2.0%	2.2%	2.2%	2.0%	1.6%	1.6%	1.3%	1.1%	1.4%	1.5%	1.5%	1.4%

Annual Household Growth

Economic & Demographic Analysis

The Dallas-Ft. Worth MSA added an average of 48,300 new households per year over the past five years, fueling growth in the new home market. Moody's projects stronger growth levels between 2021 and 2025 (average of 63,200 new households per year). This amount of household growth could propel the new home market in the Metroplex to record high activity levels.



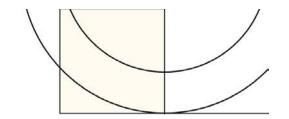
Source: Moody's Analytics; U.S. Census Bureau (BOC)

Dallas-Fort Worth-Arlington, TX Metropolitan Statistical Area - Moody's Analytics Five-Year Forecast

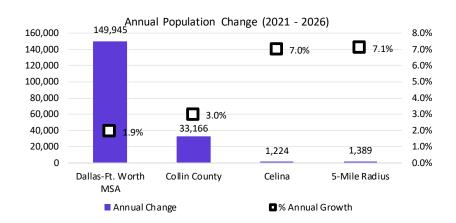
Category	2011	2012	2013	2014	2015	2016	2017	2018	2019	2020	2021F	2022F	2023F	2024F	2025F
Total Households	2,368,561	2,416,675	2,464,966	2,517,230	2,572,777	2,637,747	2,707,396	2,747,542	2,796,098	2,814,381	2,872,772	2,945,910	3,011,557	3,071,052	3,130,568
Prior Year Change	36,579	48,114	48,291	52,264	55,547	64,970	69,648	40,147	48,556	18,282	58,391	73,138	65,647	59,495	59,515
Annual % Change	1.6%	2.0%	2.0%	2.1%	2.2%	2.5%	2.6%	1.5%	1.8%	0.7%	2.1%	2.5%	2.2%	2.0%	1.9%

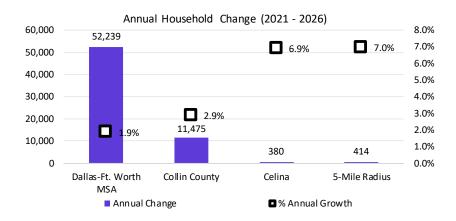
Demographic Characteristics

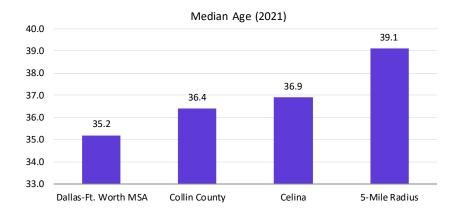
Economic & Demographic Analysis

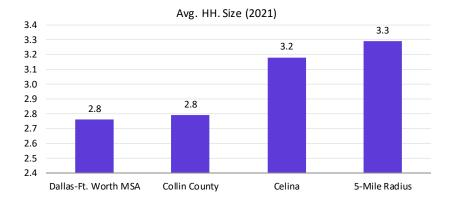


Projected growth levels within Celina and the surrounding area are significantly higher than the overall market. Given strong development activity, expected household growth in Celina and the surrounding area is more than double the expected growth level across Collin County. The average household size in Celina and the surrounding area indicates a strong presence of families. Based upon product and pricing, young, growing, and maturing families will be a key buyer demographic at the Subject Property.










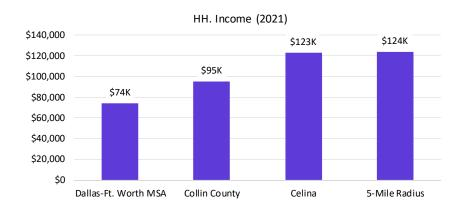
Source: ESRI

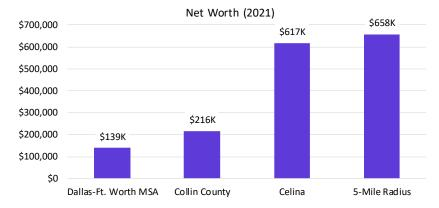
Demographic Characteristics

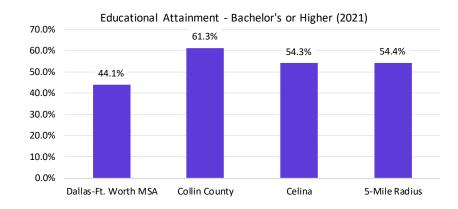
Economic & Demographic Analysis

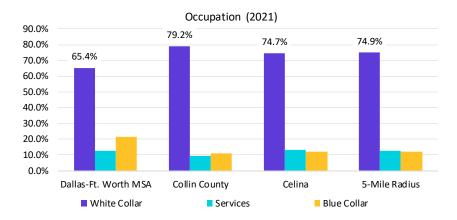


Celina and the surrounding area are more affluent than both broader Collin County and the Metroplex. With many new residents in the CMA relocating from closer-in, higher priced areas in the Metroplex (i.e. Frisco, Plano, etc.) or from out of state, the CMA generally has higher household income and net worth levels than either Collin County or the broader market. This bodes well for the demand potential of the Subject Property (price points will generally target households earning over \$100,000 per year).







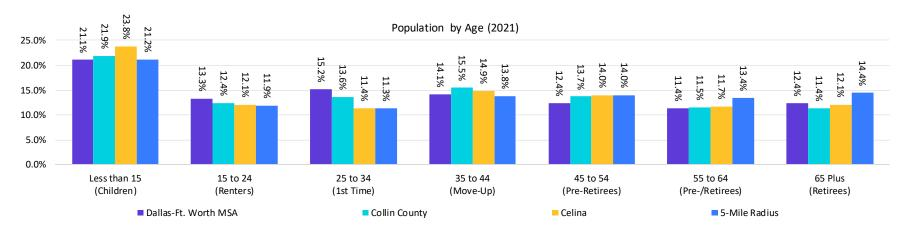


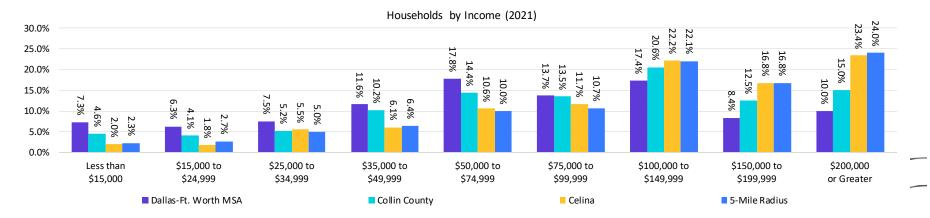
Source: ESRI

Age & Income Distributions


Economic & Demographic Analysis

Most households in Celina and the surrounding area earn over \$100,000 per year. Over 62% of households in the surrounding area earn over \$100,00 per year versus 36% in the broader Dallas-Ft. Worth MSA. Based upon age distributions, Celina and the surrounding area has a strong mix of younger singles/couples, families, and empty-nester / retirees. Our recommendations allow the Subject Property to target potential buyers across various age and income segments.



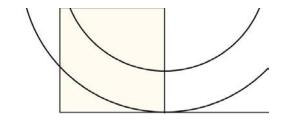


Housing Market Analysis

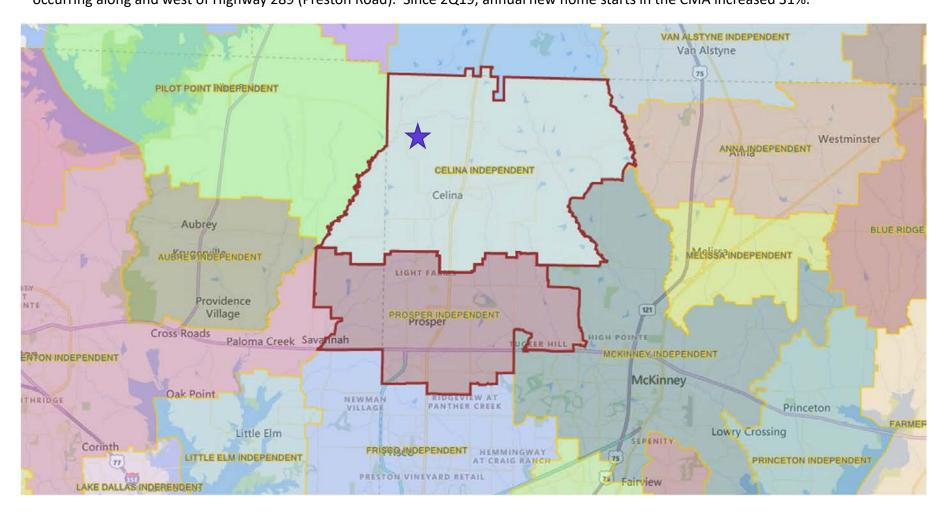


Definition of the Competitive Market Area (CMA)

Housing Market Analysis



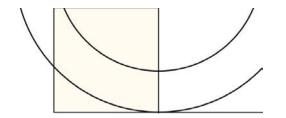
The CMA for the Subject Property accounted for roughly 8% of new home starts in the Dallas-Ft. Worth MSA between 3Q20 and 2Q21. We defined the CMA as the boundaries for the Celina and Prosper ISDs. While a broad area, much of the new home activity in the CMA is occurring along and west of Highway 289 (Preston Road). Since 2Q19, annual new home starts in the CMA increased 31%.



¹²⁸Source: Zonda

New Housing Summary

Housing Market Analysis



There are nearly 4,500 vacant developed lots in the CMA. VDL levels within the CMA equate to 13.7 months of supply (below the equilibrium point of 20 to 24 months). An additional 2,484 lots currently under development in the CMA are expected to be delivered in coming quarters. While there are an additional 41,934 future/potential lots in the CMA, these are approved plats showing no development activity that are not expected to enter the market over the next 24 months. Nearly 64% of future platted lots are found in 12 communities in the CMA that feature between 1,069 and 7,000 lots (including the Subject Property). Given current start levels, VDL, and lots under development, it appears that lot supply levels will remain constrained over the next several quarters.

		Annual			New Housing	lnventory		Vacant		Futi	ure Lots - Cap	ital Improve	ement		Future Lots
2Q21 Activity			Lot	Finished/	Under			Developed	Survey	Equipmen		Street	Streets		Vacant
Attached and Detached	Starts	Closings	Delivery	Vacant	Construction	Models	Total	Lots	Stakes	Onsite	Excavation	Paving	Installed	Total	Land
Dallas-Ft. Worth MSA	49,733	45,074	47,133	2,725	23,622	1,108	27,455	55,803	426	12,445	26,651	13,293	10,705	63,520	324,274
Collin County	12,193	10,807	11,465	883	5,811	300	6,994	12,719	295	2,022	2,408	2,674	2,683	10,082	73,650
As a % of Dallas-Ft. Worth MSA	24.5%	24.0%	24.3%	32.4%	24.6%	27.1%	25.5%	22.8%	69.2%	16.2%	9.0%	20.1%	25.1%	15.9%	22.7%
CMA	3,966	3,159	3,688	212	2,282	122	2,616	4,515	0	361	1,846	109	168	2,484	41,934
As a % of Dallas-Ft. Worth MSA	8.0%	7.0%	7.8%	7.8%	9.7%	11.0%	9.5%	8.1%	0.0%	2.9%	6.9%	0.8%	1.6%	3.9%	12.9%
		PAST				PRESENT					NEAR/MI	D-TERM			POTENTIAL FUTU

DEFINITIONS

Annual Starts: The number of homes started during the last four quarters. A "start" occurs when a slab or foundation is initiated.

Annual Closings: The # of homes closed during the last four quarters. A "closing" occurs when a home is moved into and occupied. Metrostudy tracks move-ins, as they are a better indicator of demand than deed deliveries.

Models: Must be fully finished, furnished and decorated.

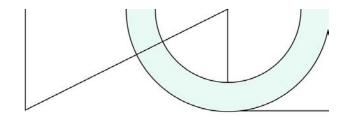
Finis hed Vacant: Construction is complete, the site is clean, but there is no evidence of occupancy.

Vacant Developed Lots: Also referred to as "VDL" and "Finished Lots"; a lot on a recorded plat with streets and utilities in place, ready for construction of a new home.

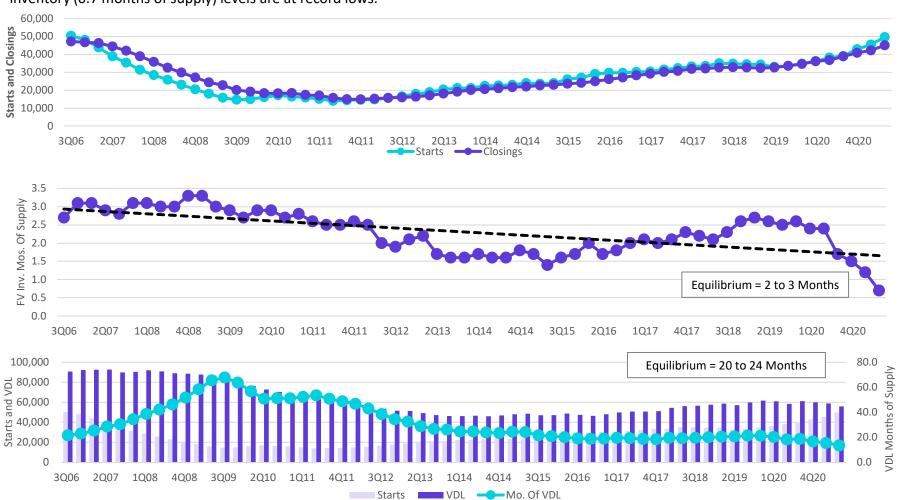
Future Lots: Lots that are platted, but not yet developed.

New Home Market Trends (Dallas-Ft. Worth MSA)

Housing Market Analysis



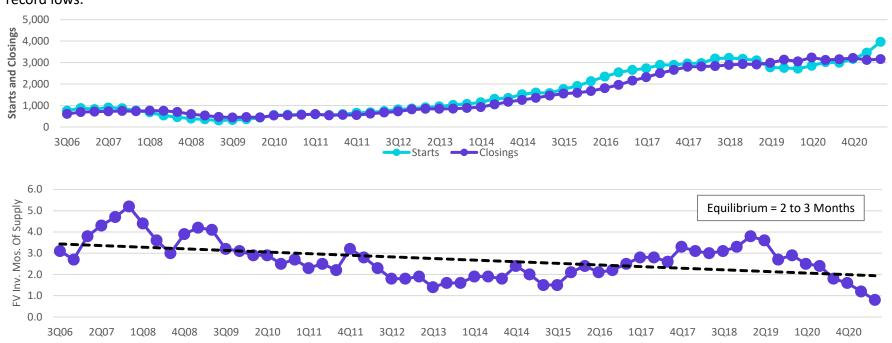
Annual new home starts in the Dallas-Ft. Worth MSA increased 30% since 2Q20. The Dallas-Ft. Worth MSA is potentially on track to top 50,000 starts in 2021 (nearing highs achieved prior to the Great Recession). Both VDL (13.5 months of supply) and finished vacant inventory (0.7 months of supply) levels are at record lows.

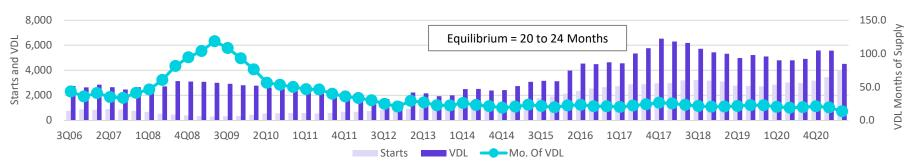


New Home Market Trends (CMA)

Housing Market Analysis

Annual new home starts in the CMA increased 31% since 2Q20. After trending flat since 2017, start activity significantly increased over the past two quarters in the CMA. Both VDL (13.7 months of supply) and finished vacant inventory (0.8 months of supply) levels are at record lows.

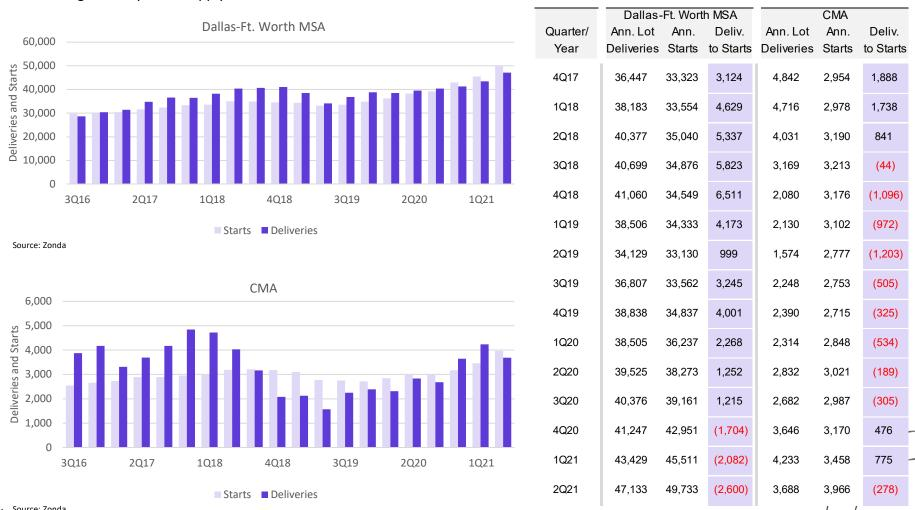




Annual Lot Deliveries

Housing Market Analysis

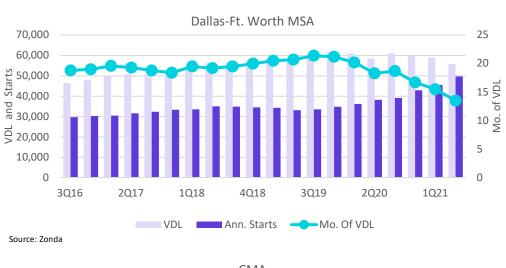
New home starts have generally outpaced lot deliveries in the CMA since 2018. Both new home starts (up 31%) and lot deliveries (up 30%) increased significantly since 2Q20. With starts outpacing lot deliveries by nearly 1,700 lots over the past three years, the CMA has become significantly more supply constrained.

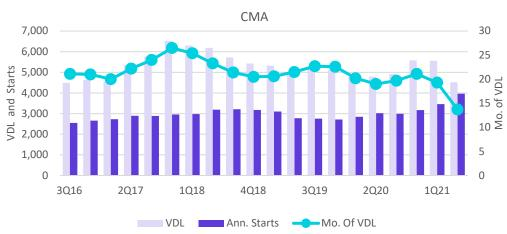


Vacant Developed Lots

Housing Market Analysis

VDL months of supply has trended significantly lower over the past year. With starts increasing 31% and VDL declining 6% between 2Q20 and 2Q21, VDL months of supply fell from 19.0 months (slightly undersupplied) to 13.7 months (significantly undersupplied). With less than 2,500 lots currently under active development (7.5 month supply), the CMA will likely remain supply constrained.






	Dallas	-Ft. Worth	n MSA		CMA	
Quarter/		Ann.	Mo. Of		Ann.	Mo. Of
Year	VDL	Starts	VDL	VDL	Starts	VDL
4Q17	51,084	33,323	18.4	6,525	2,954	26.5
1Q18	54,489	33,554	19.5	6,298	2,978	25.4
2Q18	56,127	35,040	19.2	6,185	3,190	23.3
3Q18	56,582	34,876	19.5	5,724	3,213	21.4
4Q18	57,608	34,549	20.0	5,429	3,176	20.5
1Q19	58,675	34,333	20.5	5,326	3,102	20.6
2Q19	57,145	33,130	20.7	4,982	2,777	21.5
3Q19	59,833	33,562	21.4	5,219	2,753	22.7
4Q19	61,621	34,837	21.2	5,104	2,715	22.6
1Q20	60,955	36,237	20.2	4,792	2,848	20.2
2Q20	58,403	38,273	18.3	4,793	3,021	19.0
3Q20	61,054	39,161	18.7	4,914	2,987	19.7
4Q20	59,917	42,951	16.7	5,580	3,170	21.1
1Q21	58,873	45,511	15.5	5,567	3,458	19.3
2Q21	55,803	49,733	13.5	4,515	3,966	13.7

¹³³ Source: Zonda

New Home Starts & Closings by Base Price Range

Housing Market Analysis



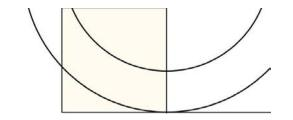
In the CMA, nearly 53% of new home starts between 3Q20 and 2Q21 were priced between \$300,000 and \$500,000. With less than 7% of new home starts priced below \$300,000, the new home market in the CMA heavily targets move-up homebuyers. Our recommended base prices for the Subject Property (\$311,000 to \$485,000) target the core of new home market activity in the CMA. VDL levels are undersupplied (less than 20 months) for price points below \$750,000.

			Price	Range Distribution	of Starts and Vaca	nt Developed Lots	(VDLs)		
Quarter and Year	\$0 to \$249,000	\$250,000 to \$299,000	\$300,000 to \$349,000	\$350,000 to \$399,000	\$400,000 to \$499,000	\$500,000 to \$599,000	\$600,000 to \$749,000	\$750,000 And Over	Total
ATTACHED/DETACHE	D PRODUCT - CM	A							
VDL - Mo. Of Supply	0.0	1.4	4.7	10.3	16.6	17.1	14.0	31.4	13.7
STARTS - 2Q21	5	266	501	643	939	828	551	233	3,966
% Distribution	0.1%	6.7%	12.6%	16.2%	23.7%	20.9%	13.9%	5.9%	100.0%
VDL - 2Q21	0	32	197	554	1,296	1,183	643	609	4,514
% Distribution	0.0%	0.7%	4.4%	12.3%	28.7%	26.2%	14.2%	13.5%	100.0%
Quarter	\$0 to	\$250,000 to	\$300,000 to	\$350,000 to	\$400,000 to	\$500,000 to	\$600,000 to	\$750,000	
and Year	\$249,000	\$299,000	\$349,000	\$399,000	\$499,000	\$599,000	\$749,000	And Over	Total
ATTACHED/DETACHED	PRODUCT - DAL	LAS-FT. WORTH	MSA						
VDL - Mo. Of Supply	5.6	7.5	11.3	13.6	15.2	21.1	22.0	36.9	13.5
STARTS - 2Q21	3,936	9,900	10,480	7,890	9,068	4,068	2,626	1,766	49,734
% Distribution	7.9%	19.9%	21.1%	15.9%	18.2%	8.2%	5.3%	3.6%	100.0%
VDL - 2Q21	1,840	6,218	9,879	8,952	11,451	7,160	4,824	5,433	55,757
% Distribution	3.3%	11.2%	17.7%	16.1%	20.5%	12.8%	8.7%	9.7%	100.0%

¹³⁴Source: Zonda

New Home Starts & Closings by Lot Width Range

Housing Market Analysis



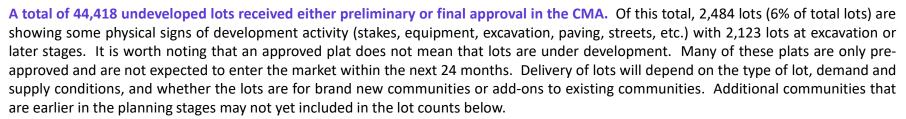
In the CMA, nearly 60% of new home starts in 2020 were on 50' and 60' wide. With an additional 23% of starts on 70' wide or larger lots and only 10% of starts on under 50' wide lots, activity in the CMA skews to larger lot sizes when compared to trends across the Dallas-Ft. Worth MSA. With rising home and lot prices and the CMA continuing to evolve into a more suburban location, a pivot to higher concentrations of smaller lot sizes at future communities such as the Subject Property will likely occur. Given these factors, the proposed lot mix for the Subject Property (40', 50', and 60' wide lots) is appropriate. VDL levels are undersupplied (less than 20 months) for virtually all lot size segments in the CMA.

Quarter	Under 40'	40' to 44'	45' to 49'	50' to 54'	55' to 59'	60' to 69'	70' to 79'	Over 80'	
and Year	Wide	Wide	Wide	Wide	Wide	Wide	Wide	Wide	Total
ATTACHED/DETACHE	D PRODUCT - CM	4							
VDL - Mo. Of Supply	27.2	3.4	1.8	14.9	10.0	14.4	12.1	18.1	13.7
STARTS - 2Q21	56	279	54	1,027	300	1,342	426	482	3,966
% Distribution	1.4%	7.0%	1.4%	25.9%	7.6%	33.8%	10.7%	12.2%	100.0%
VDL - 2Q21	127	78	8	1,279	251	1,615	429	728	4,515
% Distribution	2.8%	1.7%	0.2%	28.3%	5.6%	35.8%	9.5%	16.1%	100.0%
Quarter	Under 40'	40' to 44'	45' to 49'	50' to 54'	55' to 59'	60' to 69'	70' to 79'	Over 80'	
and Year	Wide	Wide	Wide	Wide	Wide	Wide	Wide	Wide	Total
ATTACHED/DETACHE	D PRODUCT - DAL	LAS-FT. WORTH	MSA						
VDL - Mo. Of Supply	20.7	14.0	11.8	10.1	10.0	12.2	14.0	23.0	13.3
STARTS - 2Q21	3,469	3,806	977	18,737	2,599	10,753	3,128	5,605	49,074
% Distribution	7.1%	7.8%	2.0%	38.2%	5.3%	21.9%	6.4%	11.4%	100.0%
VDL - 2Q21	5,974	4,436	963	15,753	2,171	10,898	3,655	10,743	54,593
% Distribution	10.9%	8.1%	1.8%	28.9%	4.0%	20.0%	6.7%	19.7%	100.0%

¹³⁵Source: Zonda

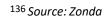
CMA Future Lot Supply

Housing Market Analysis



	Total	Vacant	Lots Under		Total	Vacant	Lots Under
Community	Future Lots	Future Lots	Development	Community	Future Lots	Future Lots	Development
Dynavest	7,000	7,000	0	Legacy Gardens	377	377	0
Green Meadows (Celina)	3,993	3,993	0	Light Farms	352	236	116
Parks at Wilson Creek	3,007	3,007	0	Highridge Addition	343	343	0
Mosaic/Merritt Tract	2,700	2,700	0	Central Park Villas	342	342	0
McKinney 803 West	2,458	2,458	0	Lakeside (Prosper)	319	319	0
O'Donnell Tract	2,200	2,200	0	Westgate 96	318	318	0
Reilly Addition/McKinney	1,357	1,357	0	West Celina 86	310	310	0
McKinney 803 East	1,295	1,295	0	Gates of Prosper Townhome:	300	300	0
Cambridge Crossing	1,221	1,221	0	Cottages, The (Celina)	288	0	288
Highland Lakes (McKinney)	1,210	1,210	0	Hidden Lakes (McKinney)	287	287	0
Mustang Lakes	1,071	975	96	Chalk Hill	279	279	0
Wilson Creek Meadows	1,069	1,069	0	Hillside Village	278	278	0
Windsong Ranch	957	913	44	Park Place (Prosper)	263	263	0
Legacy Pointe (Prosper)	912	912	0	Villages at Legacy	250	191	59
Edgewood Creek	838	0	838	Robinson Ridge (McKinney)	249	249	0
Star Trail	836	701	135	Tucker Hill	238	238	0
North Sky Celina	783	783	0	Overlook at Wilson Creek	225	225	0
Sutton Fields (Celina)	771	412	359	Huddleston	212	212	0
Lilyana	709	574	135	Cambridge Park Estates	201	110	91
Northside at Rollertown	518	518	0	Gates of Prosper	200	200	0
Heights at Rock Hill	449	449	0	Bloomdales Estates West	177	177	0
Collinsbrook Farm	444	343	101	Wellspring Estates	144	144	0
Brookhollow	437	420	17	Bluewood	138	138	0
Tuscany Estates (Celina)	398	398	0	Windridge (Prosper)	127	127	0
La Terra (Celina)	396	396	0	Legacy Creek Estates	121	121	0

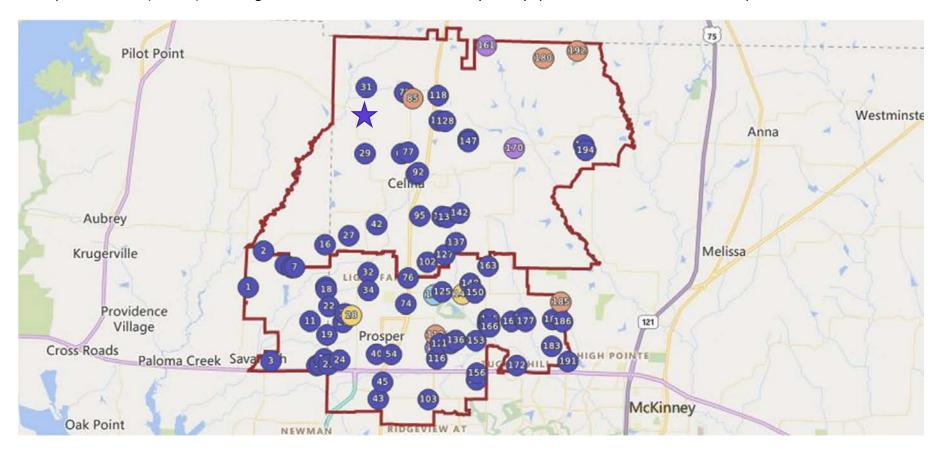
	Total	Vacant	Lots Under
Community			Development
Clark Tract	107	107	Development
Greens at Legacy	107	107	0
North Creek (McKinney)	105	105	0
Malabar Hill	96	0	96
Sky Ridge (Celina)	91	91	0
Buffalo Ridge	71	0	71
Greenspoint (Prosper)	65	65	0
Bretton Woods	62	24	38
Greenway (Celina)	59	59	0
Heatherwood Hills (McKinne)	52	52	0
Bristol Heights	50	50	0
Enclave at Coit	44	44	0
Celina Estates Addition	43	43	0
Shawnee Tract	25	25	0
Twin Creeks Estates (Prospe	23	23	0
Highland/Frontier Estates	19	19	0
Estates at Greenspoint	9	9	0
North Preston Lakes Estates	8	8	0
Longhorn Estates	8	8	0
Country Roads Celina	5	5	0
Hills of Lone Star	4	4	0
Grand Total	44,418	41,934	2,484



Location of CMA Future Lot Supply

Housing Market Analysis

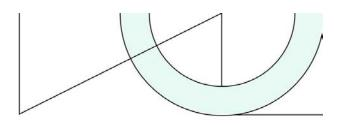
Future lot supply in the CMA is heavily concentrated along the Highway 289 (Preston Road) and Highway 380 corridors. Communities with over 1,000 future lots are generally located along and west of Highway 289 (Preston Road) and in the eastern half of the CMA along Prosper Trail Road (CR 123). The larger-scale communities are relatively evenly split between the Celina and Prosper ISDs.



Most Active Subdivisions

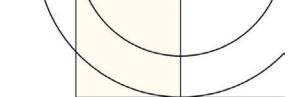
Housing Market Analysis

The most active new communities in the Dallas-Ft. Worth MSA started between 290 and 605 homes between 3Q20 and 2Q21. Most communities offer product across multiple builders, lot sizes, and price points. Base prices typically start in the \$200,000's. The most active communities are concentrated in the market's Dallas Outer East (7), Dallas Northeast (6), and Dallas Outer Northwest (5) market areas. Within the CMA, Sutton Fields (#8) is the only community in the top 25 most active list for the Metroplex.



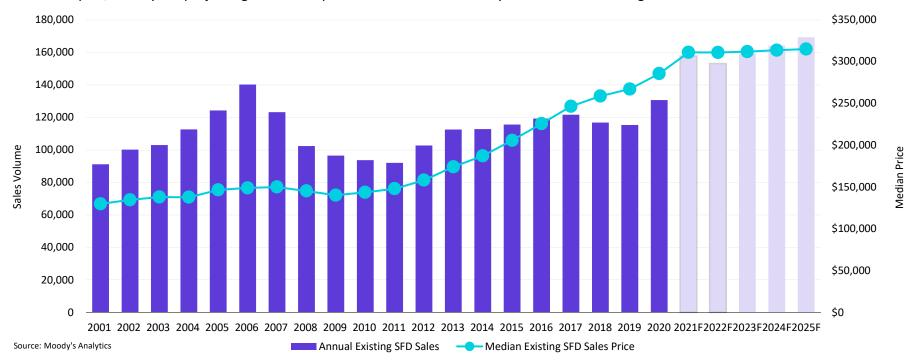
		Community Absorption	n Ranking	g (Top 25) - 3	3Q20 to 2Q	21			
Rank	Community	Market Area	Starts	% of Total	Closings	% of Total	Price	(\$	000s)
1	Union Park	Dal/Northeast	605	1.2%	417	0.9%	\$277	-	\$528
2	Woodcreek	Dal/Outer East	540	1.1%	541	1.2%	\$247	-	\$504
3	Wildcat Ranch	Dal/Outer East	510	1.0%	423	0.9%	\$200	-	\$332
4	Travis Ranch	Dal/Outer East	509	1.0%	402	0.9%	\$226	-	\$425
5	Windmill Farms	Dal/Outer East	507	1.0%	428	0.9%	\$203	-	\$344
6	Silverado	Dal/Outer Northwest	482	1.0%	434	1.0%	\$230	-	\$404
7	Magnolia	Dal/Northeast	467	0.9%	350	0.8%	\$193	-	\$287
8	Sutton Fields	Dal/Northeast	434	0.9%	279	0.6%	\$251	-	\$516
9	Heartland	Dal/Outer East	433	0.9%	368	0.8%	\$230	-	\$397
10	Winn Ridge	Dal/Outer Northwest	429	0.9%	284	0.6%	\$236	-	\$428
11	ArrowBrooke	Dal/Outer Northwest	414	0.8%	305	0.7%	\$250	-	\$505
12	Devonshire	Dal/Outer East	413	0.8%	291	0.6%	\$271	-	\$774
13	Bridgewater	Dal/Northeast	402	0.8%	241	0.5%	\$209	-	\$316
14	Trinity Falls	Dal/Northeast	401	0.8%	327	0.7%	\$294	-	\$588
15	Viridian	Ftw/Arlington	385	0.8%	403	0.9%	\$238	-	\$509
16	Pecan Square	Ftw/Far North	373	0.8%	395	0.9%	\$304	-	\$514
17	Sandbrock Ranch	Dal/Outer Northwest	350	0.7%	243	0.5%	\$259	-	\$620
18	Sendera Ranch	Ftw/City of Fort Worth	342	0.7%	279	0.6%	\$196	-	\$430
19	Waters Bend	Ftw/City of Fort Worth	316	0.6%	384	0.9%	\$189	-	\$386
20	Clements Ranch	Dal/Outer East	309	0.6%	268	0.6%	\$231	-	\$388
21	Wellington	Ftw/City of Fort Worth	308	0.6%	316	0.7%	\$302	-	\$535
22	Canyon Falls	Dal/Northwest	305	0.6%	289	0.6%	\$375	-	\$902
23	Somerset Addition	Ftw/Southeast	292	0.6%	289	0.6%	\$309	-	\$535
24	Windsong Ranch	Dal/Northeast	291	0.6%	235	0.5%	\$378	-	\$730
25	Harvest	Dal/Outer Northwest	290	0.6%	238	0.5%	\$234	-	\$388
	Totals:		10,107	20.3%	8,429	18.7%			

¹³⁸Source: Zonda




Existing Home Sales and Pricing in the Dallas-Ft. Worth MSA Housing Market Overview

While existing home sales remained relatively stable over the past 10 years, home prices have been in an upward trend. Since 2016, the Dallas-Ft. Worth MSA averaged 120,800 existing single-family home sales per year. While home sales have been relatively stable, the median price for existing single-family home increased an average of 6.8% per year between 2016 and 2020. In a cyclical call not specific to the Metroplex, Moody's is projecting that home prices will remain essentially flat from 2022 through 2025.



Dallas-Fort Worth-Arlington, TX Metropolitan Statistical Area - Moody's Analytics Five-Year Forecast

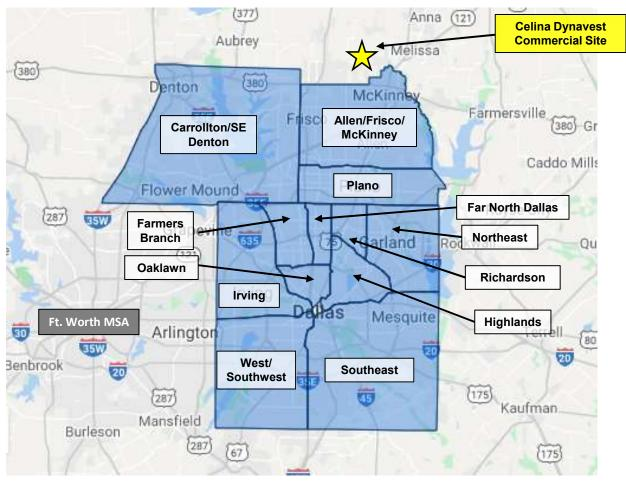
Category	2011	2012	2013	2014	2015	2016	2017	2018	2019	2020	2021F	2022F	2023F	2024F	2025F
Annual Existing SFD Sales	92,108	102,769	112,617	112,827	115,681	119,349	121,709	116,860	115,399	130,762	157,901	153,220	159,249	164,230	169,386
Annual % Change	-1.7%	11.6%	9.6%	0.2%	2.5%	3.2%	2.0%	-4.0%	-1.3%	13.3%	20.8%	-3.0%	3.9%	3.1%	3.1%
Median Existing SFD Sales Price	\$148,119	\$158,327	\$174,280	\$187,341	\$205,941	\$225,865	\$246,723	\$258,989	\$267,376	\$285,806	\$311,224	\$311,059	\$312,097	\$313,766	\$315,229
Annual % Change	3.0%	6.9%	10.1%	7.5%	9.9%	9.7%	9.2%	5.0%	3.2%	6.9%	8.9%	-0.1%	0.3%	0.5%	0.5%



Retail Market Trends

Definition Of Dallas MSA Retail Submarkets Retail Market Trends

The Dallas MSA is comprised of 12 retail markets that divide up the greater metropolitan area. The Subject Property is located just north of the Allen/Frisco/McKinney submarket.

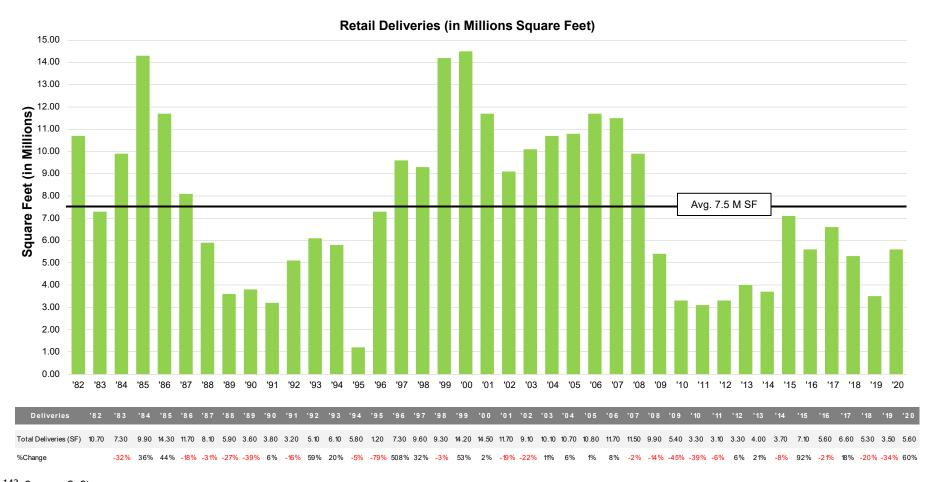


Source: REIS

Dallas MSA Retail Deliveries

Retail Market Trends

Retail deliveries in the Dallas MSA have been below the long-term average for over a decade. The market averaged 4.65 million square feet of retail deliveries annually since 2010 with higher deliveries in 2015 and 2017 (over six million square feet in each year). Given the growth in e-commerce over this period, coupled with select national chains contracting their number of storefronts, it is likely that we will see new retail deliveries continue below the long-term average for the foreseeable future.

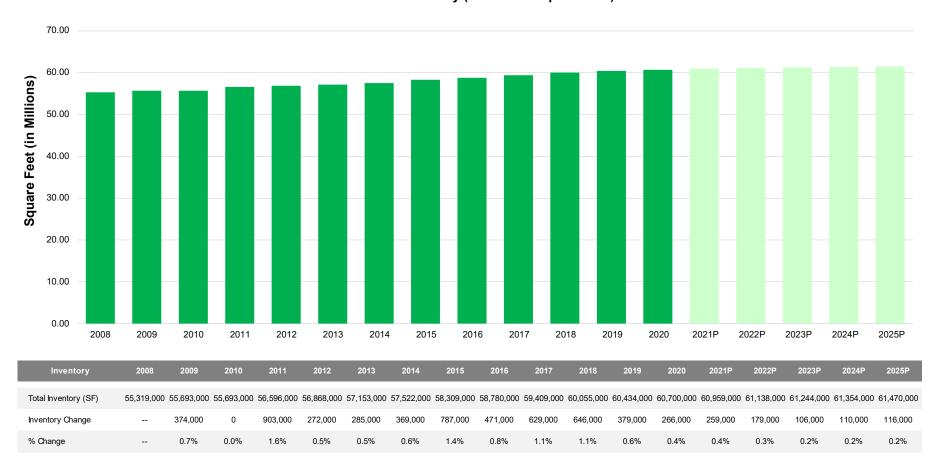


Dallas MSA Retail Inventory

Retail Market Trends

Retail inventory in the Dallas market has gradually increased over the past decade, though annual gains have been minimal. Over the past ten years, the market retail inventory levels increased an average of 0.8% per year with the sharpest gains in 2015 (1.4% growth) followed by minimal gains in 2019 and 2020 (0.6% and 0.4% growth).

Retail Inventory (in Millions Square Feet)

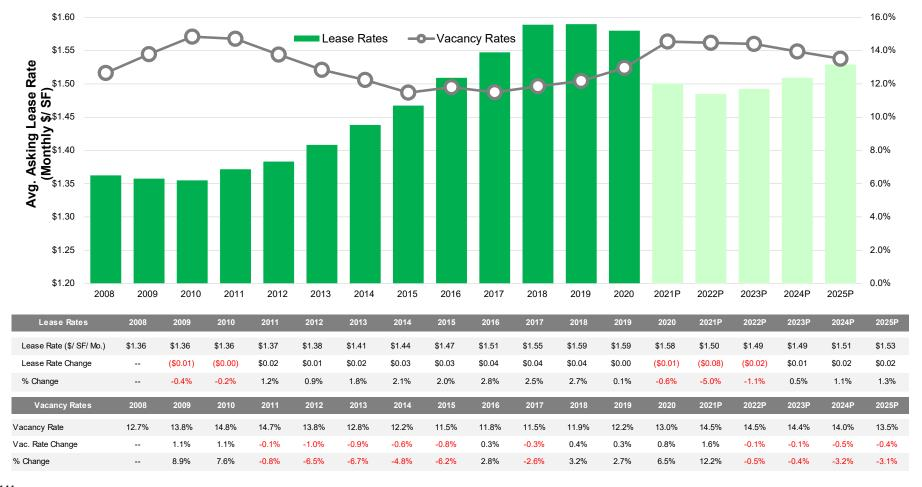


¹⁴³ Source: REIS

Dallas MSA Lease Rates And Inventory

Retail Market Trends

Average lease rates and vacancy rates appear to have peaked in 2019. The average retail lease rate in the market increased from \$1.36 per square foot per month in 2010 to \$1.58 per square foot per month currently. Vacancy rates declined from a peak of 14.8% in 2010 to 11.5% in 2017 to 13.0% in 2020, and it is projected that lease rates will soften and vacancy rates will increase given the impact of e-commerce and the effects of COVID-19 on the retail market in 2021 and beyond.

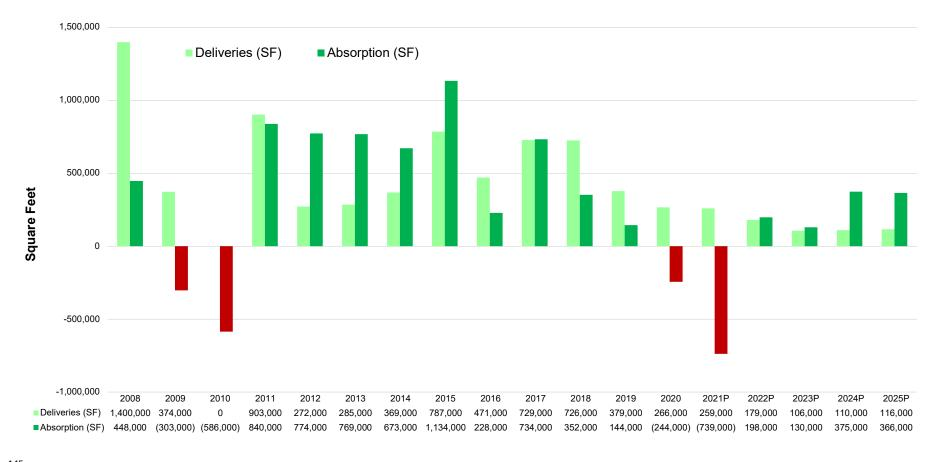


144 Source: REIS

Dallas MSA Deliveries Versus Absorption

Retail Market Trends

Net absorption has been declining for three consecutive years and is projected to remain in negative territory through 2021. While total demand outpaced supply in the market from 2015 through 2018, there is projected to be nearly one million square feet of negative net absorption in the Dallas MSA in 2020 and 2021, largely due to the shift in online retailing that was accelerated due to COVID. REIS/ Moody's expects absorption to recover in 2024 and 2025, with three times more positive net absorption than new deliveries during those years.



¹⁴⁵ Source: REIS

Dallas Retail Submarkets Overview

Retail Market Trends

The Allen/ Frisco/ McKinney retail submarket accounts for 8.8% of the total retail square footage in the Dallas MSA and has a lower vacancy rate (11.3%) and higher lease rates (\$1.91/ SF) than the Dallas MSA. Net absorption has been negative over the past year, while there has been 27,000 square feet of new space delivered and another 24,800 square feet is under construction. Despite negative net absorption, the submarket is relatively healthy in terms of its occupancy and lease rates.

Submarket	Total SF	Vacant SF	Vacancy Rate	2020 Net Absorption (SF)	2020 Deliveries (SF)	Under Construction (SF)	Avg. Asking Rent (\$/ SF/ Mo.)
Allen/Frisco/McKinney	5,343,000	603,000	11.3%	(17,000)	27,000	24,800	\$1.91
Carrollton/SE Denton	7,802,000	897,000	11.5%	105,000	187,000	30,800	\$1.52
Farmers Branch	4,298,000	458,000	10.7%	13,000	40,000	0	\$1.58
Far North Dallas	4,751,000	665,000	14.0%	(52,000)	0	0	\$1.92
Highlands	4,816,000	723,000	15.0%	(45,000)	0	0	\$1.60
Irving	5,231,000	694,000	13.3%	(54,000)	0	37,600	\$1.33
Northeast	4,198,000	471,000	11.2%	(30,000)	0	0	\$1.16
Oaklawn	2,214,000	214,000	9.7%	(9,000)	0	0	\$2.85
Plano	8,071,000	1,364,000	16.9%	(39,000)	0	0	\$1.63
Richardson	1,953,000	257,000	13.2%	(4,000)	0	0	\$1.58
Southeast	5,206,000	536,000	10.3%	(111,000)	0	0	\$1.10
West/Southwest	6,911,000	1,066,000	15.4%	(1,000)	12,000	0	\$1.41
TOTAL:	60,794,000	7,948,000	13.1%	(244,000)	266,000	93,200	\$1.58

Allen/Frisco/McKinney Retail Inventory

Retail Market Trends

Retail inventory in the Allen/Frisco/McKinney submarket has been increasing in recent years. The largest gains in inventory occurred in 2018 and 2019, when an additional 361,000 square feet was added to the submarket. The past year had minimal gains in new inventory, with only 27,000 square feet in 2020. REIS/ Moody's projects an annual gain of +/- 18,000 square feet in 2021 through 2025.



Inventory	2008	2009	2010	2011	2012	2013	2014	2015	2016	2017	2018	2019	2020	2021P	2022P	2023P	2024P	2025P
Total Inventory (SF)	4,409,000	4,482,000	4,482,000	4,667,000	4,678,000	4,738,000	4,748,000	4,787,000	4,879,000	4,928,000	5,133,000	5,289,000	5,316,000	5,343,000	5,363,000	5,375,000	5,390,000	5,407,000
Inventory Change		73,000	0	185,000	11,000	60,000	10,000	39,000	92,000	49,000	205,000	156,000	27,000	27,000	20,000	12,000	15,000	17,000
% Change		1.7%	0.0%	4.1%	0.2%	1.3%	0.2%	0.8%	1.9%	1.0%	4.2%	3.0%	0.5%	0.5%	0.4%	0.2%	0.3%	0.3%

Allen/ Frisco/ McKinney Lease Rates & Vacancy Rates Retail Market Trends

Like the Dallas MSA, average lease rates and vacancy rates appear to have peaked in the Allen/Frisco/McKinney market as of the end of 2018. The average retail lease rate in the market increased from \$1.80 per square foot per month in 2011 to \$1.91 per square foot per month currently. Vacancy rates remained steady over the past decade, from 10.4% in 2011 to 9.9% in 2020, though it is projected that lease rates will soften and vacancy rates will increase given the effects of COVID-19 on the retail market in 2021 and beyond.

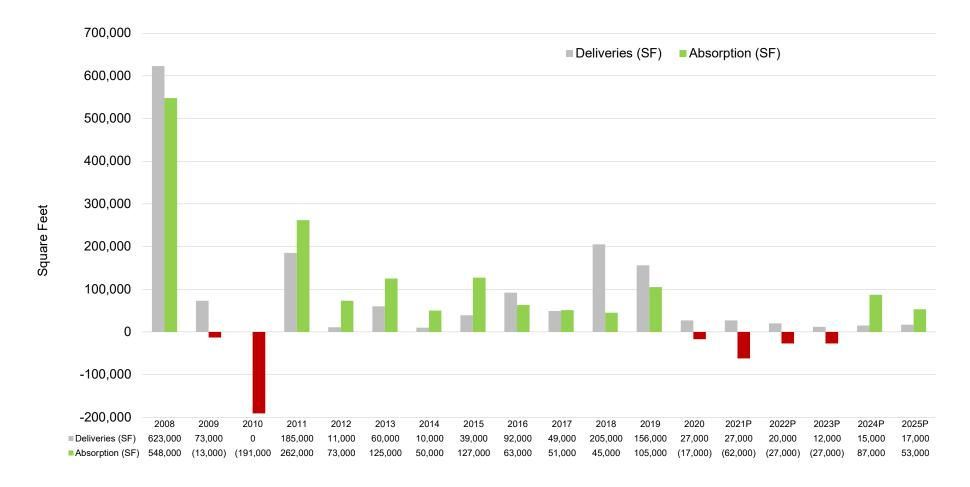



¹⁴⁸ Source: REIS



Allen/Frisco/McKinney Retail Absorption Vs Completed Space Retail Market Trends

Absorption and new deliveries in the Allen/Frisco/McKinney submarket have been minimal over the past eight years, and conditions are expected to soften in 2021. REIS/Moody's expects negative net absorption in 2021-2023, followed by a recovery in the coming years (2024-2025) where positive absorption will outpace new deliveries by a more than two-to-one.

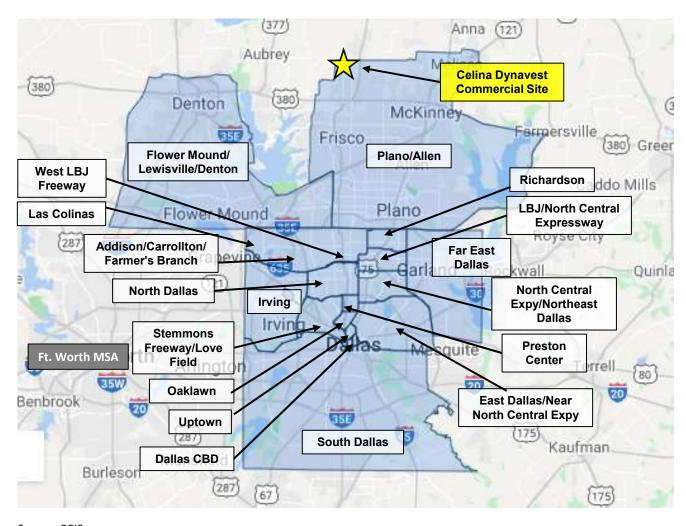




Office Market Trends

Definition Of Dallas MSA Office Submarkets Office Market Trends

The Dallas MSA is comprised of 18 office markets that divide up the greater metropolitan area. The Subject Property is in the Plano/Allen submarket.



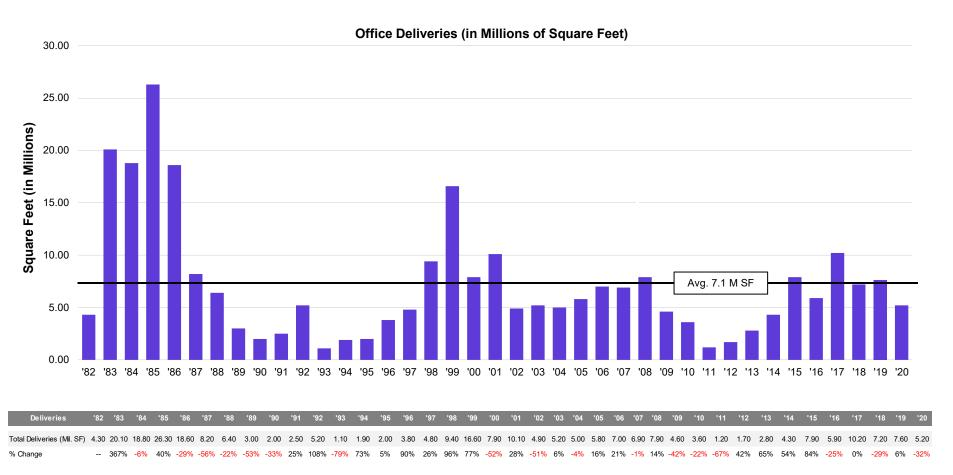
Source: REIS

Zonda Dynavest Tract – MM Celina Dynavest 3200 LLC



Dallas MSA Historical Office Deliveries Office Market Trends

New office deliveries in the Dallas MSA averaged approximately 7.1 million square feet annually over the past four decades. Office deliveries follow cycles of development and Dallas had select years where deliveries were remarkably high (mid-1980's, late 1990's). Dallas has been below this long-term average for most of the past decade, a fallout of the Great Recession. Recent years deliveries (2017-2020) have been close to the long-term average.





Dallas MSA Office Inventory And Projections Office Market Trends

The Dallas MSA experienced steady office inventory growth over the past seven years. Annual increases in office inventory levels ranged from a slight decrease of -0.7% in 2010 to a 3.1% - 3.2% increase in 2016 and 2017. Projections call for 0.6% to 1.9% annual growth going forward (though COVID-19 impacts could soften these projections).

Office Inventory (in Millions Square Feet) 190.00 180.00 Square Feet (in Millions) 170.00 160.00 150.00 130.00 120.00 110.00 100.00 2008 2009 2010 2011 2012 2013 2014 2015 2016 2017 2018 2019 2020 2021P 2022P 2023P 2024P 2025P 2008 2009 2022P 2023P Inventory 2025P 153,174,000 152,481,000 152,933,000 155,472,000 Total Inventory (SF) 153,425,000 152,342,000 152,747,000 159,295,000 169,534,000 173,768,000 177,306,000 178,975,000 182,346,000 183,928,000 185,613,000 186,722,000 187,874,000 Inventory Change 251.000 -1.083.000139.000 266.000 186,000 2.539.000 3.823.000 5.120.000 5.119.000 4.234.000 3.538.000 1.669.000 0 1.582.000 1.685,000 1.109.000 1.152.000

153 Source: REIS

0.2%

-0.7%

0.1%

0.2%

0.1%

1.7%

2.5%

3.2%

3.1%

2.5%

2.0%

0.9%

1.9%

0.9%

0.9%

0.6%

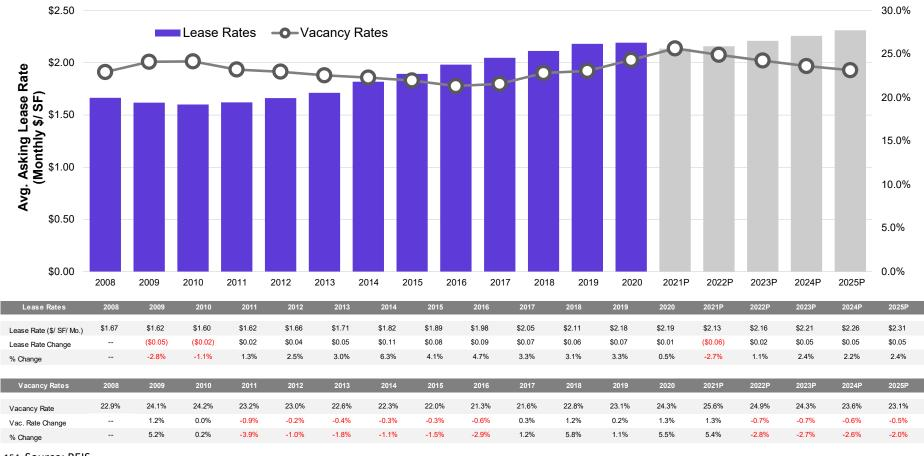
0.6%

% Change



Dallas MSA Average Office Lease Rates & Vacancy Rates Office Market Trends

Despite COVID impacts in 2020, the Dallas office market experienced rising lease rates though vacancy rates increased. In 2020, the vacancy rate reached a high of 24.3% while lease rates reached a record high of \$2.19 per square foot per month. This year is expected to see a 2.7% decrease in lease rates and a 2.8% increase in vacancy rates, as the pandemic aftermath and work-from-home practices will cause some tenants to reconsider the amount of office space needed and/or renegotiate their lease rates. It is important to note that lease rates and vacancy rates vary greatly by submarket and can vary from building to building within each submarket.

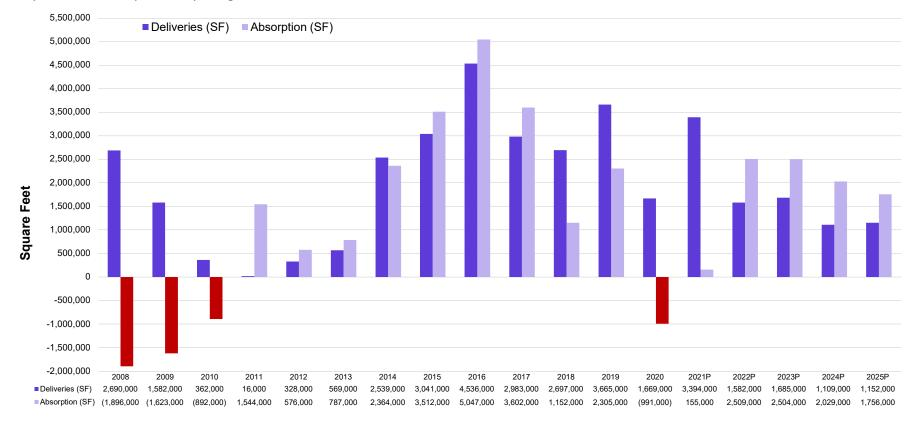


154 Source: REIS



Dallas MSA Office Absorption Versus Completed Space Office Market Trends

Annual net absorption has generally kept pace with new deliveries since 2014, though net absorption turned negative in 2020 and conditions are expected to soften in the coming years. The office market started an increased development trend that peaked in 2016, with 4.5 million square feet of new deliveries and 5.0 million square feet of positive net absorption. Prior to 2020, the past five years had a combined 16.9 million square feet of new deliveries and 15.6 million square feet of positive net absorption, indicating a healthy and stable office market (prior to COVID). There is some concern that office development is going to far exceed demand in 2021, with 3.3 million square feet projected to be delivered, and only 155,000 square feet absorbed, though the market is expected to recover in 2022 and beyond with absorption outpacing new deliveries.



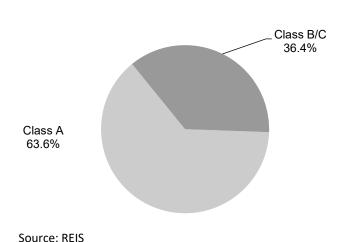


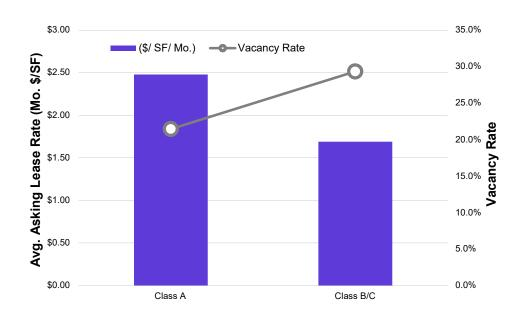
Dallas MSA Office Market Space Type Distribution Office Market Trends

Buildings that are designated as Class A account for the majority (63%) of total office space in the market. Class A space achieves the highest lease rates and has a lower vacancy rate than other building classes. Dallas is a relatively active Class A office development market with 1.6 million square feet under construction and over 1.6 million square feet delivered over the past 12 months. It is somewhat encouraging to note that there were only 93,000 square feet of negative net absorption during the past year in Class A space. Note: REIS does not track many smaller Class B/C buildings, thus the market share of these buildings may be understated.

Туре	Total SF	Vacant SF	Vacancy Rate	Absorption (SF) Last 12 Months	Deliveries (SF) Last 12 Months	Under Construction (SF)	Asking Rent (\$/ SF/ Mo.)
Class A	113,764,000	24,406,000	21.5%	(93,000)	1,669,000	1,664,700	\$2.48
Class B/C	65,188,000	19,140,000	29.4%	(911,000)	0	0	\$1.69
TOTAL:	178,952,000	43,546,000	24.3%	(1,004,000)	1,669,000	1,664,700	\$2.19

Total Inventory







Dallas MSA Office Characteristics By Submarket Office Market Trends

The Plano/Allen submarket has higher average lease rates and higher vacancy rates than the MSA overall. Average lease rates in the submarket are higher than the overall MSA (\$2.41 versus \$2.19 per square foot per month) and the vacancy rates are slightly higher than the overall market (26.1% versus 25.0%). The submarket is also active in terms of development activity with 677,000 square feet of deliveries and 87,000 square feet under construction.

Submarket	Total SF	Vacant SF	Vacancy	Last 12 Months	Last 12 Months	Under	Avg. Asking Rent
Submarket	TOTAL SE	vacant Sr	Rate	Net Absorption (SF)	Deliveries (SF)	Construction (SF)	(\$/ SF/ Mo.)
Addison/Carrollton/Farmer's Branch	29,139,000	7,689,000	26.4%	107,000	700,000	184,400	\$2.15
Dallas CBD	26,493,000	7,812,000	29.5%	(36,000)	44,000	0	\$2.17
East Dallas/Near North Central Expy	7,254,000	1,230,000	17.0%	(159,000)	0	0	\$2.32
Far East Dallas	799,000	178,000	22.3%	4,000	0	0	\$1.57
Flower Mound/Lewisville/Denton	4,882,000	1,031,000	21.1%	143,000	248,000	0	\$1.70
Irving	15,785,000	4,081,000	25.9%	(387,000)	0	0	\$1.93
Las Colinas	7,808,000	1,671,000	21.4%	(327,000)	0	0	\$2.68
LBJ/North Central Expressway	8,253,000	1,883,000	22.8%	38,000	0	0	\$1.72
North Central Expy/Northeast Dallas	5,525,000	1,144,000	20.7%	(141,000)	0	0	\$1.95
North Dallas	2,720,000	825,000	30.3%	(15,000)	0	0	\$1.66
Oaklawn	1,624,000	360,000	22.2%	(22,000)	0	0	\$2.43
Plano/Allen	32,748,000	8,540,000	26.1%	(153,000)	677,000	87,000	\$2.41
Preston Center	3,126,000	390,000	12.5%	(23,000)	0	0	\$2.73
Richardson	7,564,000	1,848,000	24.4%	(197,000)	0	0	\$1.52
South Dallas	1,354,000	228,000	16.8%	(55,000)	0	0	\$1.50
Stemmons Freeway/Love Field	9,405,000	2,960,000	31.5%	(6,000)	0	0	\$1.57
Uptown	10,521,000	1,873,000	17.8%	149,000	0	0	\$3.20
West LBJ Freeway	4,957,000	1,318,000	26.6%	89,000	0	0	\$2.52
TOTAL:	179,957,000	45,061,000	25.0%	(991,000)	1,669,000	271,400	\$2.19

Source: REIS

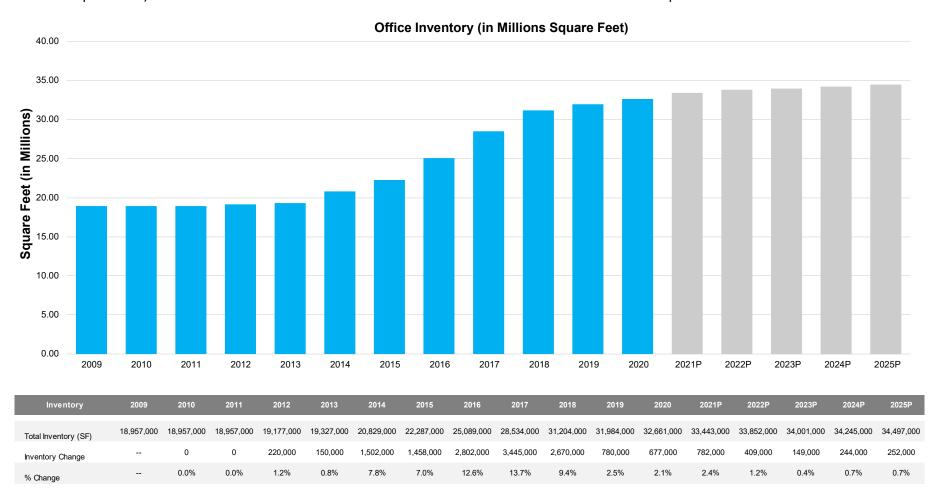
Zonda Dynavest Tract – MM Celina Dynavest 3200 LLC



Plano/Allen Office Inventory

Office Market Trends

Office inventory in the Plano/Allen submarket has increased significantly in the past five years. The submarket increased by nearly 50% in terms of office inventory since 2014, with notable gains in 2016 (2.8 million square feet), 2017 (3.4 million square feet) and 2018 (2.7 million square feet). This indicates the submarket is a desirable location for new Class A office development.



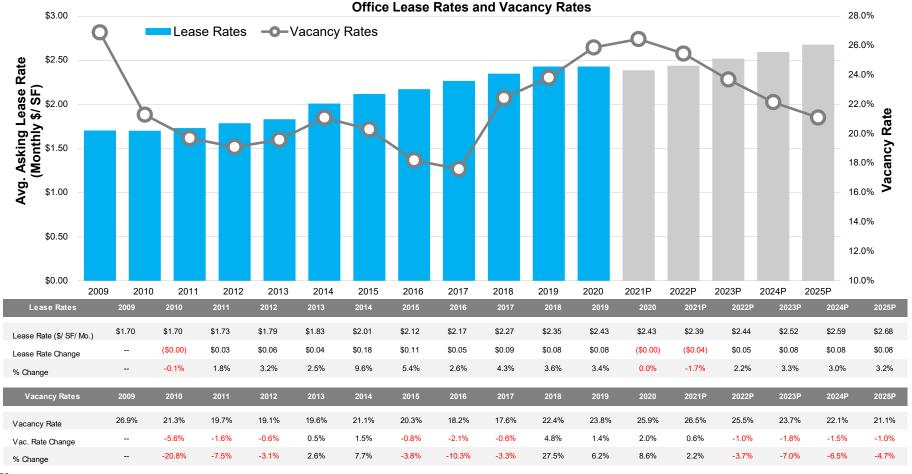
Source: REIS

158



Plano/Allen Office Lease Rates & Vacancy Rates Office Market Trends

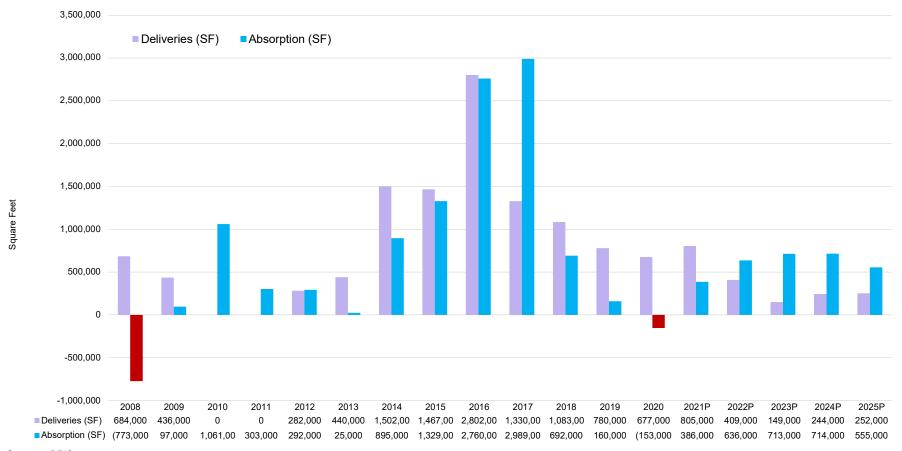
Average office lease rates in Plano/Allen are increasing while vacancy is also increasing. Average lease rates increased over the past decade, from a low of \$1.70 per square foot per month in 2009 to \$2.43 per square foot per month in 2020. Vacancy rates increased over the past four years, from 17.6% in 2017 to 25.8% in 2020. While conditions may be soft in the near term due to COVID-19, REIS/Moody's projects rising lease rates and lower vacancy rates from 2022 through 2025.



¹⁵⁹ Source: REIS

Plano/Allen Office Absorption Versus Completed Space Office Market Trends

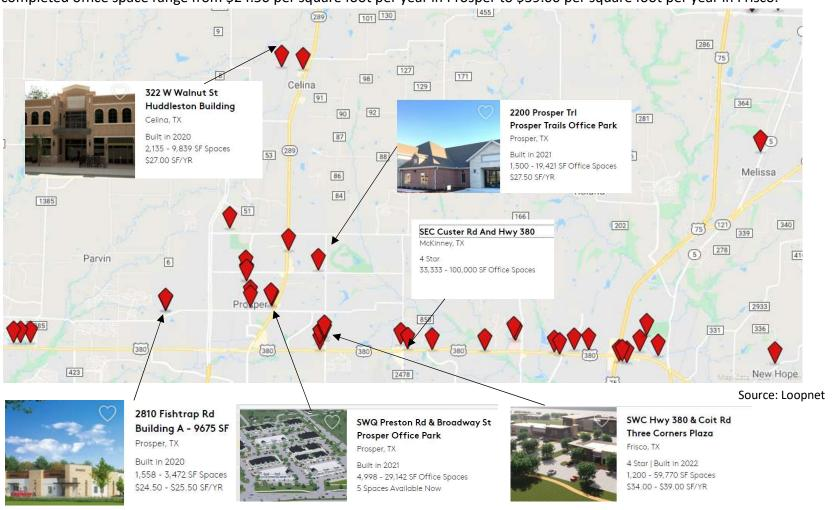
Net absorption fell into negative territory in 2020, though losses were minimal with 155,000 square feet of negative net absorption. This is an encouraging sign that demand for office space in the submarket has held up relatively well despite the challenges of COVID-19. Moody's/REIS projects soft conditions to continue through 2021, with absorption rebounding to exceed new completion in 2022 and beyond.




Source: REIS

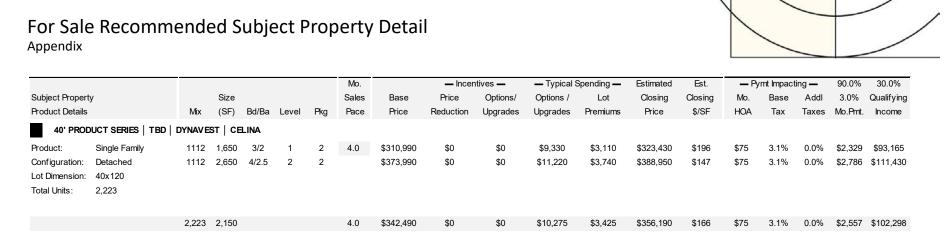
The Office Landscape Surrounding The Site Office Market Trends

Office developments in Celina and Prosper are generally concentrated along Highway 289 (Preston Road) and U.S. 380. The map below depicts recently completed office projects and new developments south of the Subject Property. Several of these developments are relatively small scale in terms of building sizes and suite sizes, with most projects comprising less than 30,000 square feet. Lease rates for newly completed office space range from \$24.50 per square foot per year in Prosper to \$39.00 per square foot per year in Frisco.



Appendix

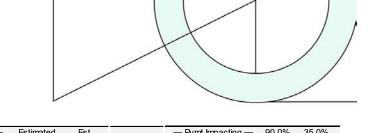




50' PROD	DUCT SERIES TBD	DYNAVE	ST CE	LINA															
Product:	Single Family	1819	1,850	3/2	1	2	3.5	\$350,990	\$0	\$0	\$10,530	\$3,510	\$365,030	\$197	\$75	3.1%	0.0%	\$2,619	\$104,762
Configuration:	Detached	1819	3,100		2	3		\$429,740	\$0	\$0	\$12,892	\$4,297	\$446,930	\$144	\$75	3.1%	0.0%	\$3,190	\$127,594
Lot Dimension:	50x120																		
Total Units:	3,637																		
		3,637	2,475				3.5	\$390,365	\$0	\$0	\$11,711	\$3,904	\$405,980	\$164	\$75	3.1%	0.0%	\$2,904	\$116,178
60' PROE	DUCT SERIES TBD	DYNAVE	ST CE	LINA															

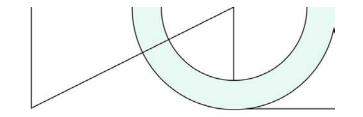
00 1102	00010040011001		OI OLLINA															
Product:	Single Family	548	2,050	1	2	2.0	\$390,990	\$0	\$0	\$11,730	\$3,910	\$406,630	\$198	\$75	1.2%	0.0%	\$2,269	\$90,741
Configuration:	Detached	548	3,550	2	3		\$485,490	\$0	\$0	\$14,565	\$4,855	\$504,910	\$142	\$75	3.1%	0.0%	\$3,594	\$143,757
Lot Dimension:	60x130																	
Total Units:	1,095																	
		1,095	2,800			2.0	\$438,240	\$0	\$0	\$13,147	\$4,382	\$455,770	\$163	\$75	2.1%	0.0%	\$2,931	\$117,249

¹⁶³Source: Zonda



						- Incer	ntives —	- Typical S	Spending —	Estimated	Est.		— Руі	mt Impac	ting —	90.0%	35.0%
Project	Size				Base	Price	Options/	Options /	Lot	Closing	Closing	Closing \$/	Mo.	Base	Addl	3.0%	Qualifyin
Project Detail	(SF)	Ba/Bd	Level	Pkg	Price	Reduction	Upgrades	Upgrades	Premiums	Price	\$/SF	Incentive	HOA	Tax	Taxes	Mo.Pmt.	Income
1 Sutton Fields/50 Stonehollow S	utton Fi	elds C	elina	Detach	ed - 5,750 OR	50x115 Ex	pected Sell-	Out By 02/23	at 1.54 per i	mo.							
Contracts / Sales Pace / SP L3M: 35 / 1.5 / 2.7	1,609	2/3	1	2	\$370,990	\$0	\$0	\$0	\$0	\$370,990	\$231	\$0	\$46	2.6%	0.0%	\$2,461	\$98,437
Annual Starts / L12M Start Rate: 36 / 3.0	1,866	2/4	1	2	\$384,990	\$0	\$0	\$0	\$0	\$384,990	\$206	\$0	\$46	2.6%	0.0%	\$2,552	\$102,08
Annual Closings / L12M Closing Rate: 27 / 2.3	2,366	2.5/3	2	2	\$446,990	\$0	\$0	\$0	\$0	\$446,990	\$189	\$0	\$46	2.6%	0.0%	\$2,956	\$118,22
otal Units / Occupancy / Occ. Rate: 66 / - / -	2,422	2.5/4	2	2	\$450,990	\$0	\$0	\$0	\$0	\$450,990	\$186	\$0	\$46	2.6%	0.0%	\$2,982	\$119,26
	2,582	3.5/4	2	2	\$467,990	\$0	\$0	\$0	\$0	\$467,990	\$181	\$0	\$46	2.6%	0.0%	\$3,092	\$123,69
	2,617	3/5	2	2	\$467,990	\$0	\$0	\$0	\$0	\$467,990	\$179	\$0	\$46	2.6%	0.0%	\$3,092	\$123,69
	3,226	3.5/4	2	2	\$498,990	\$0	\$0	\$0	\$0	\$498,990	\$155	\$0	\$46	2.6%	0.0%	\$3,294	\$131,76
	3,481	3.5/4	2	2	\$511,990	\$0	\$0	\$0	\$0	\$511,990	\$147	\$0	\$46	2.6%	0.0%	\$3,379	\$135,15
	2,521				\$450,115	\$0	\$0	\$0	\$0	\$450,115	\$184	\$0	\$46	2.6%	0.0%	\$2,976	\$119,04
Sutton Fields/50 Lennar Sutton	Fields	Celina	Detac	hed - 5	,750 OR 50x1	15 Expecte	d Sell-Out B	y 09/21 at 3.9	4 per mo.								
— Contracts / Sales Pace / SP L3M: 88 / 3.9 / 2.7	1,602	2/3	1	2	\$307,999	\$0	\$0	\$0	\$0	\$307,999	\$192	\$0	\$46	2.6%	0.0%	\$2,051	\$82,036
annual Starts / L12M Start Rate: 84 / 7.0	1,838	2/4	1	2	\$314,999	\$0	\$0	\$0	\$0	\$314,999	\$171	\$0	\$46	2.6%	0.0%	\$2,096	\$83,85
nnual Closings / L12M Closing Rate: 63 / 5.3	1,996	2/4	1	2	\$323,999	\$0	\$0	\$0	\$0	\$323,999	\$162	\$0	\$46	2.6%	0.0%	\$2,155	\$86,20
otal Units / Occupancy / Occ. Rate: 100 / - / -	2,245	2.5/4	2	2	\$340,999	\$0	\$0	\$0	\$0	\$340,999	\$152	\$0	\$46	2.6%	0.0%	\$2,266	\$90,62
	2,348	2.5/4	2	2	\$346,999	\$0	\$0	\$0	\$0	\$346,999	\$148	\$0	\$46	2.6%	0.0%	\$2,305	\$92,19
	2,786	4.5/5	2	2	\$372,999	\$0	\$0	\$0	\$0	\$372,999	\$134	\$0	\$46	2.6%	0.0%	\$2,474	\$98,96
	2,136				\$334,666	\$0	\$0	\$0	\$0	\$334,666	\$160	\$0	\$46	2.6%	0.0%	\$2,224	\$88,97
Sutton Fields/50 D.R. Horton Sut	ton Fiel	lds Au	brey [Detache	ed - 5,750 OR	50x115 Exp	ected Sell-0	Out By 06/21	at 4.89 per n	no.							
Contracts / Sales Pace / SP L3M: 164 / 4.9 / -	1,620	2/3	1	2	\$331,000	\$0	\$0	\$0	\$0	\$331,000	\$204	\$0	\$46	2.6%	0.0%	\$2,201	\$88,02
nnual Starts / L12M Start Rate: 21 / 1.8	1,735	2/3	1	2	\$336,000	\$0	\$0	\$0	\$0	\$336,000	\$194	\$0	\$46	2.6%	0.0%	\$2,233	\$89,32
annual Closings / L12M Closing Rate: 31 / 2.6	1,829	2/4	1	2	\$343,000	\$0	\$0	\$0	\$0	\$343,000	\$188	\$0	\$46	2.6%	0.0%	\$2,279	\$91,14
otal Units / Occupancy / Occ. Rate: 164 / - / -	1,831	2/4	1	2	\$345,000	\$0	\$0	\$0	\$0	\$345,000	\$188	\$0	\$46	2.6%	0.0%	\$2,292	\$91,67
	2,014	2/4	1	2	\$355,000	\$0	\$0	\$0	\$0	\$355,000	\$176	\$0	\$46	2.6%	0.0%	\$2,357	\$94,27
	2,017	2/4	1	2	\$357,000	\$0	\$0	\$0	\$0	\$357,000	\$177	\$0	\$46	2.6%	0.0%	\$2,370	\$94,79
	2,060	3/4	1	2	\$359,000	\$0	\$0	\$0	\$0	\$359,000	\$174	\$0	\$46	2.6%	0.0%	\$2,383	\$95,31
	2,185	3/4	2	2	\$369,000	\$0	\$0	\$0	\$0	\$369,000	\$169	\$0	\$46	2.6%	0.0%	\$2,448	\$97,91
	2,329	3/4	2	2	\$376,000	\$0	\$0	\$0	\$0	\$376,000	\$161	\$0	\$46	2.6%	0.0%	\$2,494	\$99,74
	2,506	4/4	2	2	\$380,000	\$0	\$0	\$0	\$0	\$380,000	\$152	\$0	\$46	2.6%	0.0%	\$2,520	\$100,78
	2,526	3/4	2	2	\$385,000	\$0	\$0	\$0	\$0	\$385,000	\$152	\$0	\$46	2.6%	0.0%	\$2,552	\$102,08
	2,714	2.5/4	2	2	\$391,000	\$0	\$0	\$0	\$0	\$391,000	\$144	\$0	\$46	2.6%	0.0%	\$2,591	\$103,64
	2,913	3/4	2	2	\$401,000	\$0	\$0	\$0	\$0	\$401,000	\$138	\$0	\$46	2.6%	0.0%	\$2,656	\$106,25

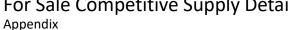
¹⁶⁴Source: Zonda, Individual Communities

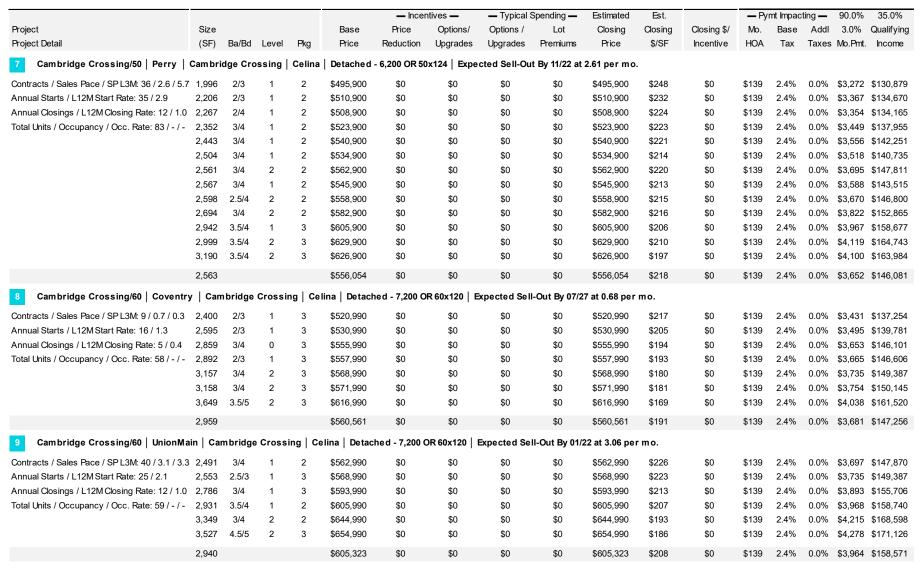


						— Incen	tives —	- Typical S	Spending —	Estimated	Est.		— Py	mt Impac	ting —	90.0%	35.0%
Project	Size				Base	Price	Options/	Options /	Lot	Closing	Closing	Closing \$/	Mo.	Base	Addl	3.0%	Qualifying
Project Detail	(SF)	Ba/Bd	Level	Pkg	Price	Reduction	Upgrades	Upgrades	Premiums	Price	\$/SF	Incentive	HOA	Tax	Taxes	Mo.Pmt.	Income
4 Sutton Fields/50 Express Homes	, ,	n Fields			tached - 5,75			Sell-Out By 0			4						
Contracts / Sales Pace / SP L3M: 24 / 3.6 / 3.7	1 737	2/4	1	2	\$317,000	\$0	\$0	\$0	\$0	\$317,000	\$182	\$0	\$46	2.6%	0.0%	\$2,109	\$84,380
Annual Starts / L12M Start Rate: 141 / 11.8	1.864	2/4	1	2	\$325.000	\$0	\$0	\$0	\$0	\$325,000	\$174	\$0	\$46	2.6%	0.0%	\$2,162	\$86,463
Annual Closings / L12M Closing Rate: 4 / 0.3	1,943	2/4	1	2	\$335,000	\$0	\$0	\$0	\$0	\$335,000	\$172	\$0	\$46	2.6%	0.0%	\$2,227	\$89,066
Total Units / Occupancy / Occ. Rate: 71 / - / -	2,118	3/4	1	2	\$337.000	\$0	\$0	\$0	\$0	\$337,000	\$159	\$0	\$46	2.6%	0.0%	\$2,240	\$89.587
rotal Cime, Cooupaino, Coo. Late. 117	2,240	3/4	2	2	\$355,000	\$0	\$0	\$0	\$0	\$355,000	\$158	\$0	\$46	2.6%	0.0%	\$2,357	\$94,274
	2,577	2.5/4	2	2	\$382,000	\$0	\$0	\$0	\$0	\$382,000	\$148	\$0	\$46	2.6%	0.0%		\$101,304
	2,080				\$341,833	\$0	\$0	\$0	\$0	\$341,833	\$166	\$0	\$46	2.6%	0.0%	\$2.271	\$90,846
5 Sutton Fields/60 First Texas Sut		lds Cel	lina De	tache							*****	7-	*			+=,=::	****
		•	•					•	-		0010	***	0.40	0.00/	0.00/	00010	0.1.10 7.10
Contracts / Sales Pace / SP L3M: 205 / 4.5 / 9.		2/3	1	2	\$425,950	\$0	\$0	\$0	\$0	\$425,950	\$210	\$0	\$46	2.6%	0.0%		\$112,748
Annual Starts / L12M Start Rate: 67 / 5.6	2,323	2/3	1	2	\$439,950	\$0	\$0	\$0	\$0	\$439,950	\$189	\$0	\$46	2.6%	0.0%		\$116,393
Annual Closings / L12M Closing Rate: 30 / 2.5		2.5/4	2	2	\$472,950	\$0	\$0	\$0	\$0	\$472,950	\$167	\$0	\$46	2.6%	0.0%		\$124,986
Total Units / Occupancy / Occ. Rate: 217 / - / -		2.5/4	2	2	\$476,950	\$0	\$0	\$0	\$0	\$476,950	\$168	\$0	\$46	2.6%	0.0%		\$126,027
	3,100	3.5/5	2	2	\$478,950	\$0	\$0	\$0	\$0	\$478,950	\$155	\$0	\$46	2.6%	0.0%		\$126,548
	3,100	3.5/5	2	2	\$478,950	\$0	\$0	\$0	\$0	\$478,950	\$155	\$0	\$46	2.6%	0.0%		\$126,548
	3,107	3.5/4	2	2	\$480,950	\$0	\$0	\$0	\$0	\$480,950	\$155	\$0	\$46	2.6%	0.0%		\$127,069
	3,319	3.5/4	2	2	\$481,950	\$0	\$0	\$0	\$0	\$481,950	\$145	\$0	\$46	2.6%	0.0%		\$127,329
	3,356	3.5/5	2	3	\$483,950	\$0	\$0	\$0	\$0	\$483,950	\$144	\$0	\$46	2.6%	0.0%		\$127,850
	3,520	3.5/5	2	2	\$483,950	\$0	\$0	\$0	\$0	\$483,950	\$137	\$0	\$46	2.6%	0.0%		\$127,850
	3,520	3.5/5	2	2	\$483,950	\$0	\$0	\$0	\$0	\$483,950	\$137	\$0	\$46	2.6%	0.0%		\$127,850
	3,603	3.5/5	2	2	\$492,950	\$0	\$0	\$0	\$0	\$492,950	\$137	\$0	\$46	2.6%	0.0%		\$130,193
	3,626	3.5/5	2	3	\$493,950	\$0	\$0	\$0	\$0	\$493,950	\$136	\$0	\$46	2.6%	0.0%	\$3,261	\$130,453
	3,788	3.5/5	2	2	\$493,950	\$0	\$0	\$0	\$0	\$493,950	\$130	\$0	\$46	2.6%	0.0%		\$130,453
	3,943	3.5/5	2	2	\$500,950	\$0	\$0	\$0	\$0	\$500,950	\$127	\$0	\$46	2.6%	0.0%	\$3,307	\$132,276
	4,245	3.5/5	2	2	\$510,950	\$0	\$0	\$0	\$0	\$510,950	\$120	\$0	\$46	2.6%	0.0%	\$3,372	\$134,880
	4,265	3.5/5	2	2	\$515,950	\$0	\$0	\$0	\$0	\$515,950	\$121	\$0	\$46	2.6%	0.0%	\$3,405	\$136,182
	3,325				\$482,185	\$0	\$0	\$0	\$0	\$482,185	\$149	\$0	\$46	2.6%	0.0%	\$3,185	\$127,390
6 Cambridge Crossing/50 Highland	Cam	bridge C	rossing	ı Celi	ina Detache	ed - 6,200 OR	50x124 Ex	pected Sell-	Out By 04/22	at 3.08 per	mo.						
Contracts / Sales Pace / SP L3M: 36 / 3.1 / 3.0	2,240	2/4	1	2	\$490,990	\$0	\$0	\$0	\$0	\$490,990	\$219	\$0	\$139	2.4%	0.0%	\$3,241	\$129,638
Annual Starts / L12M Start Rate: 27 / 2.3	2,263	2/4	1	2	\$495,990	\$0	\$0	\$0	\$0	\$495,990	\$219	\$0	\$139	2.4%	0.0%	\$3,273	\$130,902
Annual Closings / L12M Closing Rate: 11 / 0.9	2,299	2/4	1	2	\$495,990	\$0	\$0	\$0	\$0	\$495,990	\$216	\$0	\$139	2.4%	0.0%	\$3,273	\$130,902
Total Units / Occupancy / Occ. Rate: 69 / - / -	2,593	3/4	2	2	\$521,990	\$0	\$0	\$0	\$0	\$521,990	\$201	\$0	\$139	2.4%	0.0%	\$3,437	\$137,473
	2,765	4/4	2	2	\$540,990	\$0	\$0	\$0	\$0	\$540,990	\$196	\$0	\$139	2.4%	0.0%	\$3,557	\$142,274
	2,843	3/4	2	2	\$544,990	\$0	\$0	\$0	\$0	\$544,990	\$192	\$0	\$139	2.4%	0.0%	\$3,582	\$143,285
	2,965	3/4	2	2	\$549,990	\$0	\$0	\$0	\$0	\$549,990	\$185	\$0	\$139	2.4%	0.0%	\$3,614	\$144,548
	2,567				\$520,133	\$0	\$0	\$0	\$0	\$520,133	\$204	\$0	\$139	2.4%	0.0%	\$3,425	\$137,003

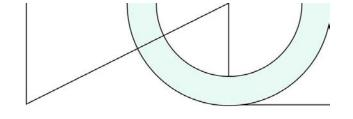
¹⁶⁵Source: Zonda, Individual Communities

For Sale Competitive Supply Detail



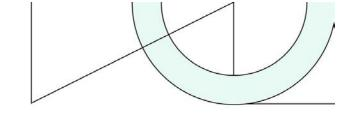


¹⁶⁶Source: Zonda, Individual Communities



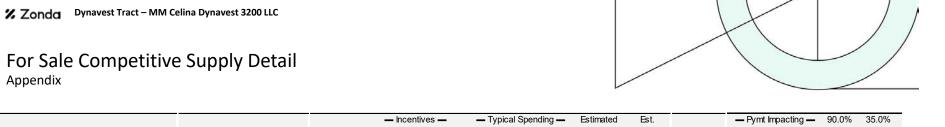
						Incer	ntives —	Typical :	Spending —	Estimated	Est.		— Руі	mt Impac	ting —	90.0%	35.0%
Project	Size				Base	Price	Options/	Options /	Lot	Closing	Closing	Closing \$/	Mo.	Base	Addl	3.0%	Qualifyir
Project Detail	(SF)	Ba/Bd	Level	Pkg	Price	Reduction	Upgrades	Upgrades	Premiums	Price	\$/SF	Incentive	HOA	Tax	Taxes	Mo.Pmt.	Income
10 Green Meadows/50 Pacesetto	er Green I	Meadov	vs Cel	lina D	etached - 6,2	250 OR 50x12	5										
Total Units/Remaining: 49 / -	1,603	2/3	1	2	\$380,900	\$0	\$0	\$0	\$0	\$380,900	\$238	\$0	\$148	2.9%	0.0%	\$2,710	\$108,39
Contracts: -	1,827	2/3	1	2	\$388,900	\$0	\$0	\$0	\$0	\$388,900	\$213	\$0	\$148	2.9%	0.0%	\$2,764	\$110,55
Sales Pace Overall: -	1,874	2/3	1	2	\$401,900	\$0	\$0	\$0	\$0	\$401,900	\$214	\$0	\$148	2.9%	0.0%	\$2,851	\$114,04
Sales Pace L3M: -	1,931	2/3	1	2	\$412,900	\$0	\$0	\$0	\$0	\$412,900	\$214	\$0	\$148	2.9%	0.0%	\$2,925	\$117,00
	2,081	2/3	1	2	\$415,900	\$0	\$0	\$0	\$0	\$415,900	\$200	\$0	\$148	2.9%	0.0%	\$2,945	\$117,8
	2,081	2/3	1	2	\$443,900	\$0	\$0	\$0	\$0	\$443,900	\$213	\$0	\$148	2.9%	0.0%	\$3,134	\$125,34
	2,129	2/3	1	2	\$414,900	\$0	\$0	\$0	\$0	\$414,900	\$195	\$0	\$148	2.9%	0.0%	\$2,939	\$117,5
	2,266	2/3	1	2	\$431,900	\$0	\$0	\$0	\$0	\$431,900	\$191	\$0	\$148	2.9%	0.0%	\$3,053	\$122,1
	2,394	3/4	1	2	\$435,900	\$0	\$0	\$0	\$0	\$435,900	\$182	\$0	\$148	2.9%	0.0%	\$3,080	\$123,19
	2,403	2/4	1	2	\$459,900	\$0	\$0	\$0	\$0	\$459,900	\$191	\$0	\$148	2.9%	0.0%	\$3,241	\$129,6
	2,504	2/3	2	2	\$455,900	\$0	\$0	\$0	\$0	\$455,900	\$182	\$0	\$148	2.9%	0.0%	\$3,214	\$128,5
	2,534	2/3	1	2	\$467,900	\$0	\$0	\$0	\$0	\$467,900	\$185	\$0	\$148	2.9%	0.0%	\$3,295	\$131,8
	2,726	2.5/4	2	2	\$466,900	\$0	\$0	\$0	\$0	\$466,900	\$171	\$0	\$148	2.9%	0.0%	\$3,288	\$131,5
	2,788	2/3	1	2	\$490,900	\$0	\$0	\$0	\$0	\$490,900	\$176	\$0	\$148	2.9%	0.0%	\$3,450	\$137,9
	2,864	2.5/4	2	2	\$476,900	\$0	\$0	\$0	\$0	\$476,900	\$167	\$0	\$148	2.9%	0.0%	\$3,356	\$134,2
	2,871	3/4	2	2	\$496,900	\$0	\$0	\$0	\$0	\$496,900	\$173	\$0	\$148	2.9%	0.0%	\$3,490	\$139,6
	3,076	3/4	2	2	\$513,900	\$0	\$0	\$0	\$0	\$513,900	\$167	\$0	\$148	2.9%	0.0%	\$3,605	\$144,18
	2,350				\$444,488	\$0	\$0	\$0	\$0	\$444,488	\$192	\$0	\$148	2.9%	0.0%	\$3,138	\$125,50
11 Green Meadows/50 CastleRo	ck Green	Meado	vs Ce	lina E	Detached - 6,	250 OR 50x12	5 Expected	d Sell-Out By	04/23 at 3.1	l per mo.							
Total Units/Remaining: 89 / 68	1,666	2/3	1	2	\$407,990	\$0	\$0	\$0	\$0	\$407,990	\$245	\$0	\$148	2.9%	0.0%	\$2,892	\$115,68
Contracts: 21	1,705	2/3	1	2	\$412,990	\$0	\$0	\$0	\$0	\$412,990	\$242	\$0	\$148	2.9%	0.0%	\$2,926	\$117,0
Sales Pace Overall: 3.1	1,801	2/3	1	2	\$422,990	\$0	\$0	\$0	\$0	\$422,990	\$235	\$0	\$148	2.9%	0.0%	\$2,993	\$119,7
Sales Pace L3M: 1.7	1,850	2/3	1	2	\$422,990	\$0	\$0	\$0	\$0	\$422,990	\$229	\$0	\$148	2.9%	0.0%	\$2,993	\$119,7
	2,009	2/3	1	2	\$429,990	\$0	\$0	\$0	\$0	\$429,990	\$214	\$0	\$148	2.9%	0.0%	\$3,040	\$121,6
	2,264	2/3	1	2	\$448,990	\$0	\$0	\$0	\$0	\$448,990	\$198	\$0	\$148	2.9%	0.0%	\$3,168	\$126,7
	2,321	2.5/3	2	2	\$462,990	\$0	\$0	\$0	\$0	\$462,990	\$199	\$0	\$148	2.9%	0.0%	\$3,262	\$130,4
	2,552	2.5/4	2	2	\$470,990	\$0	\$0	\$0	\$0	\$470,990	\$185	\$0	\$148	2.9%	0.0%	\$3,316	\$132,6
	2,575	3/4	2	2	\$465,990	\$0	\$0	\$0	\$0	\$465,990	\$181	\$0	\$148	2.9%	0.0%	\$3,282	\$131,2
	2,697	2.5/4	2	2	\$470,990	\$0	\$0	\$0	\$0	\$470,990	\$175	\$0	\$148	2.9%	0.0%	\$3,316	\$132,6
	2,809	2.5/4	2	2	\$482,990	\$0	\$0	\$0	\$0	\$482,990	\$172	\$0	\$148	2.9%	0.0%	\$3,397	\$135,8
	2,843	2.5/4	2	2	\$481,990	\$0	\$0	\$0	\$0	\$481,990	\$170	\$0	\$148	2.9%	0.0%	\$3,390	\$135,5
	2,959	2.5/4	2	2	\$494,990	\$0	\$0	\$0	\$0	\$494,990	\$167	\$0	\$148	2.9%	0.0%	\$3,477	\$139,0
	3,313	3.5/4	2	2	\$510,990	\$0	\$0	\$0	\$0	\$510,990	\$154	\$0	\$148	2.9%	0.0%	\$3,585	\$143,39
	2,383				\$456,276	\$0	\$0	\$0	\$0	\$456,276	\$198	\$0	\$148	2.9%	0.0%	\$3 217	\$128,67

¹⁶⁷Source: Zonda, Individual Communities



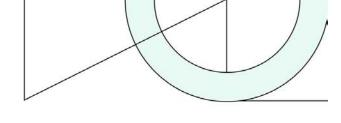
						- Incen	tives —	- Typical :	Spending —	Estimated	Est.		— Pv	mt Impac	ting —	90.0%	35.0%
Project	Size				Base	Price	Options/	Options /	Lot	Closing	Closing	Closing \$/	Mo.	Base	Addl	3.0%	Qualifying
Project Detail	(SF)	Ba/Bd	Level	Pkg	Price	Reduction	Upgrades	Upgrades	Premiums	Price	\$/SF	Incentive	HOA	Tax	Taxes	Mo.Pmt.	Income
12 Green Meadows/50 Gehan Gr	een Mea	dows	Celina	Detac	hed - 6,250 C	OR 50x125 E	xpected Sel	I-Out By 11/2	1 at 6.45 per	mo.							
Total Units/Remaining: 75 / 27	1,850	2/3	1	2	\$433,990	\$0	\$0	\$0	\$0	\$433,990	\$235	\$0	\$148	2.9%	0.0%	\$3,067	\$122,682
Contracts: 48	1,970	2/3	1	2	\$437,990	\$0	\$0	\$0	\$0	\$437,990	\$222	\$0	\$148	2.9%	0.0%	\$3,094	\$123,759
Sales Pace Overall: 6.4	2,020	2/3	1	2	\$440,990	\$0	\$0	\$0	\$0	\$440,990	\$218	\$0	\$148	2.9%	0.0%	\$3,114	\$124,566
Sales Pace L3M: 8.3	2,170	3/4	1	2	\$450,990	\$0	\$0	\$0	\$0	\$450,990	\$208	\$0	\$148	2.9%	0.0%	\$3,181	\$127,256
	2,210	3/4	1	2	\$453,990	\$0	\$0	\$0	\$0	\$453,990	\$205	\$0	\$148	2.9%	0.0%	\$3,202	\$128,063
	2,470	3/4	2	2	\$463,990	\$0	\$0	\$0	\$0	\$463,990	\$188	\$0	\$148	2.9%	0.0%	\$3,269	\$130,754
	2,640	2.5/3	2	2	\$477,990	\$0	\$0	\$0	\$0	\$477,990	\$181	\$0	\$148	2.9%	0.0%	\$3,363	\$134,520
	2,730	2.5/4	2	2	\$482,990	\$0	\$0	\$0	\$0	\$482,990	\$177	\$0	\$148	2.9%	0.0%	\$3,397	\$135,866
	2,258				\$455,365	\$0	\$0	\$0	\$0	\$455,365	\$204	\$0	\$148	2.9%	0.0%	\$3,211	\$128,433
Green Meadows/60 CastleRock	Green	Meado	ws Ce	lina E	Detached - 7,	500 OR 60x12	5										
Total Units/Remaining: - / -	2,453	2.5/3	1	2	\$474,990	\$0	\$0	\$0	\$0	\$474,990	\$194	\$0	\$156	2.9%	0.0%	\$3,349	\$133,959
Contracts: -	2,578	2/3	1	2	\$491,990	\$0	\$0	\$0	\$0	\$491,990	\$191	\$0	\$156	2.9%	0.0%	\$3,463	\$138,530
Sales Pace Overall: -	2,585	2/3	1	2	\$505,990	\$0	\$0	\$0	\$0	\$505,990	\$196	\$0	\$156	2.9%	0.0%	\$3,557	\$142,294
Sales Pace L3M: -	2,799	2.5/3	1	2	\$514,990	\$0	\$0	\$0	\$0	\$514,990	\$184	\$0	\$156	2.9%	0.0%	\$3,618	\$144,714
	2,971	3/4	2	3	\$536,990	\$0	\$0	\$0	\$0	\$536,990	\$181	\$0	\$156	2.9%	0.0%	\$3,766	\$150,630
	3,005	3.5/4	2	2	\$553,990	\$0	\$0	\$0	\$0	\$553,990	\$184	\$0	\$156	2.9%	0.0%	\$3,880	\$155,201
	3,195	3/4	2	3	\$572,990	\$0	\$0	\$0	\$0	\$572,990	\$179	\$0	\$156	2.9%	0.0%	\$4,008	\$160,310
	3,254	3.5/4	2	2	\$567,990	\$0	\$0	\$0	\$0	\$567,990	\$175	\$0	\$156	2.9%	0.0%	\$3,974	\$158,965
	3,409	3/4	2	3	\$579,990	\$0	\$0	\$0	\$0	\$579,990	\$170	\$0	\$156	2.9%	0.0%	\$4,055	\$162,192
	3,688	4/5	2	3	\$597,990	\$0	\$0	\$0	\$0	\$597,990	\$162	\$0	\$156	2.9%	0.0%	\$4,176	\$167,032
	3,712	3.5/4	2	2	\$604,990	\$0	\$0	\$0	\$0	\$604,990	\$163	\$0	\$156	2.9%	0.0%	\$4,223	\$168,914
	4,052	3.5/5	2	2	\$629,990	\$0	\$0	\$0	\$0	\$629,990	\$155	\$0	\$156	2.9%	0.0%	\$4,391	\$175,636
	4,299	4.5/5	2	2	\$649,990	\$0	\$0	\$0	\$0	\$649,990	\$151	\$0	\$156	2.9%	0.0%	\$4,525	\$181,014
	3,231				\$560,221	\$0	\$0	\$0	\$0	\$560,221	\$176	\$0	\$156	2.9%	0.0%	\$3,922	\$156,876
14 Green Meadows/60 Gehan Gr	een Mea	dows	Celina	Detacl	hed - 7,500 O	R 60x125											
Total Units/Remaining: - / -	2,430	2/3	1	2	\$497,990	\$0	\$0	\$0	\$0	\$497,990	\$205	\$0	\$156	2.9%	0.0%	\$3,504	\$140,143
Contracts: -	2,610	2.5/3	1	2	\$515,990	\$0	\$0	\$0	\$0	\$515,990	\$198	\$0	\$156	2.9%	0.0%	\$3,625	\$144,983
Sales Pace Overall: -	2,900	2.5/3	1	3	\$530,990	\$0	\$0	\$0	\$0	\$530,990	\$183	\$0	\$156	2.9%	0.0%	\$3,725	\$149,017
Sales Pace L3M: -	3,000	3/4	1	2	\$538,990	\$0	\$0	\$0	\$0	\$538,990	\$180	\$0	\$156	2.9%	0.0%	\$3,779	\$151,168
	3,050	2.5/4	2	2	\$502,990	\$0	\$0	\$0	\$0	\$502,990	\$165	\$0	\$156	2.9%	0.0%	\$3,537	\$141,488
	3,390	2.5/4	2	3	\$556,990	\$0	\$0	\$0	\$0	\$556,990	\$164	\$0	\$156	2.9%	0.0%	\$3,900	\$156,008
	3,530	2.5/4	2	2	\$562,990	\$0	\$0	\$0	\$0	\$562,990	\$159	\$0	\$156	2.9%	0.0%	\$3,941	\$157,621
	3,720	3.5/5	2	2	\$572,990	\$0	\$0	\$0	\$0	\$572,990	\$154	\$0	\$156	2.9%	0.0%	\$4,008	\$160,310
	4,130	3.5/5	2	3	\$597,990	\$0	\$0	\$0	\$0	\$597,990	\$145	\$0	\$156	2.9%	0.0%	\$4,176	\$167,032
	3,196				\$541,990	\$0	\$0	\$0	\$0	\$541,990	\$173	\$0	\$156	2.9%	0.0%	\$3,799	\$151,974

¹⁶⁸Source: Zonda, Individual Communities



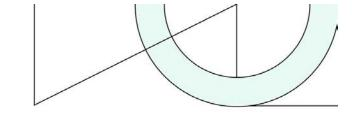
						- Incen	tives —	— Typical S	Spending —	Estimated	Est.		— Pyı	mt Impac	ting —	90.0%	35.0%
Project	Size				Base	Price	Options/	Options /	Lot	Closing	Closing	Closing \$/	Mo.	Base	Addl	3.0%	Qualifying
Project Detail	(SF)	Ba/Bd	Level	Pkg	Price	Reduction	Upgrades	Upgrades	Premiums	Price	\$/SF	Incentive	HOA	Tax	Taxes	Mo.Pmt.	Income
15 Light Farms/45 Trophy Light Fa	rms 0	Celina	Detache	d - 5,17	'5 OR 45x115	Expected S	Sell-Out By 0	9/21 at 3.72 p	er mo.								
Contracts / Sales Pace / SP L3M: 44 / 3.7 / 0.7	1,608	2/3	1	2	\$414,900	\$0	\$0	\$0	\$0	\$414,900	\$258	\$0	\$125	2.9%	0.0%	\$2,916	\$116,626
Annual Starts / L12M Start Rate: 41 / 3.4	1,739	2/4	1	2	\$423,900	\$0	\$0	\$0	\$0	\$423,900	\$244	\$0	\$125	2.9%	0.0%	\$2,976	\$119,048
Annual Closings / L12M Closing Rate: 17 / 1.4	1,768	2/3	1	2	\$424,900	\$0	\$0	\$0	\$0	\$424,900	\$240	\$0	\$125	2.9%	0.0%	\$2,983	\$119,317
Total Units / Occupancy / Occ. Rate: 53 / 0 / 0	1,800	2/3	1	2	\$427,900	\$0	\$0	\$0	\$0	\$427,900	\$238	\$0	\$125	2.9%	0.0%	\$3,003	\$120,124
	1,800	2/4	1	2	\$485,900	\$0	\$0	\$0	\$0	\$485,900	\$270	\$0	\$125	2.9%	0.0%	\$3,393	\$135,729
	1,881	2/3	1	2	\$436,900	\$0	\$0	\$0	\$0	\$436,900	\$232	\$0	\$125	2.9%	0.0%	\$3,064	\$122,545
	1,928	2/3	1	2	\$438,900	\$0	\$0	\$0	\$0	\$438,900	\$228	\$0	\$125	2.9%	0.0%	\$3,077	\$123,083
	1,971	2/3	1	2	\$499,900	\$0	\$0	\$0	\$0	\$499,900	\$254	\$0	\$125	2.9%	0.0%	\$3,487	\$139,495
	2,164	3/4	1	2	\$508,900	\$0	\$0	\$0	\$0	\$508,900	\$235	\$0	\$125	2.9%	0.0%	\$3,548	\$141,917
	1,851				\$451,344	\$0	\$0	\$0	\$0	\$451,344	\$244	\$0	\$125	2.9%	0.0%	\$3,161	\$126,432
16 Light Farms/50 K. Hovnanian Li	ight Far	ms Ce	elina D	etache	d - 5,750 OR 5	60x115 Expe	cted Sell-O	ut By 06/23 a	t 4.01 per m	о.							
Contracts / Sales Pace / SP L3M: 26 / 4.0 / 4.0	1,711	2/3	1	2	\$389,900	\$0	\$0	\$0	\$0	\$389,900	\$228	\$0	\$125	2.9%	0.0%	\$2,748	\$109,900
Annual Starts / L12M Start Rate: 6 / 0.5	2,037	2/4	1	2	\$403,900	\$0	\$0	\$0	\$0	\$403,900	\$198	\$0	\$125	2.9%	0.0%	\$2,842	\$113,667
Annual Closings / L12M Closing Rate: 1 / 0.1	2,056	2.5/4	1	2	\$409,900	\$0	\$0	\$0	\$0	\$409,900	\$199	\$0	\$125	2.9%	0.0%	\$2,882	\$115,281
Total Units / Occupancy / Occ. Rate: 121 / 0 /	(2,156	2/4	1	2	\$413,900	\$0	\$0	\$0	\$0	\$413,900	\$192	\$0	\$125	2.9%	0.0%	\$2,909	\$116,357
	2,213	3/4	1	2	\$424,900	\$0	\$0	\$0	\$0	\$424,900	\$192	\$0	\$125	2.9%	0.0%	\$2,983	\$119,317
	2,502	3/4	2	2	\$433,900	\$0	\$0	\$0	\$0	\$433,900	\$173	\$0	\$125	2.9%	0.0%	\$3,043	\$121,738
	2,670	2.5/4	2	2	\$436,900	\$0	\$0	\$0	\$0	\$436,900	\$164	\$0	\$125	2.9%	0.0%	\$3,064	\$122,545
	2,779	3/5	2	2	\$443,900	\$0	\$0	\$0	\$0	\$443,900	\$160	\$0	\$125	2.9%	0.0%	\$3,111	\$124,429
	2,266				\$419,650	\$0	\$0	\$0	\$0	\$419,650	\$188	\$0	\$125	2.9%	0.0%	\$2,948	\$117,904
17 Light Farms/50 Toll Brothers Li	ight Far	ms Ce	lina D	etached	d - 6,000 OR 5	0x120 Expe	cted Sell-O	ut By 09/21 a	t 11.16 per n	10.							
Total Units/Remaining: 54 / 24	1,992	2/3	1	2	\$501,995	\$0	\$0	\$0	\$0	\$501,995	\$252	\$0	\$125	2.9%	0.0%	\$3,501	\$140,059
Contracts: 30	2,103	2/3	1	2	\$513,995	\$0	\$0	\$0	\$0	\$513,995	\$244	\$0	\$125	2.9%	0.0%	\$3,582	\$143,287
Sales Pace Overall: 11.2	2,166	2/3	1	2	\$515,995	\$0	\$0	\$0	\$0	\$515,995	\$238	\$0	\$125	2.9%	0.0%	\$3,596	\$143,825
Sales Pace L3M: 11.2	2,349	3/3	1	3	\$561,995	\$0	\$0	\$0	\$0	\$561,995	\$239	\$0	\$125	2.9%	0.0%	\$3,905	\$156,201
	2,375	2/3	1	2	\$553,995	\$0	\$0	\$0	\$0	\$553,995	\$233	\$0	\$125	2.9%	0.0%	\$3,851	\$154,049
	2,559	3.5/4	2	2	\$560,995	\$0	\$0	\$0	\$0	\$560,995	\$219	\$0	\$125	2.9%	0.0%	\$3,898	\$155,932
	2,853	3/4	2	2	\$583,995	\$0	\$0	\$0	\$0	\$583,995	\$205	\$0	\$125	2.9%	0.0%	\$4,053	\$162,120
	3,208	3.5/4	2	2	\$611,995	\$0	\$0	\$0	\$0	\$611,995	\$191	\$0	\$125	2.9%	0.0%	\$4,241	\$169,654
	2,451				\$550,620	\$0	\$0	\$0	\$0	\$550,620	\$228	\$0	\$125	2.9%	0.0%	\$3,829	\$153,141

¹⁶⁹Source: Zonda, Individual Communities



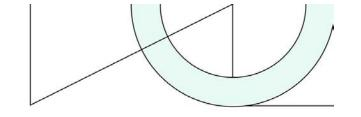
						- Incer	ntives —	- Typical S	Spending —	Estimated	Est.		— Pyr	mt Impac	ting —	90.0%	35.0%
Project	Size				Base	Price	Options/	Options /	Lot	Closing	Closing	Closing \$/	Mo.	Base	Addl		Qualifying
Project Detail	(SF)	Ba/Bd	Level	Pkg	Price	Reduction	Upgrades	Upgrades	Premiums	Price	\$/SF	Incentive	HOA	Tax	Taxes	Mo.Pmt.	Income
18 Light Farms/60 Drees Homes L	ight Far	ms Ce	lina D	etache	d - 7,200 OR	60x120 Exp	ected Sell-C	Out By 08/21 a	nt 1.51 per m	10.							
Contracts / Sales Pace / SP L3M: 90 / 1.5 / 2.7	2,554	3/4	1	3	\$591,900	\$0	\$0	\$0	\$0	\$591,900	\$232	\$0	\$132	2.9%	0.0%	\$4,113	\$164,527
Annual Starts / L12M Start Rate: 23 / 1.9	2,687	3/3	1	2	\$605,900	\$0	\$0	\$0	\$0	\$605,900	\$225	\$0	\$132	2.9%	0.0%	\$4,207	\$168,294
Annual Closings / L12M Closing Rate: 22 / 1.8	2,895	3.5/4	2	3	\$604,900	\$0	\$0	\$0	\$0	\$604,900	\$209	\$0	\$132	2.9%	0.0%	\$4,201	\$168,025
Total Units / Occupancy / Occ. Rate: 92 / 0 / 0	2,986	3/4	1	3	\$641,900	\$0	\$0	\$0	\$0	\$641,900	\$215	\$0	\$132	2.9%	0.0%	\$4,449	\$177,979
	3,099	3/4	2	3	\$659,900	\$0	\$0	\$0	\$0	\$659,900	\$213	\$0	\$132	2.9%	0.0%	\$4,571	\$182,822
	3,128	3/4	2	3	\$622,900	\$0	\$0	\$0	\$0	\$622,900	\$199	\$0	\$132	2.9%	0.0%	\$4,322	\$172,868
	3,509	3/4	2	3	\$664,900	\$0	\$0	\$0	\$0	\$664,900	\$189	\$0	\$132	2.9%	0.0%	\$4,604	\$184,167
	3,513	4/4	2	3	\$658,900	\$0	\$0	\$0	\$0	\$658,900	\$188	\$0	\$132	2.9%	0.0%	\$4,564	\$182,553
	3,531	4.5/4	2	3	\$669,900	\$0	\$0	\$0	\$0	\$669,900	\$190	\$0	\$132	2.9%	0.0%	\$4,638	\$185,513
	4,053	4/4	2	3	\$716,900	\$0	\$0	\$0	\$0	\$716,900	\$177	\$0	\$132	2.9%	0.0%	\$4,954	\$198,158
	4,108	4/4	2	3	\$716,900	\$0	\$0	\$0	\$0	\$716,900	\$175	\$0	\$132	2.9%	0.0%	\$4,954	\$198,158
	3,278				\$650,445	\$0	\$0	\$0	\$0	\$650,445	\$201	\$0	\$132	2.9%	0.0%	\$4,507	\$180,279
19 Glen Crossing/50 History Maker	Glen C	Crossing	Celir	na De	tached - 6,00	0 OR 50x120	Expected	Sell-Out By 0	5/22 at 2.18	per mo.							
Contracts / Sales Pace / SP L3M: 32 / 2.2 / 2.3	1,770	2/3	1	2	\$371,990	\$0	\$0	\$0	\$0	\$371,990	\$210	\$0	\$71	2.6%	0.0%	\$2,477	\$99,078
Annual Starts / L12M Start Rate: 21 / 1.8	1,838	2/3	1	2	\$368,990	\$0	\$0	\$0	\$0	\$368,990	\$201	\$0	\$71	2.6%	0.0%	\$2,458	\$98,302
Annual Closings / L12M Closing Rate: 8 / 0.7	1,895	2/3	1	2	\$375,990	\$0	\$0	\$0	\$0	\$375,990	\$198	\$0	\$71	2.6%	0.0%	\$2,503	\$100,113
Total Units / Occupancy / Occ. Rate: 56 / - / -	2,250	3/3	2	2	\$397,990	\$0	\$0	\$0	\$0	\$397,990	\$177	\$0	\$71	2.6%	0.0%	\$2,645	\$105,804
	2,363	3/3	2	2	\$402,990	\$0	\$0	\$0	\$0	\$402,990	\$171	\$0	\$71	2.6%	0.0%	\$2,677	\$107,098
	2,477	3/4	2	2	\$406,990	\$0	\$0	\$0	\$0	\$406,990	\$164	\$0	\$71	2.6%	0.0%	\$2,703	\$108,133
	2,568	3/3	2	2	\$409,990	\$0	\$0	\$0	\$0	\$409,990	\$160	\$0	\$71	2.6%	0.0%	\$2,723	\$108,909
	2,695	3/4	2	2	\$424,990	\$0	\$0	\$0	\$0	\$424,990	\$158	\$0	\$71	2.6%	0.0%	\$2,820	\$112,789
	2,716	2.5/3	2	2	\$435,990	\$0	\$0	\$0	\$0	\$435,990	\$161	\$0	\$71	2.6%	0.0%	\$2,891	\$115,635
	2,806	3/4	2	2	\$434,990	\$0	\$0	\$0	\$0	\$434,990	\$155	\$0	\$71	2.6%	0.0%	\$2,884	\$115,377
	2,338				\$403,090	\$0	\$0	\$0	\$0	\$403,090	\$175	\$0	\$71	2.6%	0.0%	\$2,678	\$107,124
20 Glen Crossing/50 Highland Gle	n Cross	ing Ce	lina D	etache	d - 6,000 OR	50x120 Exp	ected Sell-O	out By 05/21 a	t 2.73 per m	10.							
Contracts / Sales Pace / SP L3M: 105 / 2.7 / 1.	. (2,240	2/4	1	2	\$441,990	\$0	\$0	\$0	\$0	\$441,990	\$197	\$0	\$71	2.6%	0.0%	\$2,930	\$117,188
Annual Starts / L12M Start Rate: 44 / 3.7	2,299	2/4	1	2	\$444,990	\$0	\$0	\$0	\$0	\$444,990	\$194	\$0	\$71	2.6%	0.0%	\$2,949	\$117,964
Annual Closings / L12M Closing Rate: 34 / 2.8	2,593	3/4	2	2	\$464,990	\$0	\$0	\$0	\$0	\$464,990	\$179	\$0	\$71	2.6%	0.0%	\$3,078	\$123,138
Total Units / Occupancy / Occ. Rate: 106 / - /	- 2,765	4/4	2	2	\$479,990	\$0	\$0	\$0	\$0	\$479,990	\$174	\$0	\$71	2.6%	0.0%	\$3,175	\$127,019
	2,843	3/4	2	2	\$478,990	\$0	\$0	\$0	\$0	\$478,990	\$168	\$0	\$71	2.6%	0.0%	\$3,169	\$126,760
	2,965	3/4	2	2	\$483,990	\$0	\$0	\$0	\$0	\$483,990	\$163	\$0	\$71	2.6%	0.0%	\$3,201	\$128,053
	2,618				\$465,823	\$0	\$0	\$0	\$0	\$465,823	\$179	\$0	\$71	2.6%	0.0%	\$3,084	\$123,354
	,				,,	•		•	• -	,		•					

¹⁷⁰Source: Zonda, Individual Communities



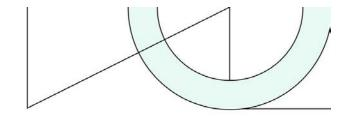
						- Incer	ntives —	— Typical S	Spending —	Estimated	Est.		— Py	mt Impac	ting —	90.0%	35.0%
Project	Size				Base	Price	Options/	Options /	Lot	Closing	Closing	Closing \$/	Mo.	Base	Addl	3.0%	Qualifying
Project Detail	(SF)	Ba/Bd	Level	Pkg	Price	Reduction	Upgrades	Upgrades	Premiums	Price	\$/SF	Incentive	HOA	Tax	Taxes	Mo.Pmt.	Income
21 Glen Crossing/60 Highland Glen	Cross	ing Ce	lina D	etached	d - 7,200 OR	60x120 Exp	ected Sell-O	out By 10/21 a	t 1.74 per m	о.							
Contracts / Sales Pace / SP L3M: 67 / 1.7 / 1.3	2,694	3/4	1	3	\$469,990	\$0	\$0	\$0	\$0	\$469,990	\$174	\$0	\$71	2.6%	0.0%	\$3,111	\$124,431
Annual Starts / L12M Start Rate: 26 / 2.2	2,773	3/4	1	3	\$464,990	\$0	\$0	\$0	\$0	\$464,990	\$168	\$0	\$71	2.6%	0.0%	\$3,078	\$123,138
Annual Closings / L12M Closing Rate: 22 / 1.8	2,888	3/4	1	2	\$464,990	\$0	\$0	\$0	\$0	\$464,990	\$161	\$0	\$71	2.6%	0.0%	\$3,078	\$123,138
Total Units / Occupancy / Occ. Rate: 77 / - / -	2,921	3/4	2	2	\$474,990	\$0	\$0	\$0	\$0	\$474,990	\$163	\$0	\$71	2.6%	0.0%	\$3,143	\$125,725
	2,819				\$468,740	\$0	\$0	\$0	\$0	\$468,740	\$166	\$0	\$71	2.6%	0.0%	\$3,103	\$124,108
22 Glen Crossing/60 History Maker	Glen C	Crossing	Celir	na Det	ached - 7,20	0 OR 60x120	Expected	Sell-Out By 1	1/22 at 1.35 լ	oer mo.							
Contracts / Sales Pace / SP L3M: 19 / 1.3 / 2.7	1,895	2/3	1	2	\$400,990	\$0	\$0	\$0	\$0	\$400,990	\$212	\$0	\$71	2.6%	0.0%	\$2,665	\$106,580
Annual Starts / L12M Start Rate: 8 / 0.7	2,182	2.5/3	1	2	\$418,990	\$0	\$0	\$0	\$0	\$418,990	\$192	\$0	\$71	2.6%	0.0%	\$2,781	\$111,237
Annual Closings / L12M Closing Rate: - / -	2,318	2/3	1	2	\$420,990	\$0	\$0	\$0	\$0	\$420,990	\$182	\$0	\$71	2.6%	0.0%	\$2,794	\$111,755
Total Units / Occupancy / Occ. Rate: 42 / - / -	2,554	2.5/3	2	2	\$436,990	\$0	\$0	\$0	\$0	\$436,990	\$171	\$0	\$71	2.6%	0.0%	\$2,897	\$115,894
	2,568	3/3	2	2	\$435,990	\$0	\$0	\$0	\$0	\$435,990	\$170	\$0	\$71	2.6%	0.0%	\$2,891	\$115,635
	2,713	2/3	2	2	\$443,990	\$0	\$0	\$0	\$0	\$443,990	\$164	\$0	\$71	2.6%	0.0%	\$2,943	\$117,705
	2,966	2.5/4	2	2	\$453,990	\$0	\$0	\$0	\$0	\$453,990	\$153	\$0	\$71	2.6%	0.0%	\$3,007	\$120,292
	3,091	2.5/3	2	2	\$464,990	\$0	\$0	\$0	\$0	\$464,990	\$150	\$0	\$71	2.6%	0.0%	\$3,078	\$123,138
	3,122	3.5/5	2	3	\$480,990	\$0	\$0	\$0	\$0	\$480,990	\$154	\$0	\$71	2.6%	0.0%	\$3,182	\$127,277
	3,379	3.5/4	2	2	\$473,990	\$0	\$0	\$0	\$0	\$473,990	\$140	\$0	\$71	2.6%	0.0%	\$3,137	\$125,466
	3,401	3.5/4	2	3	\$493,990	\$0	\$0	\$0	\$0	\$493,990	\$145	\$0	\$71	2.6%	0.0%	\$3,266	\$130,647
	3,603	4.5/5	2	2	\$499,990	\$0	\$0	\$0	\$0	\$499,990	\$139	\$0	\$71	2.6%	0.0%	\$3,305	\$132,193
	2,816				\$452,157	\$0	\$0	\$0	\$0	\$452,157	\$164	\$0	\$71	2.6%	0.0%	\$2,995	\$119,818
23 Chalk Hill/50 Beazer Chalk Hill	Celina	Detach	ed - 6,0	00 OR 5	0x120 Exp	ected Sell-O	ut By 07/21 a	t 4.36 per m	o.								
Contracts / Sales Pace / SP L3M: 30 / 4.4 / 4.0	1,517	2/3	1	2	\$341,990	\$0	\$0	\$0	\$0	\$341,990	\$225	\$0	\$75	2.5%	0.0%	\$2,256	\$90,223
Annual Starts / L12M Start Rate: 18 / 1.5	1,669	2/3	1	2	\$352,990	\$0	\$0	\$0	\$0	\$352,990	\$211	\$0	\$75	2.5%	0.0%	\$2,326	\$93,028
Annual Closings / L12M Closing Rate: 5 / 0.4	1,669	2/4	1	2	\$372,990	\$0	\$0	\$0	\$0	\$372,990	\$223	\$0	\$75	2.5%	0.0%	\$2,453	\$98,129
Total Units / Occupancy / Occ. Rate: 32 / - / -	2,316	2.5/4	2	2	\$389,990	\$0	\$0	\$0	\$0	\$389,990	\$168	\$0	\$75	2.5%	0.0%	\$2,562	\$102,465
	2,576	2.5/4	2	2	\$403,990	\$0	\$0	\$0	\$0	\$403,990	\$157	\$0	\$75	2.5%	0.0%	\$2,651	\$106,03
	2,832	2.5/4	2	2	\$415,990	\$0	\$0	\$0	\$0	\$415,990	\$147	\$0	\$75	2.5%	0.0%	\$2,727	\$109,096
	2.097				\$379.657	\$0	\$0	\$0	\$0	\$379,657	\$189	\$0	\$75	2.5%	0.0%	\$2,496	\$99.829

¹⁷¹Source: Zonda, Individual Communities



						- Incer	ntives —	- Typical	Spending —	Estimated	Est.		— Py	mt Impac	ting —	90.0%	35.0%
Project	Size				Base	Price	Options/	Options /	Lot	Closing	Closing	Closing \$/	Mo.	Base	Addl	3.0%	Qualifying
Project Detail	(SF)	Ba/Bd	Level	Pkg	Price	Reduction	Upgrades	Upgrades	Premiums	Price	\$/SF	Incentive	HOA	Tax	Taxes	Mo.Pmt.	Income
24 Chalk Hill/50 D.R. Horton Chalk H	Hill ∣ Ce	lina De	etached	- 6,000	OR 50x120	Expected Se	II-Out By 11/	21 at 9.42 pe	r mo.								
Contracts / Sales Pace / SP L3M: 84 / 9.4 / 1.7	1,566	2/4	1	2	\$285,990	\$0	\$0	\$0	\$0	\$285,990	\$183	\$0	\$75	2.5%	0.0%	\$1,899	\$75,940
Annual Starts / L12M Start Rate: 71 / 5.9	1,646	2/3	1	2	\$286,990	\$0	\$0	\$0	\$0	\$286,990	\$174	\$0	\$75	2.5%	0.0%	\$1,905	\$76,195
Annual Closings / L12M Closing Rate: 0 / 0.0	1,864	2/4	1	2	\$301,990	\$0	\$0	\$0	\$0	\$301,990	\$162	\$0	\$75	2.5%	0.0%	\$2,001	\$80,021
Total Units / Occupancy / Occ. Rate: 126 / - / -	1,902	2/4	1	2	\$308,990	\$0	\$0	\$0	\$0	\$308,990	\$162	\$0	\$75	2.5%	0.0%	\$2,045	\$81,806
	1,943	2/4	1	2	\$307,990	\$0	\$0	\$0	\$0	\$307,990	\$159	\$0	\$75	2.5%	0.0%	\$2,039	\$81,551
	2,107	2/4	1	2	\$311,990	\$0	\$0	\$0	\$0	\$311,990	\$148	\$0	\$75	2.5%	0.0%	\$2,064	\$82,571
	2,118	3/4	1	2	\$313,990	\$0	\$0	\$0	\$0	\$313,990	\$148	\$0	\$75	2.5%	0.0%	\$2,077	\$83,081
	2,240	3/4	2	2	\$326,990	\$0	\$0	\$0	\$0	\$326,990	\$146	\$0	\$75	2.5%	0.0%	\$2,160	\$86,397
	2,395	3/4	2	2	\$327,990	\$0	\$0	\$0	\$0	\$327,990	\$137	\$0	\$75	2.5%	0.0%	\$2,166	\$86,652
	2,577	2.5/4	2	2	\$336,990	\$0	\$0	\$0	\$0	\$336,990	\$131	\$0	\$75	2.5%	0.0%	\$2,224	\$88,947
	2,036				\$310,990	\$0	\$0	\$0	\$0	\$310,990	\$155	\$0	\$75	2.5%	0.0%	\$2,058	\$82,316
25 Bluewood/50 D.R. Horton Bluew	ood 0	Celina	Detache	ed - 5,75	50 OR 50x115	Expected S	Sell-Out By 0	8/21 at 5.42 ¡	oer mo.								
Contracts / Sales Pace / SP L3M: 240 / 5.4 / 7.	1,620	2/3	1	2	\$345,000	\$0	\$0	\$0	\$0	\$345,000	\$213	\$0	\$53	2.5%	0.0%	\$2,253	\$90,110
Annual Starts / L12M Start Rate: 62 / 5.2	1,735	2/3	1	2	\$352,000	\$0	\$0	\$0	\$0	\$352,000	\$203	\$0	\$53	2.5%	0.0%	\$2,297	\$91,896
Annual Closings / L12M Closing Rate: 76 / 6.3	1,829	2/4	1	2	\$356,000	\$0	\$0	\$0	\$0	\$356,000	\$195	\$0	\$53	2.5%	0.0%	\$2,323	\$92,916
Total Units / Occupancy / Occ. Rate: 246 / - / -	- 2,014	2/4	1	2	\$360,000	\$0	\$0	\$0	\$0	\$360,000	\$179	\$0	\$53	2.5%	0.0%	\$2,348	\$93,936
	2,017	2/4	1	2	\$365,000	\$0	\$0	\$0	\$0	\$365,000	\$181	\$0	\$53	2.5%	0.0%	\$2,380	\$95,211
	2,060	3/4	1	2	\$368,000	\$0	\$0	\$0	\$0	\$368,000	\$179	\$0	\$53	2.5%	0.0%	\$2,399	\$95,976
	2,060	3/4	1	2	\$368,000	\$0	\$0	\$0	\$0	\$368,000	\$179	\$0	\$53	2.5%	0.0%	\$2,399	\$95,976
	2,185	3/4	2	2	\$377,000	\$0	\$0	\$0	\$0	\$377,000	\$173	\$0	\$53	2.5%	0.0%	\$2,457	\$98,272
	2,329	3/4	2	2	\$382,000	\$0	\$0	\$0	\$0	\$382,000	\$164	\$0	\$53	2.5%	0.0%	\$2,489	\$99,547
	2,506	3/4	1	2	\$381,000	\$0	\$0	\$0	\$0	\$381,000	\$152	\$0	\$53	2.5%	0.0%	\$2,482	\$99,292
	2,719	2.5/4	2	2	\$390,000	\$0	\$0	\$0	\$0	\$390,000	\$143	\$0	\$53	2.5%	0.0%	\$2,540	\$101,587
	2,913	3/4	2	2	\$408,000	\$0	\$0	\$0	\$0	\$408,000	\$140	\$0	\$53	2.5%	0.0%	\$2,654	\$106,178
	2,166				\$371,000	\$0	\$0	\$0	\$0	\$371,000	\$175	\$0	\$53	2.5%	0.0%	\$2,419	\$96,741

¹⁷²Source: Zonda, Individual Communities



						- Incer	ntives —	- Typical	Spending —	Estimated	Est.		— Py	mt Impac	ting —	90.0%	35.0%
Project	Size				Base	Price	Options/	Options /	Lot	Closing	Closing	Closing \$/	Mo.	Base	Addl	3.0%	Qualifying
Project Detail	(SF)	Ba/Bd	Level	Pkg	Price	Reduction	Upgrades	Upgrades	Premiums	Price	\$/SF	Incentive	HOA	Tax	Taxes	Mo.Pmt.	Income
26 Buffalo Ridge/50 D.R. Horton Buf	ffalo Ric	lge Ce	lina D	Detached	- 6,000 OR	50x120 Exp	ected Sell-O	ut By 08/21 a	ıt 3.89 per m	о.							
Contracts / Sales Pace / SP L3M: 160 / 3.9 / 18	3 1,703	2/3	1	2	\$347,000	\$0	\$0	\$0	\$0	\$347,000	\$204	\$0	\$33	2.5%	0.0%	\$2,246	\$89,820
Annual Starts / L12M Start Rate: 66 / 5.5	1,868	2/3	1	2	\$359,000	\$0	\$0	\$0	\$0	\$359,000	\$192	\$0	\$33	2.5%	0.0%	\$2,322	\$92,881
Annual Closings / L12M Closing Rate: 11 / 0.9	2,014	2/3	1	2	\$363,000	\$0	\$0	\$0	\$0	\$363,000	\$180	\$0	\$33	2.5%	0.0%	\$2,348	\$93,901
Total Units / Occupancy / Occ. Rate: 169 / - / -	2,134	2/4	1	2	\$367,000	\$0	\$0	\$0	\$0	\$367,000	\$172	\$0	\$33	2.5%	0.0%	\$2,373	\$94,921
	2,446	3/4	1	2	\$385,000	\$0	\$0	\$0	\$0	\$385,000	\$157	\$0	\$33	2.5%	0.0%	\$2,488	\$99,512
	2,510	3/3	2	2	\$389,000	\$0	\$0	\$0	\$0	\$389,000	\$155	\$0	\$33	2.5%	0.0%	\$2,513	\$100,532
	2,714	2.5/4	2	2	\$393,000	\$0	\$0	\$0	\$0	\$393,000	\$145	\$0	\$33	2.5%	0.0%	\$2,539	\$101,552
	2,913	3/4	2	2	\$413,000	\$0	\$0	\$0	\$0	\$413,000	\$142	\$0	\$33	2.5%	0.0%	\$2,666	\$106,653
	3,154	3.5/5	2	3	\$416,000	\$0	\$0	\$0	\$0	\$416,000	\$132	\$0	\$33	2.5%	0.0%	\$2,685	\$107,418
	2,384				\$381,333	\$0	\$0	\$0	\$0	\$381,333	\$164	\$0	\$33	2.5%	0.0%	\$2,464	\$98,577
The Columns/40 D.R. Horton Th	e Colur	nns C	elina	Detache	d - 4,200 OR	40x105 Exp	ected Sell-C	Out By 08/21	at 16.50 per	mo.							
Contracts / Sales Pace / SP L3M: 238 / 16.5 / 3	3 1,525	2/3	1	2	\$324,490	\$0	\$0	\$0	\$0	\$324,490	\$213	\$0	\$58	2.9%	0.0%	\$2,241	\$89,622
Annual Starts / L12M Start Rate: 224 / 18.7	1,585	2/3	1	2	\$330,490	\$0	\$0	\$0	\$0	\$330,490	\$209	\$0	\$58	2.9%	0.0%	\$2,281	\$91,236
Annual Closings / L12M Closing Rate: 103 / 8.6	1,956	3/4	2	2	\$348,990	\$0	\$0	\$0	\$0	\$348,990	\$178	\$0	\$58	2.9%	0.0%	\$2,405	\$96,214
Total Units / Occupancy / Occ. Rate: 262 / - / -	2,238	3/4	2	2	\$364,990	\$0	\$0	\$0	\$0	\$364,990	\$163	\$0	\$58	2.9%	0.0%	\$2,513	\$100,518
	2,287	3/3	2	2	\$367,990	\$0	\$0	\$0	\$0	\$367,990	\$161	\$0	\$58	2.9%	0.0%	\$2,533	\$101,326
	2,388	2.5/4	2	2	\$369,990	\$0	\$0	\$0	\$0	\$369,990	\$155	\$0	\$58	2.9%	0.0%	\$2,547	\$101,864
	2,652	2/4	2	2	\$380,990	\$0	\$0	\$0	\$0	\$380,990	\$144	\$0	\$58	2.9%	0.0%	\$2,621	\$104,823
	2,851	2.5/4	2	2	\$392,990	\$0	\$0	\$0	\$0	\$392,990	\$138	\$0	\$58	2.9%	0.0%	\$2,701	\$108,052
	2,185				\$360,115	\$0	\$0	\$0	\$0	\$360,115	\$170	\$0	\$58	2.9%	0.0%	\$2,480	\$99,207

¹⁷³Source: Zonda, Individual Communities

Apartments - Avilla Parkway Appendix



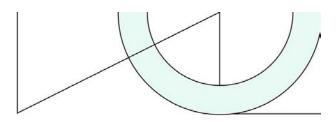












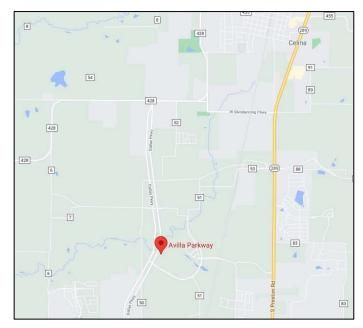
Address 3420 S Dallas Pkwy., Celina, TX 75009

Distance to Subject 7.9 miles

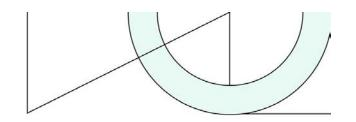
Year Built 2021

Manager Portico Property Management

Avilla Parkway - Sun	nmary				
Unit Type	Number	Size (SF)	Effective Rent Per Unit	Effective Rent PSF	Spread
One Bedrooms	30	635	\$1,510	\$2.38	n/a
Two Bedrooms	41	962	\$2,274	\$2.36	-\$0.01
Three Bedrooms	37	1,236	\$2,690	\$2.18	-\$0.20
Total/Average	108	965	\$2,204	\$2.28	N/A



Apartments - Examples of Interior Finish Out — Avilla Parkway Appendix



Amenity features include: Shaker-style gray cabinetry, ceramic tile backsplash, granite countertops, undermount sink, stainless steel appliances, built-in microwave, side-by-side refrigerator with water dispenser, recessed lighting, undercabinet lighting, and ceramic glass cooktop.



Apartments - Cortland Windsong Ranch Appendix



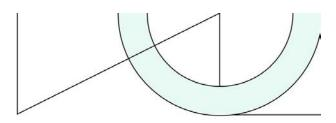












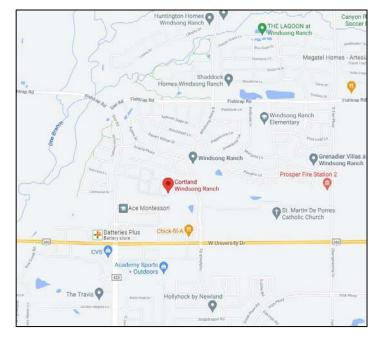
Address 4500 Bluestem Dr., Prosper, TX 75078

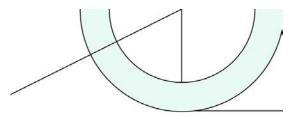
Distance to Subject 14.2 miles

Year Built 2016

Manager Cortland

Cortland Windsong Ranch - Summary							
Unit Type	Number Size (SF) Effective Rent Per Unit Effective Rent PSF Spr						
One Bedrooms	120	849	\$1,726	\$2.03	n/a		
Two Bedrooms	120	1,315	\$2,567	\$1.95	-\$0.08		
Three Bedrooms	Bedrooms 60 1,540 \$2,923 \$1.90 -\$0.14						
Total/Average	300	1,174	\$2,302	\$1.96	N/A		





Apartments - Examples of Interior Finish Out — Cortland Windsong Ranch Appendix

Amenity features include: Shaker-style espresso cabinetry, ceramic tile backsplash, granite countertops, undermount sink, stainless steel appliances, built-in microwave, frost-free refrigerator, track lighting, and ceramic glass cooktop.



Apartments - The Travis Appendix



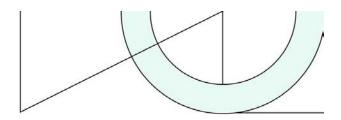












Address 900 Gordon Heights Ln., Frisco, TX

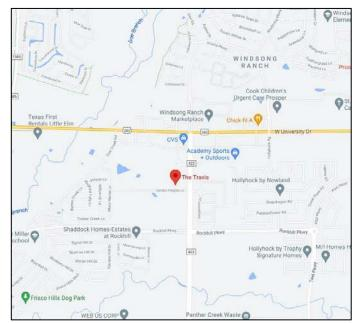
75068

Distance to Subject 15.2 miles

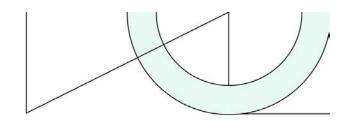
Year Built 2020

Manager Westwood Residential

The Travis - Summary							
Unit Type	Number Size (SF) Effective Rent Per Unit PSF Sprea						
One Bedrooms	234	724	\$1,386	\$1.91	n/a		
Two Bedrooms	111	1,285	\$1,924	\$1.50	-\$0.42		
Total/Average	345	904	\$1,559	\$1.72	N/A		



Apartments - Examples of Interior Finish Out — The Travis Appendix



Amenity features include: Shaker-style espresso and white cabinetry, ceramic tile backsplash, quartz countertops, undermount sink, stainless steel appliances, built-in microwave, frost-free refrigerator, recessed lighting, and ceramic glass cooktop.



Apartments - The Mansions 3Eighty Appendix



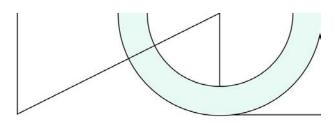












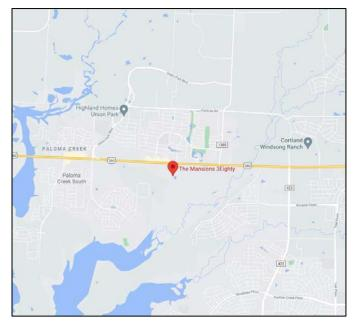
Address 26850 E. US 380, Little Elm, TX 76227

Distance to Subject 15.8 miles

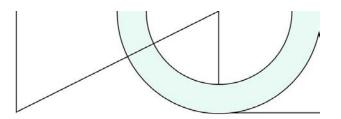
Year Built 2016

Manager W3

The Mansions 3Eighty - Summary								
Unit Type	Number	Size (SF)	Effective Rent Per Unit	Effective Rent PSF	Spread			
One Bedrooms	256	819	\$1,473	\$1.80	n/a			
Two Bedrooms	100	1,265	\$2,177	\$1.72	-\$0.08			
Three Bedrooms	40	1,539	\$2,404	\$1.56	-\$0.24			
Three Bedrooms	hree Bedrooms 35 1,917 \$3,139 \$1.64 -\$0.08							
Total/Average	431	1,078	\$1,858	\$1.72	N/A			



Apartments - Examples of Interior Finish Out – The Mansions 3Eighty Appendix



Amenity features include: Shaker-style espresso cabinetry, ceramic tile backsplash, granite countertops, overmount sink, stainless steel appliances, built-in microwave, side-by-side refrigerator with water dispenser, track and pendant lighting, and ceramic glass cooktop.



Apartments - The Estates 3Eighty Appendix
















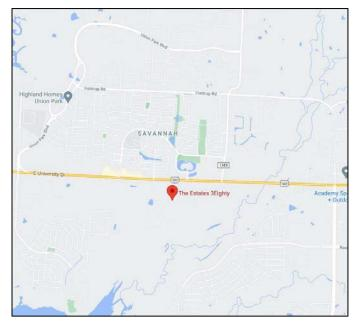
Address 27040 E. US 380, Little Elm, TX 76227

Distance to Subject 16.1 miles

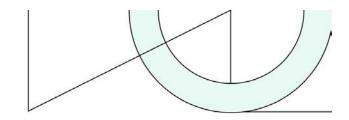
Year Built 2016

Manager W3

The Estates 3Eighty - Summary								
Unit Type	Number Size (SF) Effective Rent Per Unit PSF Specific Rent Specific Rent PSF							
One Bedrooms	288	288 691 \$1,305 \$1.89 n/a						
Two Bedrooms	84	1,134	\$1,920	\$1.69	-\$0.20			
Three Bedrooms	24	1,408	\$1,905	\$1.35	-\$0.54			
Three Bedrooms 24 1,743 \$2,637 \$1.51 -\$0.18								
Total/Average	420	880	\$1,538	\$1.75	N/A			



Apartments - Examples of Interior Finish Out — The Estates 3Eighty Appendix



Amenity features include: Shaker-style espresso cabinetry, ceramic tile backsplash, granite countertops, overmount sink, stainless steel appliances, built-in microwave, frost-free refrigerator, track and pendant lighting, and ceramic glass cooktop.



Apartments - Newman Village Appendix



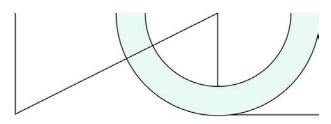












Address 4444 Felix Way., Frisco, TX 75033

Distance to Subject 16.1 miles

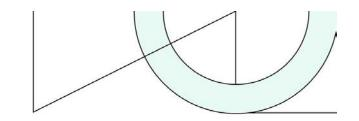
Year Built 2020

Manager Westwood Residential

Newman Village - Summary						
Unit Type	Number Size (SF) Effective Rent Per Unit PSF Spread					
One Bedrooms	278	714	\$1,285	\$1.80	n/a	
Two Bedrooms	22	1,221	\$1,793	\$1.47	-\$0.33	
Total/Average	300	752	\$1,322	\$1.76	N/A	



Apartments - Examples of Interior Finish Out - Newman Village Appendix



Amenity features include: Shaker-style espresso cabinetry, ceramic tile backsplash, granite and quartz countertops, overmount sink, black appliances, built-in microwave, frost-free refrigerator, recessed lighting, and ceramic glass cooktop.



Apartments - Orion McCord Park Appendix



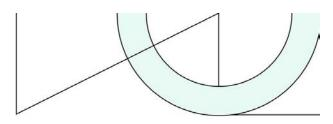












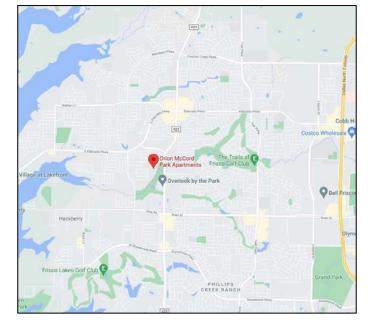
Address 2050 FM 423, Little Elm, TX 75068

Distance to Subject 18.7 miles

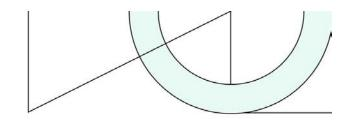
Year Built 2012

Manager RAM Partners LLC

Orion McCord Park - Summary						
Unit Type	Number	Size (SF)	Effective Rent Per Unit	Effective Rent PSF	Spread	
One Bedrooms	206	785	\$1,437	\$1.83	n/a	
Two Bedrooms	126	1,258	\$2,016	\$1.60	-\$0.23	
Three Bedrooms	42	1,558	\$2,535	\$1.63	-\$0.20	
Three Bedrooms	42	1,910	\$3,022	\$1.58	-\$0.02	
Total/Average	416	1,120	\$1,883	\$1.68	N/A	



Apartments - Examples of Interior Finish Out — Orion McCord Park Appendix



Amenity features include: Shaker-style espresso cabinetry, ceramic tile backsplash, granite countertops, overmount sink, stainless steel appliances, built-in microwave, side-by-side refrigerator with water dispenser, track and pendant lighting, and ceramic glass cooktop.



Apartments - Overlook by the Park Appendix



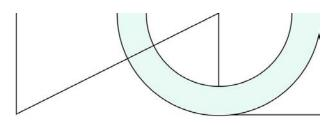












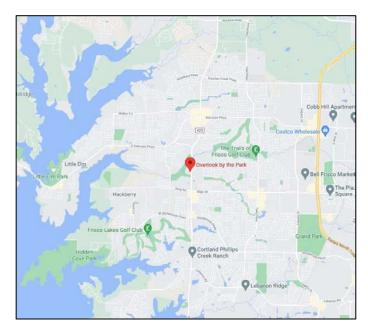
Address 1750 FM 423., Frisco, TX 75033

Distance to Subject 19.2 miles

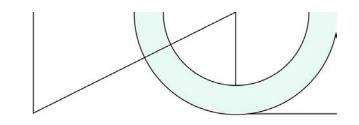
Year Built 2014

Manager CAF Management

Overlook by the Park - Summary							
Unit Type	Number Size (SF) Effective Rent Per Unit PSF Spr						
One Bedrooms	239	239 722 \$1,330 \$1.84 n					
Two Bedrooms	97	1,182	\$2,100	\$1.78	-\$0.07		
Three Bedrooms	e Bedrooms 24 1,532 \$2,086 \$1.36 -\$0.48						
Total/Average	360	900	\$1,588	\$1.76	N/A		



Apartments - Examples of Interior Finish Out — Overlook by the Park Appendix



Amenity features include: Flat-panel white cabinetry, ceramic tile backsplash, quartz countertops, overmount sink, stainless steel appliances, built-in microwave, side-by-side refrigerator with water dispenser, tract and pendant lighting, undercabinet lighting, and ceramic glass cooktop.



Apartments - Bell Frisco at Main Appendix



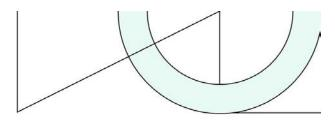












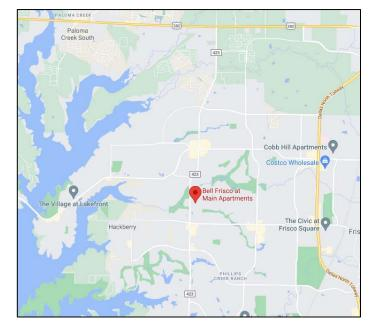
Address 1801 McCord Way., Frisco, TX 75033

Distance to Subject 20.1 miles

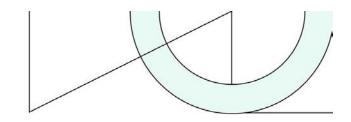
Year Built 2012

Manager Bell Partners

Bell Frisco at Main - Summary							
Unit Type	Number Size (SF) Effective Rent Per Unit PSF Spread						
One Bedrooms	216	689	\$1,338	\$1.94	n/a		
Two Bedrooms	96	1,124	\$1,961	\$1.75	-\$0.20		
Three Bedrooms 48 1,309 \$2,230 \$1.70 -\$0.24							
Total/Average	360	887	\$1,623	\$1.83	N/A		



Apartments - Examples of Interior Finish Out — Bell Frisco at Main Appendix



Amenity features include: Shaker-style espresso cabinetry, painted backsplash, granite countertops, undermount sink, stainless steel appliances, built-in microwave, two-door bottom freezer refrigerator, track and pendant lighting, and ceramic glass cooktop.



% Zonda

Thank you!

Zonda

3200 Bristol Street, Suite 640

Costa Mesa, CA 92626

(877) 966-3210









